



EGYPT POPULATION ANALYSIS REPORT

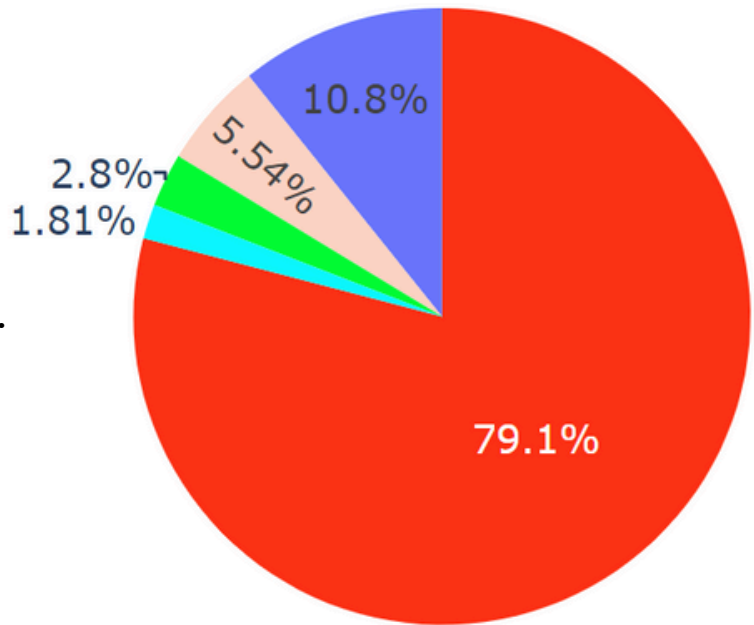
Project Topics

- 1 Population density in each governorates in Egypt.
- 2 Applying gender analysis.
- 3 Showing manufacturing Industries for each governorate in Egypt .
- 4 Showing percentage of each governorates from water consumed in Egypt.
- 5 Showing percentage of each governorates from Educational Budget in Egypt .
- 6 Showing health care budget for each governorate In Egypt
- 7 Total GDP for each governorates .
- 8 Showing non-profit Institutions serving house hold sector for each governorate.

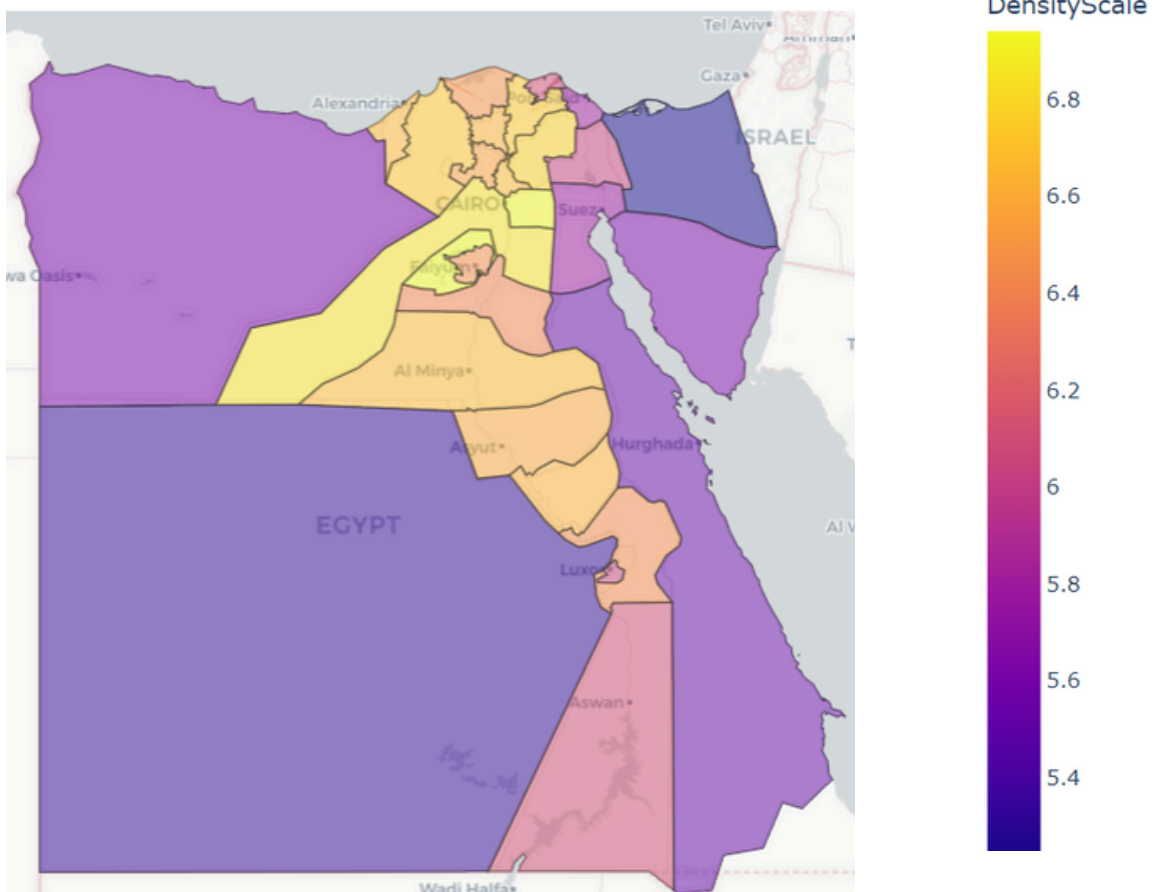
1. Population Density Distribution In Egypt

- Nile Governorates (exculding Cairo)
- Cairo
- Alexindria
- Suez Canel Governorates
- [Red Sea, New Valley, Matrouh, North Sinai, South Sinai]

- There are 73 Milion person live in governorates that lie on Nile river which represent about 89.8% from the total population.
- There are 2.2 Milion person live in suez canel governorate ('Port Said', 'Suez','Ismailia') which represent about 2.8% from the total population.
- About 10.7% of Egyption people live in Cairo “Capital City”.
- About 5.54 % of Egyption people live in Alexindria “Second Capital City”.

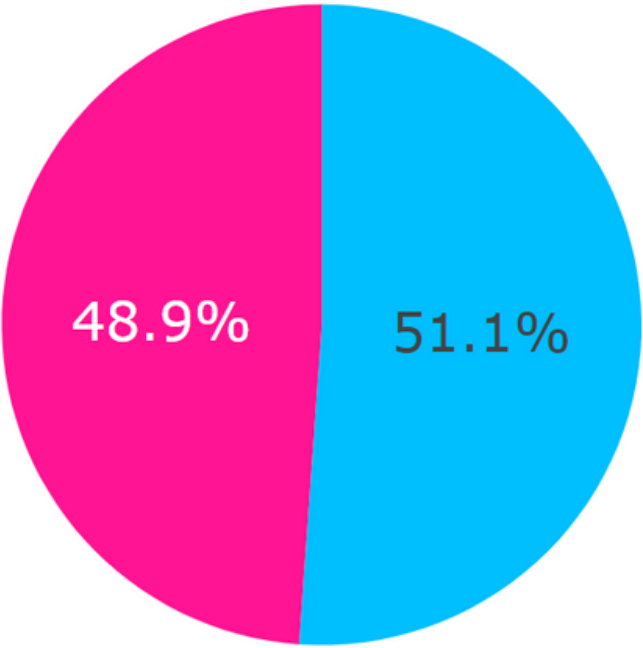


Density Scale For Each Governorate In Egypt



2.Gender Analysis Insights

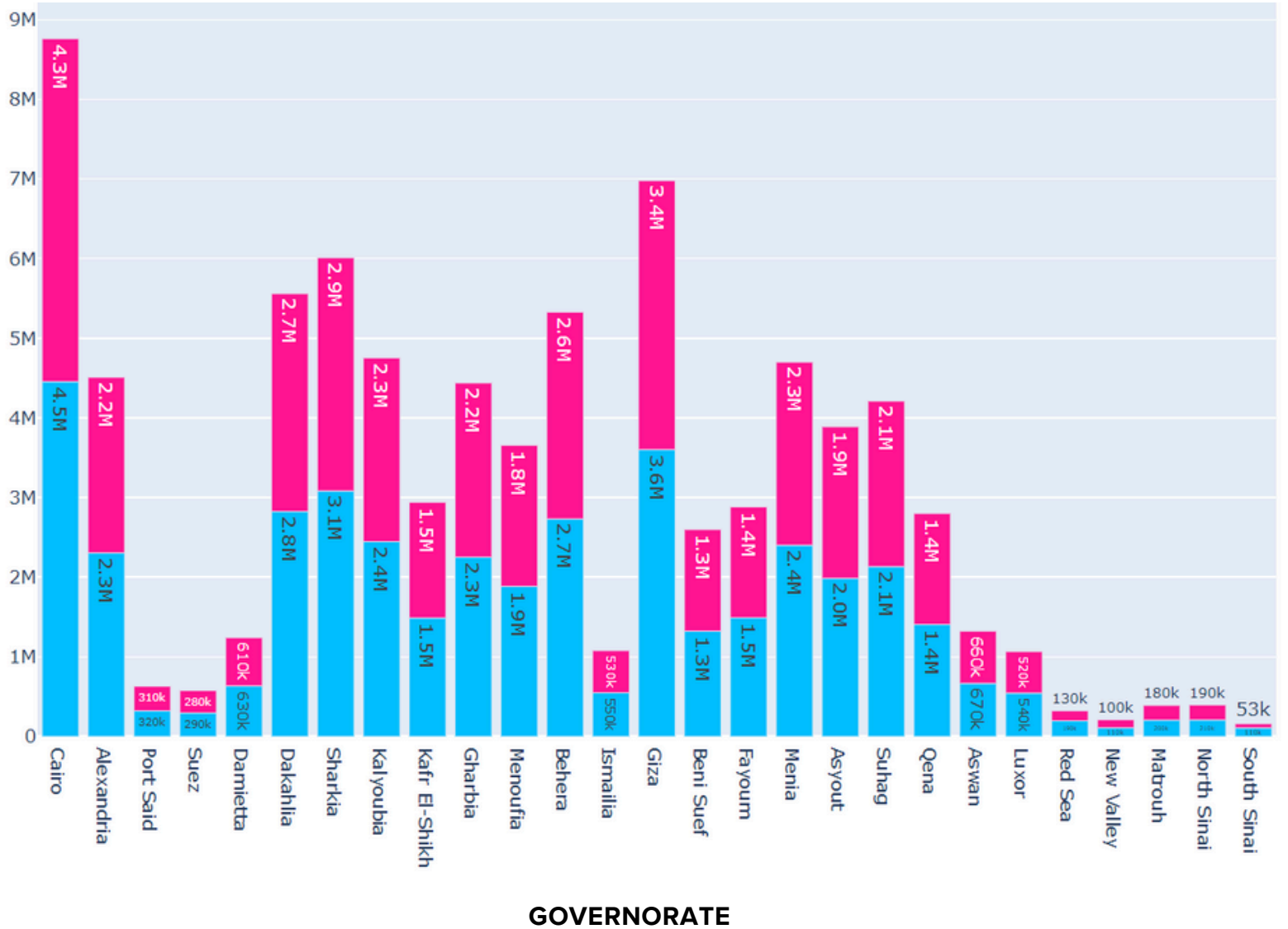
Percentage of Males vs Percentage of Females in Egypt



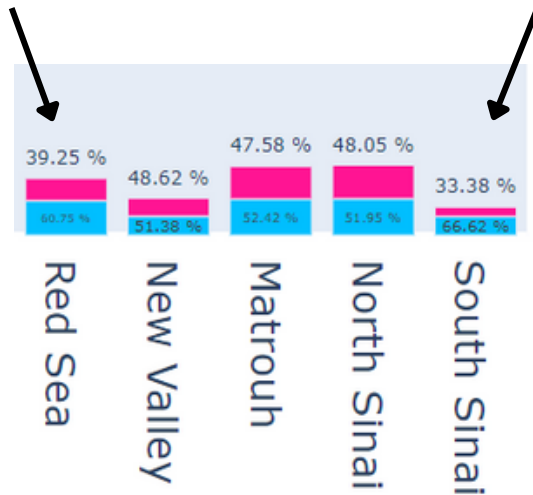
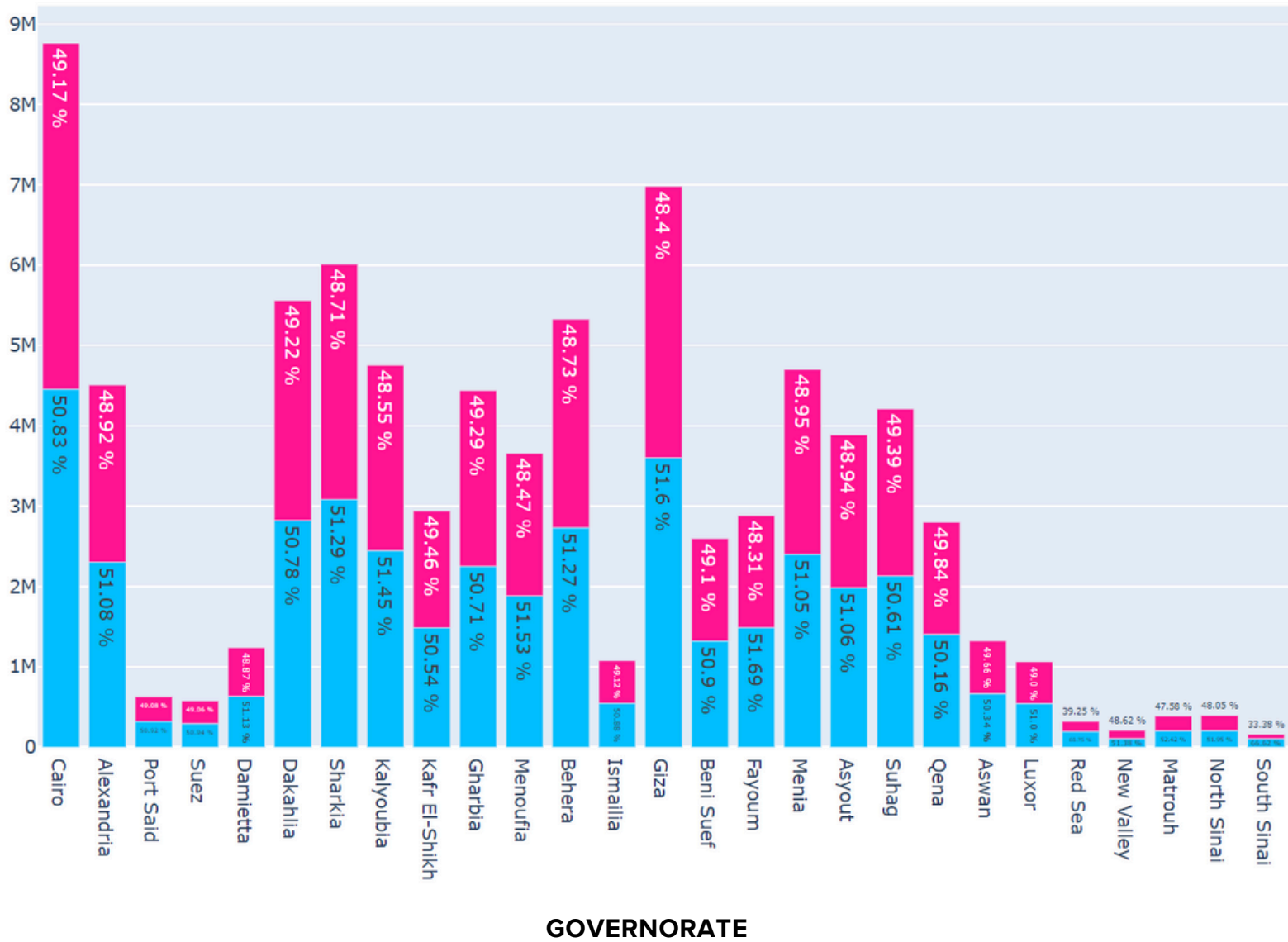
male
female

Total Males	41613912	♂
Total Females	39781629	♀

(Total Males) vs (Total Females) In Each Governorate In Egypt

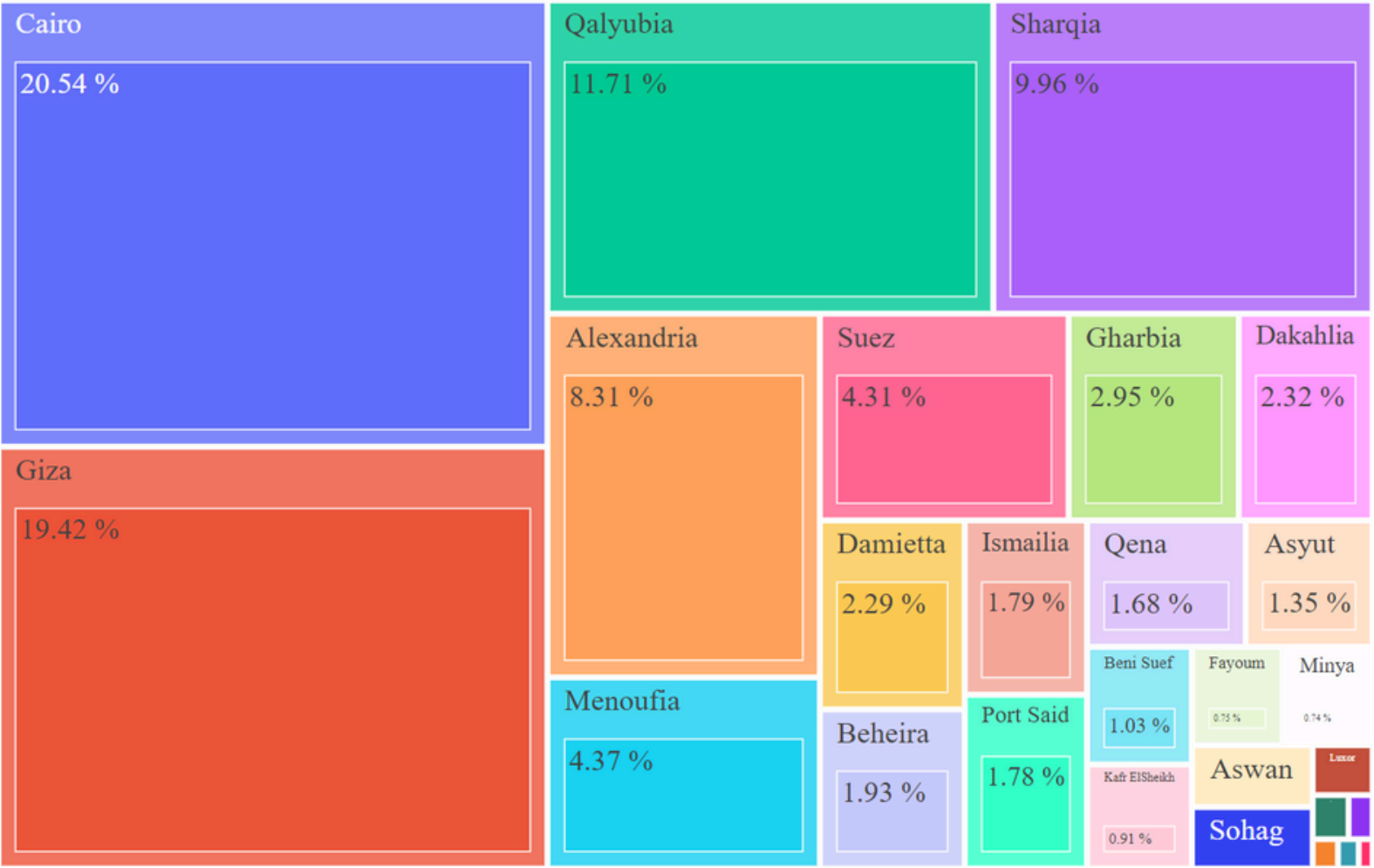


(Percentage of Males) vs (Percentage of Females) In Each Governorate In Egypt

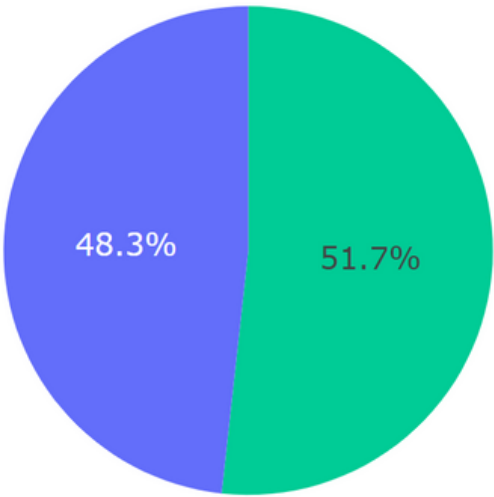


! percentage of males vs feamales approximately equal in most governorates in Egypt except in **Red Sea** governorate and **South Sinai** governorate as percentage of females in **Redsea** is about 39,25% and percentage of feamales in **South Sinai** is about 33.38%

3.Manufacturing Industries For Each Governorate In Egypt



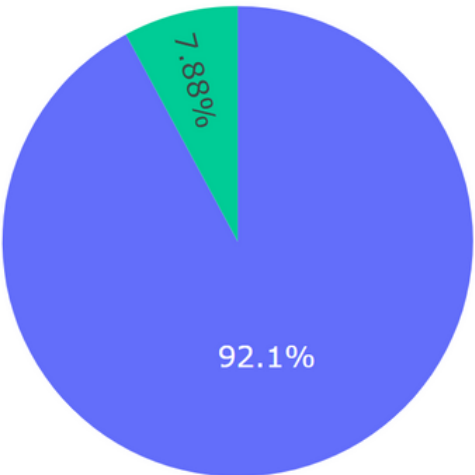
Manufacturing Industries In [Cairo, Giza, Alexandria] vs Manufacturing Industries In OTHER Governorates



OTHER Governorates
[Cairo, Giza, Alexandria]

[Cairo, Giza, Alexandria,]	Other Governorates
445687677.78 Millions L.E	477840394.85 Millions L.E

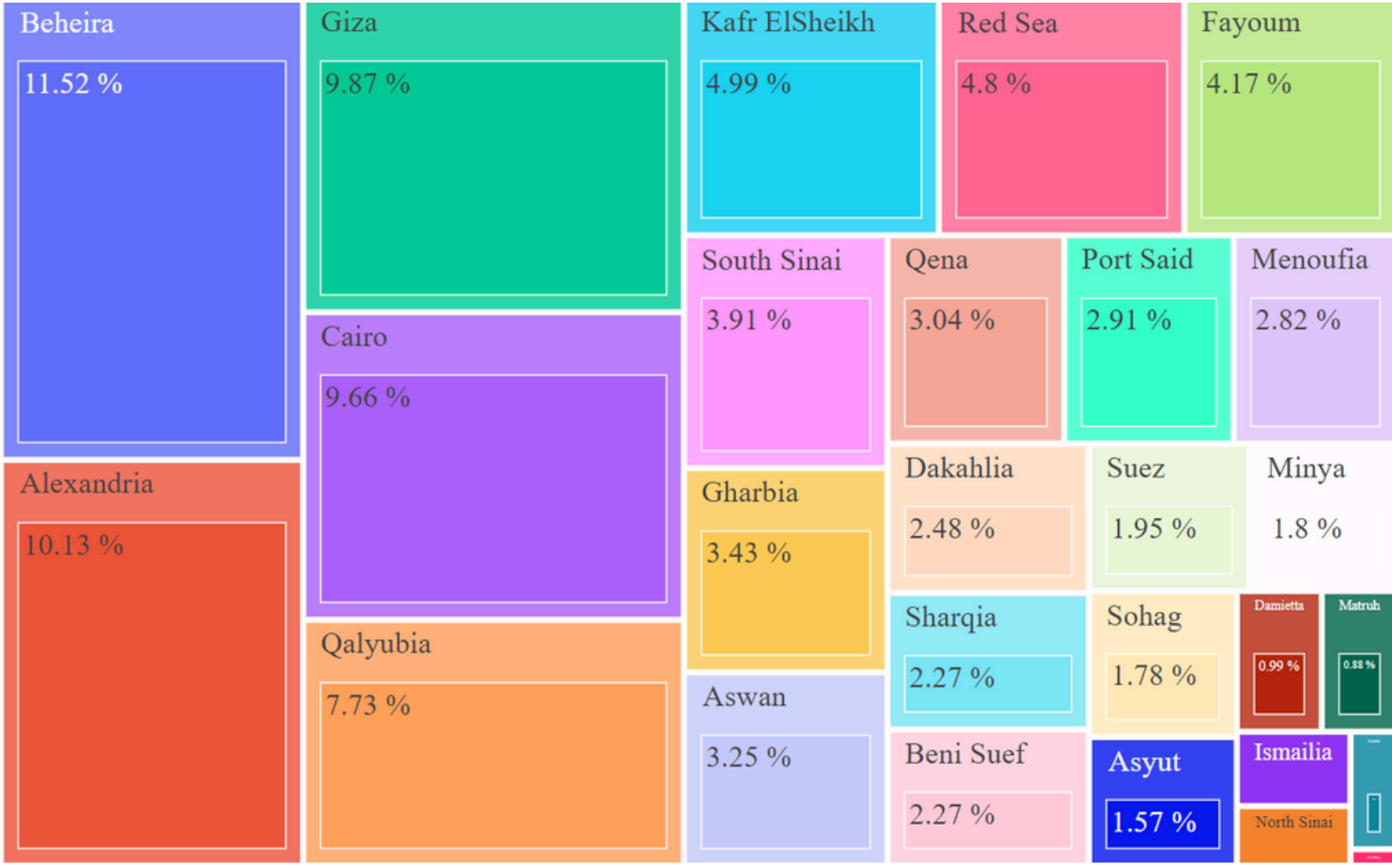
Manufacturing Industries In Suez Canel Governorates vs OTHER Governorates



OTHER Governorates
Suez Canel Governorates

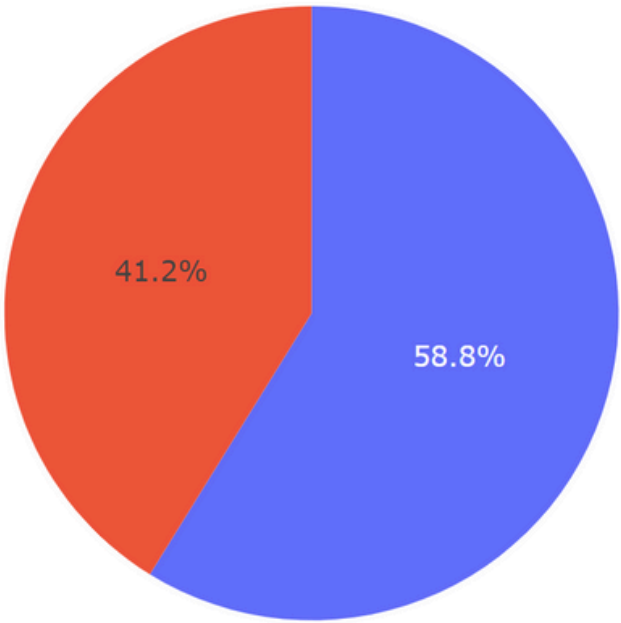
[Port Said, Suez, Ismailia]
72786051.53 Millions L.E

4.Percentage OF Each Governorate From Consumed Water In Egypt



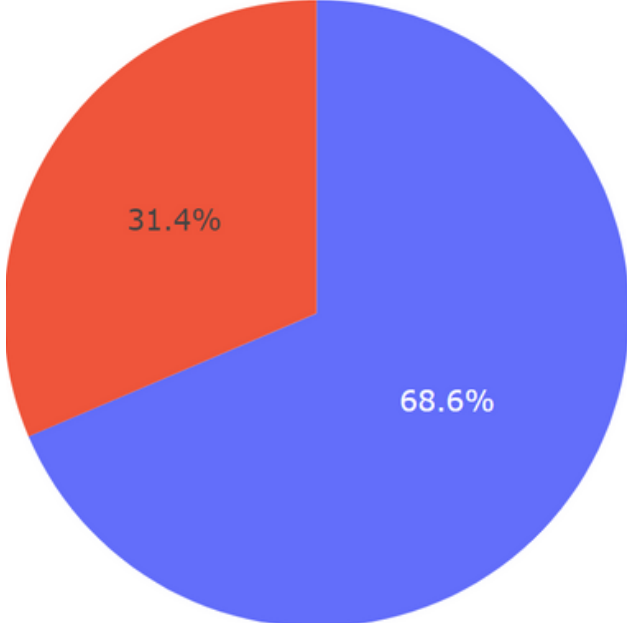
OTHER Governorates
[Cairo, Giza, Alexandria, Beheira]

Water consumed by [Cairo, Giza, Alexandria, Beheira]
vs Water consumed by other governorates



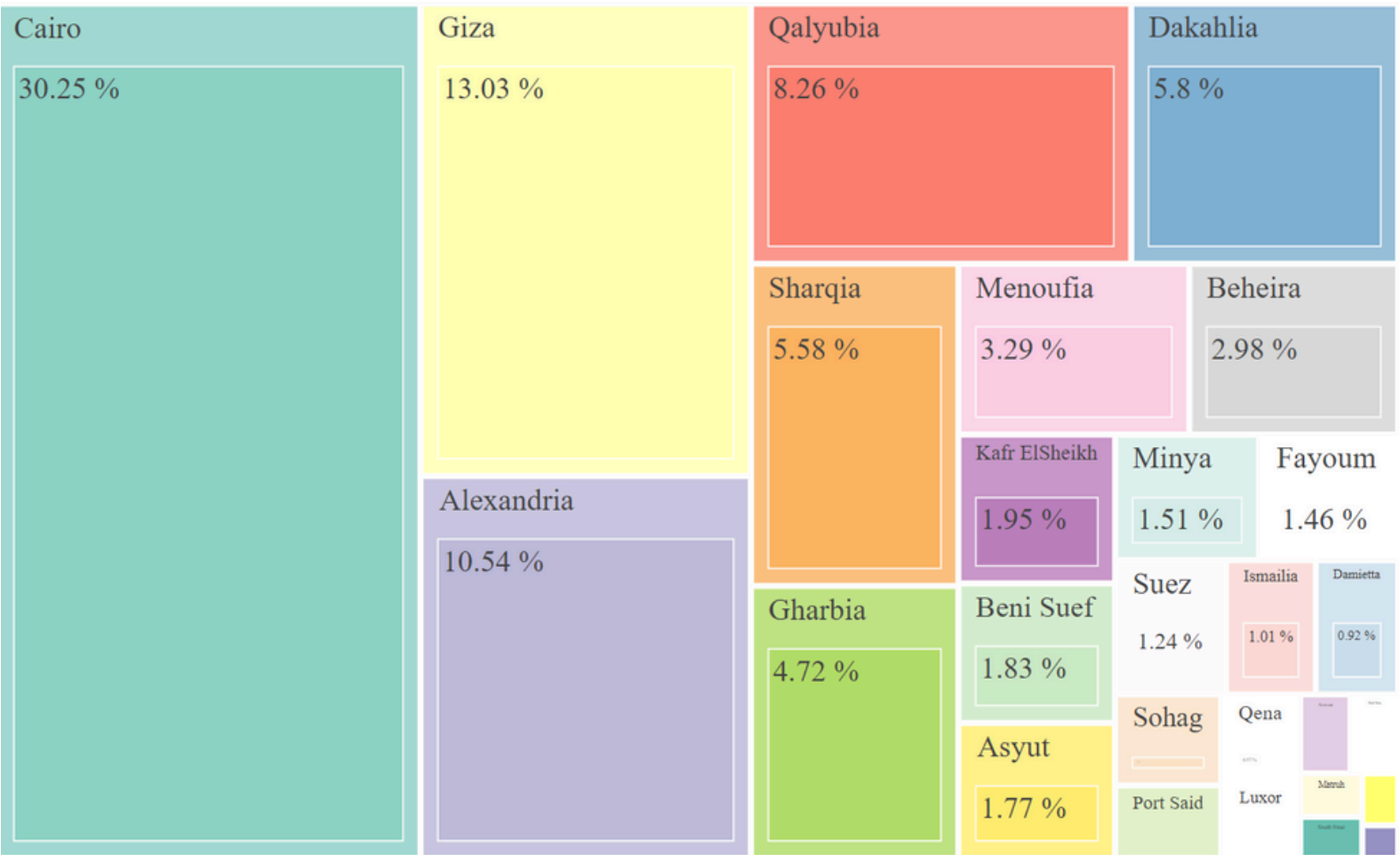
[Cairo, Giza, Alexandria, Beheira]	Other governorates
6142011.57 cubic feet	8772023.22 cubic feet

Total popultion in [Cairo, Giza, Alexandria, Beheira]
vs OTHER Governorates

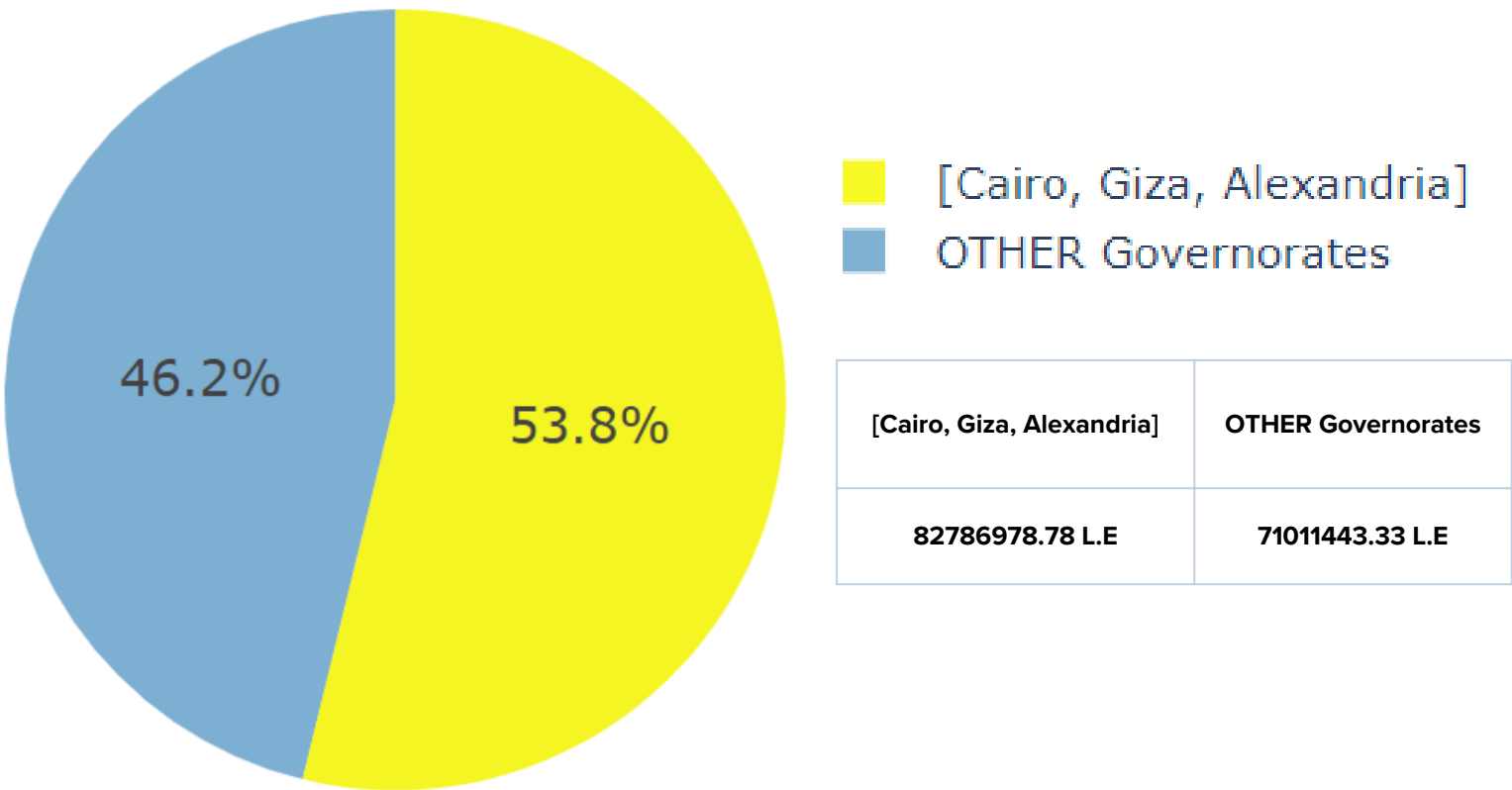


[Cairo, Giza, Alexandria, Beheira]	Other Governorates
25578417 Million Person	55817124 Million Person

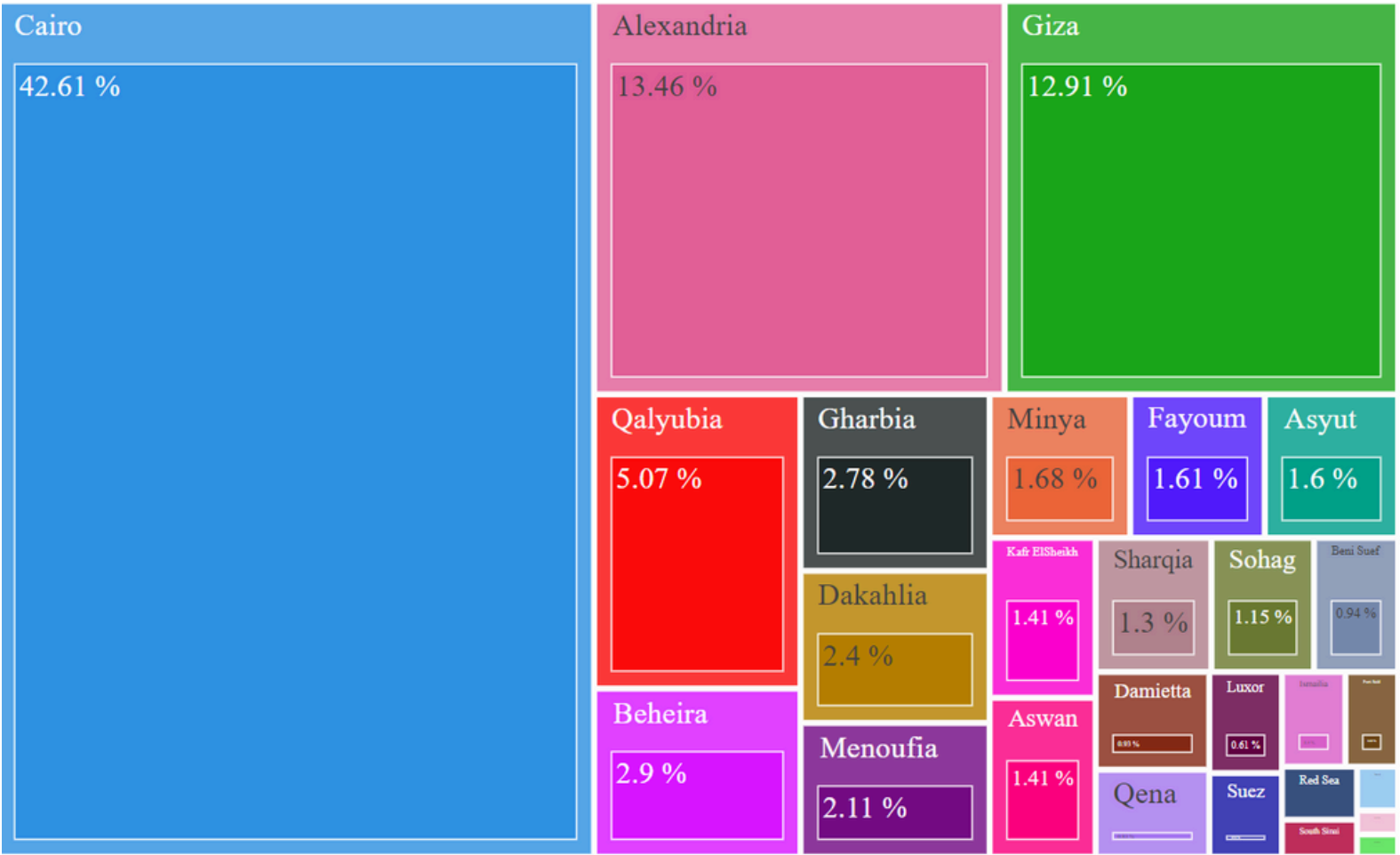
5.Percentage OF Each Governorate From Educational Budget



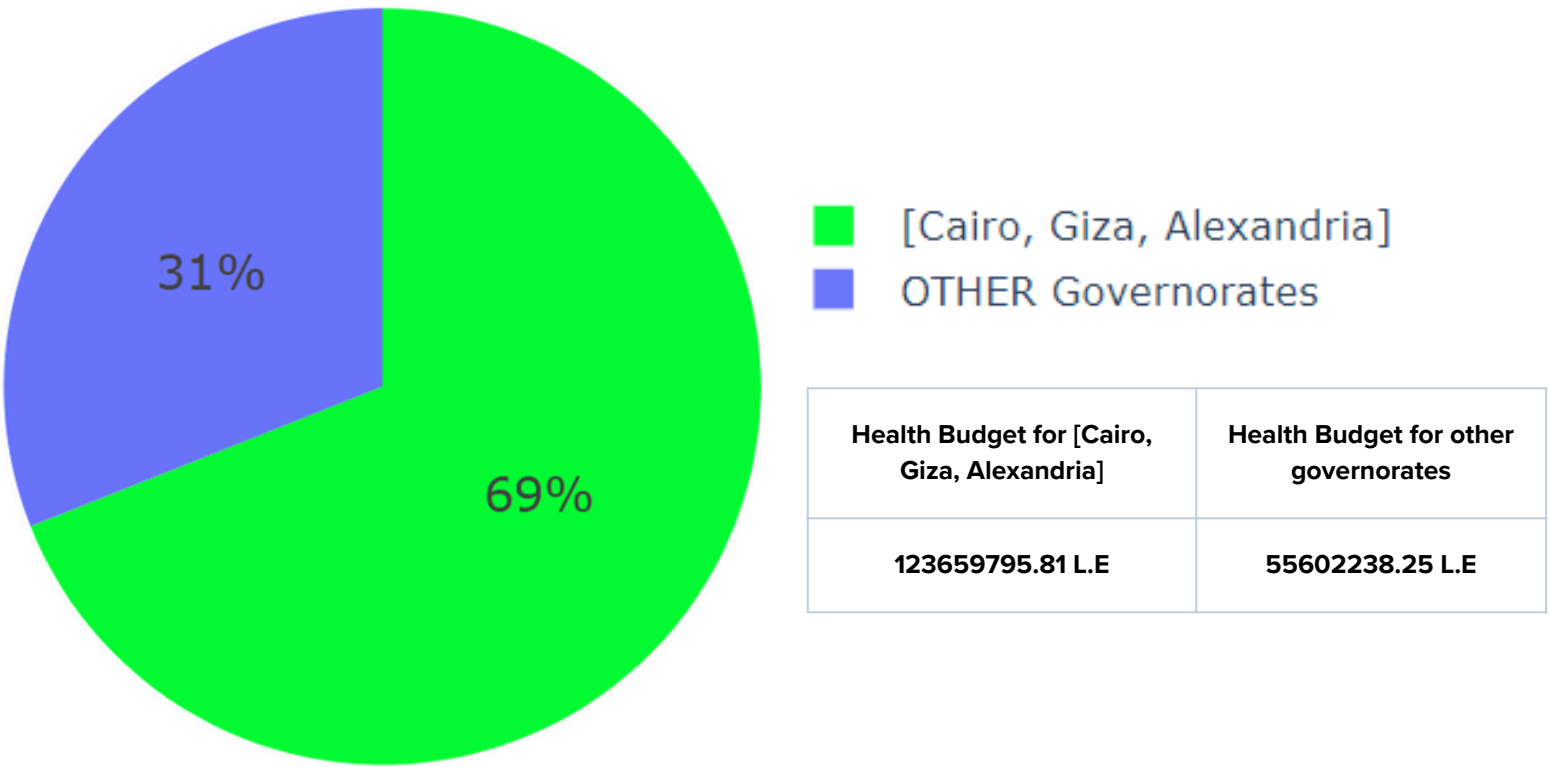
Total Eductional Budget [Cairo, Giza, Alexandria, Beheira] vs OTHER Governorates



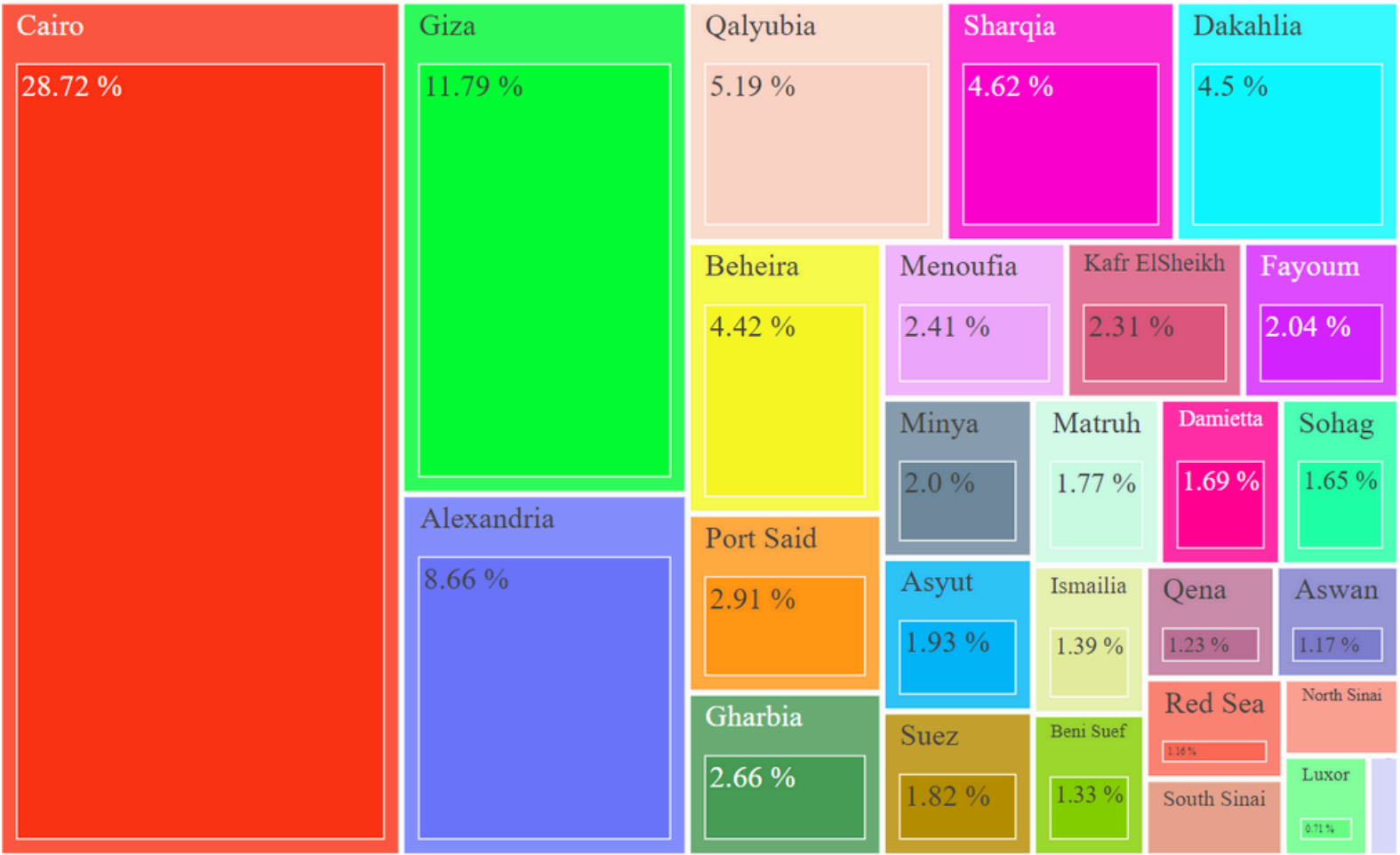
6.Health Care Budget For Each Governorate In Egypt



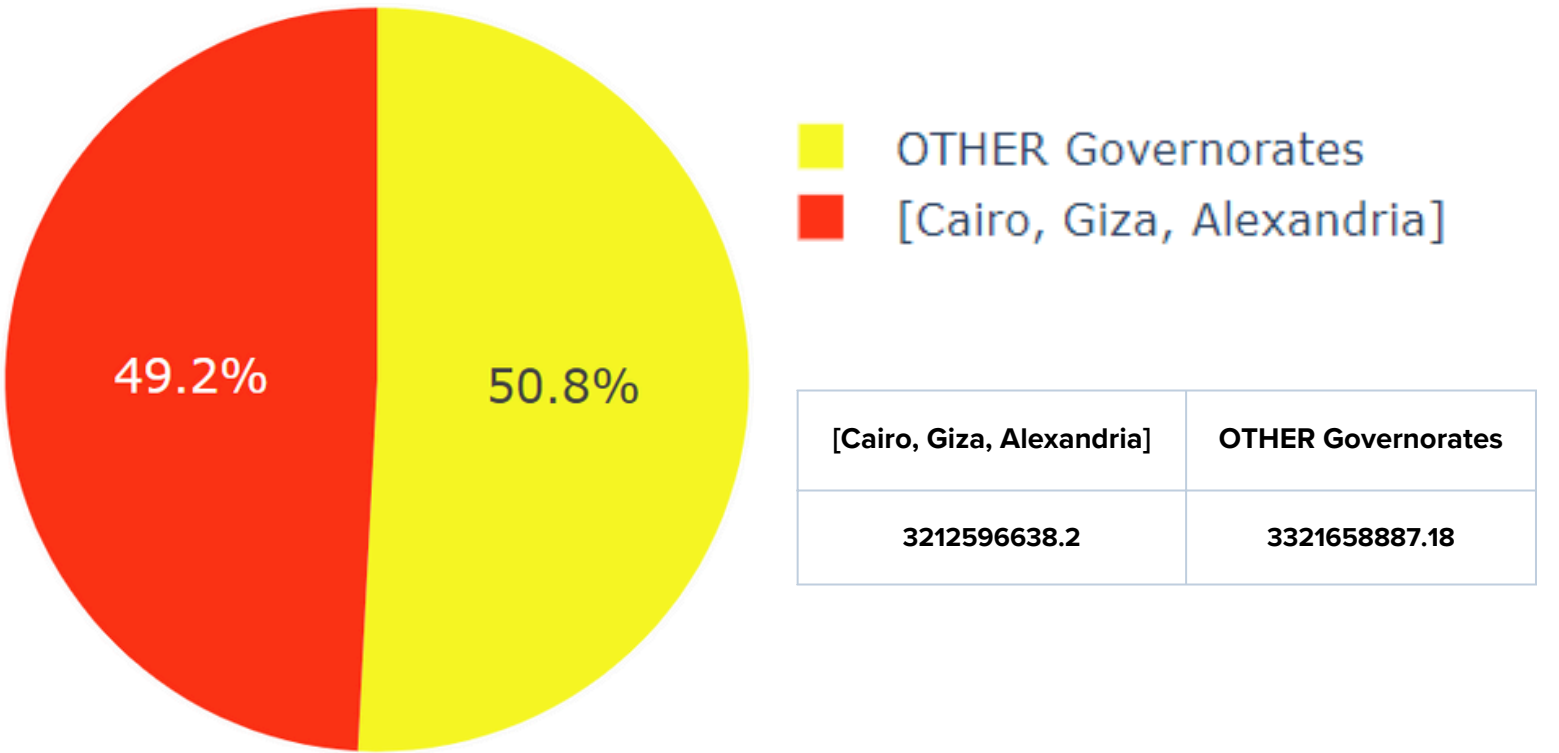
Percentage Of [Cairo, Giza, Alexandria] Health Budget vs OTHER Governorates



7.GDP For Each Governorate In Egypt



Percentage OF [Cairo, Giza, Alexandria] GDP vs OTHER Governorates



8.Profit Institutions Serving House Hold Sector Budget In Each Governorate In Egypt

