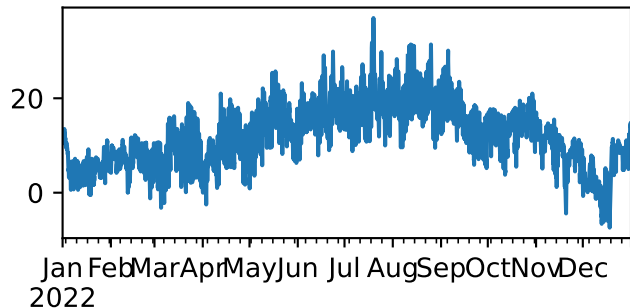
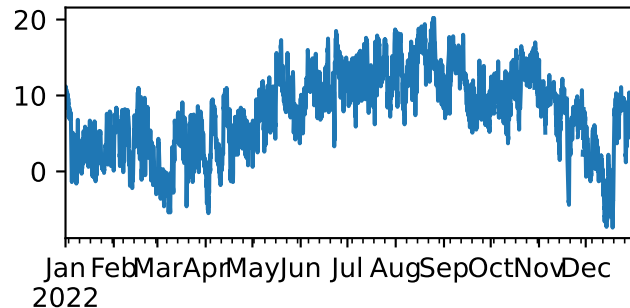


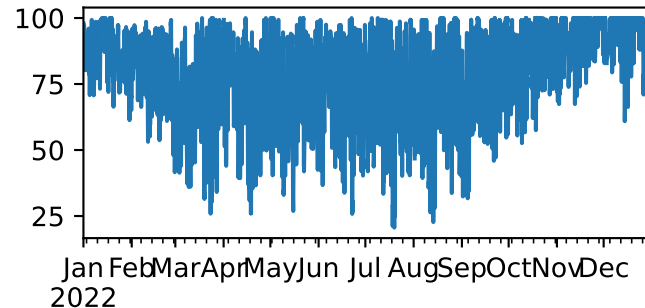
Dry bulb T [C]



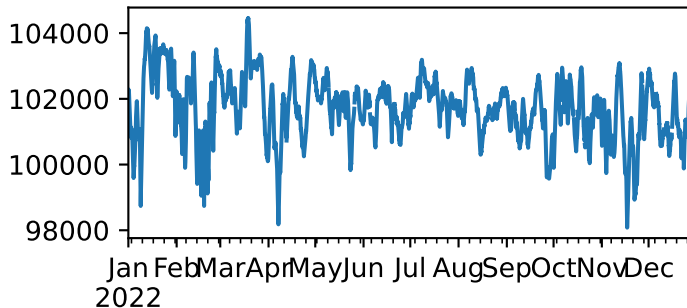
Dew point T [C]



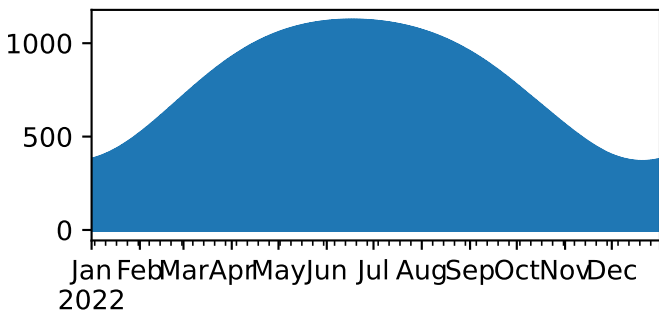
Rel Humidity [%]



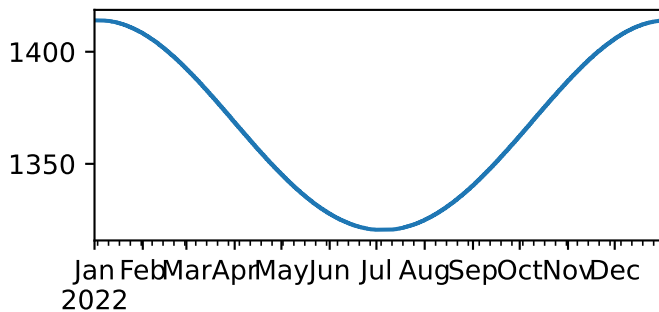
Atm pressure [Pa]



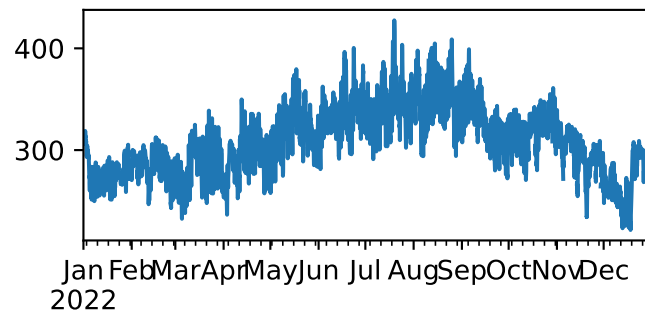
GHIe [Wh/m2]



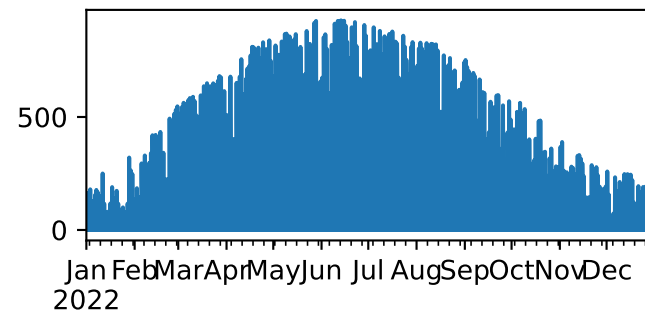
DNle [Wh/m2]



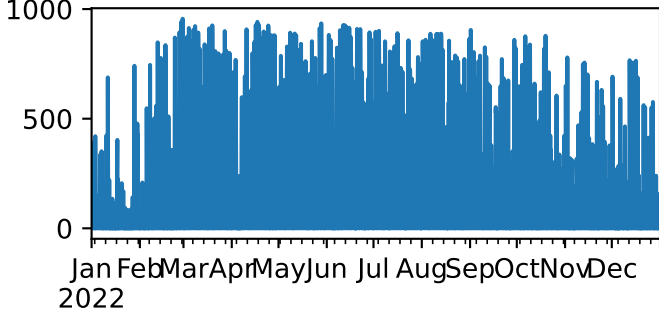
Infrared horiz rad [Wh/m2]



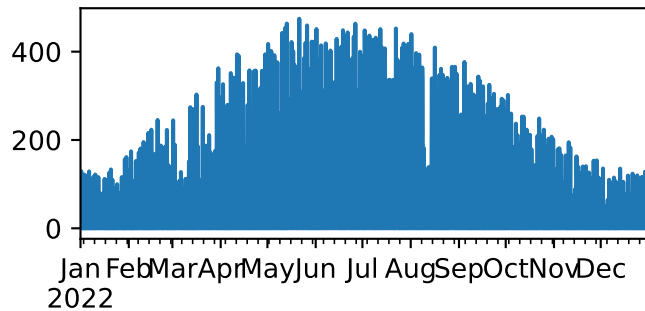
GHI [Wh/m2]




DNI [Wh/m2]




DHI [Wh/m2]




GHE [Ix]




DNE [Ix]



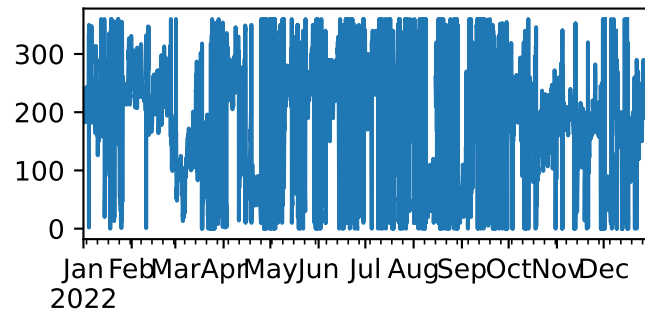
DHE [Ix]



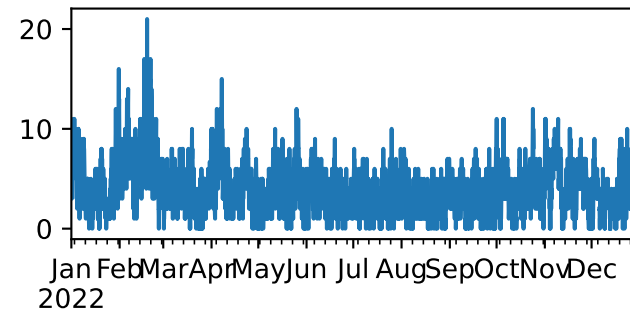
Zenith lum [cd/m2]



Wind direction [deg]



Wind speed [m/s]



Total sky cover

