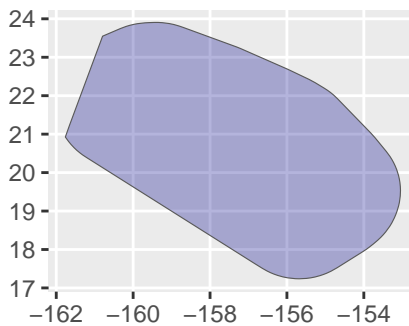
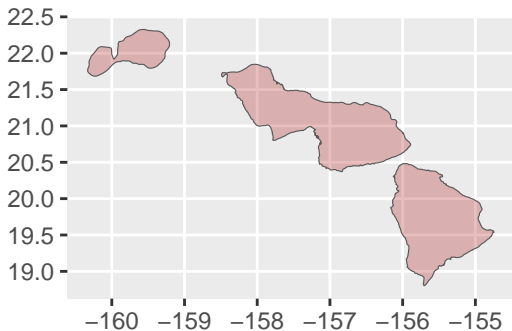


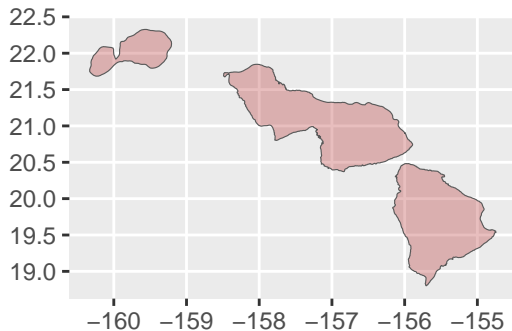
Individual geostrata to keep



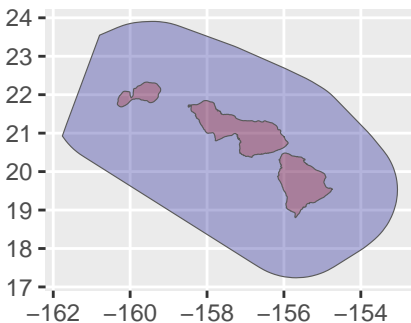
Geostrata to keep, after combining



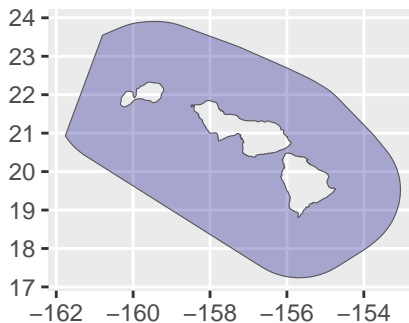
Individual geostrata to remove



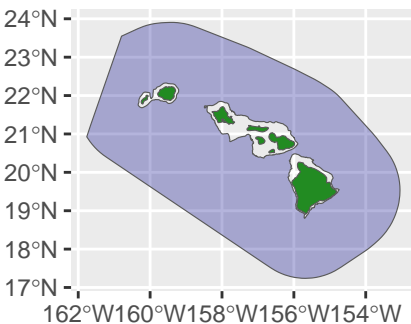
Geostrata to remove, after combining



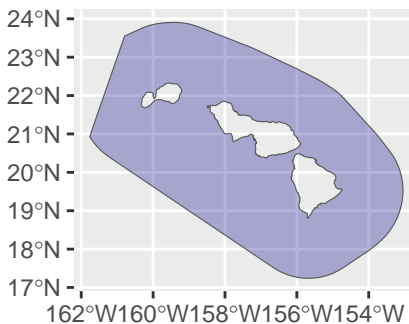
ata to keep (blue) shown with strata to remove (red)



Survey area after removing strata_remove



Survey area (blue) with land (green)



Final survey area after land removal