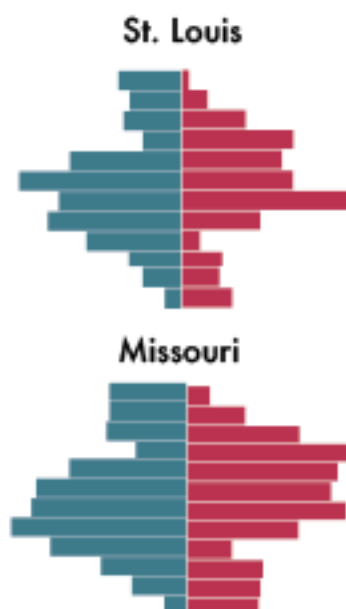
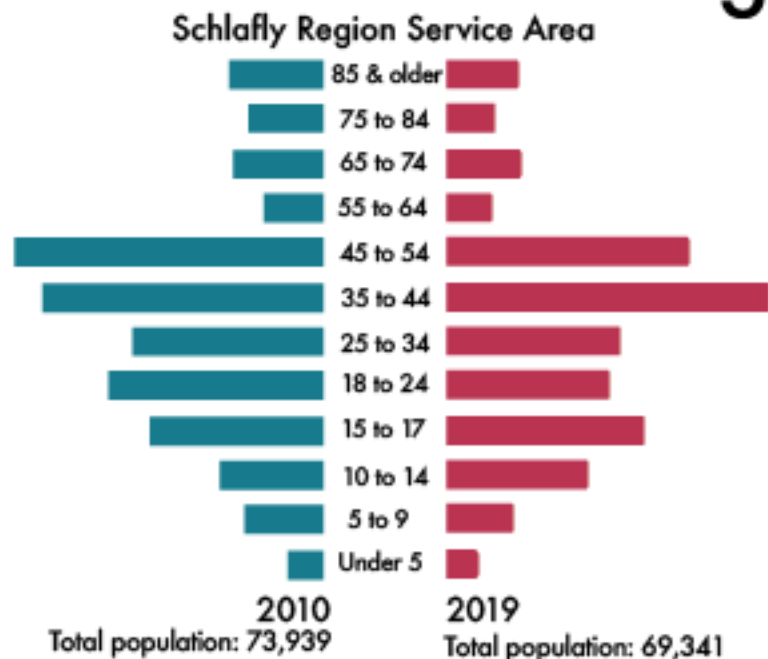
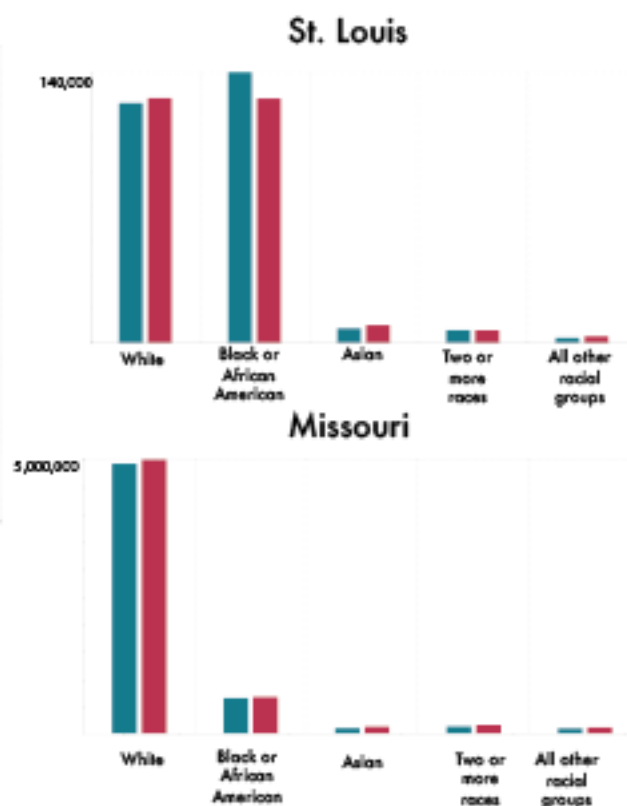
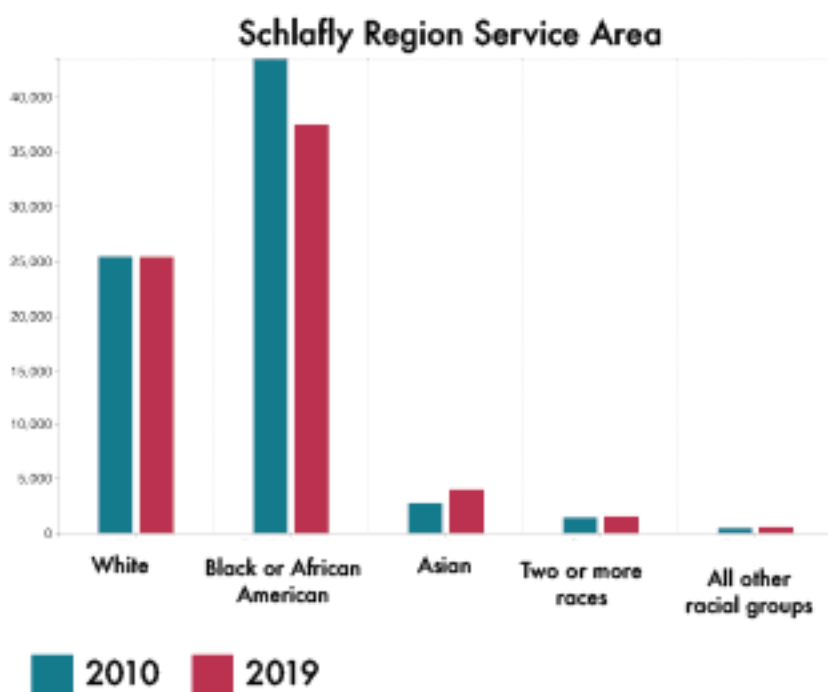


# Schlafly Region 2010-2019

## Age

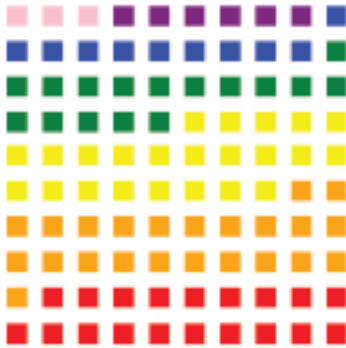


## Race

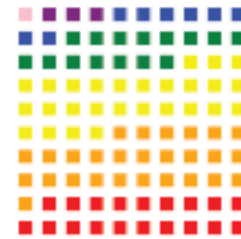


# Educational Attainment

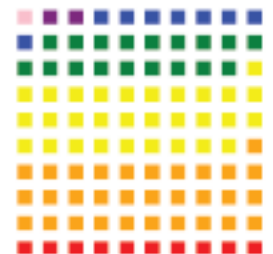

Schlafly Region Service Area  
2010 2019



St. Louis



Missouri



# Poverty

Schlafly Region Service Area

2010

31.88% below poverty line



2019

25% below poverty line



St. Louis

2010



2019

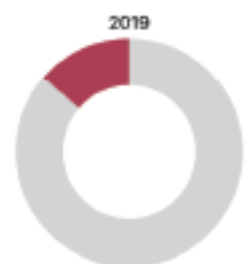


Missouri

2010



2019



26% below poverty line

21.8% below poverty line


16.2% below poverty line

15.8% below poverty line

# Snapshot of St. Louis City:

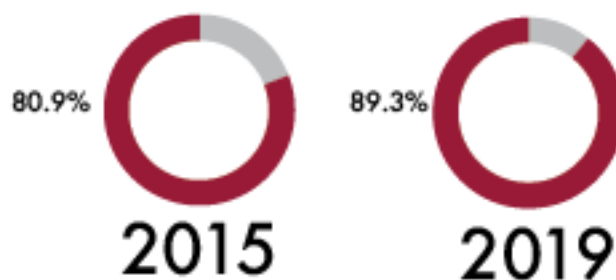
---

## How people commute to work:

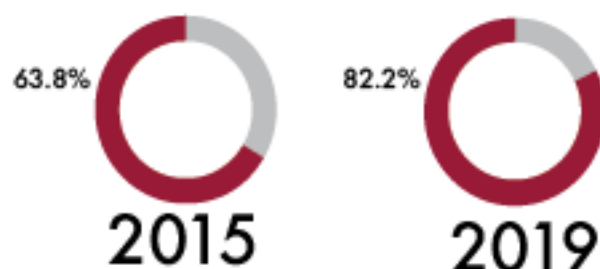


## Technology

### Access to a computer:

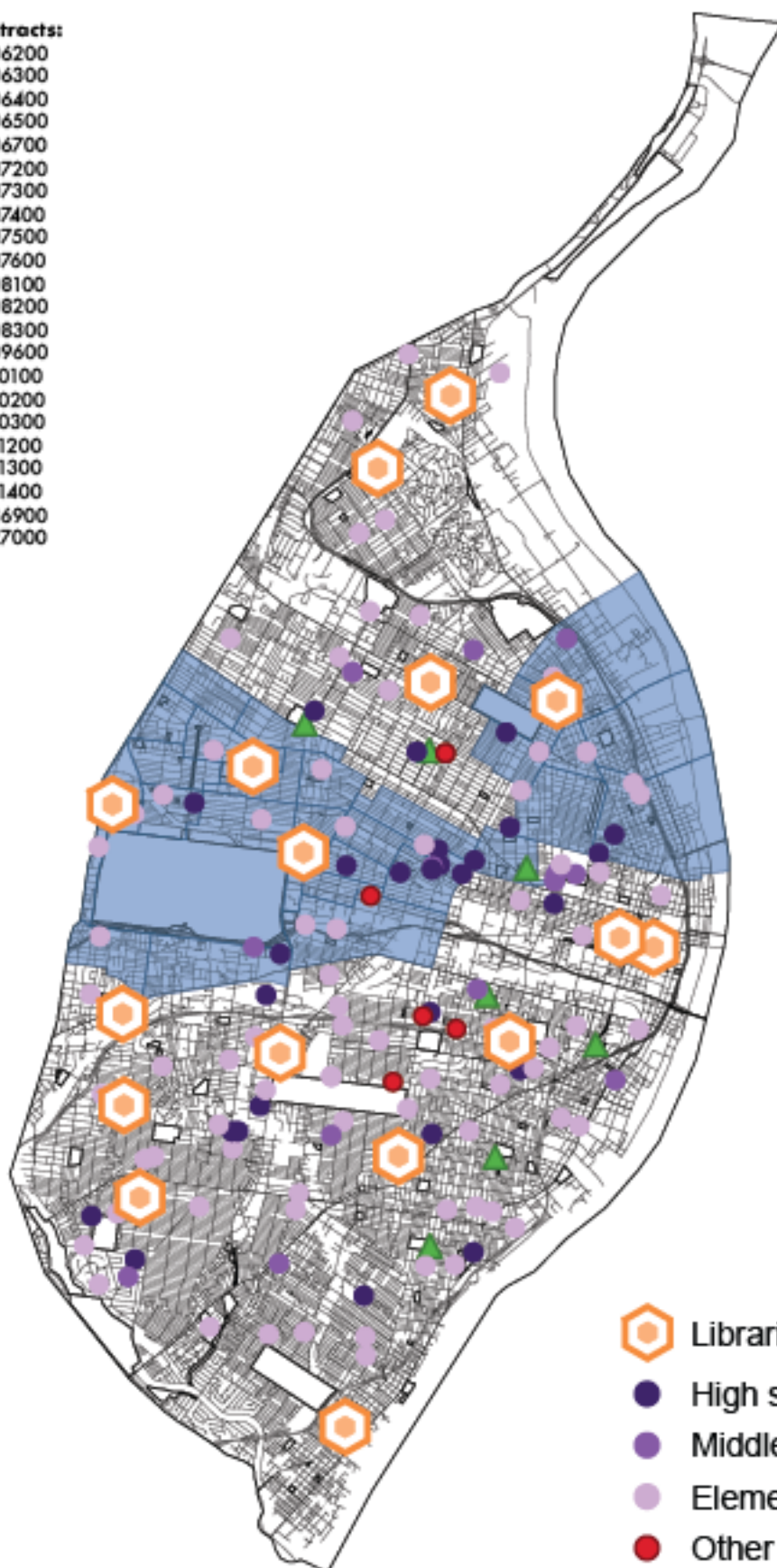








### Access to home internet:



**Census tracts:**

29510106200  
29510106300  
29510106400  
29510106500  
29510106700  
29510107200  
29510107300  
29510107400  
29510107500  
29510107600  
29510108100  
29510108200  
29510108300  
29510109600  
29510110100  
29510110200  
29510110300  
29510111200  
29510111300  
29510111400  
29510126900  
29510127000



-  Libraries
-  High schools
-  Middle schools
-  Elementary schools
-  Other K-12 schools
-  City Rec Centers