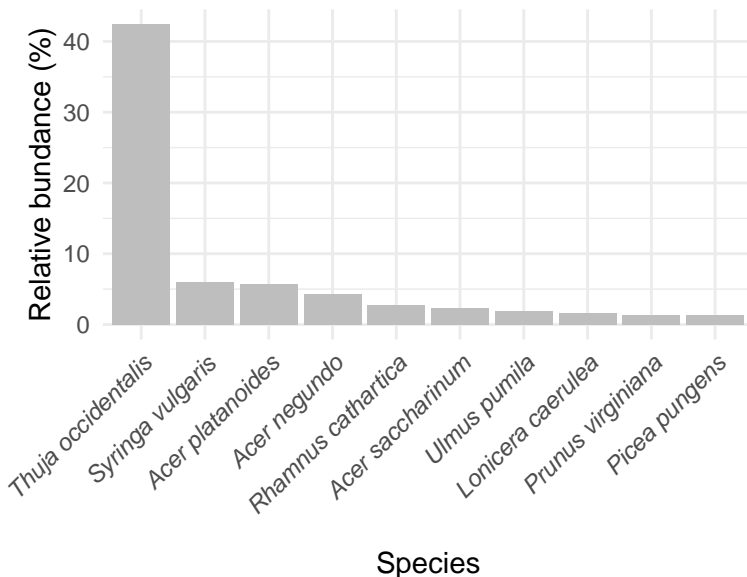
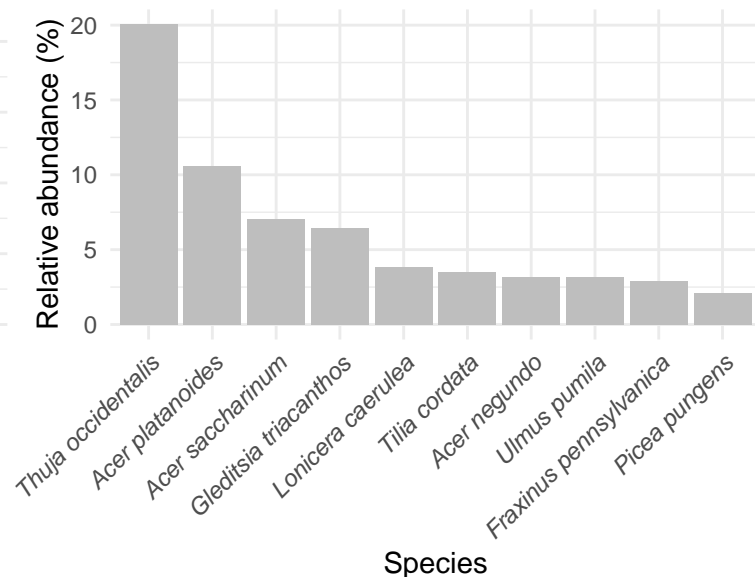


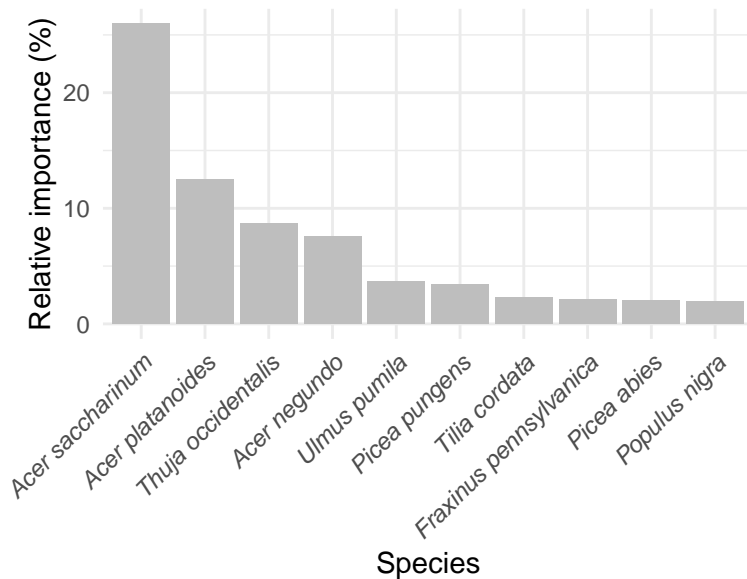
A: Private (Stem abundance)



B: Public (Stem abundance)



C: Private (Basal area)



D: Public (Basal area)

