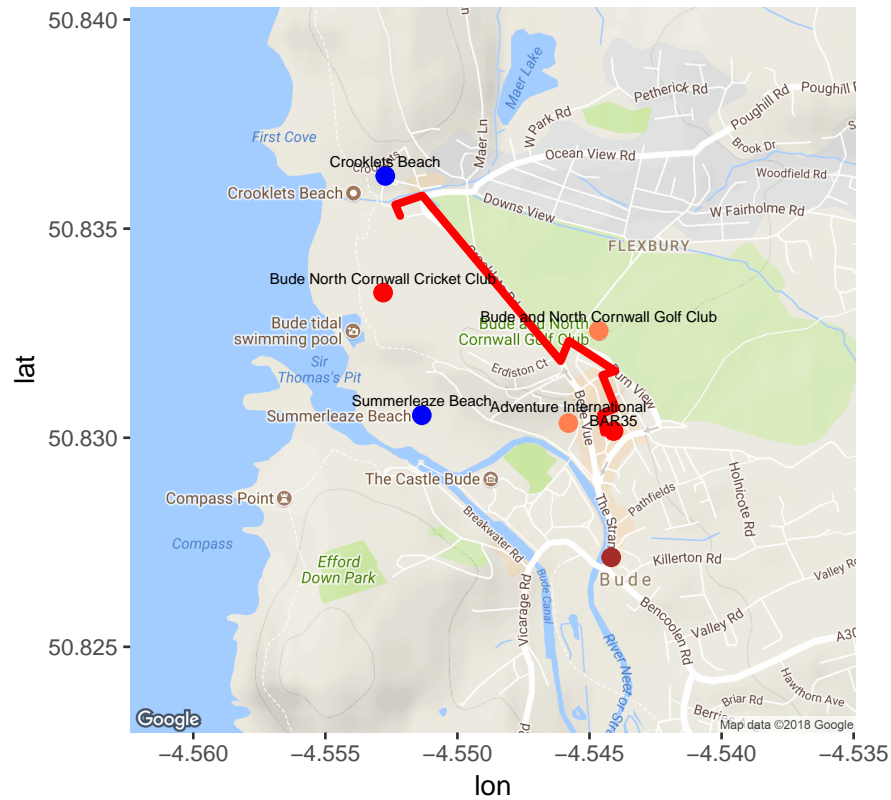


Homework 6 – Bude Map

Yue Wu

3/23/2018

Road Map and Vacation Spots in Bude, UK



Beaches:

Marked with blue points (Summerleaze Beach and Crooklets Beach).



Summerleaze Beach (left) and Crooklets Beach (right)

Vacation spots:

Marked with coral points (Bude and North Cornwall Golf Club and Adventure International).



Bude and North Cornwall Golf Club (left) and Adventure International (right)

Route

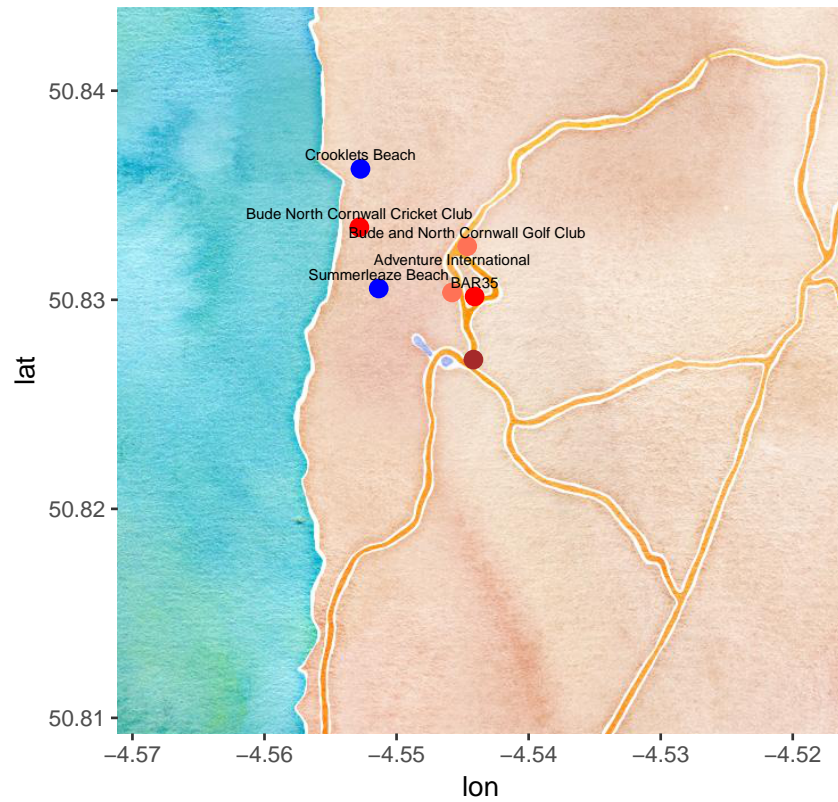
In the road map, the pub (Bar 35) and Bude North Cornwall Cricket Club are marked with red points. The red path shows the route between them.



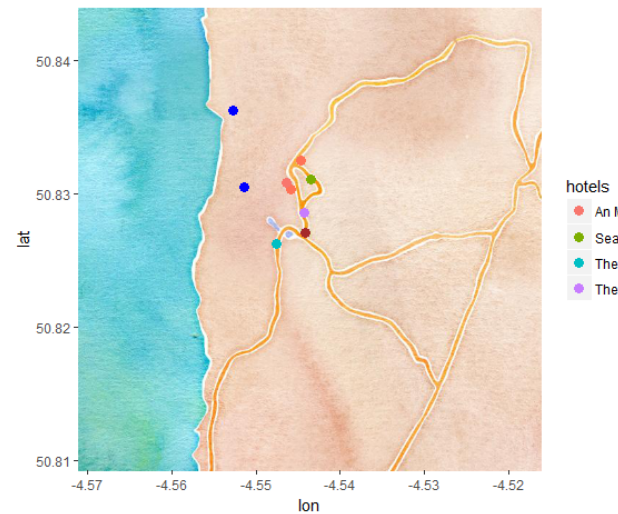
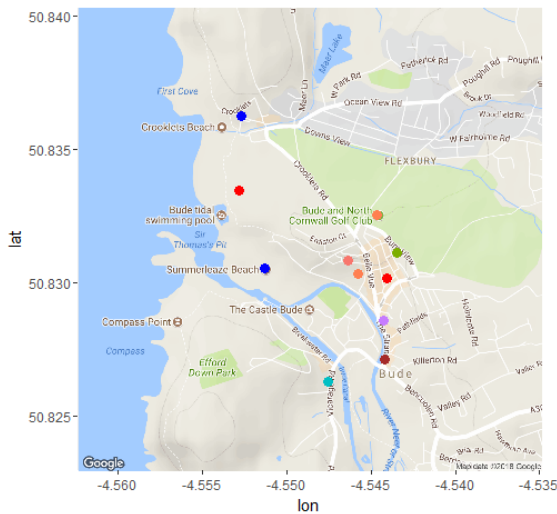
Bar35 (left) and North Cornwall Cricket Club (right)

Watercolor Map

Here is the watercolor map with the same marked locations:



Eventually, here the maps updated from Francesco Ignazio Re as the second part of the assignment, showing a few hotels of the area along with their names.



Below, the pictures of the hotels displayed in the map:



First figure: Hotel An Mor

Second figure: Sea Jade Guest House

Third figure: The Brendon Arms

Fourth figure: The Globe Hotel