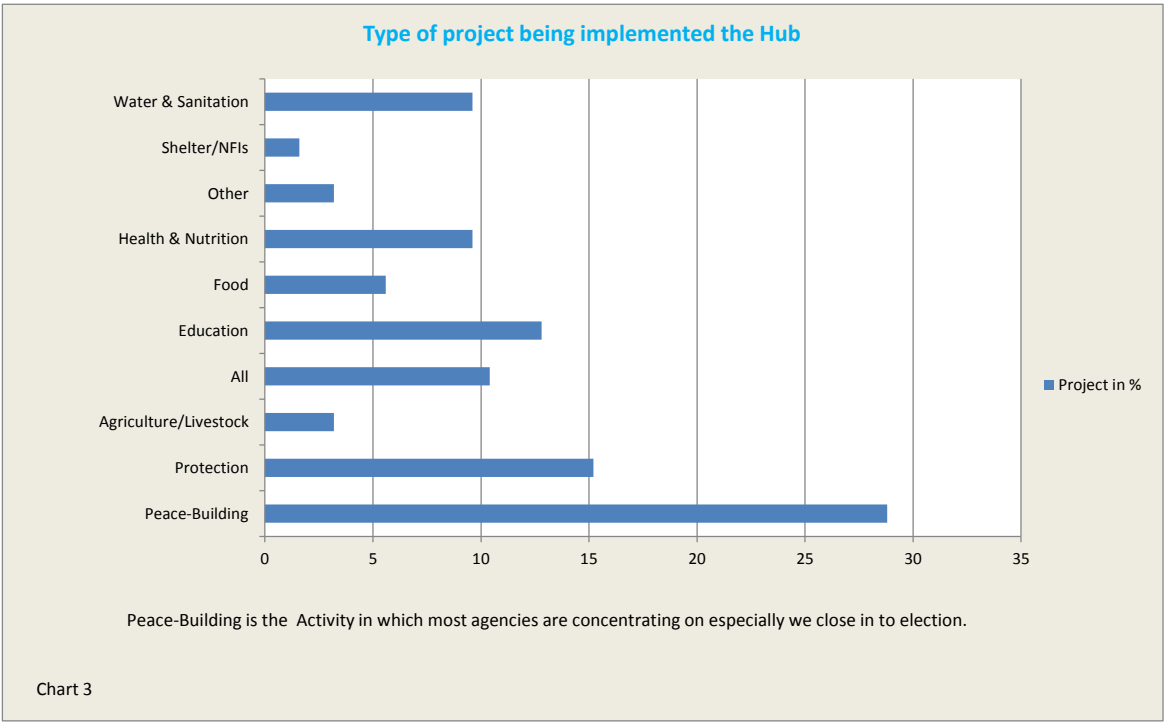
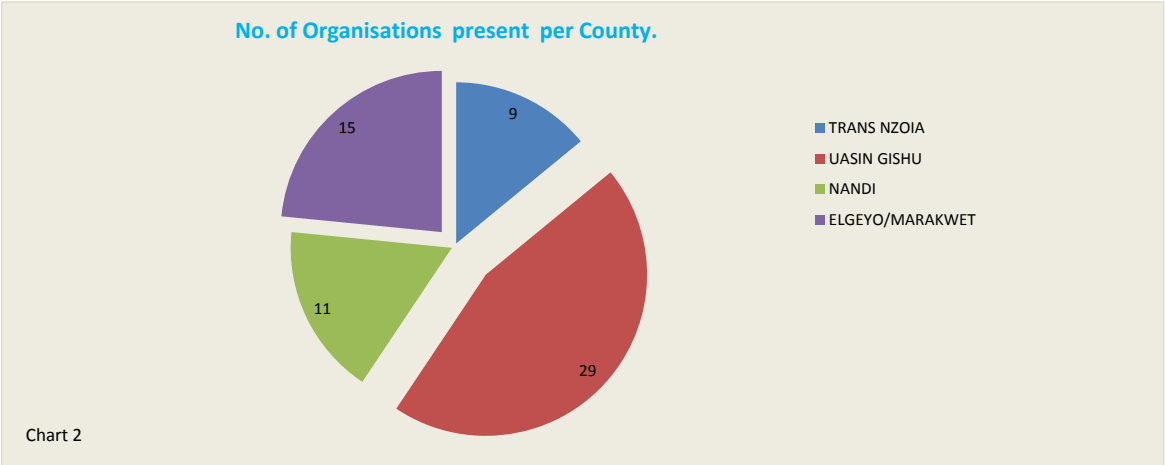
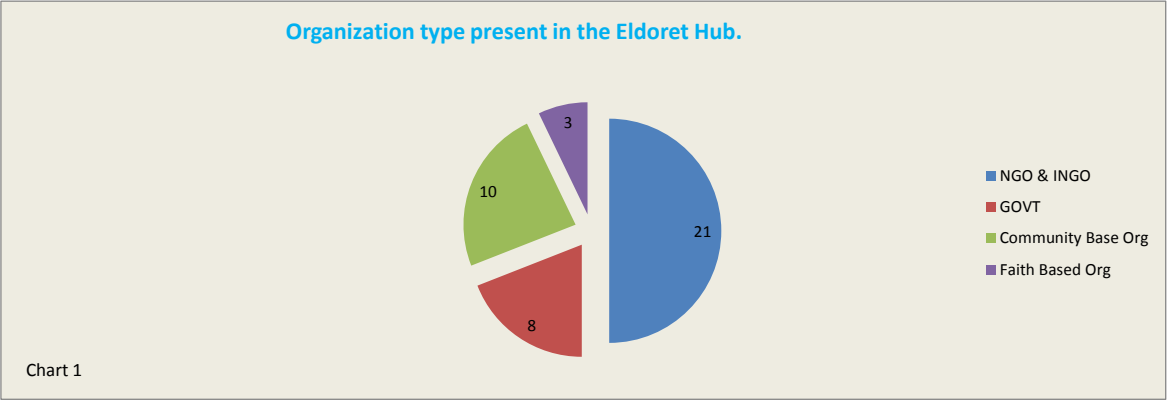


4W Matrix Analysis for the Eldoret Hub (Uasin Gishu, Trans Nzoia, Nandi and Elgeyo-Marakwet )as of 11th Jan 2013.



Concentration of projects per County in %

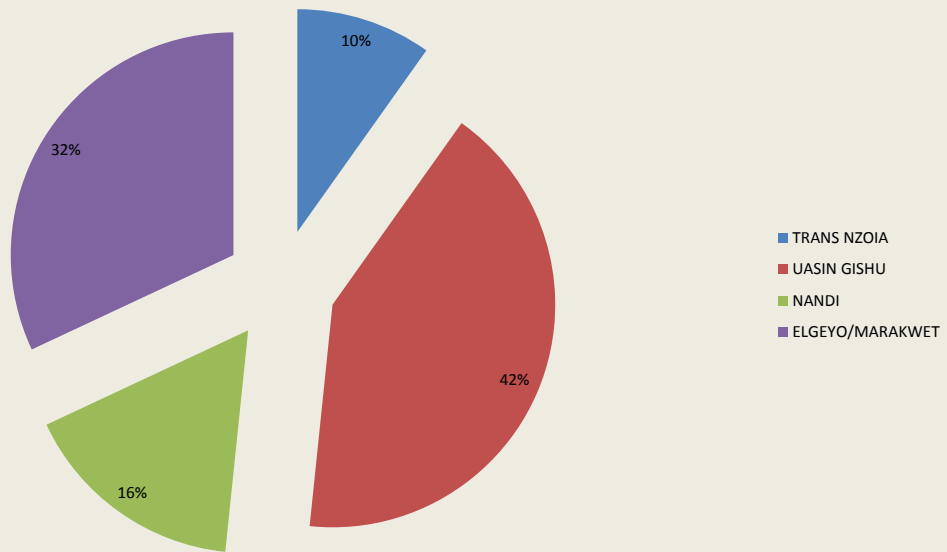


Chart 4