

PAGE ONE

2 modes of
interaction
↳ next button
↳ translate button

background
↳ vignette w/
RGB(39,120,186)
in the center
↳ Red ~ (250,26,9)



picture
of me!

button, to the next
page

translates the
entire site

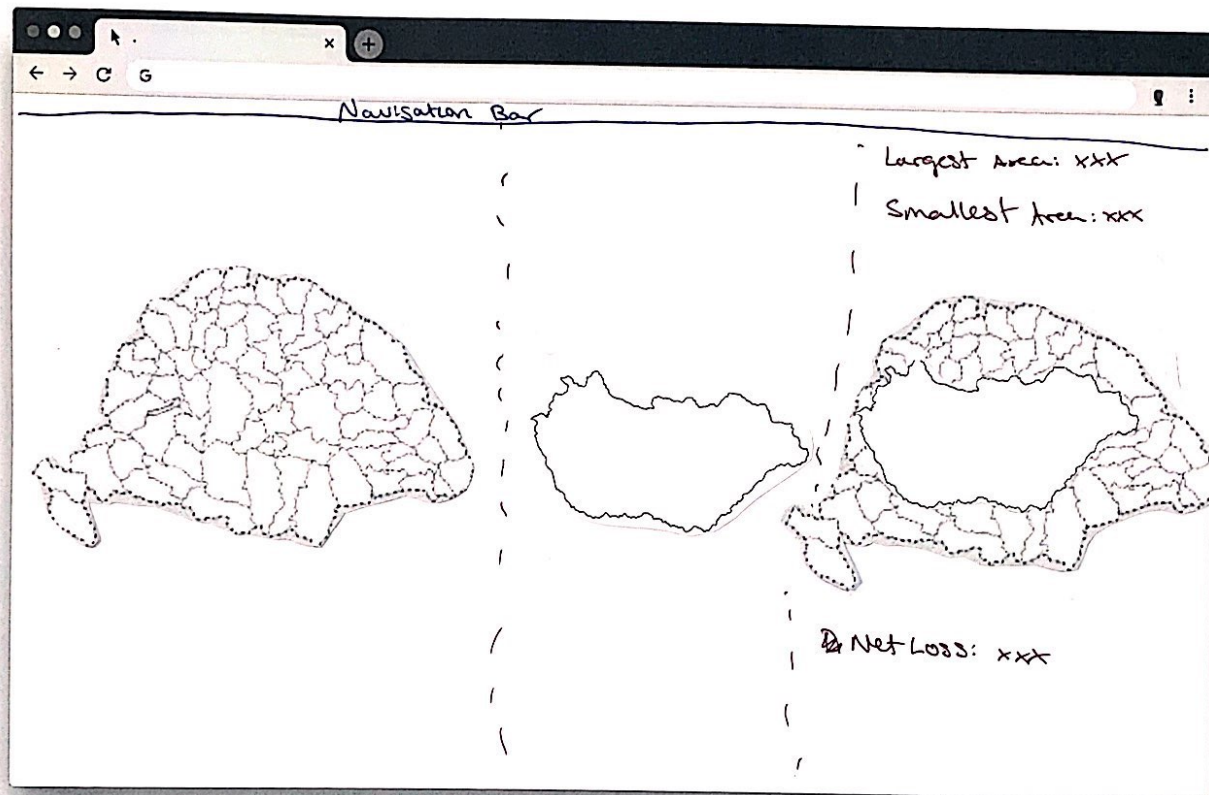
based on
"Soro S-Tori"
posters



PAGE TWO

★Scrolling

Scrolling Map



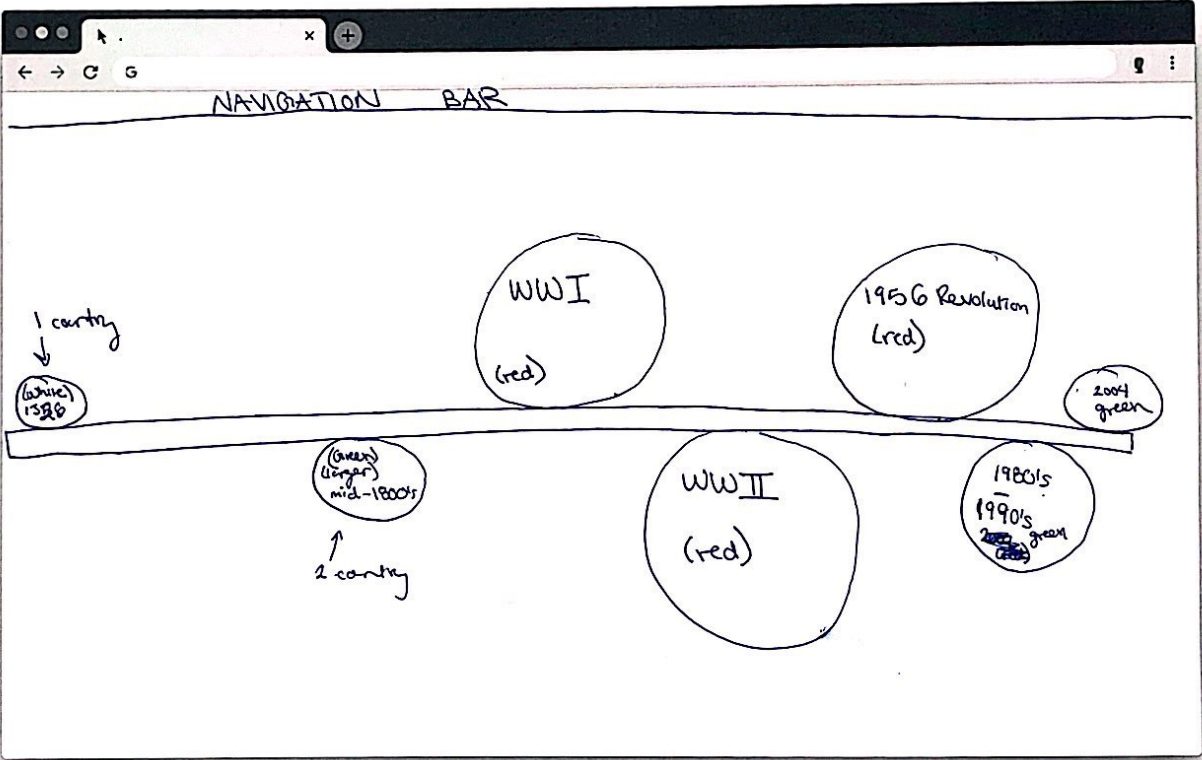
Same

Blue background
(from before)

Country → transition
from white → red
(most current is
red) (same red
from before)

Scrolling shows the change of the borders, final image
is an overlay ... showing the difference of areas.

PAGE THREE → Timeline (w/ Bubbles = migration)



→ Hover over bubbles to show countries people migrated to.

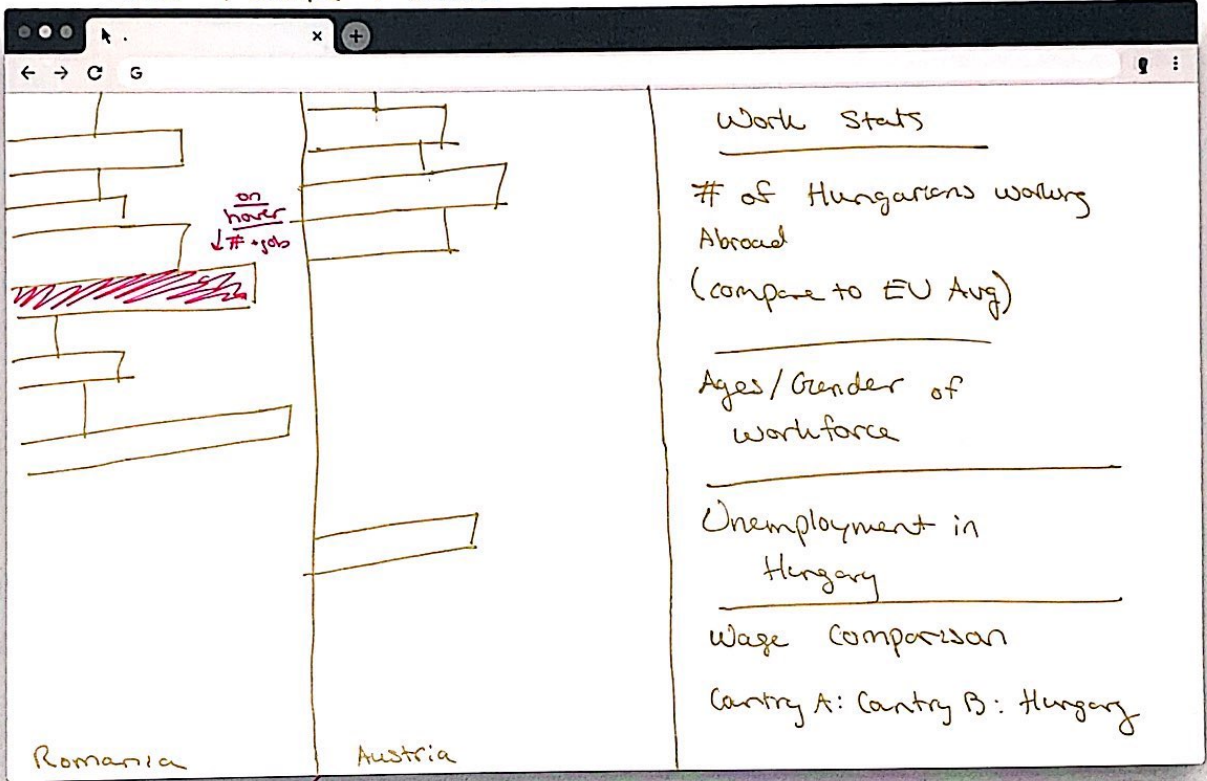
→ Click on orb
→ shows another set of orbs sized based on # migrated



→ Colors based on reason moved for small orbs

✶ Hover

PAGE FOUR => Work

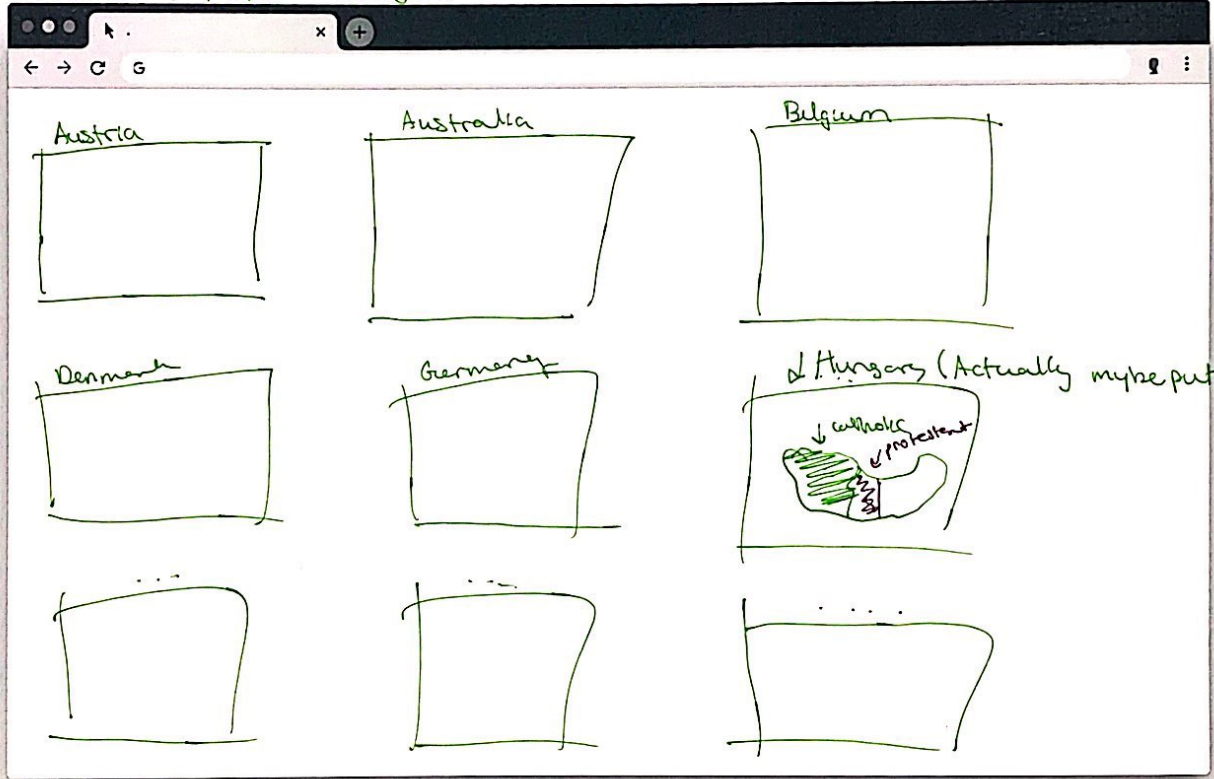


try to
line up
the industries/jobs

[surrounding space is for further explanation of your
visuals/website prototype/interactions/transitions]

Click

PAGE FIVE → Religion

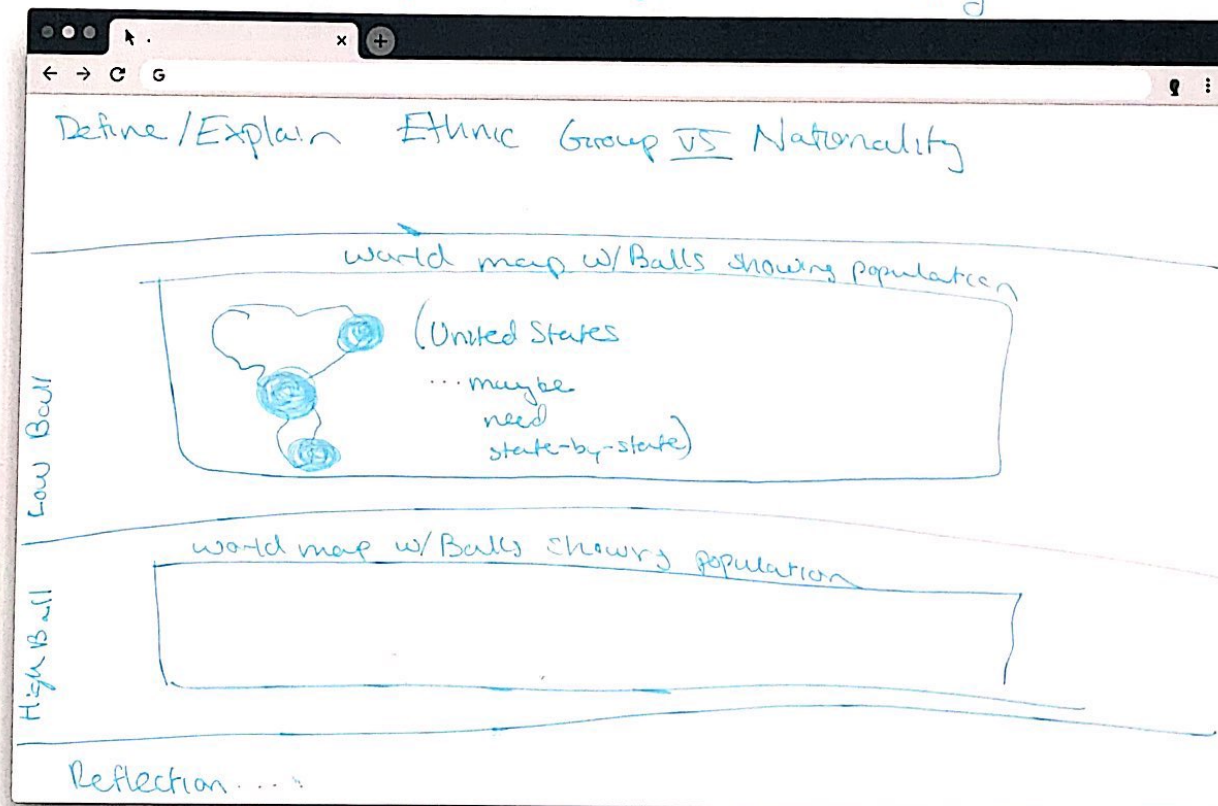


... have the other countries be click to enlarge... color country based on dominant Hungarian population religions.

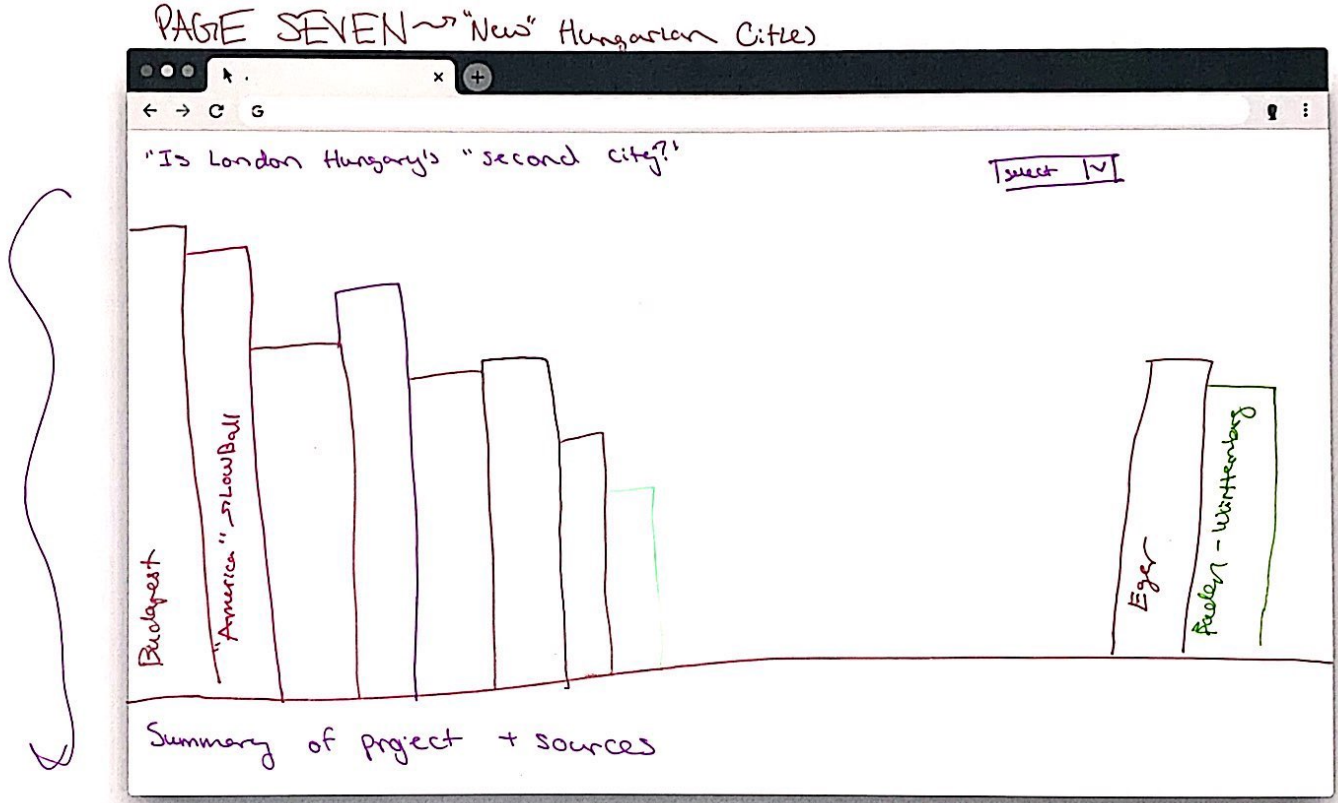
*Scrolling... to
make "bulbs" (?)
appear ✓

PAGE SIX → "Hungarians" Living Outside of Hungary

Scrolling



★Click
★Have
★Select



Compare populations here ... summarize it all