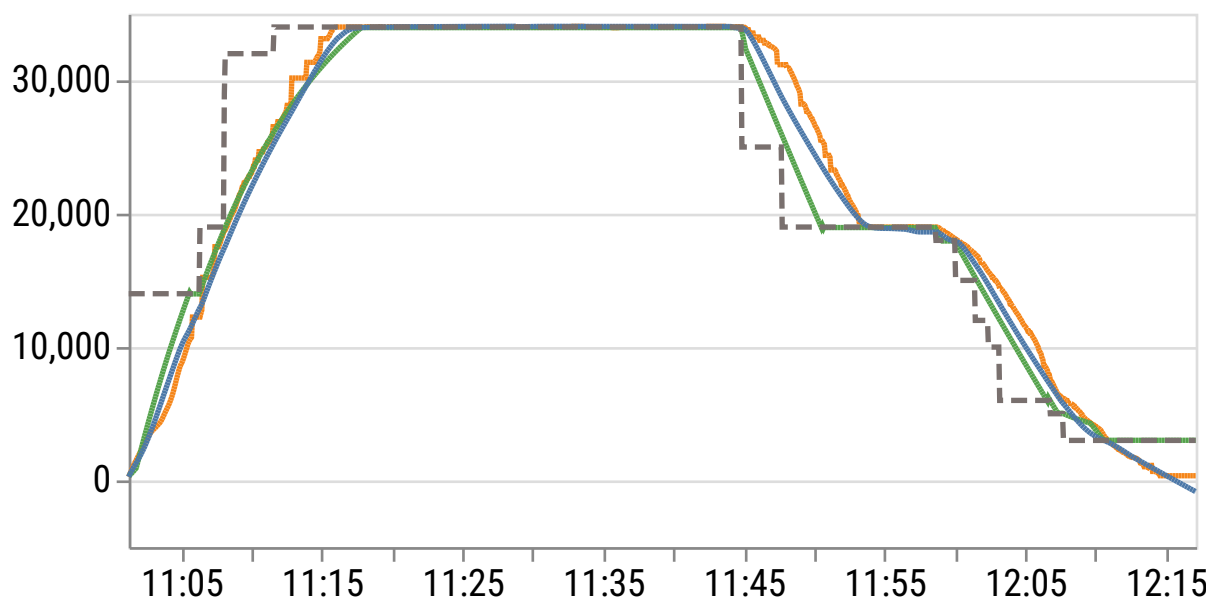
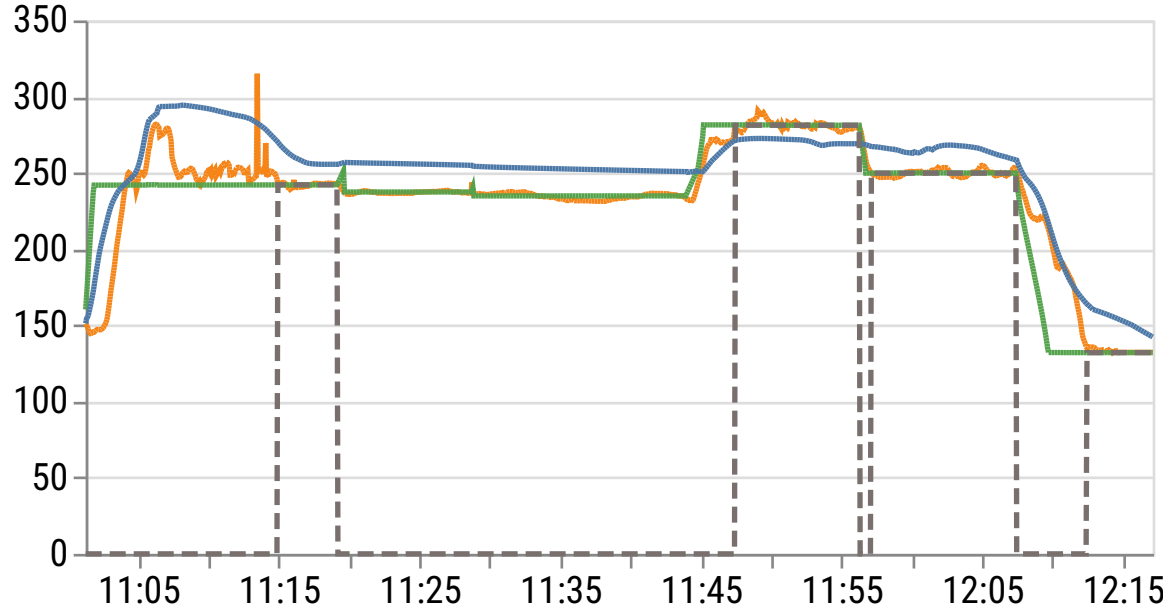


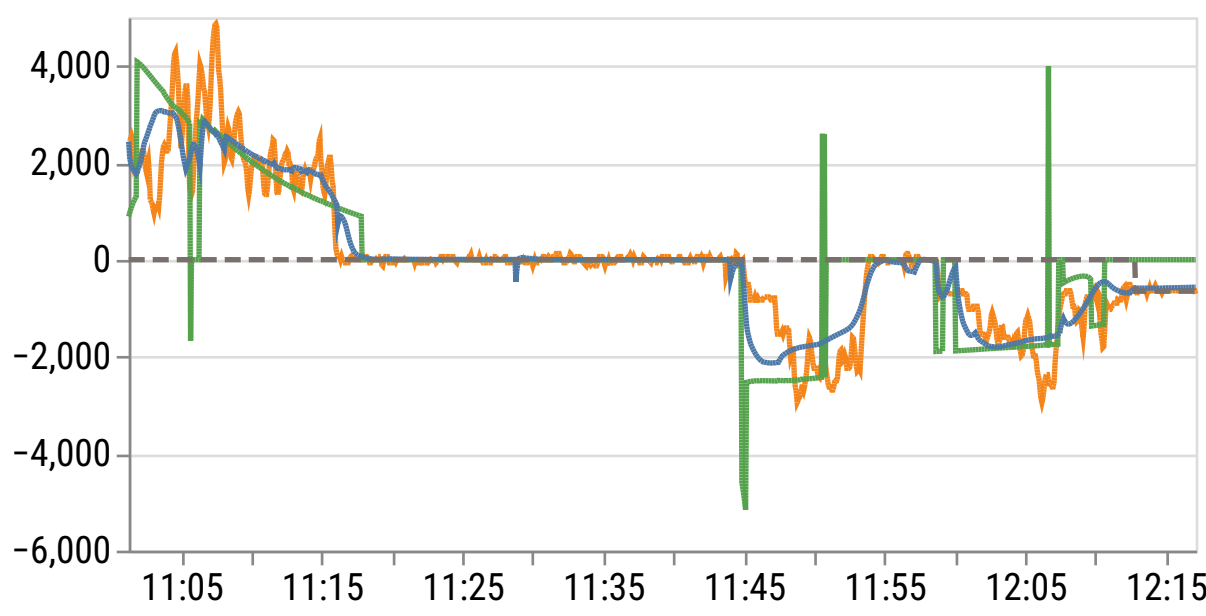
altitude (in ft)



CAS (in kts)



vertical speed (in ft/min)



selected predicted observed BADA