

Map data ©2021 Google 20 mi

New York























Get on FDR Dr from Spruce St and Frankfort St


















4 min (0.9 mi)

- ↑ 1. Head southeast on Steve Flanders Square toward Centre St
⚠ Restricted usage road
197 ft
- ➡ 2. Turn right onto Park Row
115 ft
- ⬅ 3. Turn left onto Spruce St
0.2 mi
- ⬅ 4. Turn left onto Gold St
115 ft
- ➡ 5. Turn right onto Frankfort St
0.2 mi
- ⬅ 6. Turn left onto Pearl St
30 ft
- ⬆ 7. Take the F. D. R Drive North ramp
0.5 mi



Continue on FDR Dr. Take I-95 N, CT-15 N, I-91 N, I-84 E and I-90 E to North St in Boston. Take exit 17 from I-93 N




3 hr 27 min (214 mi)

-  8. Merge onto FDR Dr
7.7 mi
-  9. Use the left lane to take exit 17 for Robert F Kennedy Bridge toward I-278/Bruckner Expwy/Grand Central Pkwy
 Toll road
0.4 mi
-  10. Continue onto Robert F. Kennedy Bridge
 Toll road
0.3 mi
-  11. Use the left lane to take the I-278 E exit toward I-87 N/Bronx
 Toll road
259 ft
-  12. Keep right and merge onto I-278 E
 Toll road
0.7 mi
-  13. Use the right 2 lanes to take exit Interstate 278 toward New Haven
0.4 mi
-  14. Continue onto I-278 E
4.5 mi
-  15. Continue onto I-95 N
1.1 mi
-  16. Keep left to stay on I-95 N
0.9 mi
-  17. Keep left to stay on I-95 N
 Toll road
 Entering Connecticut
44.0 mi
-  18. Take exit 27A for CT-25/CT-8 toward Trumbull/Waterbury
0.5 mi
-  19. Continue onto CT-25 N/CT-8 N
3.3 mi
-  20. Use the right 2 lanes to take the CT-8 N exit toward CT-15 N/Shelton/Waterbury
0.3 mi
-  21. Continue onto CT-8 N
1.3 mi
-  22. Take exit 9 to merge onto CT-15 N/Merritt Pkwy toward CT-15
 Continue to follow CT-15 N
30.8 mi

-  23. Take exit 68 N-E to merge onto I-91 N toward CT-66 E/Hartford/Middletown
17.0 mi
-  24. Use the left 2 lanes to take exit 29 for U.S.5 N/Connecticut 15 N/I-84 E toward E Hartford/Boston
0.5 mi
-  25. Merge onto US-5 N
0.3 mi
-  26. Continue onto CT-15 N
0.8 mi
-  27. Use the left 2 lanes to merge onto I-84 E toward Boston
 Toll road
 Entering Massachusetts
41.5 mi
-  28. Use the right 2 lanes to merge onto I-90 E toward Boston/N.H. - Maine
 Toll road
27.8 mi
-  29. Keep left to stay on I-90 E
 Toll road
28.1 mi
-  30. Use the middle lane to take exit 134A-134B-134C for I-93 S/I-93 N toward Quincy/Concord
 Toll road
495 ft
-  31. Use the right lane to continue toward I-93 N
 Toll road
397 ft
-  32. Keep right at the fork to continue on Exit 134B, follow signs for I-93 N/Concord NH and merge onto I-93 N
1.0 mi
-  33. Take exit 17 for Government Center toward Quincy Market
0.3 mi

Continue on North St. Take Congress St and Court St to Cambridge St

- 3 min (0.5 mi)
-  34. Keep left at the fork to continue on North St, follow signs for Financial Dist/Gov't Ctr
0.2 mi
-  35. Turn left onto Congress St
0.1 mi

-  36. Turn right before Brookline Bank
-
- 253 ft
-  37. Continue onto Court St
-
- 0.1 mi
-  38. Continue onto Cambridge St
-
- 59 ft

Boston

Massachusetts

These directions are for planning purposes only. You may find that construction projects, traffic, weather, or other events may cause conditions to differ from the map results, and you should plan your route accordingly. You must obey all signs or notices regarding your route.