

Stringybark Hill

Scale 1:5000
Contour interval 5m

- MTB-O Legend**
OK to ride on
- road: sealed
 - track: fast riding
 - track: medium riding
 - track: slow riding
 - track: very slow riding
 - path: fast riding
 - path: medium riding
 - path: slow riding
 - path: very slow riding
 - crossing, obstacle
 - liner open, fast riding
 - liner open, medium
 - liner open, slow
 - liner open, very slow
 - open ridable land
 - rough open, ridable
 - ridable forest
 - paved area

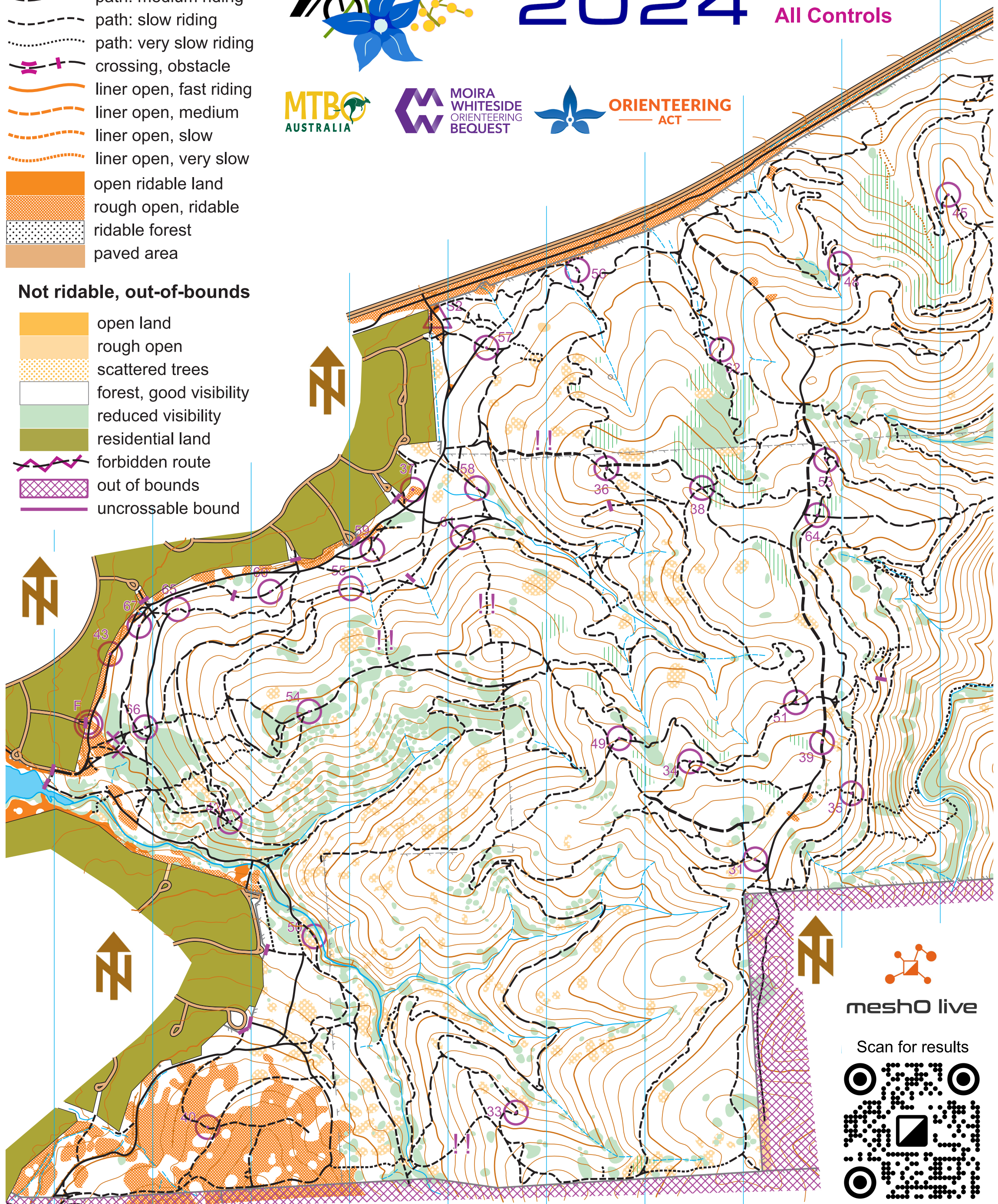


MTBO 2024




2024 MTBO Carnival and Championship MIDDLE
19 Oct, 2024, Saturday
Emergency contact 04 12 308 310
All Controls

- Not ridable, out-of-bounds**
- open land
 - rough open
 - scattered trees
 - forest, good visibility
 - reduced visibility
 - residential land
 - forbidden route
 - out of bounds
 - uncrossable bound




meshO live



Stringybark Hill

Scale 1:5000
Contour interval 5m

- MTB-O Legend**
OK to ride on
- road: sealed
 - track: fast riding
 - track: medium riding
 - track: slow riding
 - track: very slow riding
 - path: fast riding
 - path: medium riding
 - path: slow riding
 - path: very slow riding
 - crossing, obstacle
 - liner open, fast riding
 - liner open, medium
 - liner open, slow
 - liner open, very slow
 - open ridable land
 - rough open, ridable
 - ridable forest
 - paved area



MTBO 2024

2024 MTBO Carnival and Championship MIDDLE

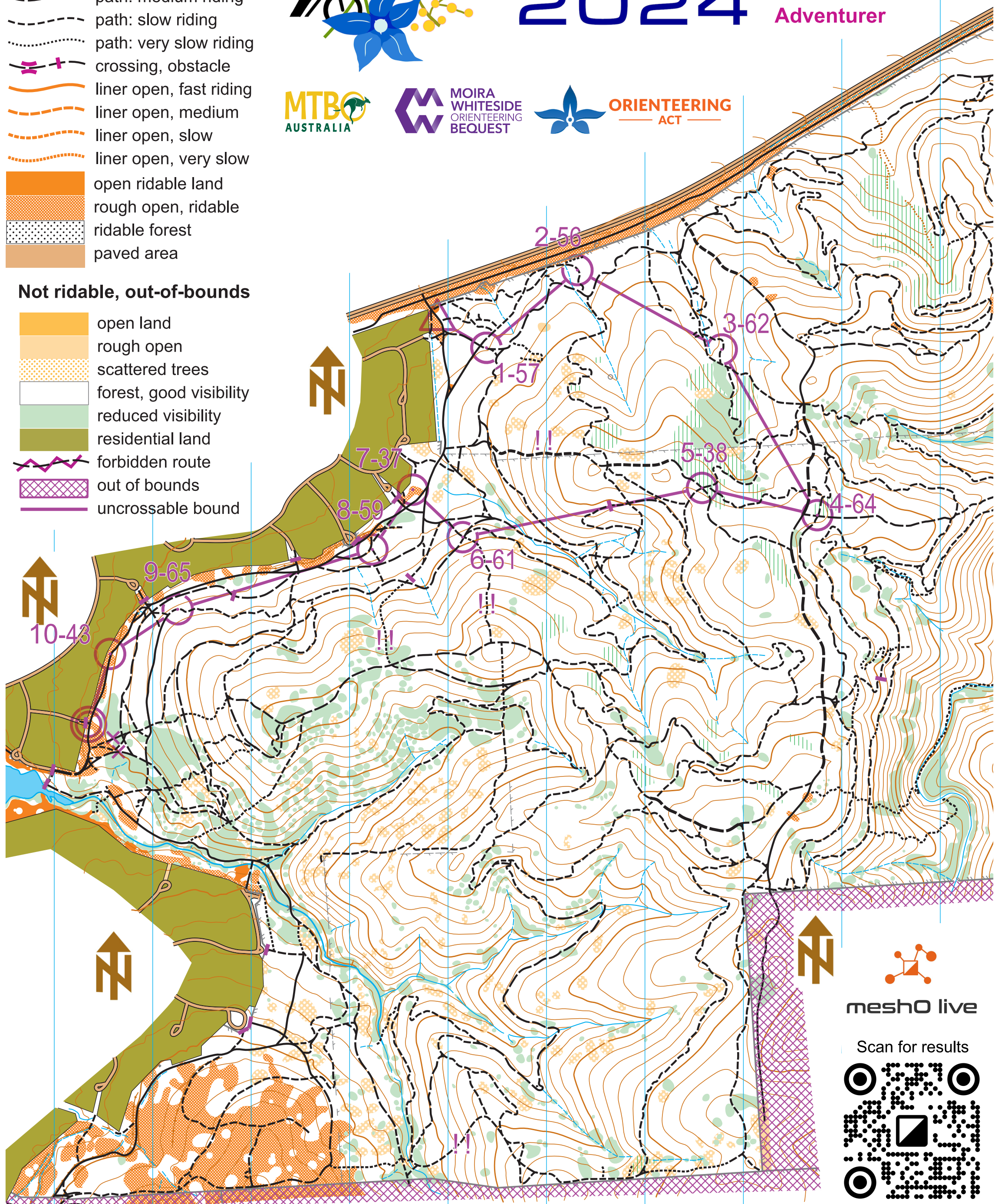
19 Oct, 2024, Saturday

Emergency contact 04 12 308 310

Adventurer




- Not ridable, out-of-bounds**
- open land
 - rough open
 - scattered trees
 - forest, good visibility
 - reduced visibility
 - residential land
 - forbidden route
 - out of bounds
 - uncrossable bound



meshO live

Scan for results



Stringybark Hill

Scale 1:5000
Contour interval 5m

- MTB-O Legend**
OK to ride on
- road: sealed
 - track: fast riding
 - track: medium riding
 - track: slow riding
 - track: very slow riding
 - path: fast riding
 - path: medium riding
 - path: slow riding
 - path: very slow riding
 - crossing, obstacle
 - liner open, fast riding
 - liner open, medium
 - liner open, slow
 - liner open, very slow
 - open ridable land
 - rough open, ridable
 - ridable forest
 - paved area

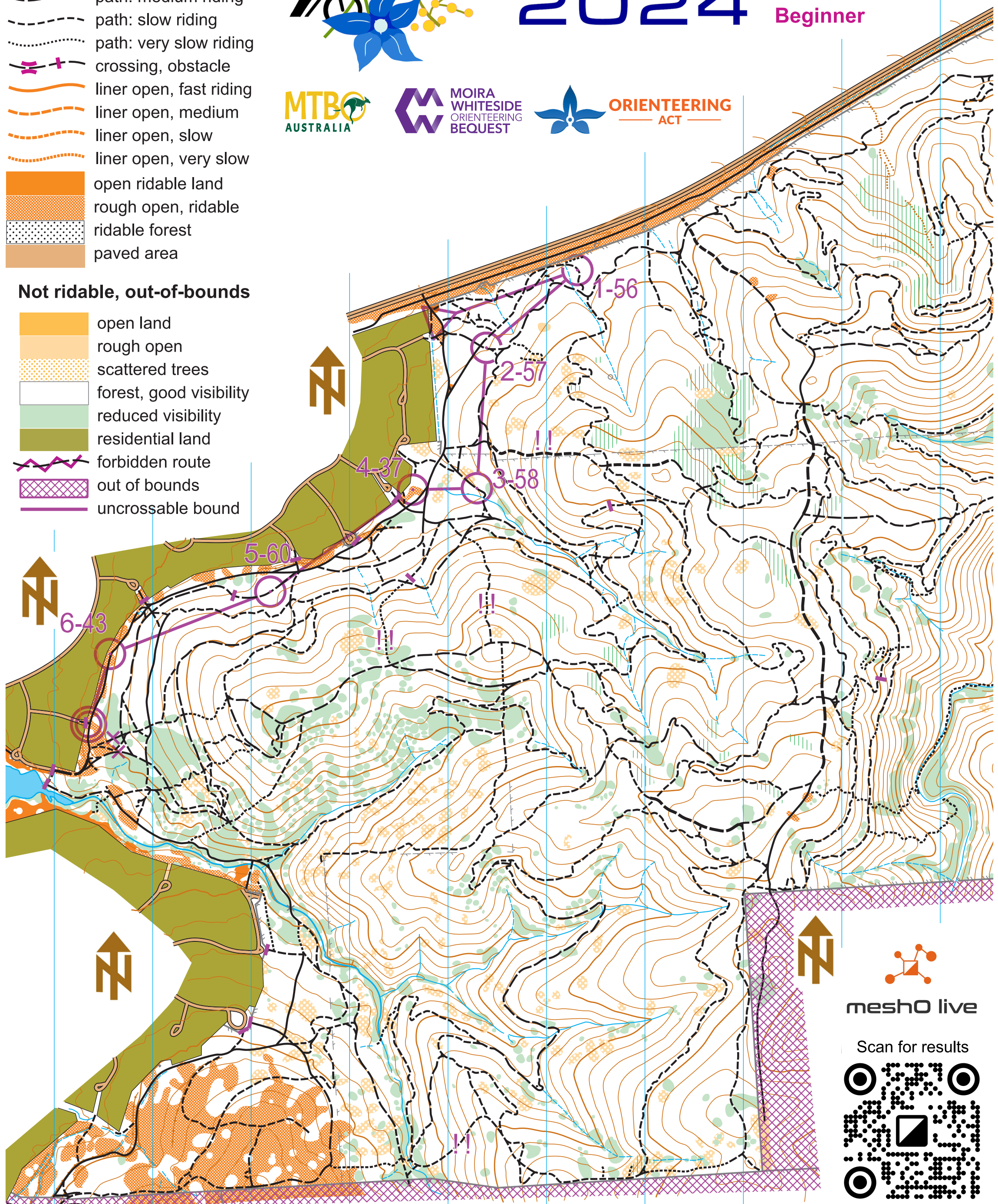


MTBO 2024

2024 MTBO Carnival and Championship MIDDLE
19 Oct, 2024, Saturday
Emergency contact 04 12 308 310
Beginner



- Not ridable, out-of-bounds**
- open land
 - rough open
 - scattered trees
 - forest, good visibility
 - reduced visibility
 - residential land
 - forbidden route
 - out of bounds
 - uncrossable bound



meshO live



Stringybark Hill

Scale 1:5000
Contour interval 5m

- MTB-O Legend**
OK to ride on
- road: sealed
 - track: fast riding
 - track: medium riding
 - track: slow riding
 - track: very slow riding
 - path: fast riding
 - path: medium riding
 - path: slow riding
 - path: very slow riding
 - crossing, obstacle
 - liner open, fast riding
 - liner open, medium
 - liner open, slow
 - liner open, very slow
 - open rideable land
 - rough open, rideable
 - rideable forest
 - paved area



MTBO 2024



ORIENTEERING
ACT

2024 MTBO Carnival and Championship MIDDLE

19 Oct, 2024, Saturday

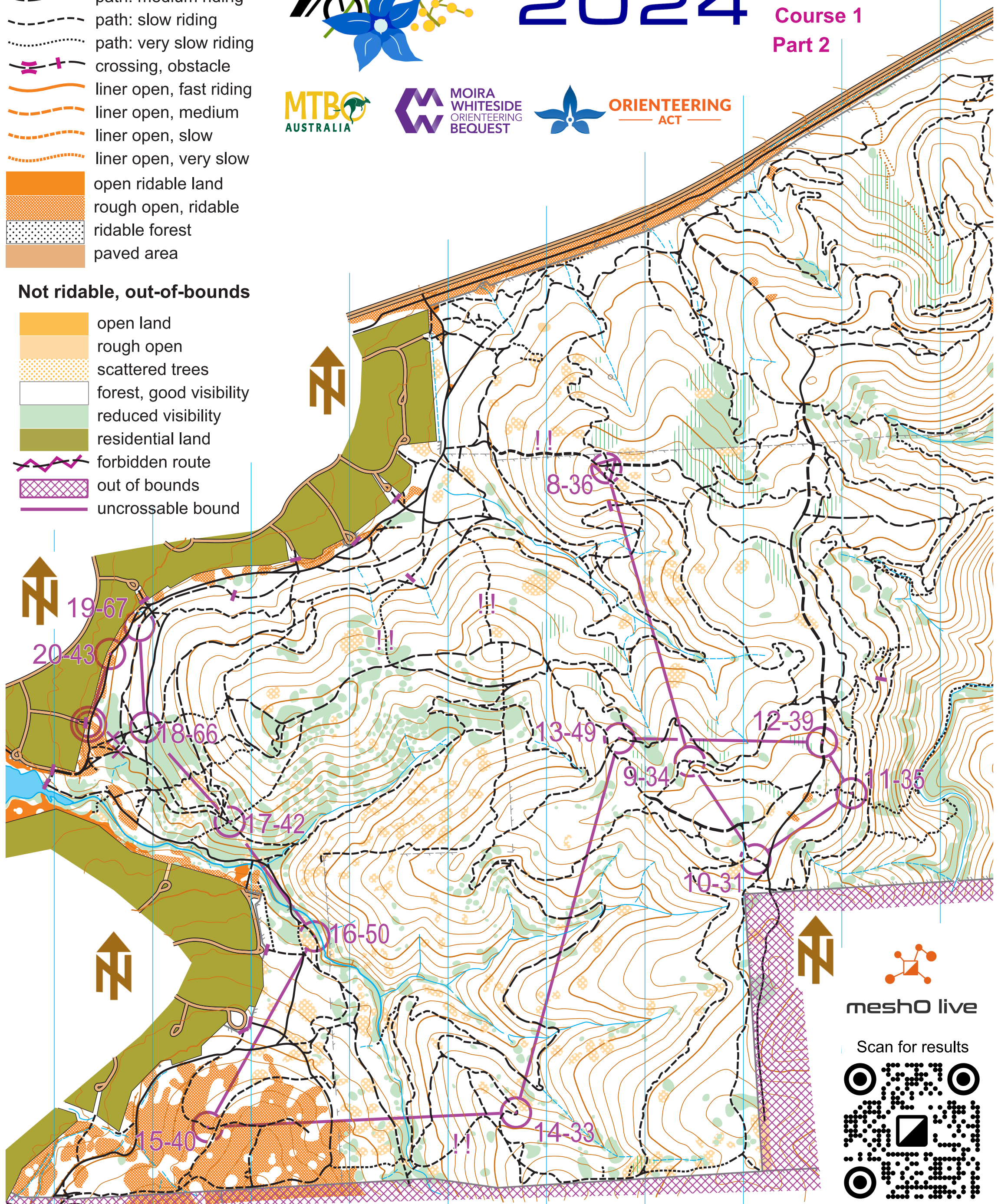
Emergency contact 04 12 308 310

Course 1

Part 2


Not rideable, out-of-bounds

- open land
- rough open
- scattered trees
- forest, good visibility
- reduced visibility
- residential land
- forbidden route
- out of bounds
- uncrossable bound



meshO live

Scan for results



Stringybark Hill

Scale 1:5000
Contour interval 5m

- MTB-O Legend**
OK to ride on
- road: sealed
 - track: fast riding
 - track: medium riding
 - track: slow riding
 - track: very slow riding
 - path: fast riding
 - path: medium riding
 - path: slow riding
 - path: very slow riding
 - crossing, obstacle
 - liner open, fast riding
 - liner open, medium
 - liner open, slow
 - liner open, very slow
 - open rideable land
 - rough open, rideable
 - rideable forest
 - paved area



MTBO 2024



ORIENTEERING
ACT

2024 MTBO Carnival and Championship MIDDLE

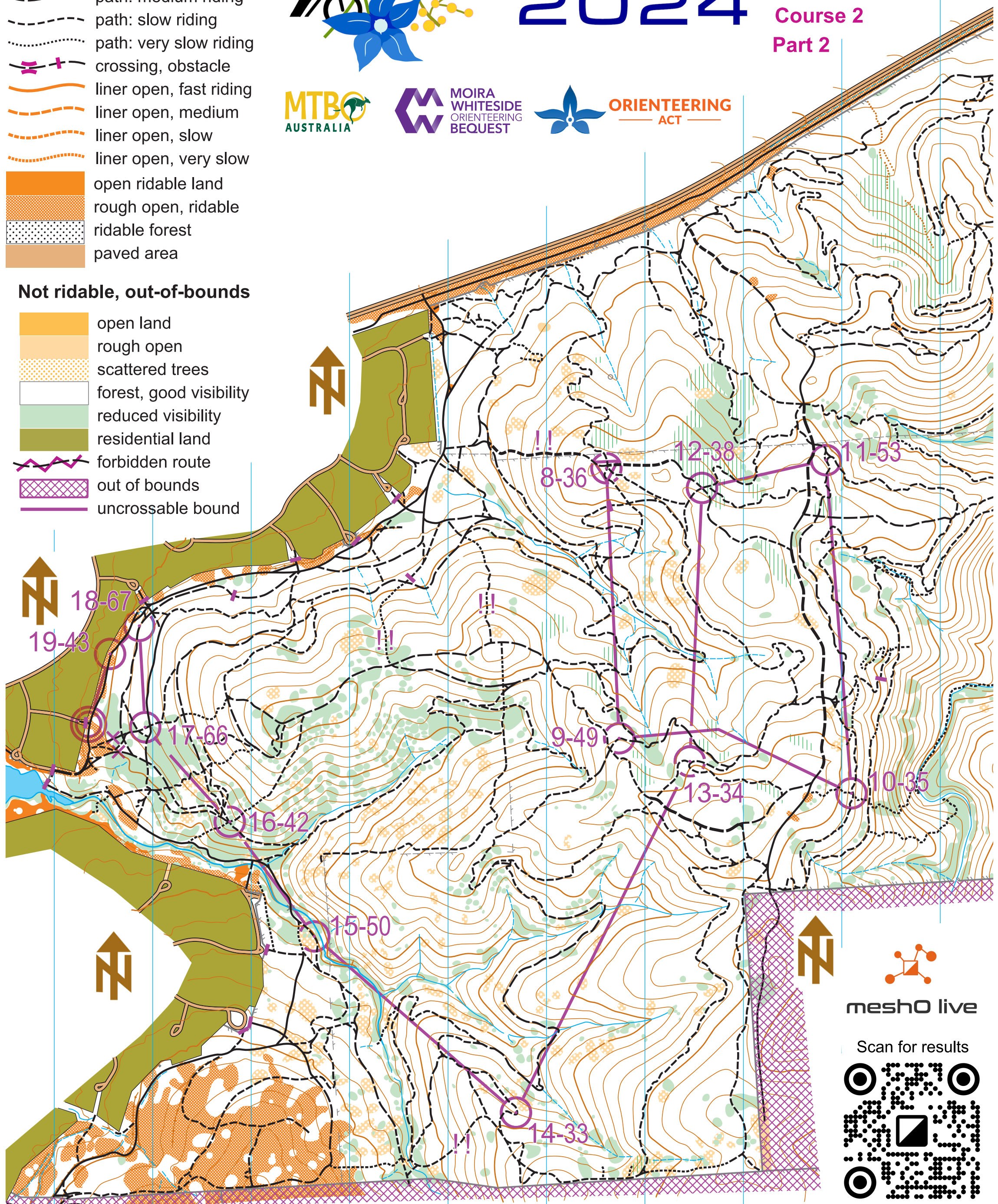
19 Oct, 2024, Saturday

Emergency contact 04 12 308 310

Course 2


Part 2

- Not rideable, out-of-bounds**
- open land
 - rough open
 - scattered trees
 - forest, good visibility
 - reduced visibility
 - residential land
 - forbidden route
 - out of bounds
 - uncrossable bound



meshO live

Scan for results



Stringybark Hill

Scale 1:5000
Contour interval 5m

- MTB-O Legend**
OK to ride on
- road: sealed
 - track: fast riding
 - track: medium riding
 - track: slow riding
 - track: very slow riding
 - path: fast riding
 - path: medium riding
 - path: slow riding
 - path: very slow riding
 - crossing, obstacle
 - liner open, fast riding
 - liner open, medium
 - liner open, slow
 - liner open, very slow
 - open ridable land
 - rough open, ridable
 - ridable forest
 - paved area



MTBO 2024



ORIENTEERING
ACT

2024 MTBO Carnival and Championship MIDDLE

19 Oct, 2024, Saturday

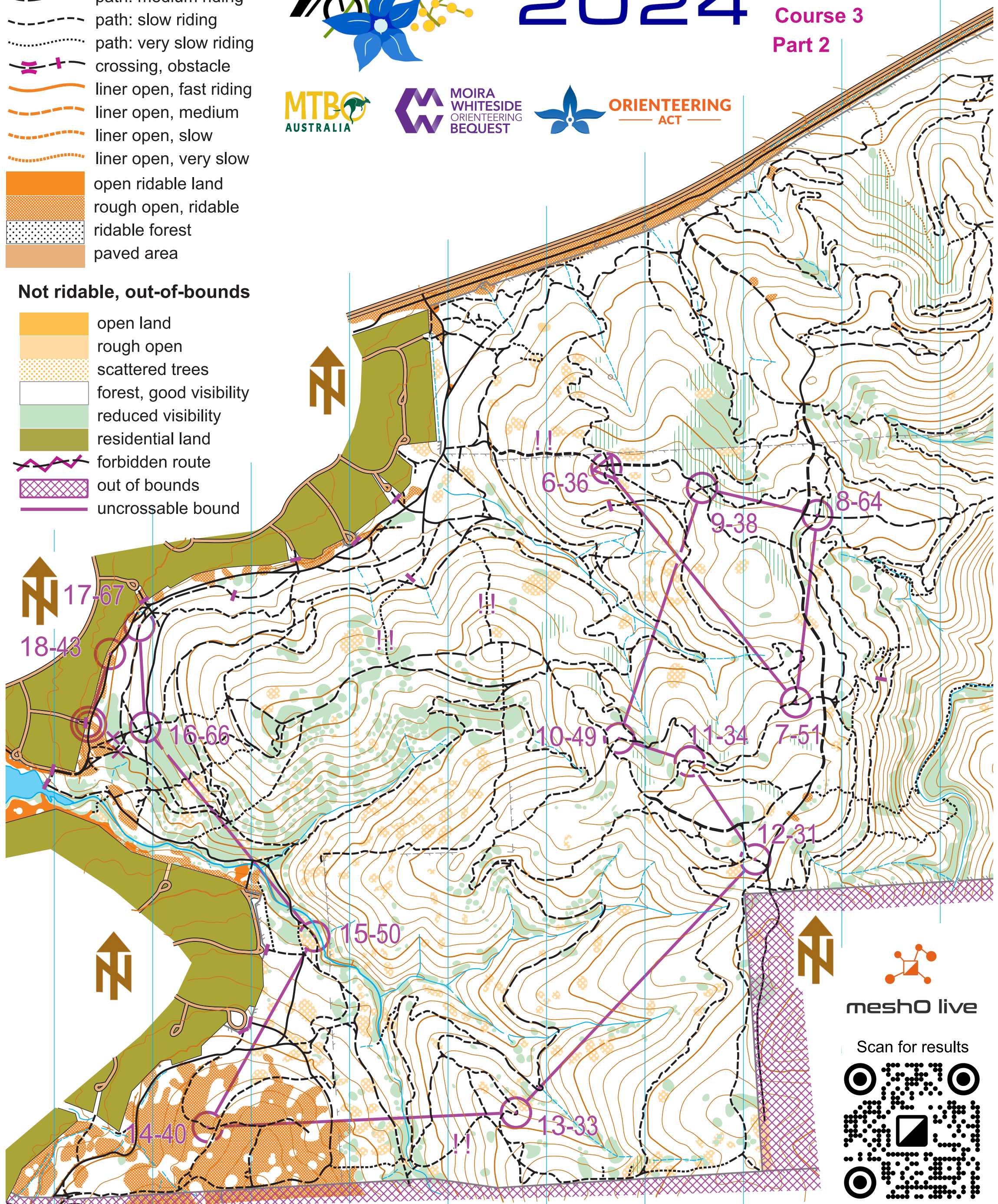
Emergency contact 04 12 308 310

Course 3

Part 2


Not ridable, out-of-bounds

- open land
- rough open
- scattered trees
- forest, good visibility
- reduced visibility
- residential land
- forbidden route
- out of bounds
- uncrossable bound



meshO live

Scan for results



Stringybark Hill

Scale 1:5000
Contour interval 5m

- MTB-O Legend**
OK to ride on
- road: sealed
 - track: fast riding
 - track: medium riding
 - track: slow riding
 - track: very slow riding
 - path: fast riding
 - path: medium riding
 - path: slow riding
 - path: very slow riding
 - crossing, obstacle
 - liner open, fast riding
 - liner open, medium
 - liner open, slow
 - liner open, very slow
 - open rideable land
 - rough open, rideable
 - rideable forest
 - paved area



MTBO 2024



ORIENTEERING
ACT

2024 MTBO Carnival and Championship MIDDLE

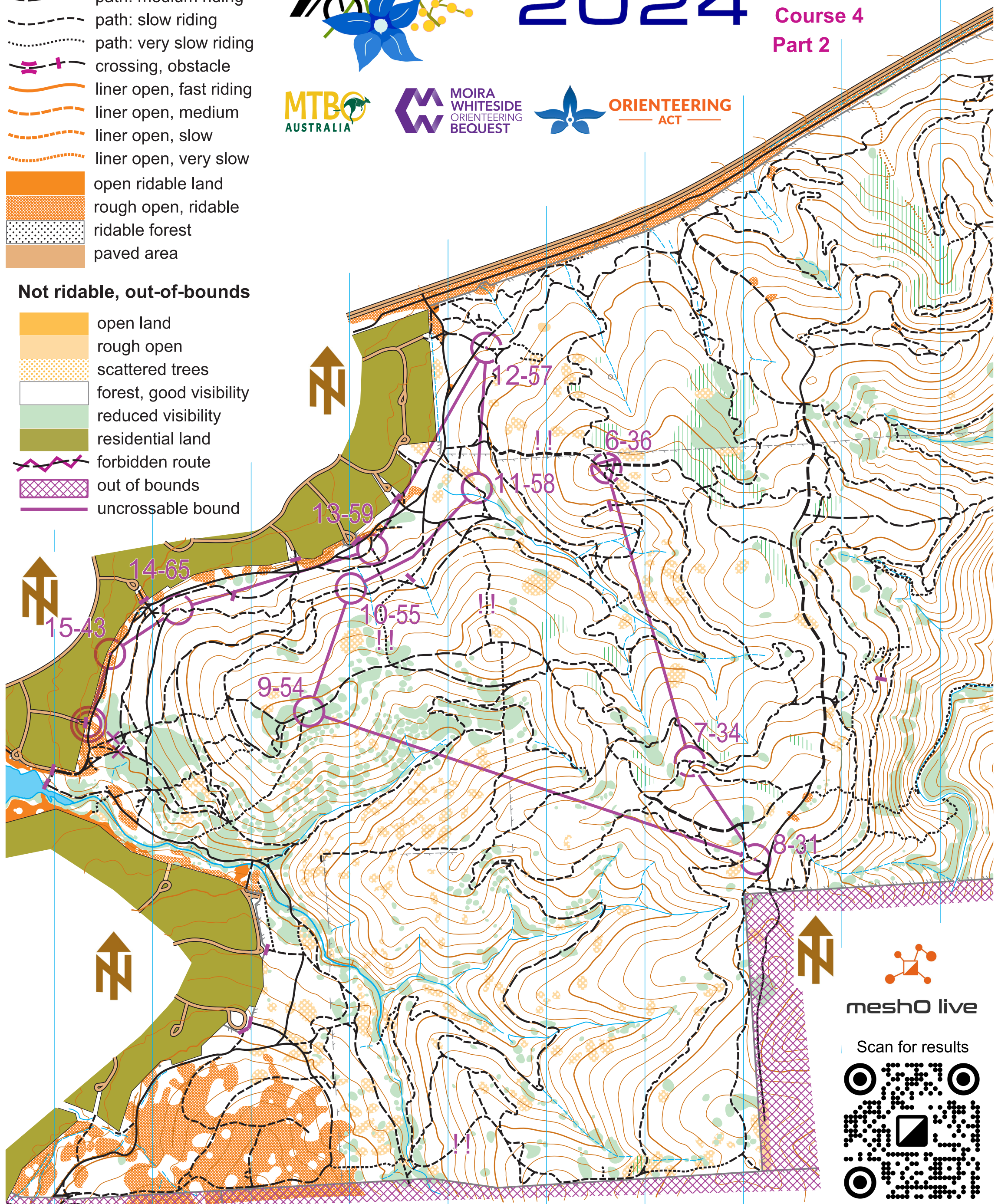
19 Oct, 2024, Saturday

Emergency contact 04 12 308 310

Course 4


Part 2

- Not rideable, out-of-bounds**
- open land
 - rough open
 - scattered trees
 - forest, good visibility
 - reduced visibility
 - residential land
 - forbidden route
 - out of bounds
 - uncrossable bound



meshO live

Scan for results



Stringybark Hill

Scale 1:5000
Contour interval 5m

- MTB-O Legend**
OK to ride on
- road: sealed
 - track: fast riding
 - track: medium riding
 - track: slow riding
 - track: very slow riding
 - path: fast riding
 - path: medium riding
 - path: slow riding
 - path: very slow riding
 - crossing, obstacle
 - liner open, fast riding
 - liner open, medium
 - liner open, slow
 - liner open, very slow
 - open rideable land
 - rough open, rideable
 - rideable forest
 - paved area



MTBO 2024



ORIENTEERING
ACT

2024 MTBO Carnival and Championship MIDDLE

19 Oct, 2024, Saturday

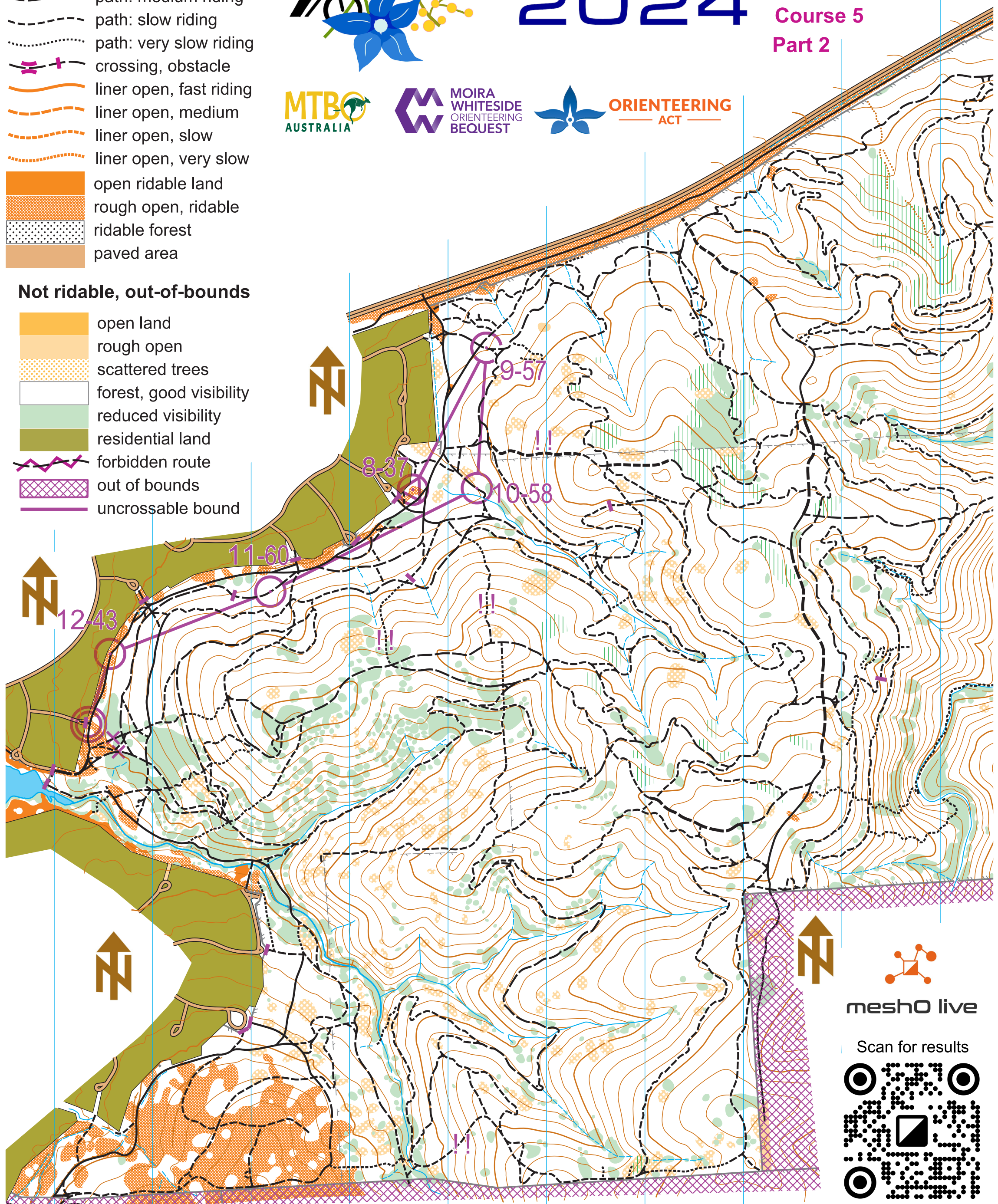
Emergency contact 04 12 308 310

Course 5

Part 2


Not rideable, out-of-bounds

- open land
- rough open
- scattered trees
- forest, good visibility
- reduced visibility
- residential land
- forbidden route
- out of bounds
- uncrossable bound



meshO live

Scan for results



Stringybark Hill

Scale 1:5000
Contour interval 5m

- MTB-O Legend**
OK to ride on
- road: sealed
 - track: fast riding
 - track: medium riding
 - track: slow riding
 - track: very slow riding
 - path: fast riding
 - path: medium riding
 - path: slow riding
 - path: very slow riding
 - crossing, obstacle
 - liner open, fast riding
 - liner open, medium
 - liner open, slow
 - liner open, very slow
 - open rideable land
 - rough open, rideable
 - rideable forest
 - paved area

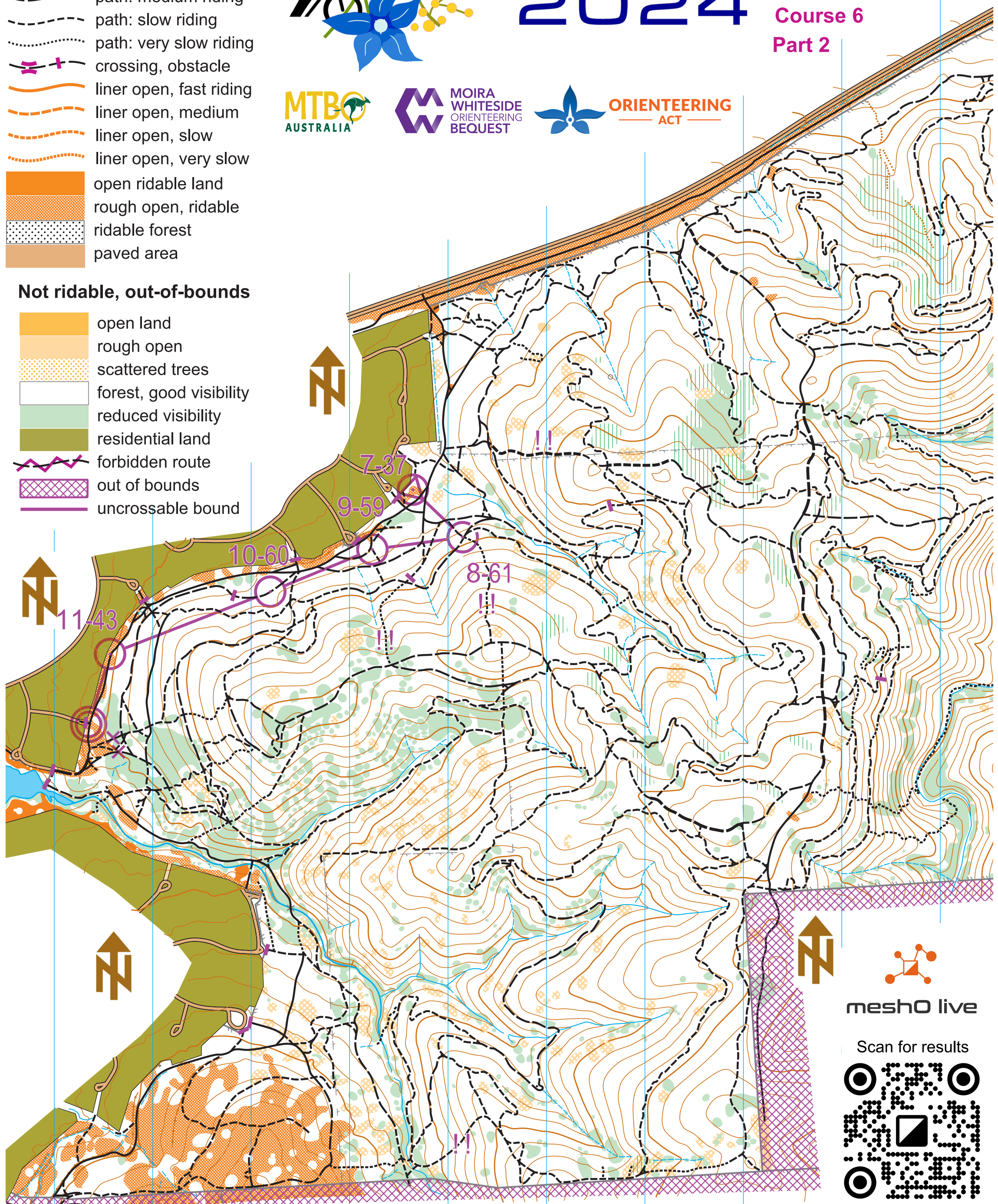


MTBO 2024




2024 MTBO Carnival and Championship MIDDLE
19 Oct, 2024, Saturday
Emergency contact 04 12 308 310
Course 6
Part 2

- Not rideable, out-of-bounds**
- open land
 - rough open
 - scattered trees
 - forest, good visibility
 - reduced visibility
 - residential land
 - forbidden route
 - out of bounds
 - uncrossable bound




meshO live



MTB-O Legend

OK to ride on

- road: sealed
- track: fast riding
- track: medium riding
- track: slow riding
- track: very slow riding
- path: fast riding
- path: medium riding
- path: slow riding
- path: very slow riding
- crossing, obstacle
- liner open, fast riding
- liner open, medium
- liner open, slow
- liner open, very slow
- open rideable land
- rough open, rideable
- rideable forest
- paved area

Not rideable, out-of-bounds

- open land
- rough open
- scattered trees
- forest, good visibility
- reduced visibility
- residential land
- forbidden route
- out of bounds
- uncrossable bound

Stringybark Hill



MTBO 2024



ORIENTEERING
ACT

Scale 1:5000

Contour interval 5m

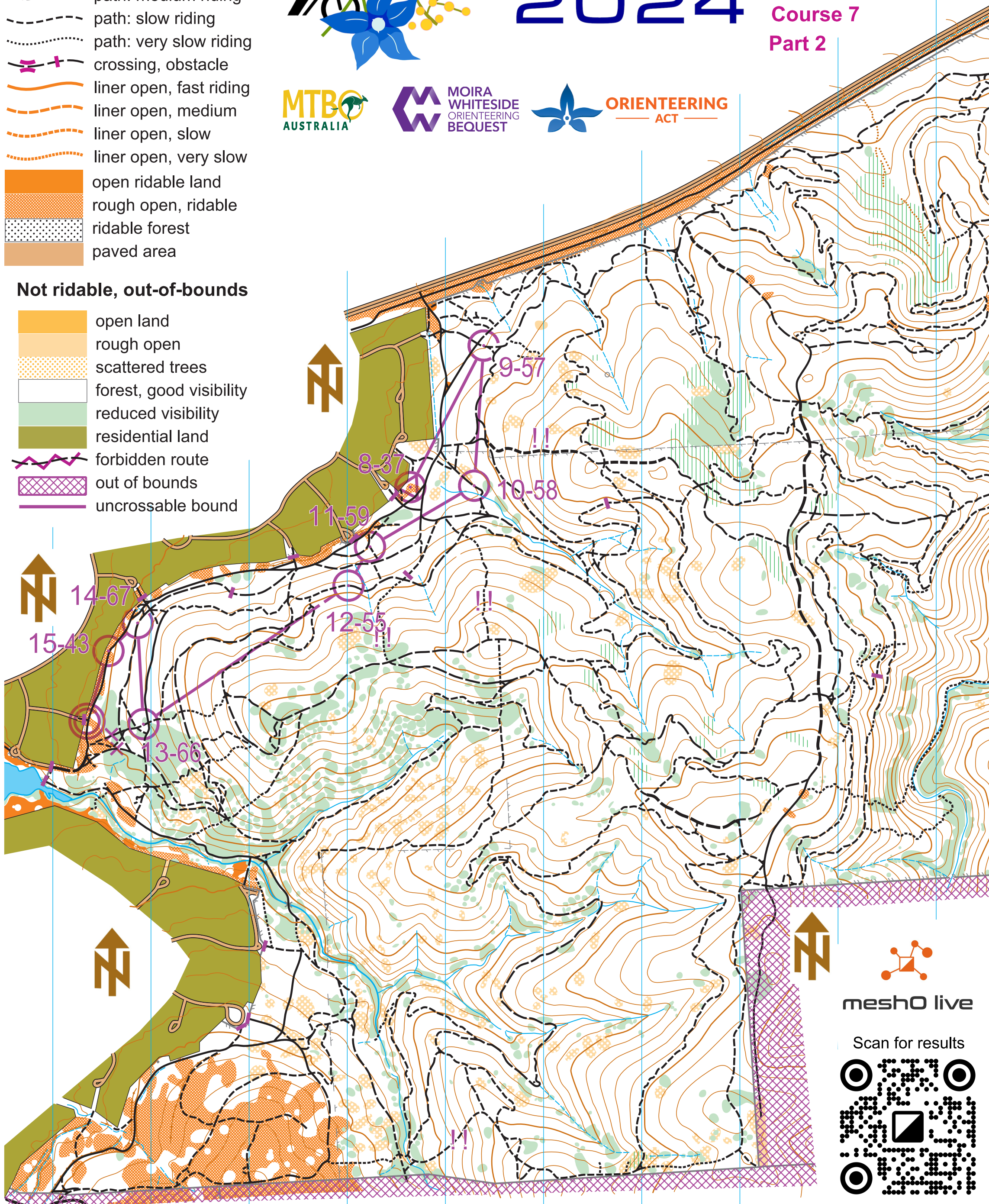
2024 MTBO Carnival
and Championship
MIDDLE

19 Oct, 2024, Saturday

Emergency contact 04 12 308 310


Course 7

Part 2



meshO live

Scan for results



Stringybark Hill

Scale 1:5000
Contour interval 5m

- MTB-O Legend**
OK to ride on
- road: sealed
 - track: fast riding
 - track: medium riding
 - track: slow riding
 - track: very slow riding
 - path: fast riding
 - path: medium riding
 - path: slow riding
 - path: very slow riding
 - crossing, obstacle
 - liner open, fast riding
 - liner open, medium
 - liner open, slow
 - liner open, very slow
 - open rideable land
 - rough open, rideable
 - rideable forest
 - paved area

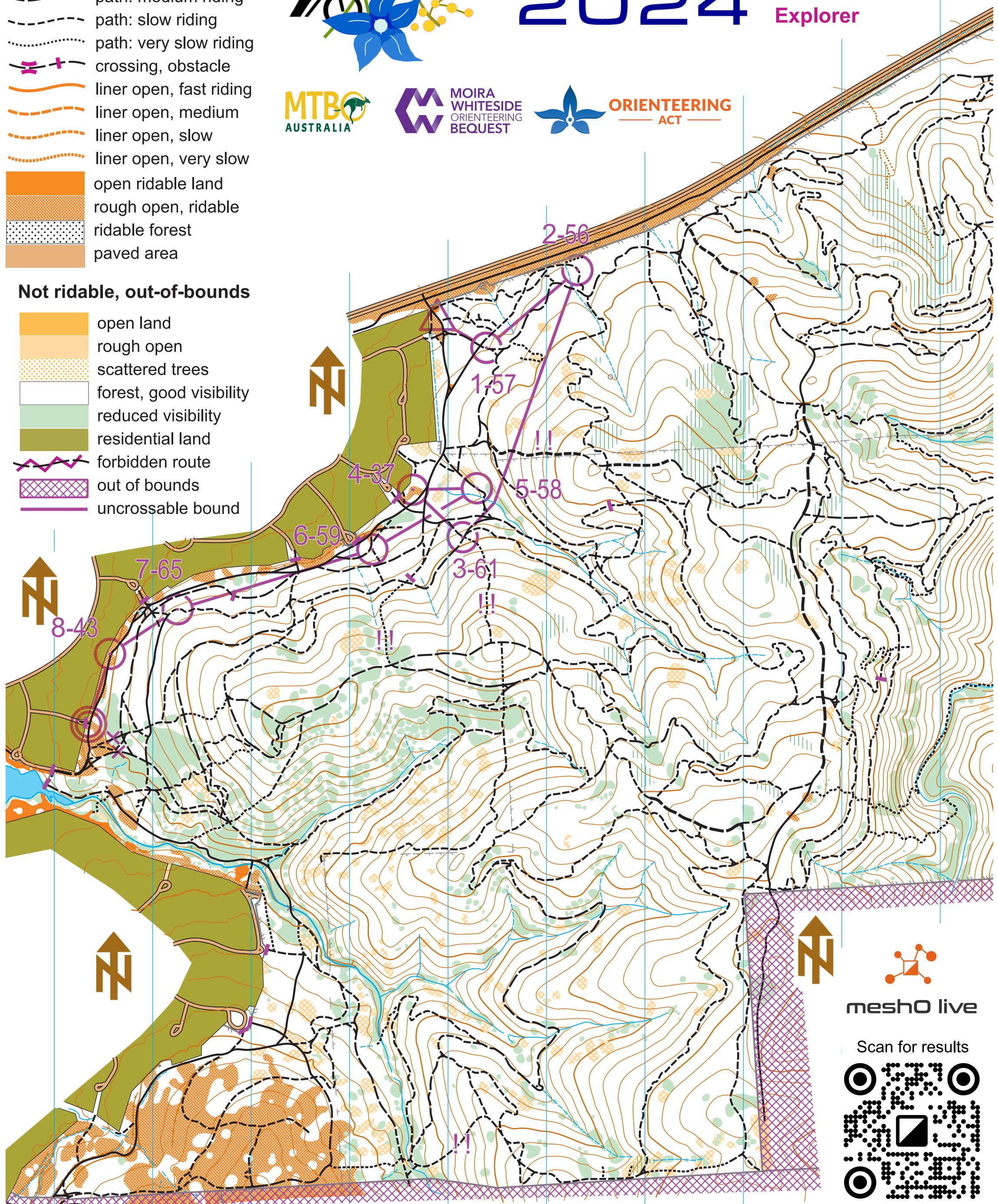


MTBO 2024



2024 MTBO Carnival and Championship MIDDLE
19 Oct, 2024, Saturday
Emergency contact 04 12 308 310
Explorer

- Not rideable, out-of-bounds**
- open land
 - rough open
 - scattered trees
 - forest, good visibility
 - reduced visibility
 - residential land
 - forbidden route
 - out of bounds
 - uncrossable bound



meshO live



Stringybark Hill

Scale 1:5000
Contour interval 5m

- MTB-O Legend**
OK to ride on
- road: sealed
 - track: fast riding
 - track: medium riding
 - track: slow riding
 - track: very slow riding
 - path: fast riding
 - path: medium riding
 - path: slow riding
 - path: very slow riding
 - crossing, obstacle
 - liner open, fast riding
 - liner open, medium
 - liner open, slow
 - liner open, very slow
 - open ridable land
 - rough open, ridable
 - ridable forest
 - paved area

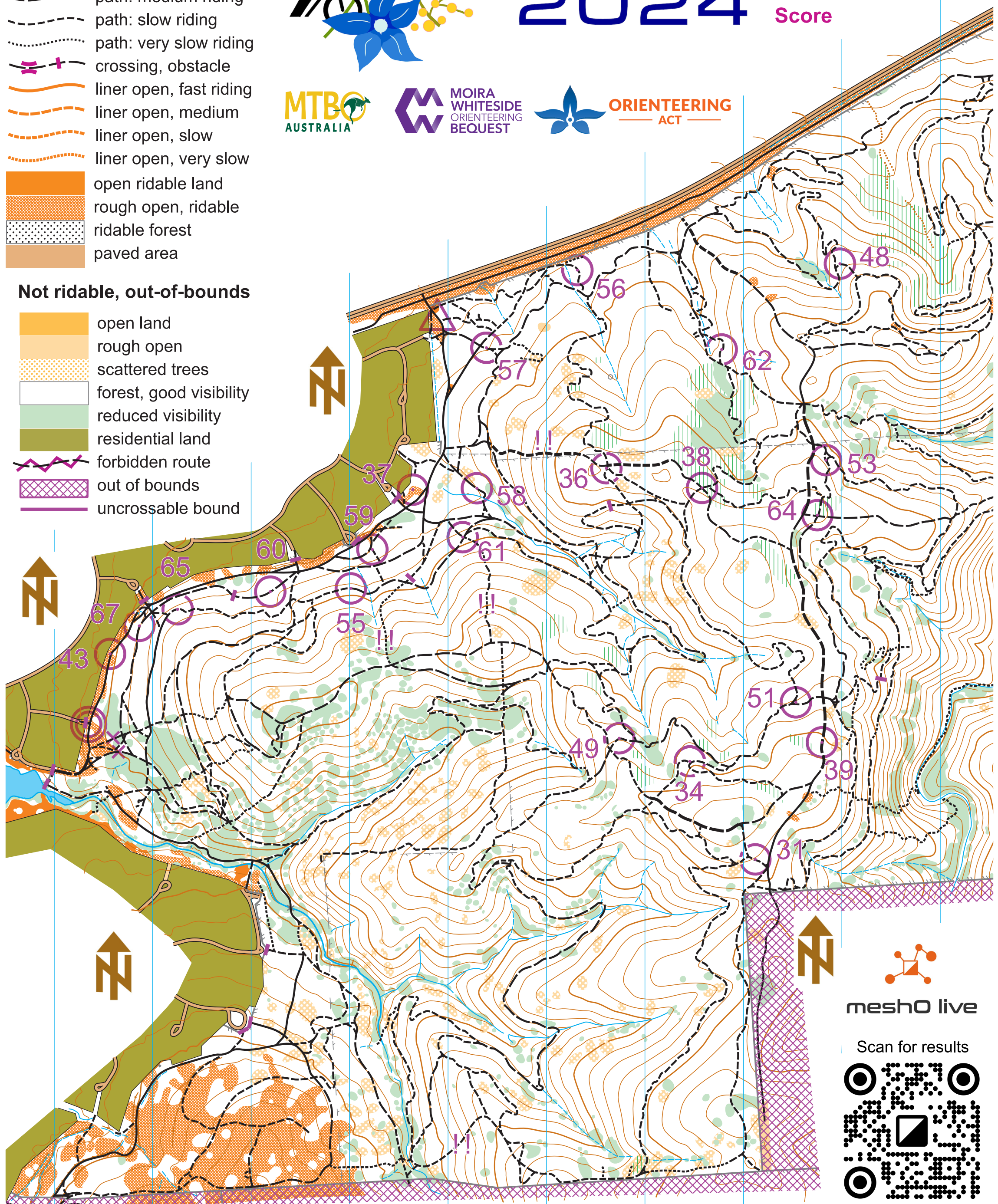


MTBO 2024



2024 MTBO Carnival and Championship MIDDLE
19 Oct, 2024, Saturday
Emergency contact 04 12 308 310
Score

- Not ridable, out-of-bounds**
- open land
 - rough open
 - scattered trees
 - forest, good visibility
 - reduced visibility
 - residential land
 - forbidden route
 - out of bounds
 - uncrossable bound




meshO live

