

TreeMap Zonal Validation

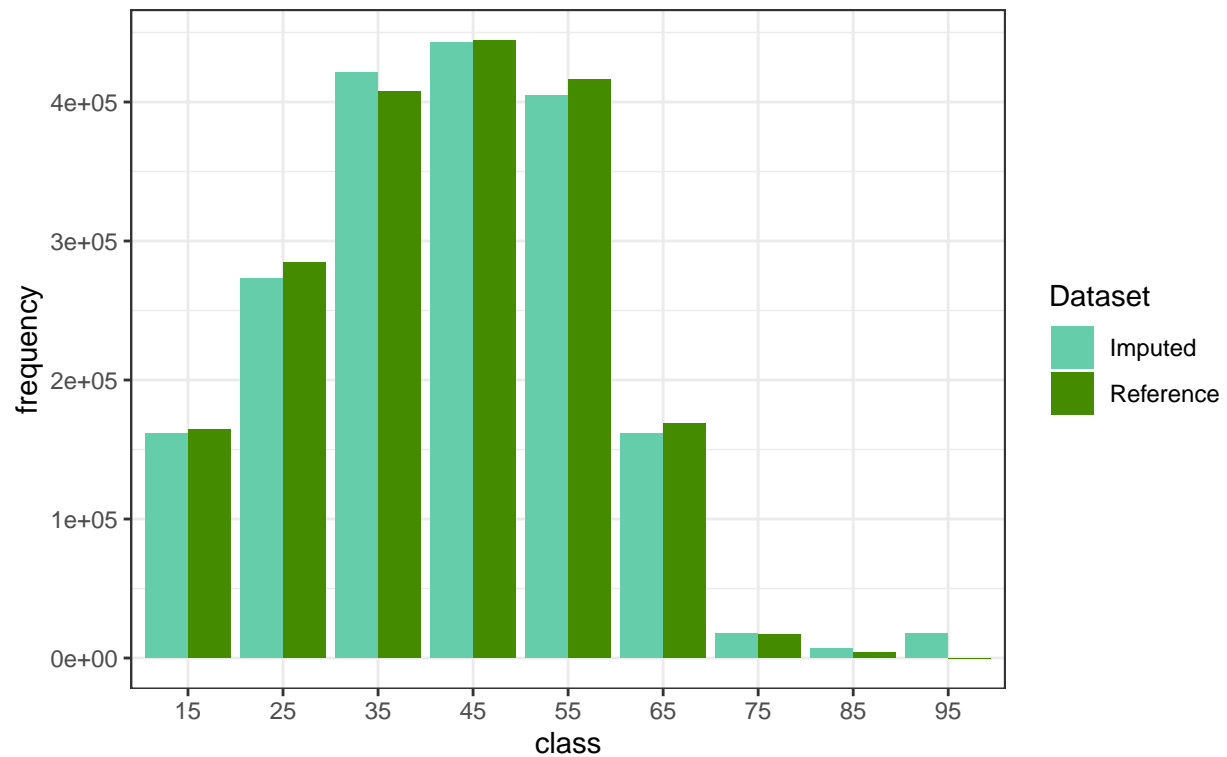
2023-12-14

Landfire zone: 16

Run name: testRows_7500_7900

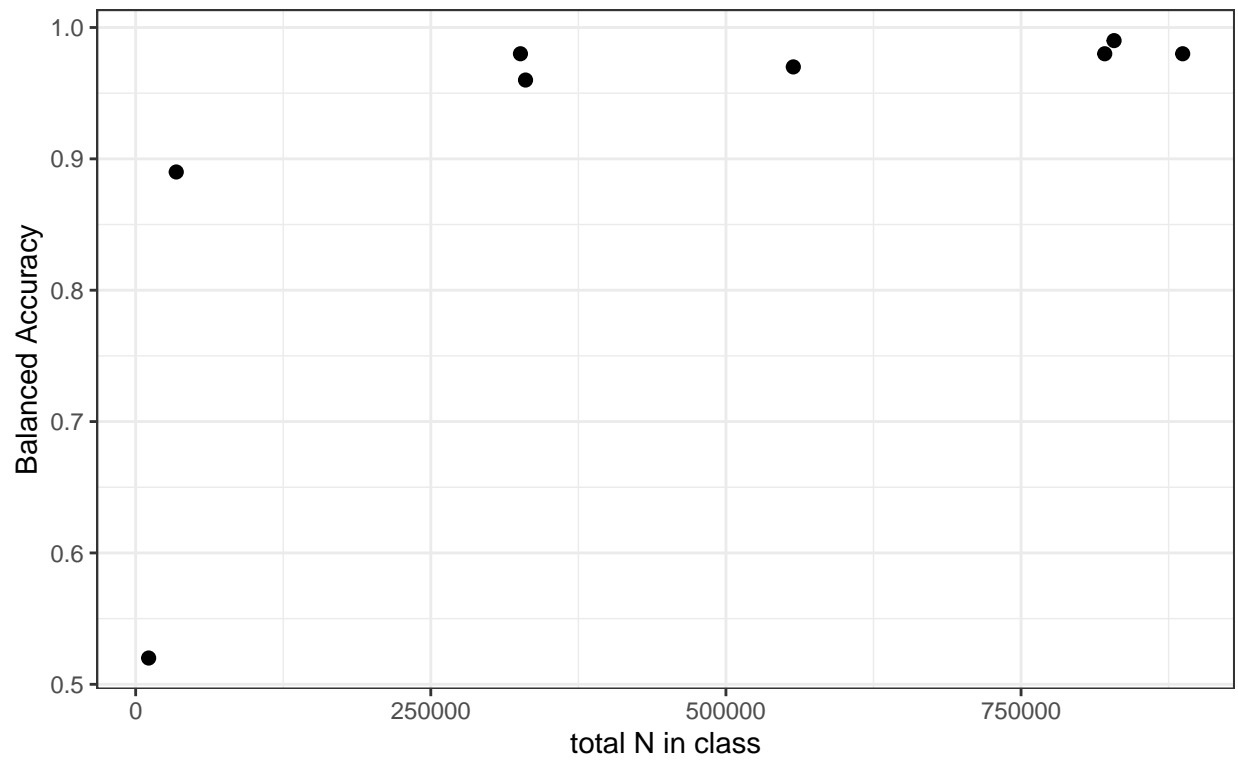
Variable: canopy_cover

Frequency of classes for imputed vs. reference data
Zone: z16 ; Attribute: canopy_cover



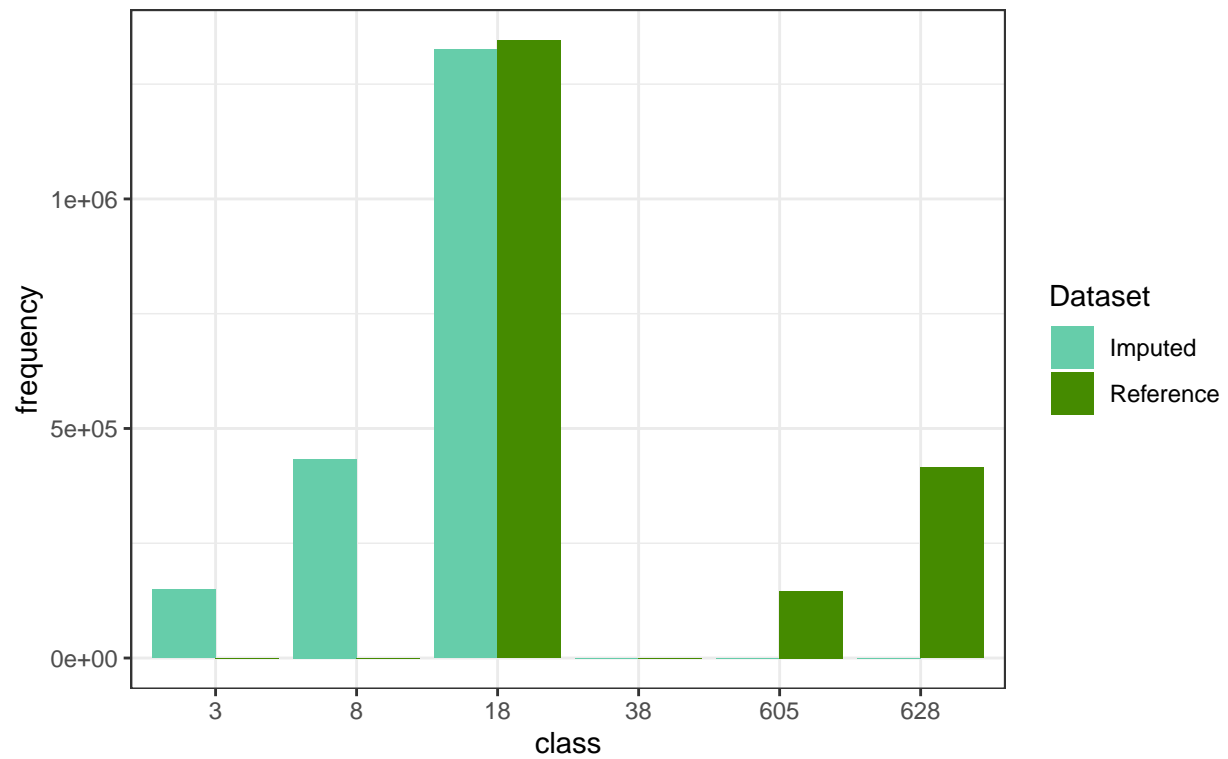
Warning: Removed 1 rows containing missing values ('geom_point()').

Accuracy vs. nObs per class
Zone: z16 ; Attribute: canopy_cover



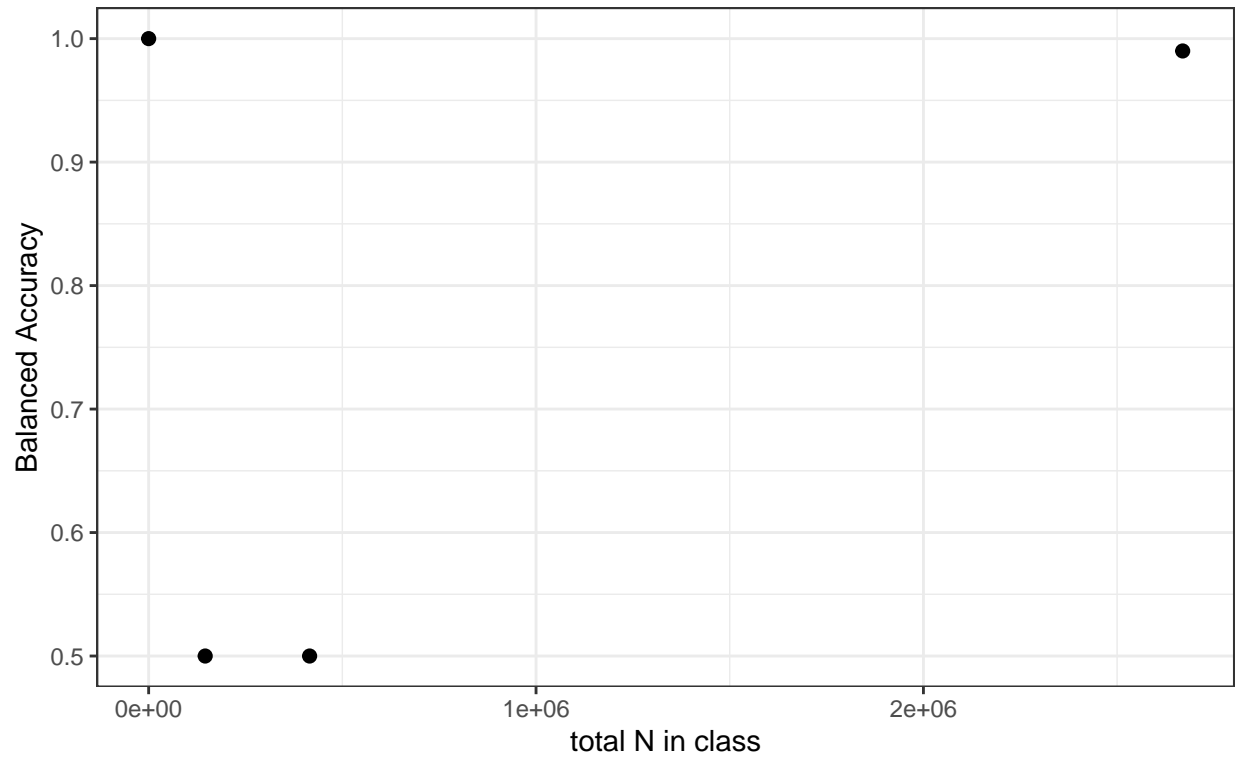
Variable: canopy_height

Frequency of classes for imputed vs. reference data
 Zone: z16 ; Attribute: canopy_height



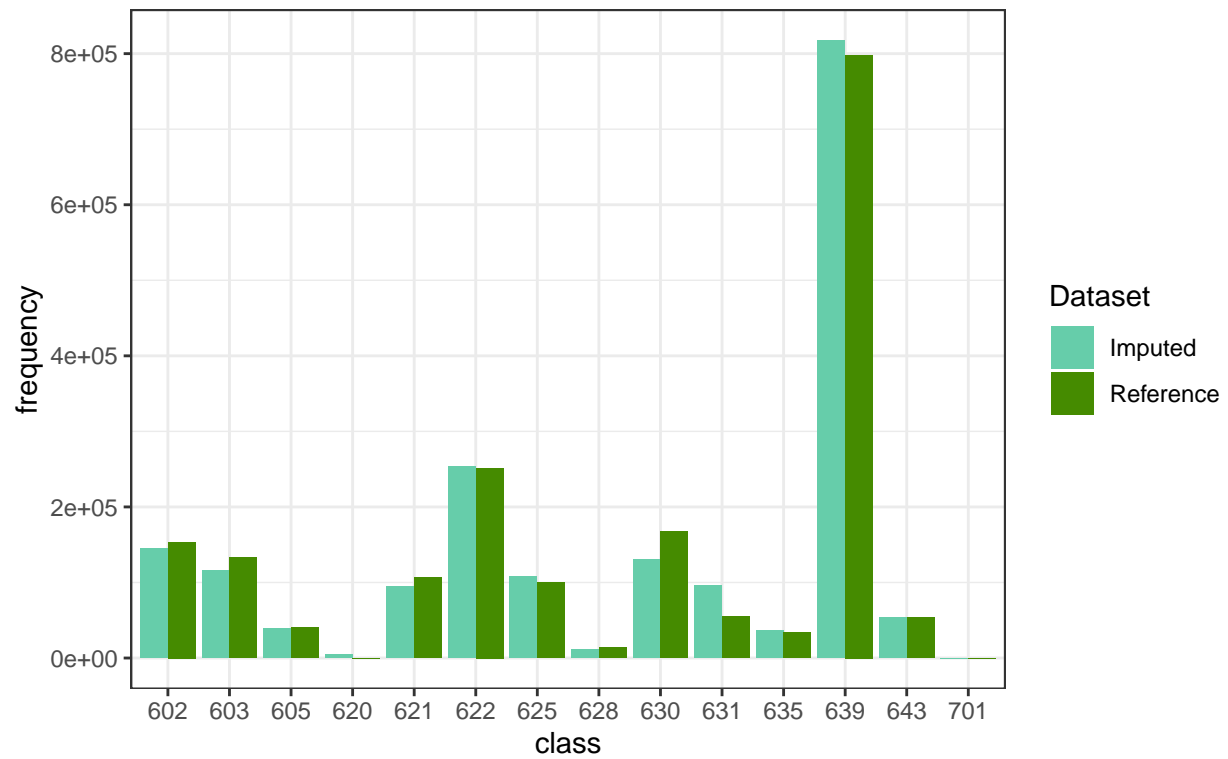
Warning: Removed 2 rows containing missing values ('geom_point()').

Accuracy vs. nObs per class
Zone: z16 ; Attribute: canopy_height



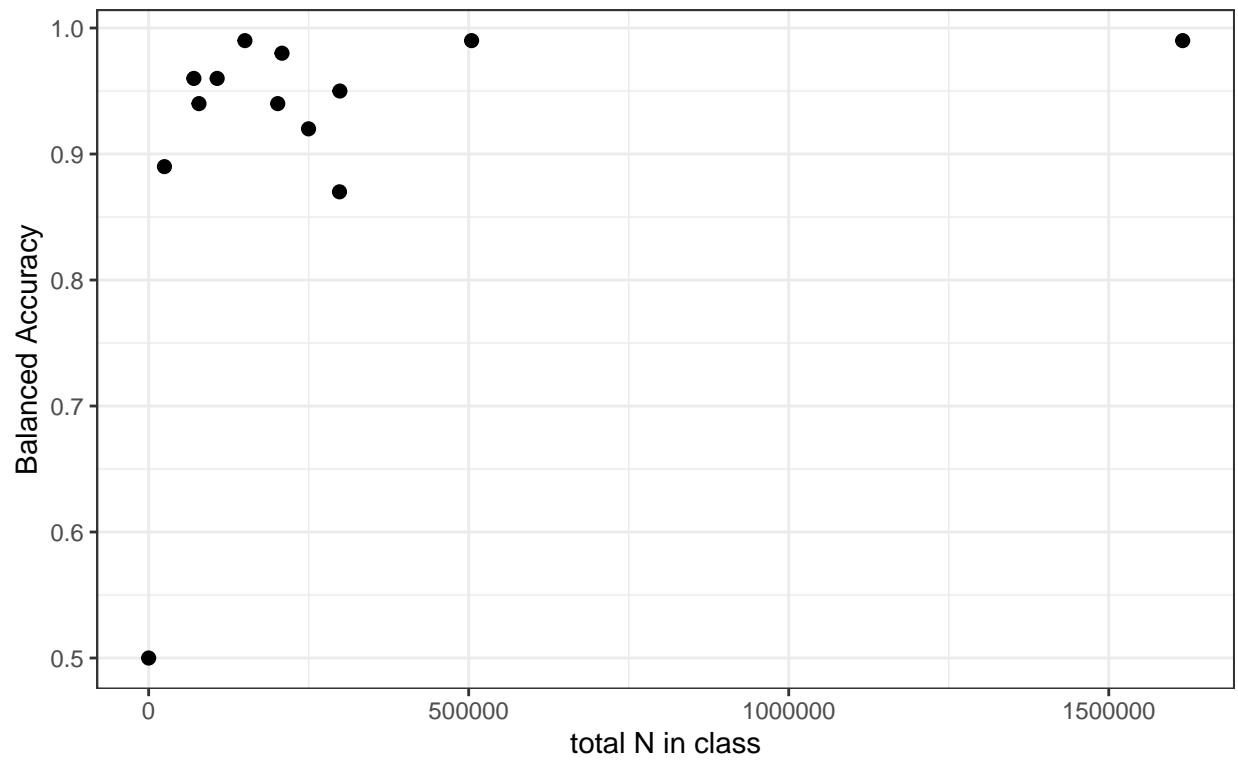
Variable: EVT_GP

Frequency of classes for imputed vs. reference data
 Zone: z16 ; Attribute: EVT_GP



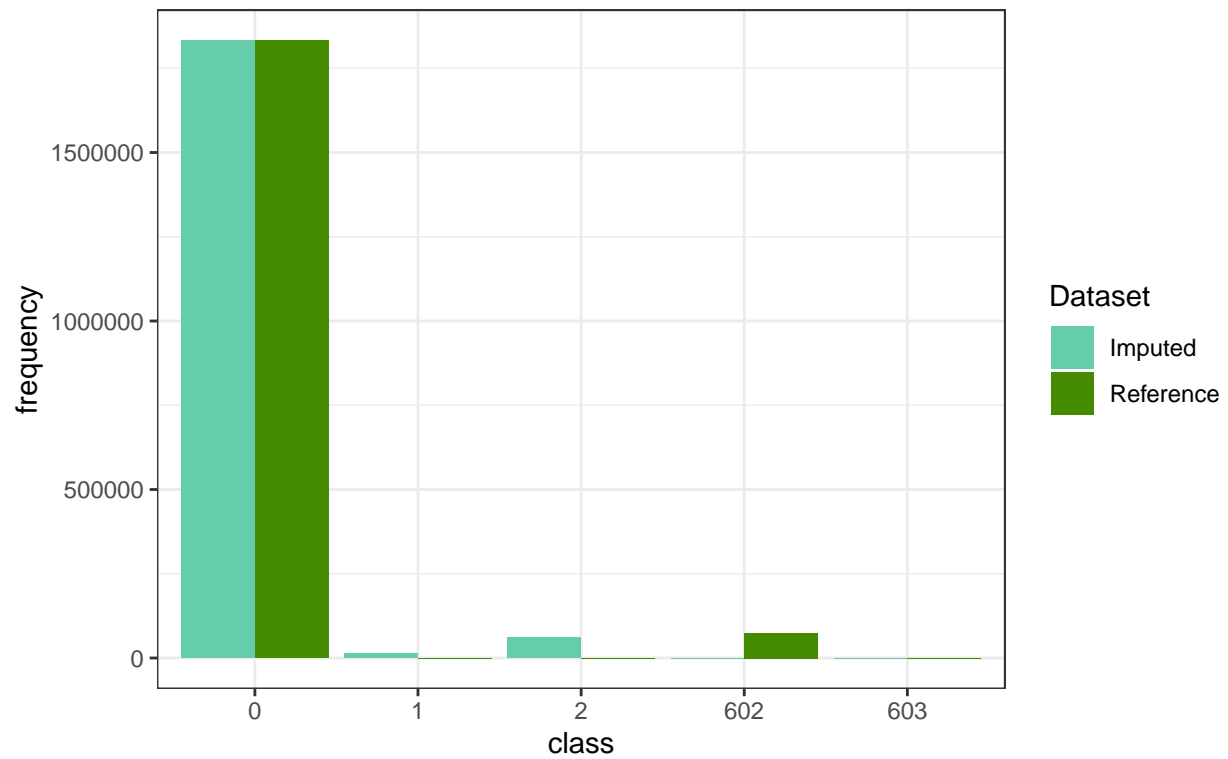
Warning: Removed 1 rows containing missing values ('geom_point()').

Accuracy vs. nObs per class
Zone: z16 ; Attribute: EVT_GP



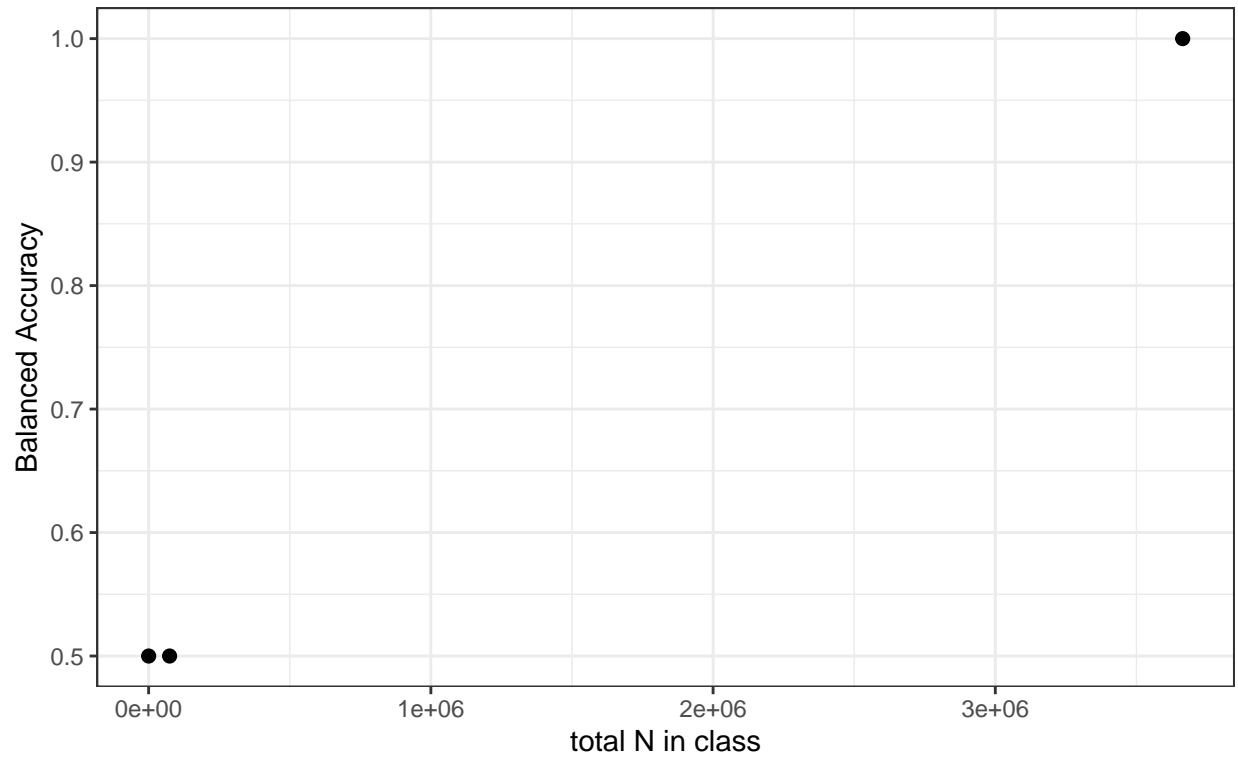
Variable: disturb_code

Frequency of classes for imputed vs. reference data
Zone: z16 ; Attribute: disturb_code



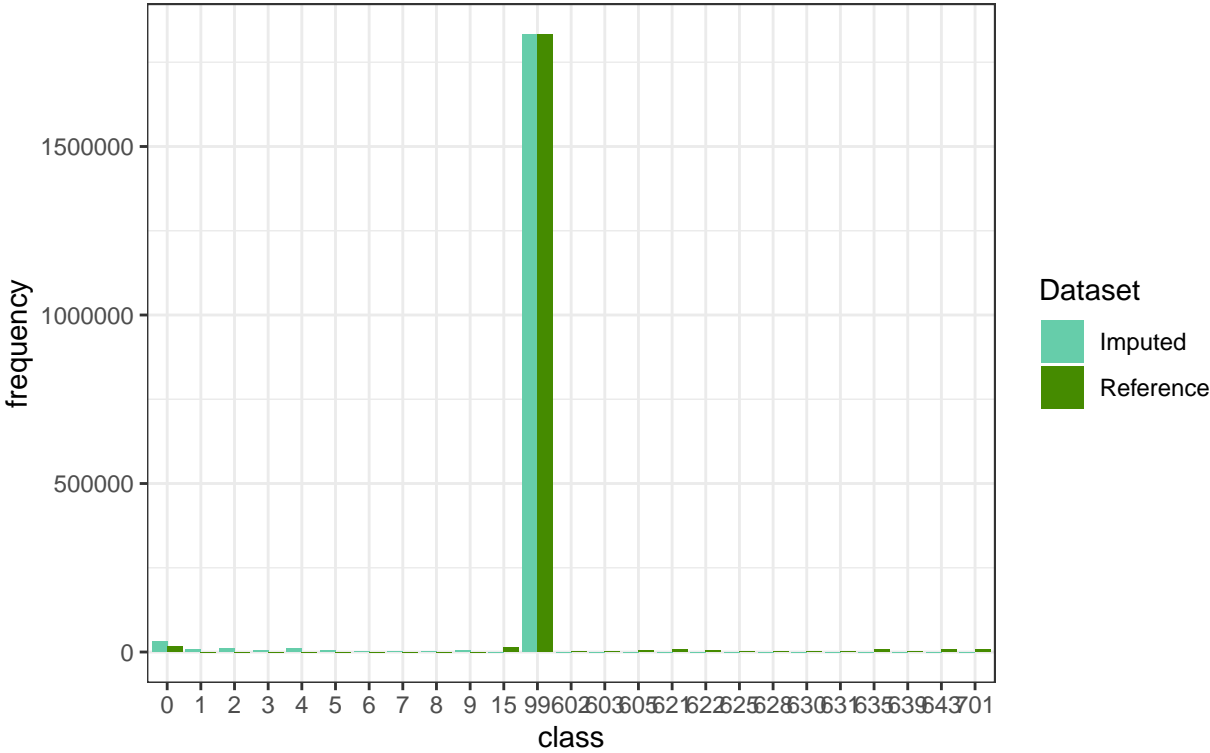
Warning: Removed 2 rows containing missing values ('geom_point()').

Accuracy vs. nObs per class
Zone: z16 ; Attribute: disturb_code



Variable: disturb_year

Frequency of classes for imputed vs. reference data
Zone: z16 ; Attribute: disturb_year



Warning: Removed 9 rows containing missing values ('geom_point()').

Accuracy vs. nObs per class
Zone: z16 ; Attribute: disturb_year

