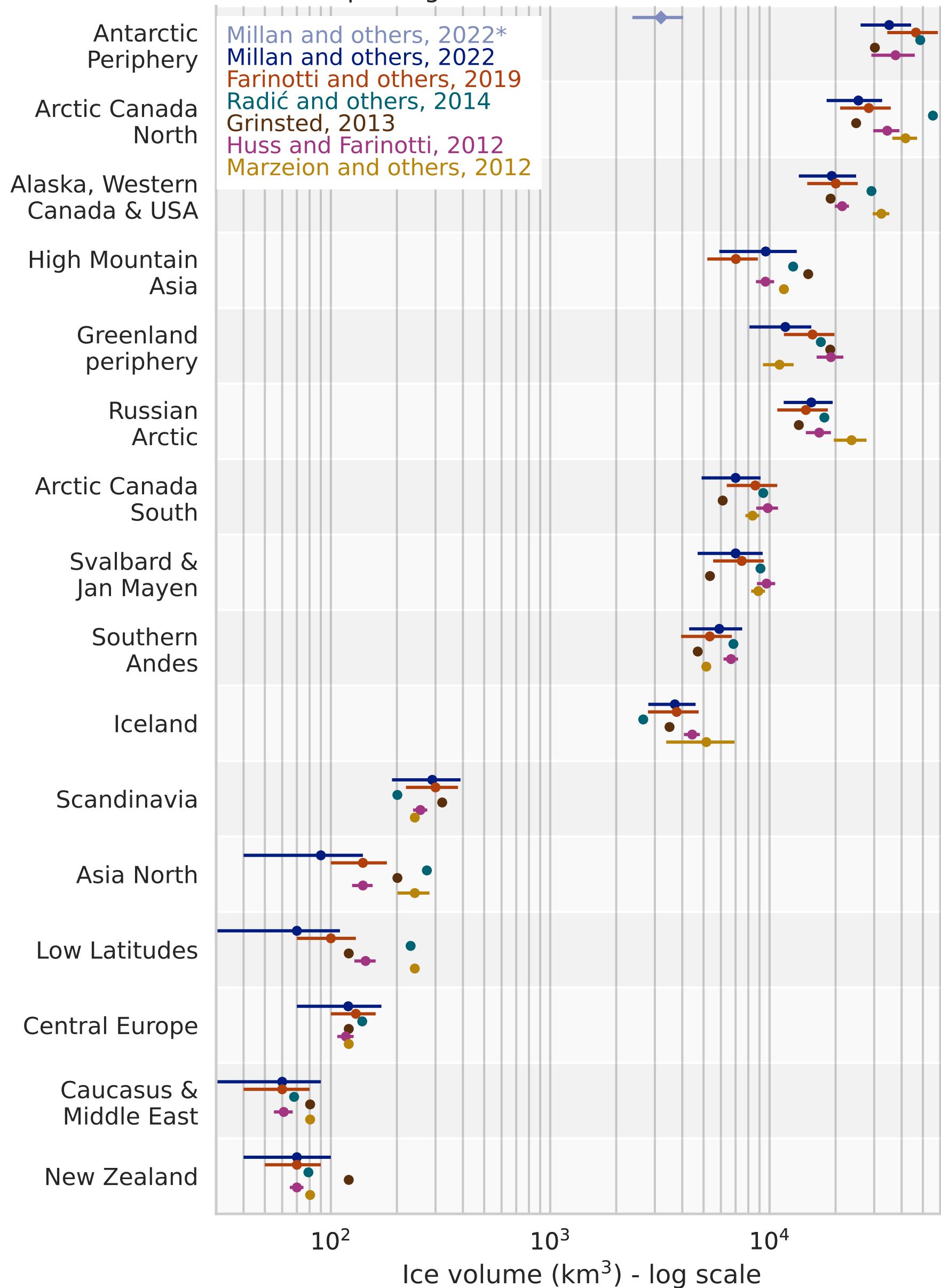
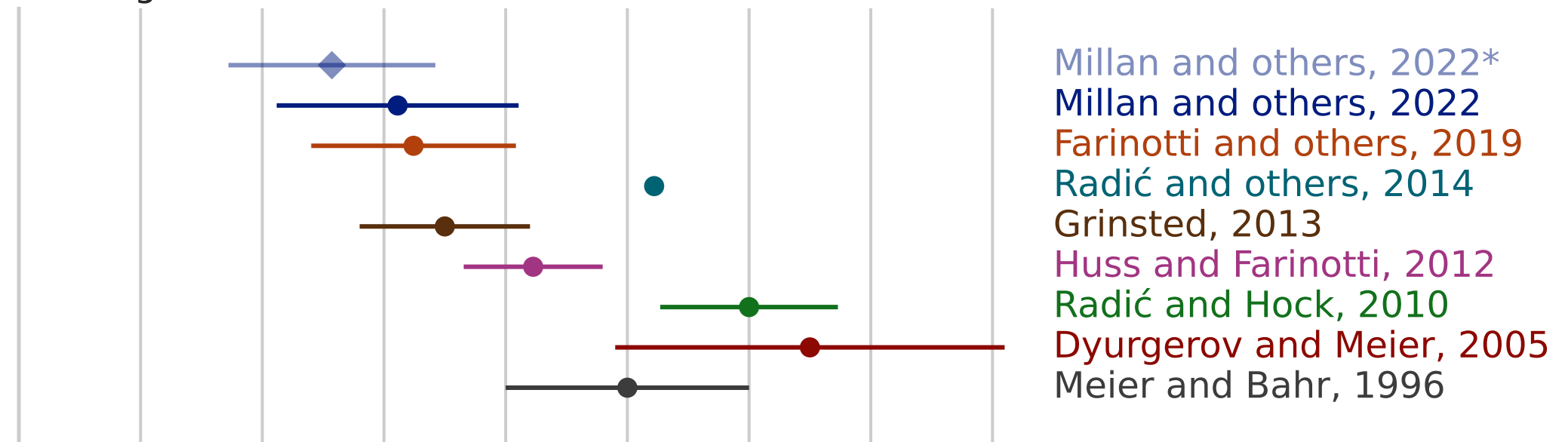
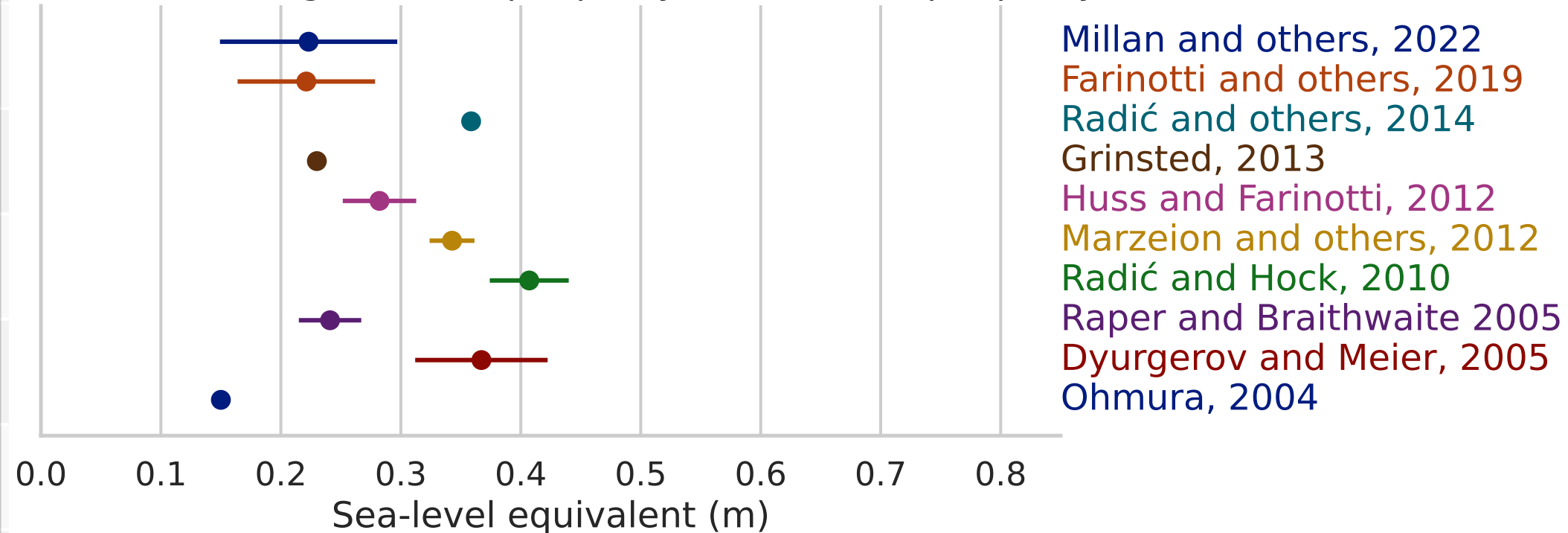


a Volume per region**b** SLE global**c** SLE excluding Antarctic periphery & Greenland periphery**d** Global volume vs area