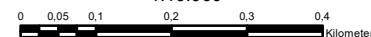


**PD. BARATALA TUNTUNG PANDANG
PERTAMBANGAN BIJIH BESI
503/3-IUP.OP4/DS-DPMTSP/IV/II/2020
(KW 06 TW.IV - 166/KALSEL,BLOK I)**

Desa Sungai Bakar dan Desa Pemalongan
Kecamatan Bajuin
Kabupaten Tanah Laut
Provinsi Kalimantan Selatan



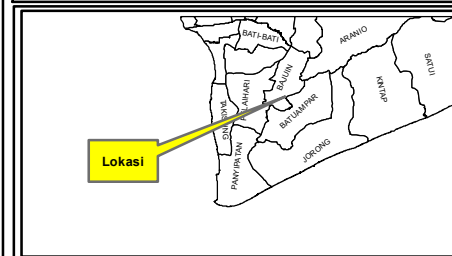
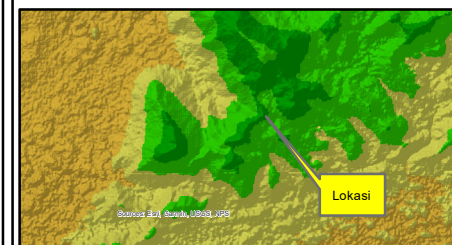
1:10.000



Proyeksi : UTM
Sistem Grid : Grid Universal Transverse Mercator
Datum : WGS 1984, UTM 50S

Legend

- JALAN_LN_50K
- KONTUR_LN_50K
- SUNGAI_LN_50K
- DISPOSAL
- PIT_DESAIN
- BARATALAA_region



1. Peta Rupa Bumi Indonesia
2. Peta Esri High Resolution
3. IUP.OP PD. Baratala Tuntung Pandang
4. DEM STRM 30M

Draw By : MP Engineer

Checked By : KTT

Approved By : KTT

**PETA RENCANA PENAMBANGAN
TAHUN 2026**