



Freizeitkarte für Fahrrad und MTB (Theme fzk-outdoor-contrast)


Fahrrad/MTB Wege und Routen




Radweg oder Rad-/Fußweg. Ohne Route; ohne MTB Scale




MTB Route (Netzwerk "mtb"). Wenn vorhanden mit Name und Nummer.



Lokale Radroute (Netzwerk "lcn"). Wenn vorhanden mit Name und Nummer.



Regional Radroute (Netzwerk "rcn"). Wenn vorhanden mit Name und Nummer.



Nationale oder internationale Radroute (Netzwerk "ncn" und "icn"). Wenn vorhanden mit Name und Nummer.

MTB Scale

Straße/
Feldweg (1)



Fuß/Radweg
Feldweg (2/3)

Feldweg (4/5)

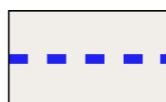
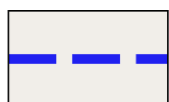

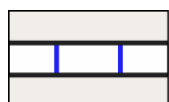
Bergweg
Pfad

Eingliederung Signatur.


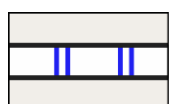
Die tatsächliche Bedeutung ist farbabhängig.




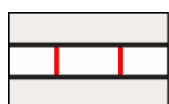
Straßen und Wege ohne MTB Scale




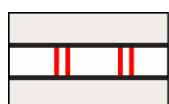
mtb:scale=0
S 0




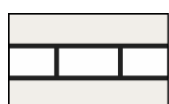
mtb:scale=1
S 1



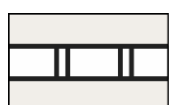
mtb:scale=2
S 2



mtb:scale=3
S 3




mtb:scale=4
S 4



mtb:scale=5 oder 6
S 5

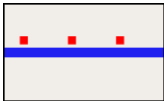
MTB Scale Uphill



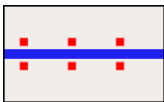
mtb:scale:uphill=0



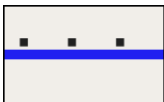
mtb:scale:uphill=1



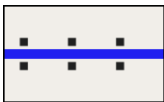
mtb:scale:uphill=2



mtb:scale:uphill=3



mtb:scale:uphill=4



mtb:scale:uphill=5