



Dashboard

Layout

Default

Phone

Device Preview

Size

Desktop Browser (1000 x 800)

Sheets

- sheet1
- number of ...
- Airport at high...
- Airlines Final
- Number of fligh...

Objects

- Horizontal Container
- Vertical Container
- Text
- Extension
- Ask Data
- Data Story
- Image
- Blank
- Workflow
- Web Page

Airlines Final

Airline ID	Name	Icao	Callsign	
110	ACES Colombia	AES	ACES	
1224	AeroRep	RPB	AEROREPUBLICA	
4691	SATENA	NSE	SATENA	
5020	TAMPA	TPA	TAMPA	
11765	EasyFly	EFY	EASYFLY	
16151	CCML Airlines	CCC	Null	
16262	Fly Colombia (Interliging Flights)	3FF	Null	

Country

Colombia

Active

Y

Active

Y

Data Source

sheet1

number of airports

Airport at highest altitude

Airlines Final

Number of flight from Airport

Dashboard 1

Dashboard 2

Dashboard 3

Dashboard 4

Story 1



Dashboard

Layout

Default

Phone

Device Preview

Size

Desktop Browser (1000 x 8...

Sheets

sheet1

number of ...

Airport at highe...

Airlines Final

Number of fligh...

Objects

Horizontal Container

Vertical Container

Text

Extension

Ask Data

Data Story

Image

Blank

Workflow

Web Page

Airport at highest altitude

Name (airports.csv)	City	ICAO (airports.csv)	
Daocheng Yading Airport	Daocheng	ZUDC	14,472
Qamdo Bangda Airport	Bangda	ZUBD	14,219
Kangding Airport	Kangding	ZUKD	14,042
Ngari Gunsa Airport	Shiquanhe	ZUAL	14,022
El Alto International Airport	La Paz	SLLP	13,355
Capitan Nicolas Rojas Airport	Potosi	SLPO	12,913
Yushu Batang Airport	Yushu	ZYLS	12,816

Data Source

sheet1

number of airports

Airport at highest altitude

Airlines Final

Number of flight from Airport

Dashboard 1

Dashboard 2

Dashboard 3

Dashboard 4

Story 1

10 marks 10 rows by 1 column SUM(Altitude): 133,408

Dashboard Layout

Default

Phone

Device Preview

Size

Desktop Browser (1000 x 800)

Sheets

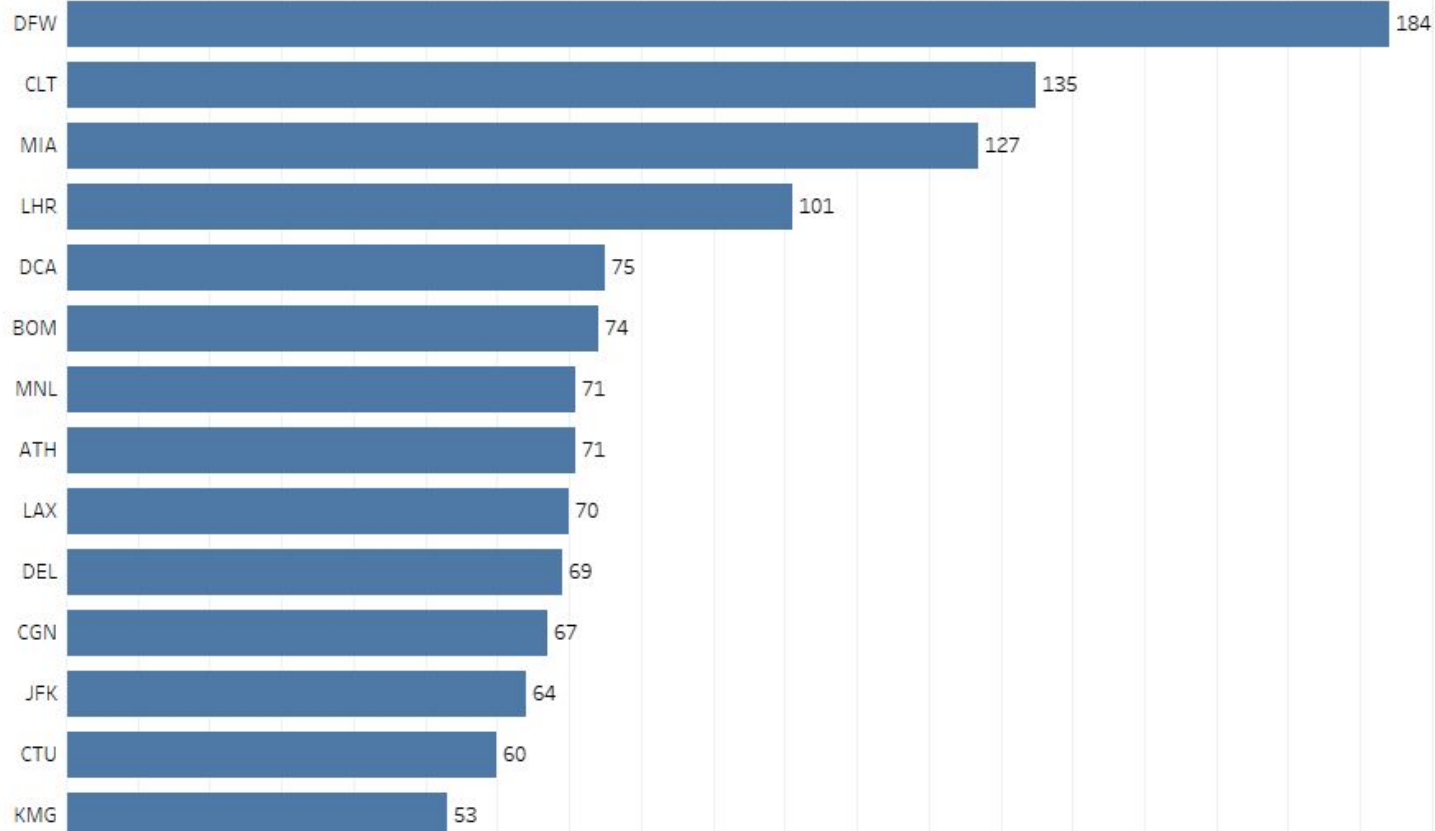
- sheet1
- number of ...
- Airport at high...
- Airlines Final
- Number of fligh...

Objects

- Horizontal Container
- Vertical Container
- Text
- Extension
- Ask Data
- Data Story
- Image
- Blank
- Workflow
- Web Page

Number of flight from Airport

Source



Data Source sheet1 number of airports Airport at highest altitude Airlines Final Number of flight from Airport Dashboard 1 Dashboard 2 Dashboard 3 Dashboard 4 Story 1

3409 marks 3409 rows by 1 column SUM of AGG(No. of airports): 6.162



Story Layout

New story point

Blank

Duplicate

sheet1
number of ...
Airport at highe...
Airlines Final
Number of fligh...
Dashboard 1
Dashboard 2
Dashboard 3
Dashboard 4

A Drag to add text

☒ Show title

Size

Story (1016 x 964)

Global Air Transportation Network

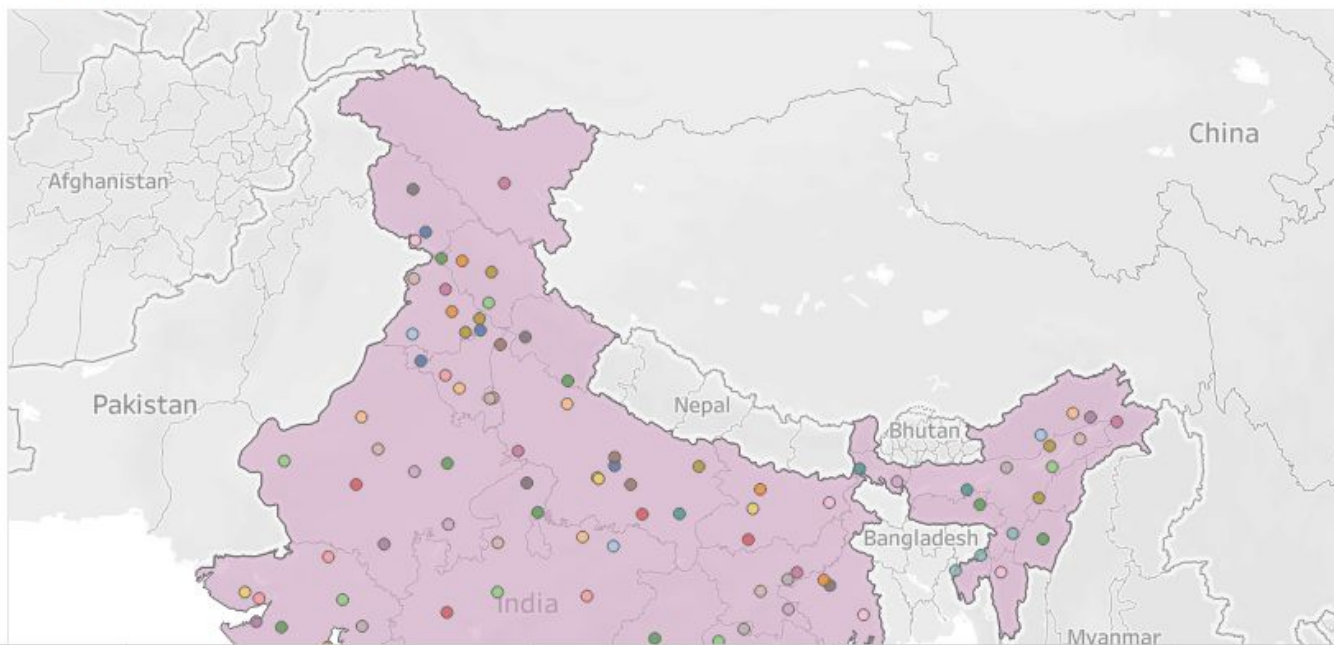
World Map Showing Countries with details of Airports.

Table showing Airports which are at Highest Altitude in the world and within the Country.

Table Showing List of All Airlines within the Country.

Bar Graphs S
Airports & N

sheet1



Country (airports.csv)

India

City

Null
Adampur
Agartala
Agatti Island
Agra
Ahmedabad
Aizwal
...

numb
er of
airpo
rts

Data Source sheet1 number of airports Airport at highest altitude Airlines Final Number of flight from Airport Dashboard 1 Dashboard 2 Dashboard 3 Dashboard 4 Story 1

149 marks 1 row by 1 column SUM of AVG(Longitude): 11.900.94



Story Layout

New story point

Blank

Duplicate

sheet1
number of ...
Airport at highe...
Airlines Final
Number of fligh...
Dashboard 1
Dashboard 2
Dashboard 3
Dashboard 4

A Drag to add text

☒ Show title

Size

Story (1016 x 964)

Global Air Transportation Network

World Map Showing Countries with details of Airports.

Table showing Airports which are at Highest Altitude in the world and within the Country.

Table Showing List of All Airlines within the Country.

Bar Graphs S
Airports & N

Airport at highest altitude

Name (airports.csv)	City	ICAO (airports.csv)	
Daocheng Yading Airport	Daocheng	ZUDC	14,472
Qamdo Bangda Airport	Bangda	ZUBD	14,219
Kangding Airport	Kangding	ZUKD	14,042
Ngari Gunsa Airport	Shiquanhe	ZUAL	14,022
El Alto International Airport	La Paz	SLLP	13,355

Data Source sheet1 number of airports Airport at highest altitude Airlines Final Number of flight from Airport Dashboard 1 Dashboard 2 Dashboard 3 Dashboard 4 Story 1





Story Layout

New story point

Blank

Duplicate

sheet1
number of ...
Airport at highe...
Airlines Final
Number of fligh...
Dashboard 1
Dashboard 2
Dashboard 3
Dashboard 4

A Drag to add text

☒ Show title

Size

Story (1016 x 964)

Global Air Transportation Network

World Map Showing Countries with details of Airports.

Table showing Airports which are at Highest Altitude in the world and within the Country.

Table Showing List of All Airlines within the Country.

Bar Graphs S
Airports & N

Airlines Final

Airline ID	Name	Icao	Callsign	
110	ACES Colombia	AES	ACES	
1224	AeroRep	RPB	AEROREPUBLICA	
4691	SATENA	NSE	SATENA	
5020	TAMPA	TPA	TAMPA	
11765	EasyFly	EFY	EASYFLY	

Country

Colombia

Active

Y

Active

Y

Data Source sheet1 number of airports Airport at highest altitude Airlines Final Number of flight from Airport Dashboard 1 Dashboard 2 Dashboard 3 Dashboard 4 Story 1





Story Layout

New story point

Blank

Duplicate

- sheet1
- number of ...
- Airport at high...
- Airlines Final
- Number of fligh...
- Dashboard 1
- Dashboard 2
- Dashboard 3
- Dashboard 4

A Drag to add text

☒ Show title

Size

Story (1016 x 964)

Global Air Transportation Network

< details of

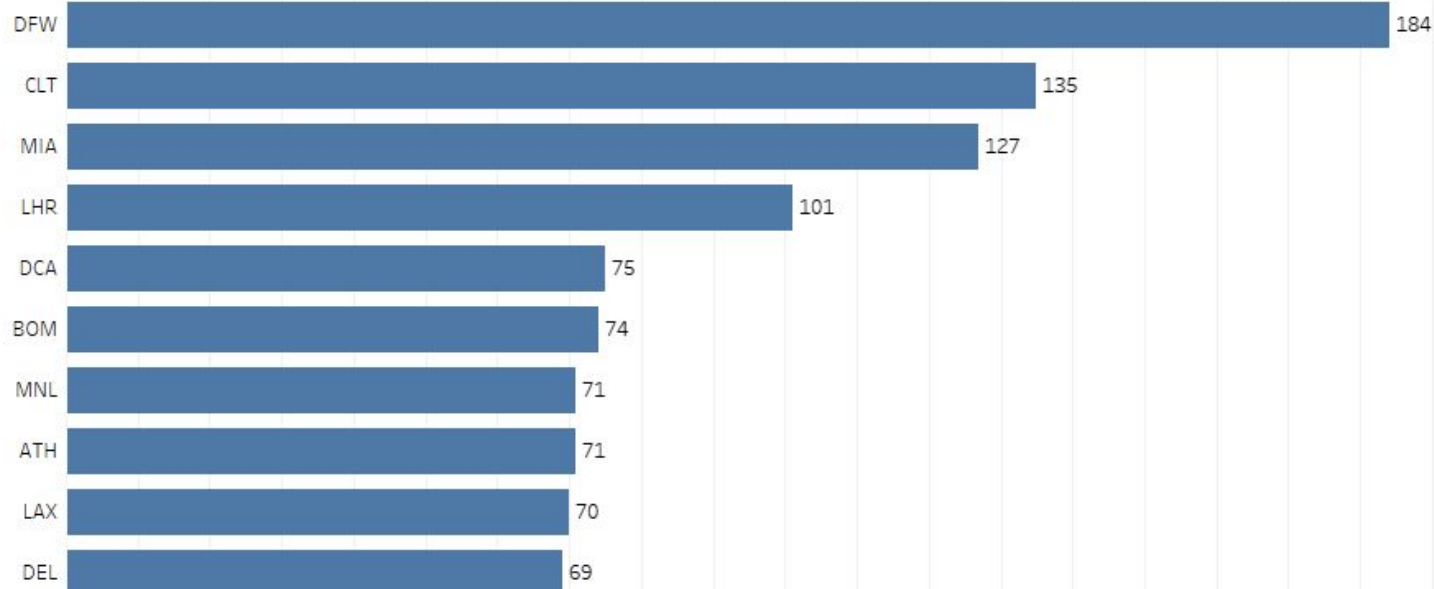
Table showing Airports which are at Highest Altitude in the world and within the Country.

Table Showing List of All Airlines within the Country.

Bar Graphs Showing Countries with Max No. of Airports & No. of Flights from Airports. >

Number of flight from Airport

Source...



Data Source sheet1 number of airports Airport at highest altitude Airlines Final Number of flight from Airport Dashboard 1 Dashboard 2 Dashboard 3 Dashboard 4 Story 1

