



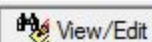
Open Documents

140-14-Ferizaj

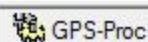
Management

Tools

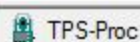
Point Id	Point Class	Date/Time	Easting	Northing	Ellip. Hgt.	Code	Posn. + Hgt. Qlty
<input checked="" type="checkbox"/> 100	Measured	09/01/2020 13:41:16	7514676.1241	4692391.3540	615.9858		0.0335
<input checked="" type="checkbox"/> 101	Measured	09/01/2020 13:41:38	7514676.3998	4692391.1535	615.9930		0.0294
<input checked="" type="checkbox"/> 102	Measured	09/01/2020 13:43:48	7514664.9880	4692465.4804	616.8423		0.0317
<input checked="" type="checkbox"/> 300	Measured	09/01/2020 13:56:15	7514716.9883	4692391.2346	616.2389		0.0436
<input checked="" type="checkbox"/> 301	Measured	09/01/2020 13:57:47	7514699.6838	4692390.8917	615.9726		0.0274
<input checked="" type="checkbox"/> 302	Measured	09/01/2020 13:59:12	7514676.5419	4692390.4725	615.6509		0.0206
<input checked="" type="checkbox"/> A1	Measured	09/01/2020 14:33:20	7514676.8759	4692387.9810	615.6446		0.0266
<input checked="" type="checkbox"/> A156784	Measured	09/01/2020 14:00:27	7514662.8977	4692385.5643	615.4234		0.0230
<input checked="" type="checkbox"/> A156785	Measured	09/01/2020 13:58:45	7514682.8082	4692389.0078	615.7251		0.0202
<input checked="" type="checkbox"/> A156786	Measured	09/01/2020 13:57:24	7514699.2161	4692389.2576	615.9130		0.0260
<input checked="" type="checkbox"/> A156787	Measured	09/01/2020 13:56:01	7514717.5906	4692388.8282	616.2136		0.0124
<input checked="" type="checkbox"/> A156811	Measured	09/01/2020 13:53:35	7514705.2583	4692439.8502	616.3767		0.0174
<input checked="" type="checkbox"/> A156812	Measured	09/01/2020 13:50:23	7514696.8922	4692473.8666	617.1496		0.0168
<input checked="" type="checkbox"/> A156850	Measured	09/01/2020 14:05:35	7514648.4062	4692432.2990	616.0251		0.0248
<input checked="" type="checkbox"/> A156851	Measured	09/01/2020 14:08:17	7514633.0149	4692479.6370	616.6089		0.0209
<input checked="" type="checkbox"/> A156852	Measured	09/01/2020 14:09:46	7514632.3681	4692481.6359	616.6596		0.0259
<input checked="" type="checkbox"/> A156853	Measured	09/01/2020 14:11:22	7514659.8554	4692488.3942	616.9811		0.0244
<input checked="" type="checkbox"/> A156854	Measured	09/01/2020 14:15:44	7514665.3181	4692465.4074	616.7351		0.0214
<input checked="" type="checkbox"/> A156855	Measured	09/01/2020 13:47:34	7514696.6641	4692473.8398	617.0312		0.0276
<input checked="" type="checkbox"/> B156785	Measured	09/01/2020 14:38:48	7514682.7825	4692389.0180	615.7306		0.0206
<input checked="" type="checkbox"/> B156786	Measured	09/01/2020 14:37:45	7514699.2165	4692389.2166	615.8975		0.0279
<input checked="" type="checkbox"/> B156787	Measured	09/01/2020 14:36:25	7514717.5563	4692388.8310	616.1840		0.0270
<input checked="" type="checkbox"/> RR3PK1	Measured	09/01/2020 14:47:06	7515395.6865	4692703.0270	616.2788		0.0349
<input checked="" type="checkbox"/> RTCM-Ref 0313	Reference	09/01/2020 13:36:46	7514653.5370	4692425.6163	611.6599		0.0000



View/Edit



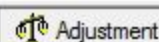
GPS-Proc



TPS-Proc



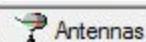
Level-Proc



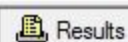
Adjustment



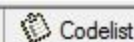
Points



Antennas



Results



Codelist