

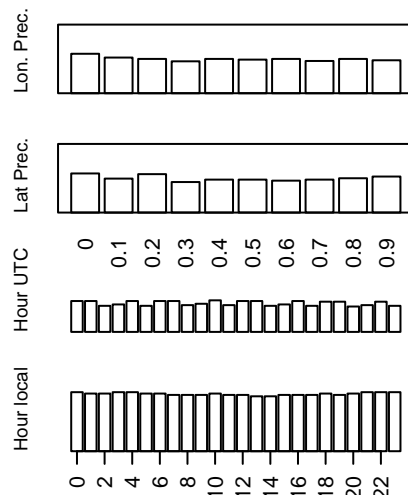
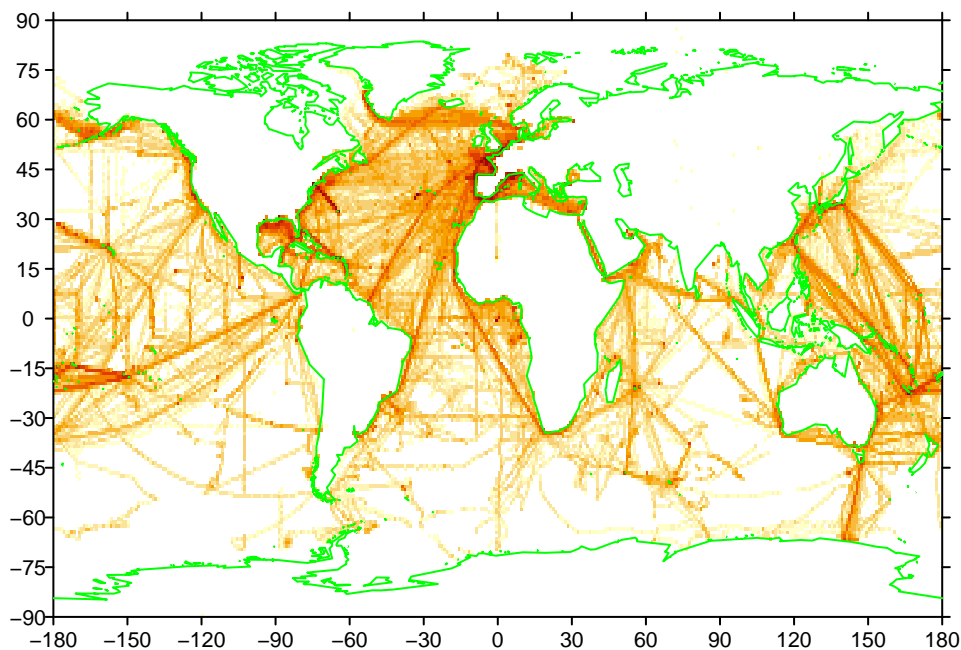
C3S2_D311_Lot1 Marine: ICOADS_3.0.0 sid = 159; dck = 782

Date range = 1980-01-03 to 2013-01-06

Source = Global Ocean Surface Underway Data (GOSUD v2) from NCEI in WOD format rec'd 19/05/2015

Deck = Global Ocean Surface Underway Data (GOSUD)

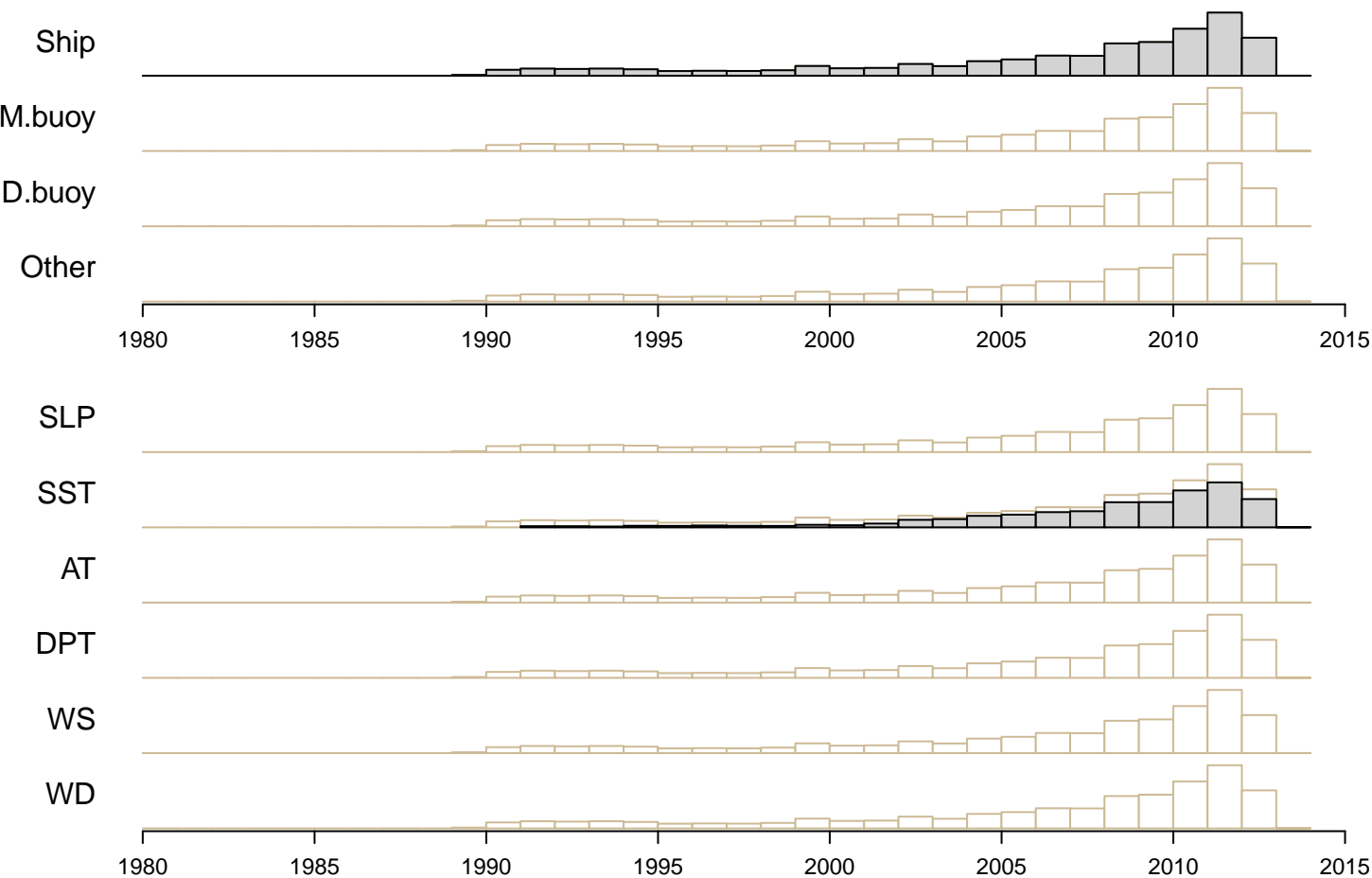
Number of observations = 1108002



ID valid = 1108002

ID invalid = 0

ID generic or missing = 0



C3S2_D311_Lot1 marine data summary