

✓

Land & Boundaries

2

3

4


5


Legality

Valuation

Agriculture Certification

Local Intelligence


 Land Images




Upload data here

Comments

Add your comment here

 Landscape View of Farmland




Upload data here

Select which is slope side?

Slope Side

Comments

Add your comment here


 Shape of the Land

Select Shape

Select

Comments

Add your comment here

 Water and Electricity Facility

☐ Water only

☐ Electricity only

☒ Both

Select Water Facility

☒ Bore

☐ Municipal


Select Electricity Facility


☒ 3 Phase

☐ 2 Phase

Comments

Add your comment here


 Master Plan



Upload data here

Comments

Add your comment here

 East Boundaries

Select what is in its side?

Land

East Owner Name


Age

Full Name

Age

Comments

Add your comment here

 West Boundaries

Select what is in its side?

Road

Type of Road

Type of Road


Width of Road

Width

Feet

Comments

Add your comment here

 North Boundaries

Select what is in its side?


Trees

Select Tree Count

Select

Comments

Add your comment here


 South Boundaries

Select what is in its side?

Other

Comments

Add your comment here


 Survey Report

☐ Private Survey

☐ Government Survey

☒ Both

Private Survey




Upload data here

Private Survey Number

Enter Private Survey Number

Government Survey



Upload data here

Government Survey Number

Enter Governement Survey Number

Comments

Add your comment here