

PROPOSED DRAFT LAYOUT PLAN IN S. NOS. 115 / P, 116 / P AND 117 / P SITUATED AT RAVIRYALA VILLAGE, MAHESHWARAM MANDAL, RANGA REDDY DISTRICT BELONGING TO: H.P.R. INFRA PROJECTS PVT. LTD. REPRESENTED BY ITS MANAGING DIRECTORS

1. SRI D. HARI SRINIVAS S / O D. RAMA KRISHNAIAH
2. SRI M. RAGHUNATH S / O M. BAPANAIAH

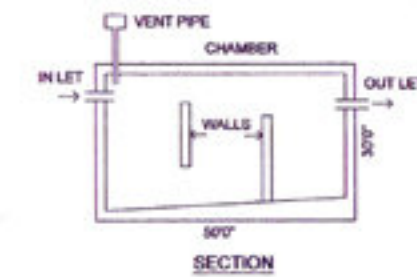
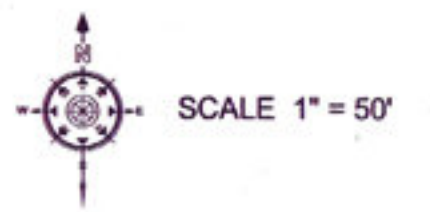
LANDUSE ANALYSIS :

TOTAL AREA	= 80345 Sq Yds.	67172.10 Sq Mts.
AREA AFFECTED BY ROAD WIDENING	= 917 Sq Yds.	766.65 Sq Mts.
NET LAYOUT AREA	= 79428 Sq Yds.	66405.45 Sq Mts.

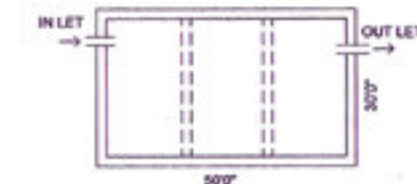
PARTICULARS	AREA IN SQ YDS.	AREA IN SQ MTS.	%
PLOTTED AREA	39407 Sq Yds.	32946.06 Sq Mts.	49.62 %
LIG AREA (20 Nos.) (05.27 % of plotted area)	2333 Sq Yds.	1950.49 Sq Mts.	02.94 %
EWS AREA (42 Nos.) (05.79 % of plotted area)	2563 Sq Yds.	2142.79 Sq Mts.	03.23 %
STORM WATER DRAIN AREA	1120 Sq Yds.	936.37 Sq Mts.	01.41 %
ROAD AREA	22846 Sq Yds.	19100.30 Sq Mts.	28.76 %
SOCIAL INFRASTRUCTURE AREA	2009 Sq Yds.	1679.62 Sq Mts.	02.53 %
OPEN AREA	8784 Sq Yds.	7343.82 Sq Mts.	11.05 %
STORM WATER DRAIN BUFFER ZONE AREA	367 Sq Yds.	306.83 Sq Mts.	00.46 %
TOTAL AREA	79429 Sq Yds.	66406.28 Sq Mts.	100.00 %

REFERENCES :

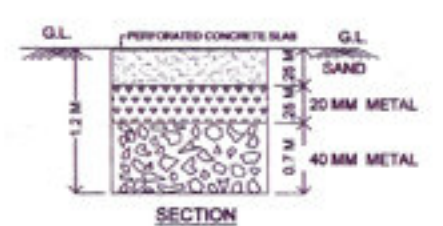
LAYOUT BOUNDARY	---
TOTAL LAYOUT AREA	16.41 Acres.
TOTAL NO OF PLOTS	192 Nos.
WATER HARVESTING PITS	□ WHP (4' x 4' x 4')



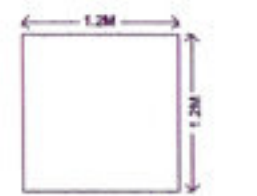
SECTION



SEPTIC TANK PLAN



SECTION



WATER HARVESTING PIT PLAN

1. *D. Hari Srinivas*

2. *M. Raghunath*

OWNERS' SIGNATURES

[Signature]
Council of Architecture
CA/2501/20082
M. SHANTHI RAJ KUMAR

ARCHITECT'S SIGNATURE

SITE LOCATION PLAN SHOWING S. NOS.
(Not to scale)

