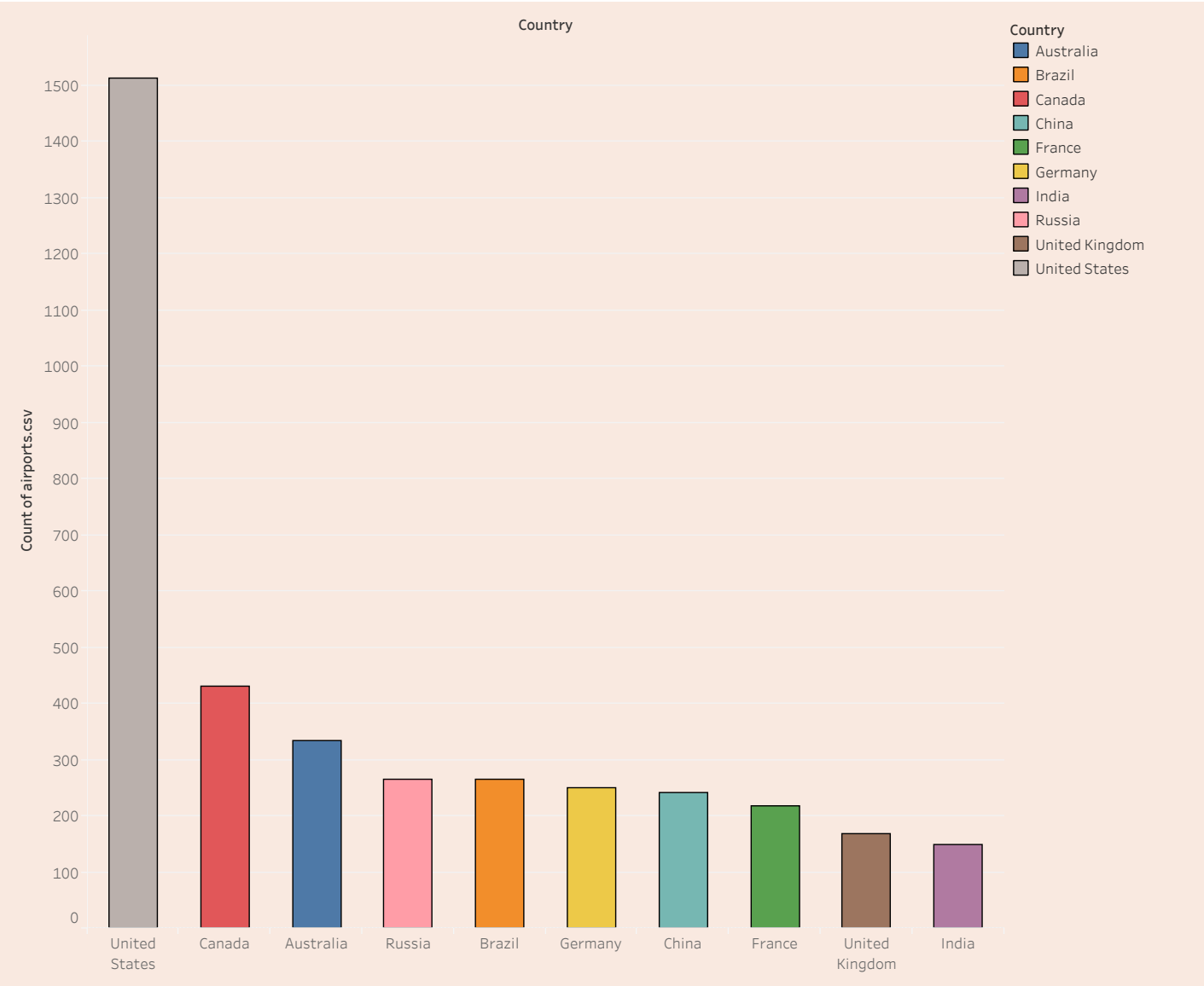


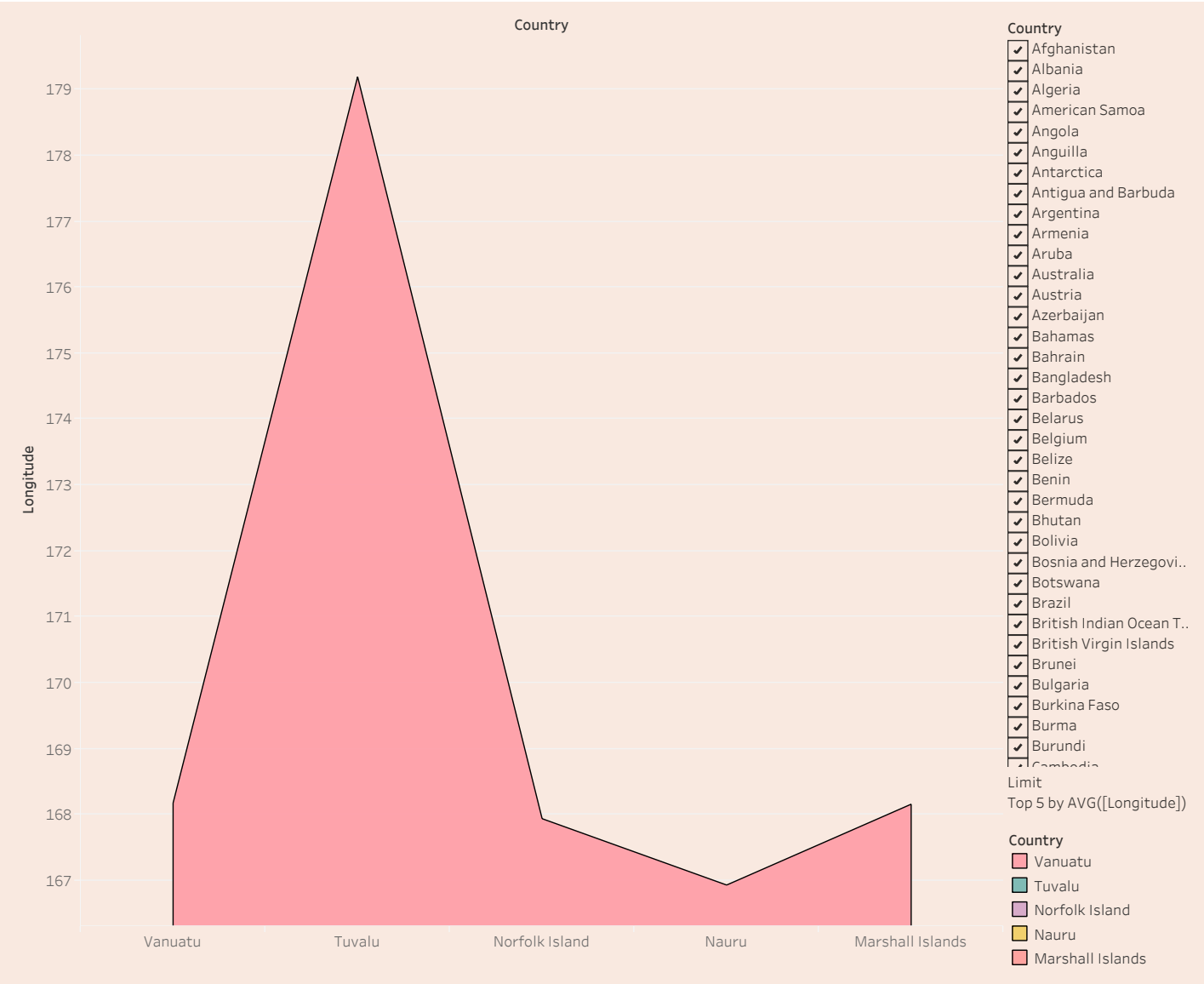
Story 1

This visualization explains about the count of airports in co..	This visualization explains about the top five largest longitude..	In this pie chart explains the top ten highest number of air..	In this tree maps explains the destination airports a..	In this bubble chart explains the stops of airlines. People can e..	Count of airlines in countries is represented by using ..
---	--	--	---	---	---



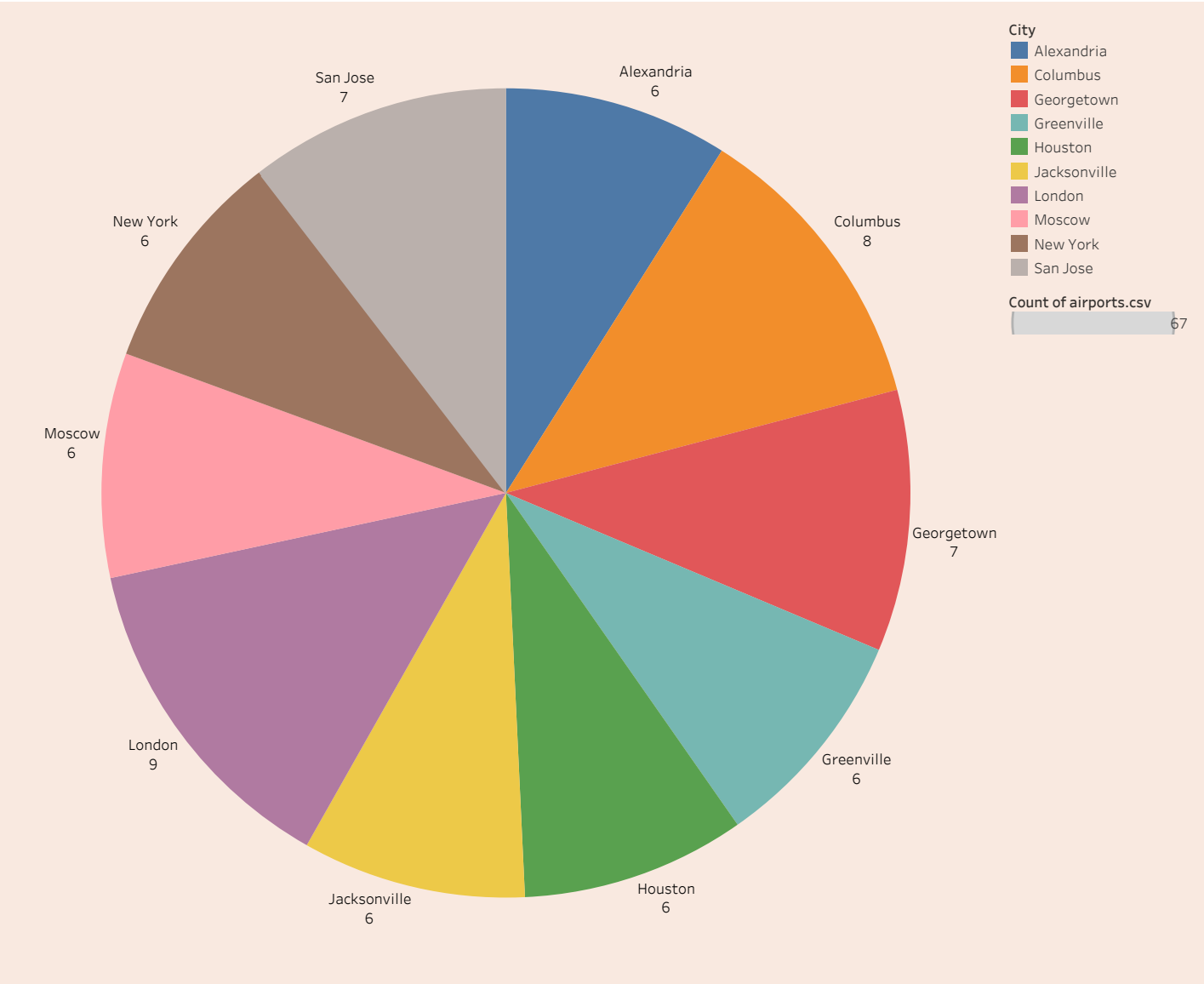
Story 1

- This visualization explains about the count of airports in co..
- This visualization explains about the top five largest longitude..
- In this pie chart explains the top ten highest number of air..
- In this tree maps explains the destination airports a..
- In this bubble chart explains the stops of airlines. People can e..
- Count of airlines in countries is represented by using ..



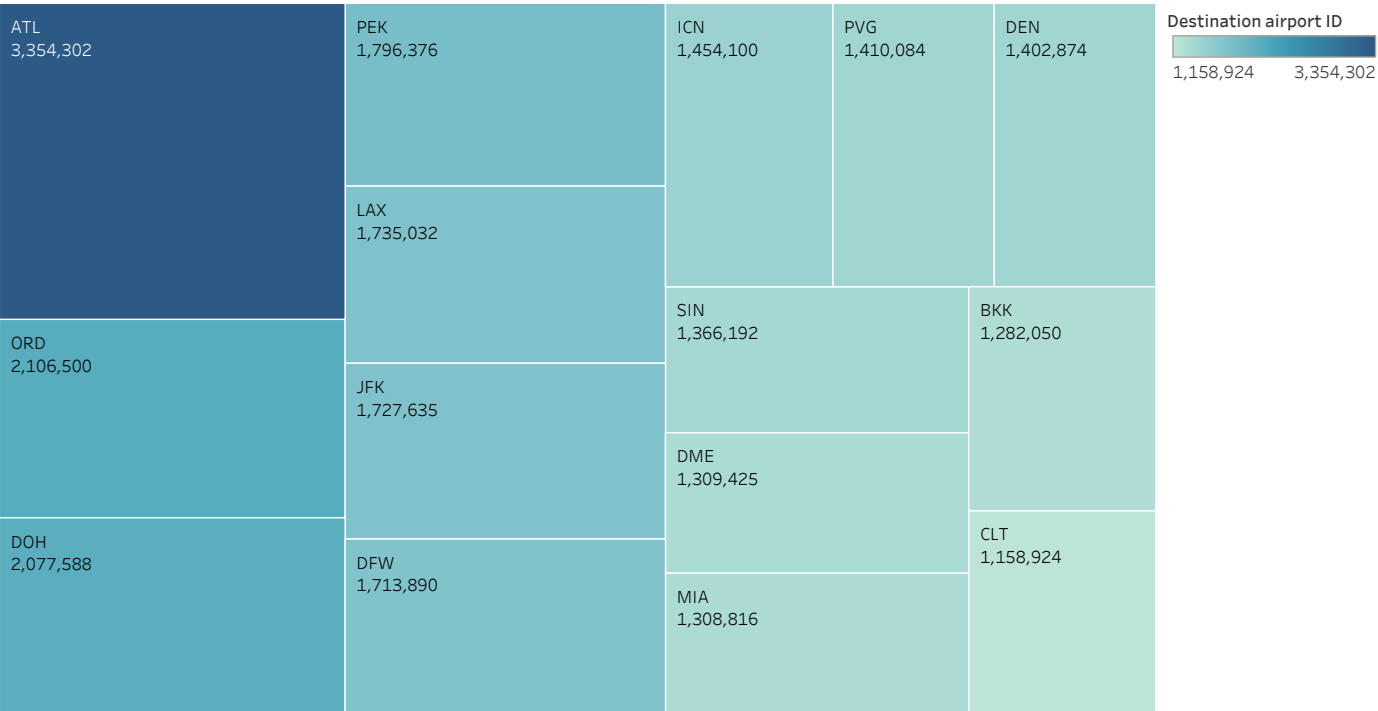
Story 1

This visualization explains about the count of airports in co..	This visualization explains about the top five largest longitude..	In this pie chart explains the top ten highest number of air..	In this tree maps explains the destination airports a..	In this bubble chart explains the stops of airlines. People can e..	Count of airlines in countries is represented by using ..
---	--	--	---	---	---



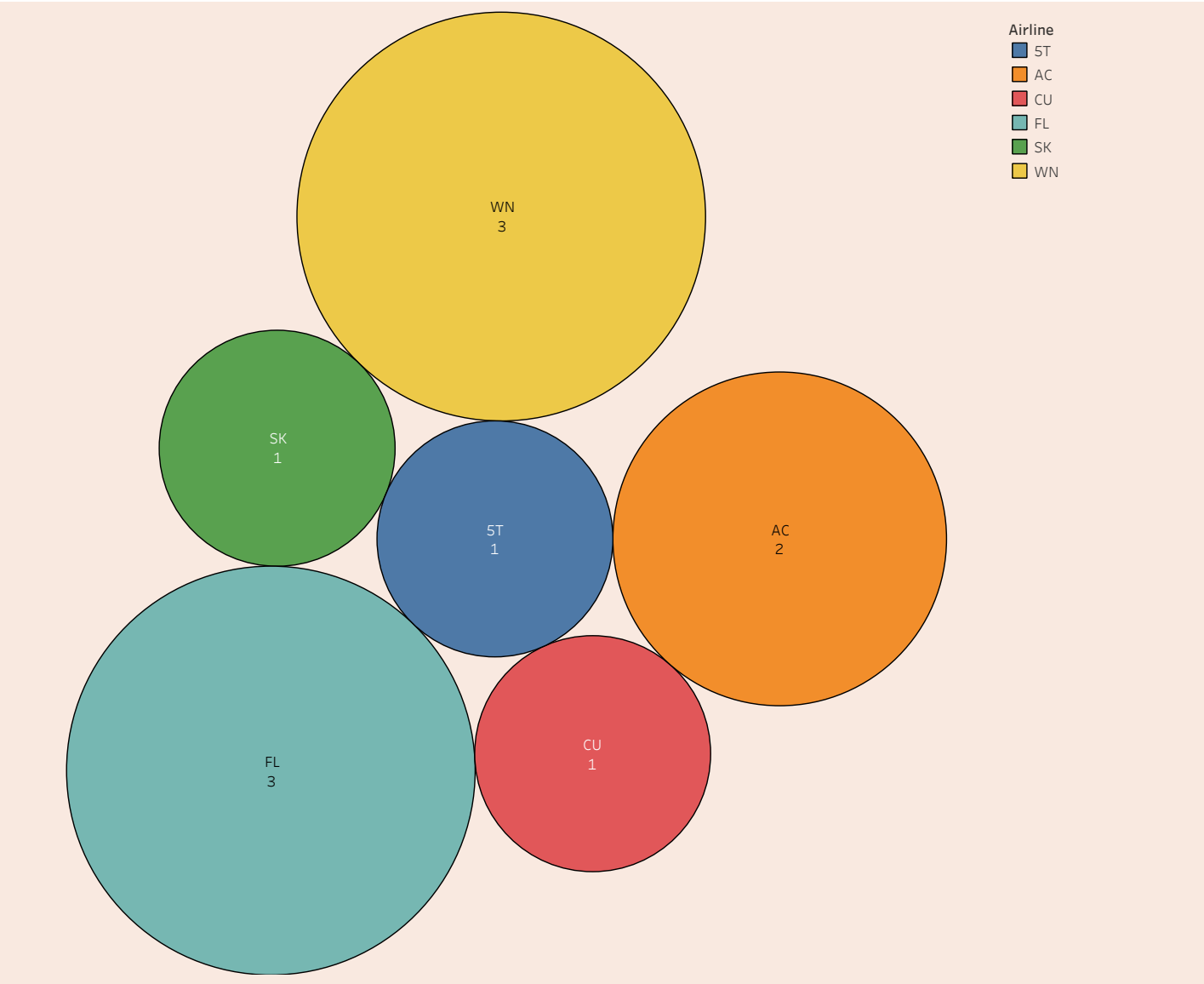
Story 1

This visualization explains about the count of airports in co..	This visualization explains about the top five largest longitude..	In this pie chart explains the top ten highest number of air..	In this tree maps explains the destination airports a..	In this bubble chart explains the stops of airlines. People can e..	Count of airlines in countries is represented by using ..
---	--	--	---	---	---



Story 1

This visualization explains about the count of airports in co..	This visualization explains about the top five largest longitude..	In this pie chart explains the top ten highest number of air..	In this tree maps explains the destination airports a..	In this bubble chart explains the stops of airlines. People can e..	Count of airlines in countries is represented by using ..
---	--	--	---	---	---



Story 1

- This visualization explains about the count of airports in co..
- This visualization explains about the top five largest longitude..
- In this pie chart explains the top ten highest number of air..
- In this tree maps explains the destination airports a..
- In this bubble chart explains the stops of airlines. People can e..
- Count of airlines in countries is represented by using ..

