


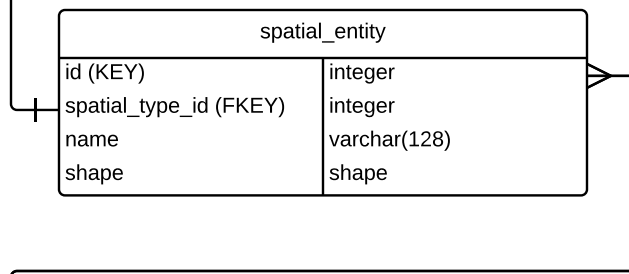
## Hack Oregon: Urban Development

Database design to enable display of data collected for one area type to be displayed in other area types, e.g. displaying tract data overlapping a neighborhood.



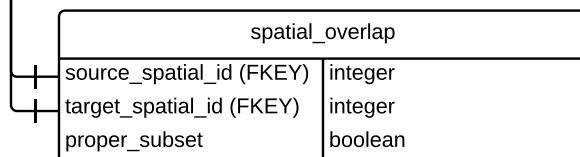
Examples:

- 1, Point
  - 2, Portland Neighborhood
  - 3, U.S. Census Tract
  - 4, Metro Council District
- ...



Examples:

- 22, 1, "4322 NE Fremont, Portland, OR 97213", <shape>
  - 33, 2, "Rose City Park", <shape>
  - 28, 3, "28.01", <shape>
  - 56, 4, "District 5", <shape>
- ...



Examples:

- 22, 33, true -- point contained in neighborhood
  - 22, 56, true -- point contained in district
  - 22, 28, true -- point contained in tract
  - 28, 33, false -- tract overlaps neighborhood
  - 28, 56, true -- tract contained in district
- ...