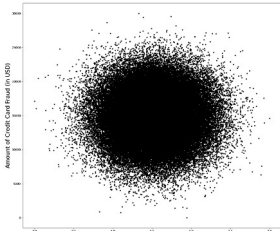
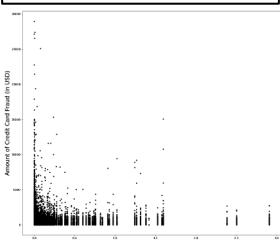


Correlation



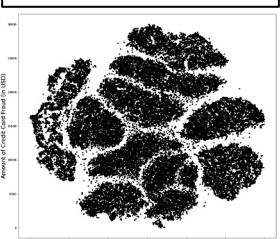
How weak or strong is the correlation between the city population and credit card fraud amount? (Answer: 0.73)

Extremum



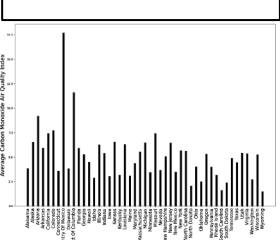
What is the highest amount of credit card fraud of any fraud occurrence? (Answer: 28,948.9)

Cluster



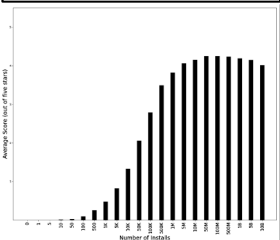
How many fraud organizations (clusters) are represented? (Answer: 10)

Derived Value




What is the average CO Air Quality Index in the entire US and Mexico from Jan '00 to May '16? (Answer: 5.997)

Retrieve Value



Range (Upper)

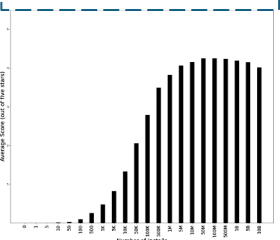


Range (Lower)



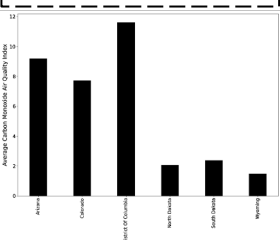
For frauds in cities with a population < 0.5m, what is the range of credit card fraud? (Answer: 6969 to 23631)

Filter



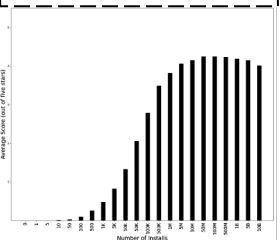
Which "# of installs" has an average review score > 4 stars? (Answers: 5M, 10M, 50M, 100M, 500M, 1B, 5B, 10B)

Rank/Order



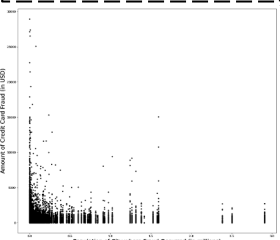
Rank the following states in descending order of average CO Air Quality Index. (Answer: DC, AZ, CO, SD, ND, WY)

Distribution



What shape of distribution does the histogram most resemble? (Answer: left skew)

Anomalies



What percentage of the data do you think is anomalous? (Answer: Less than 1%)