

# Discovering the geography of data opening at Data.gov

---

Haoliang Yu

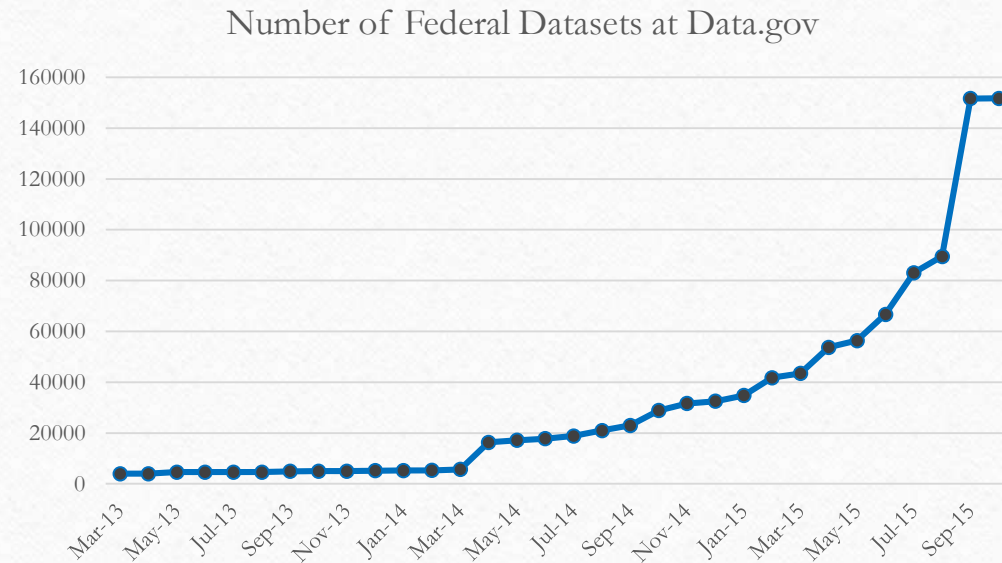
NBT Solutions LLC

[haoliang.yu@nbtsolutions.com](mailto:haoliang.yu@nbtsolutions.com)

NYGeoCon 2015

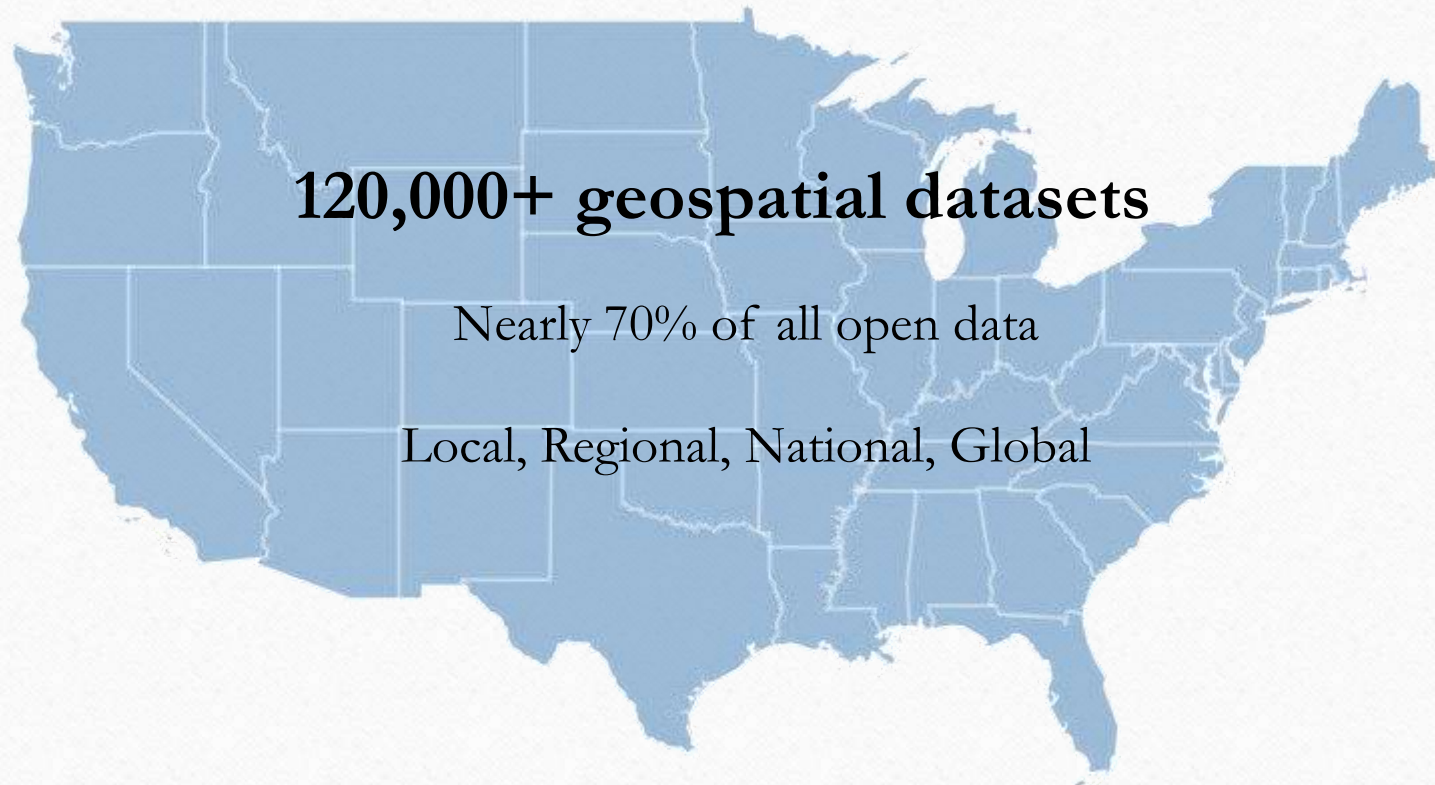
# Data.gov

- A major open data portal of federal government
- Starting from 2009, tens of thousands of datasets has been published by all federal agencies
- More than 190,000 datasets are open at Data.gov.



# Geospatial Datasets at Data.gov

---





# Geography of Open Data

- Spatial query at data.gov - location and boundary box
- Data amount, tags, publishers, and more
- Geographic difference of data availability
- CKAN APIs



12,633 datasets found

**New York state county boundaries and demography (Shapefile : 2000)**

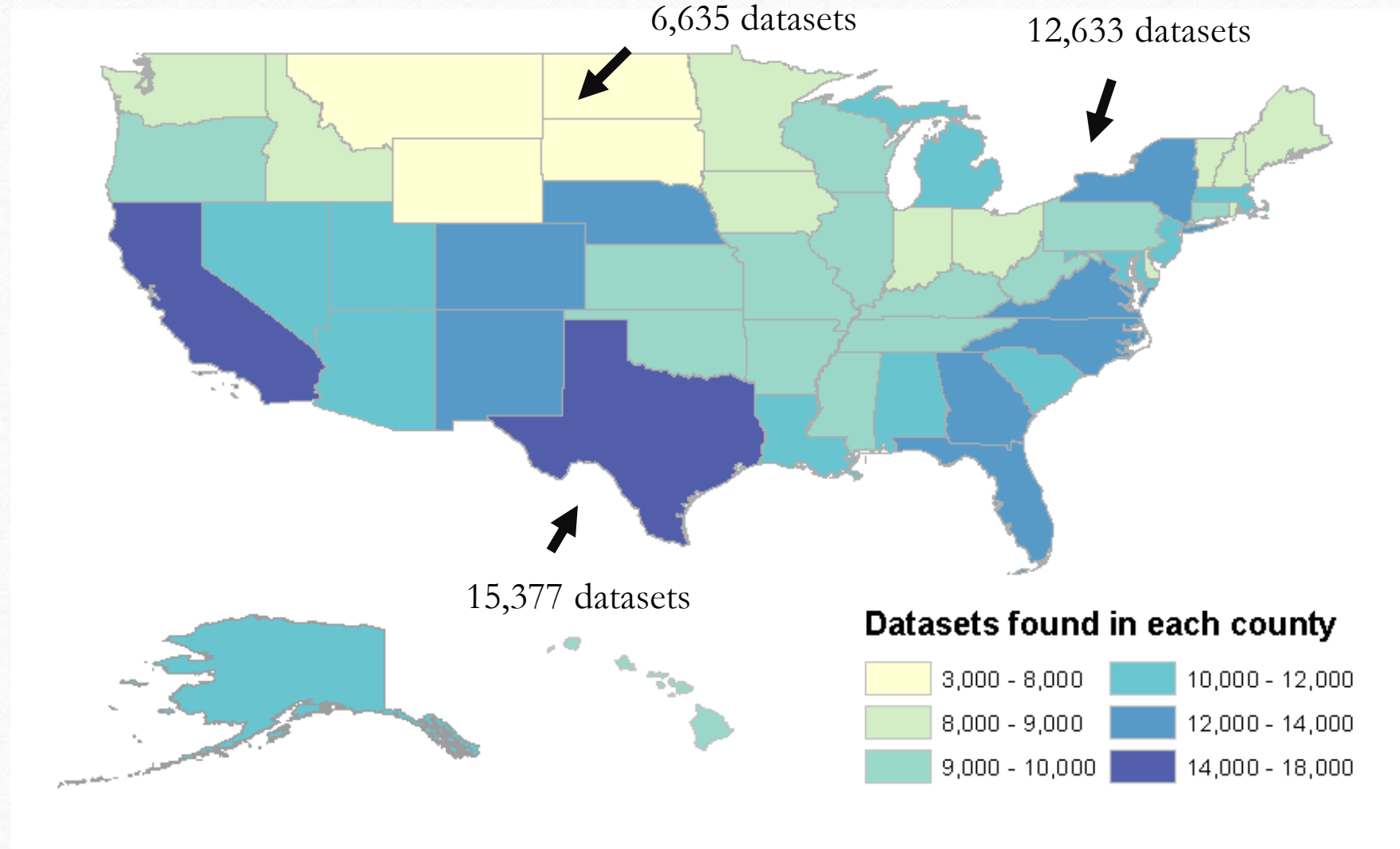
*Cornell University* – This dataset presents boundaries and basic demography from the 2000 Census for each county and county-equivalent area in New York state.

[HTML](#)

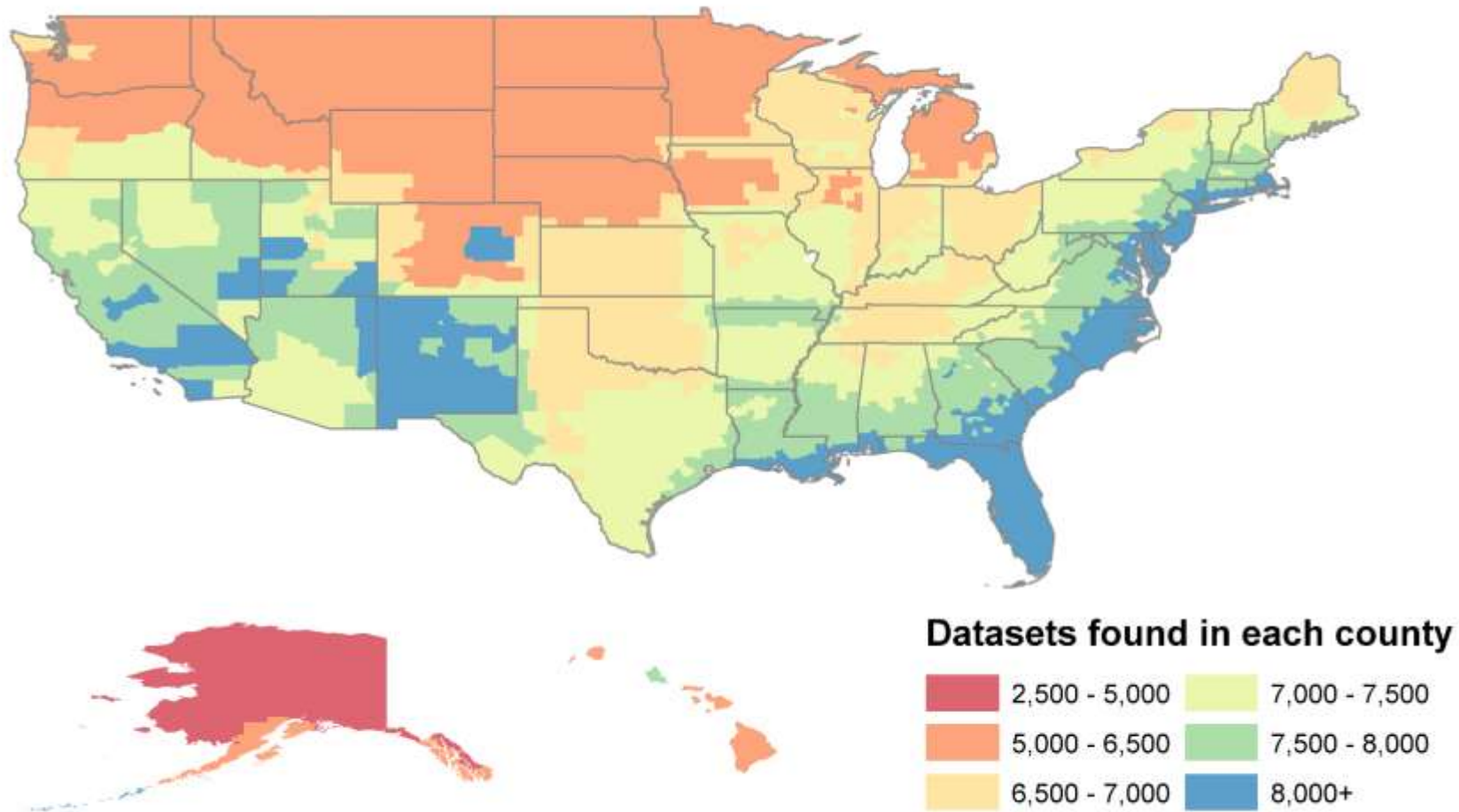
**Digital Elevation Models (DEM) - New York State** [37 recent views](#)

*Cornell University* – A Digital Elevation Model (DEM) contains a series of elevations ordered from south to north with the order of the columns from east to west. The DEM is formatted as...

# Datasets found at states

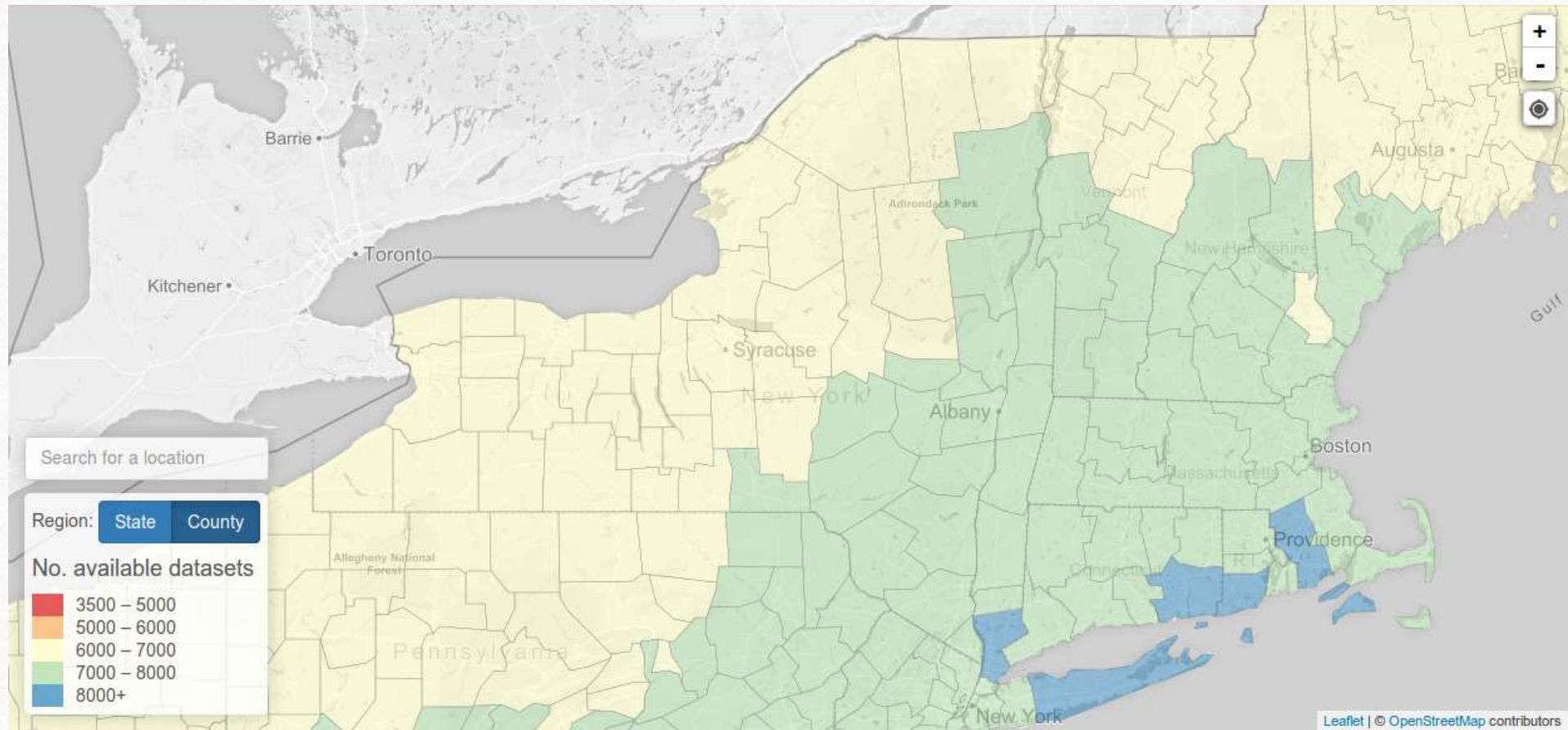


# Datasets found at counties

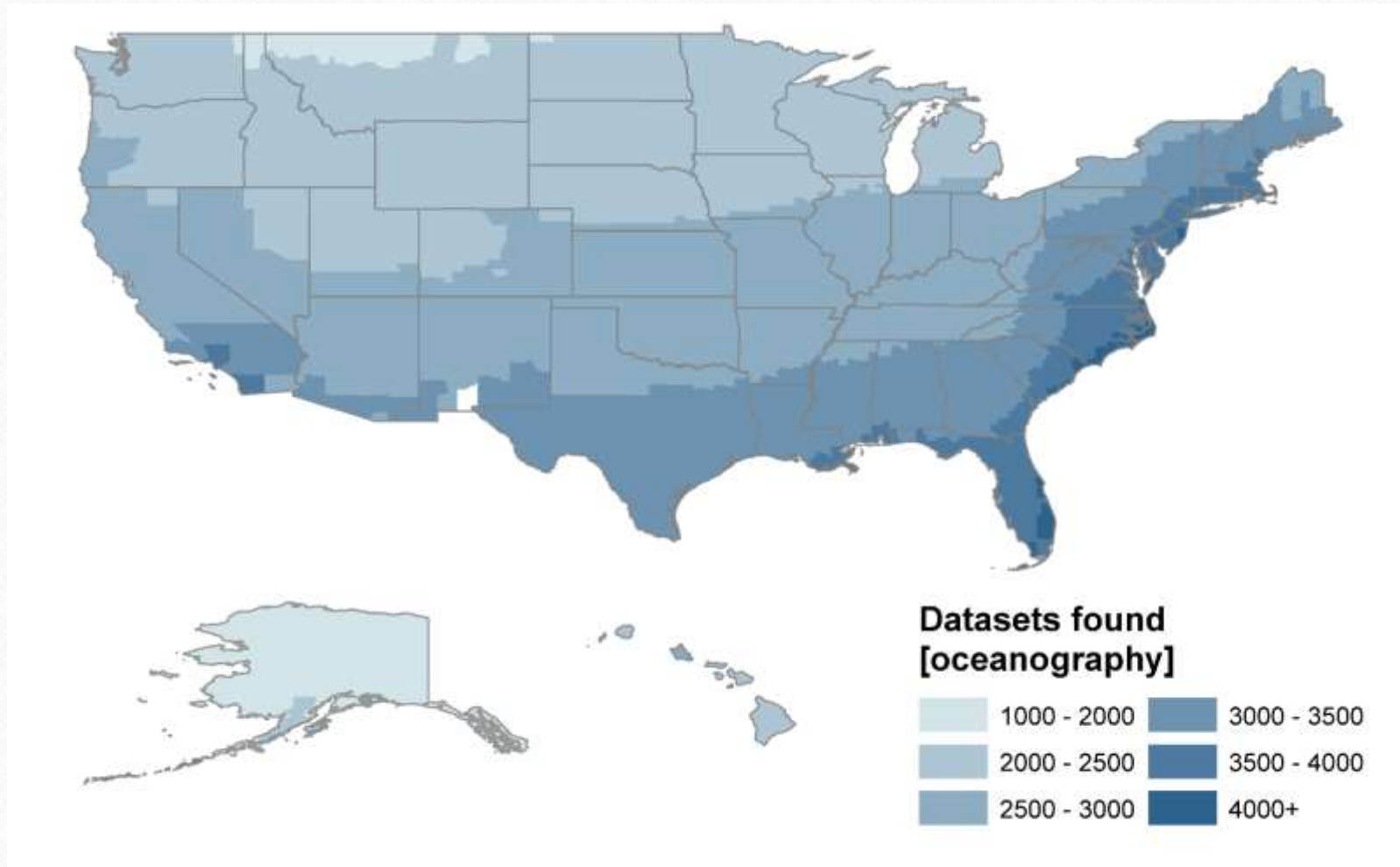




# Open Data at NYS

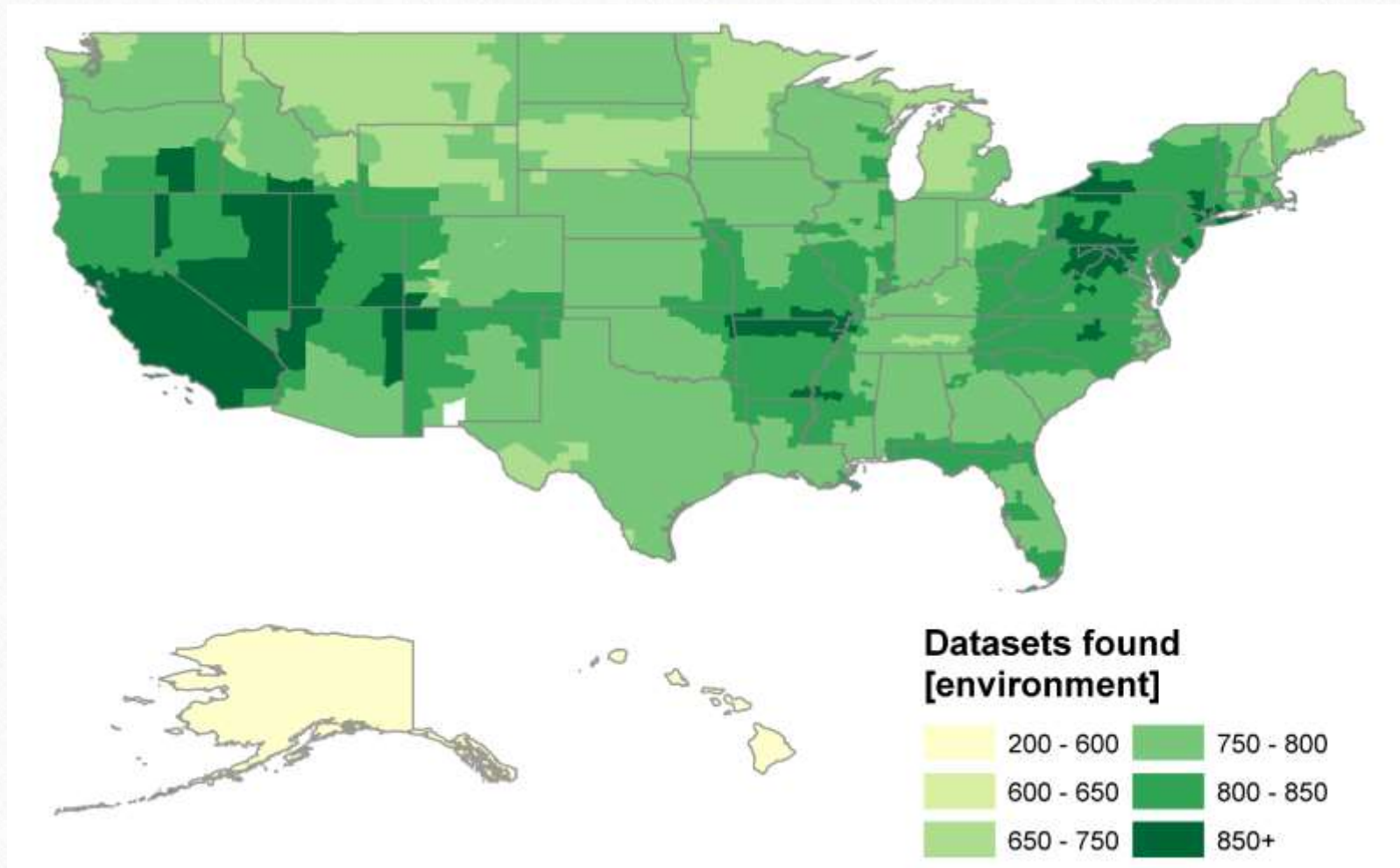


# Datasets tagged with oceanography

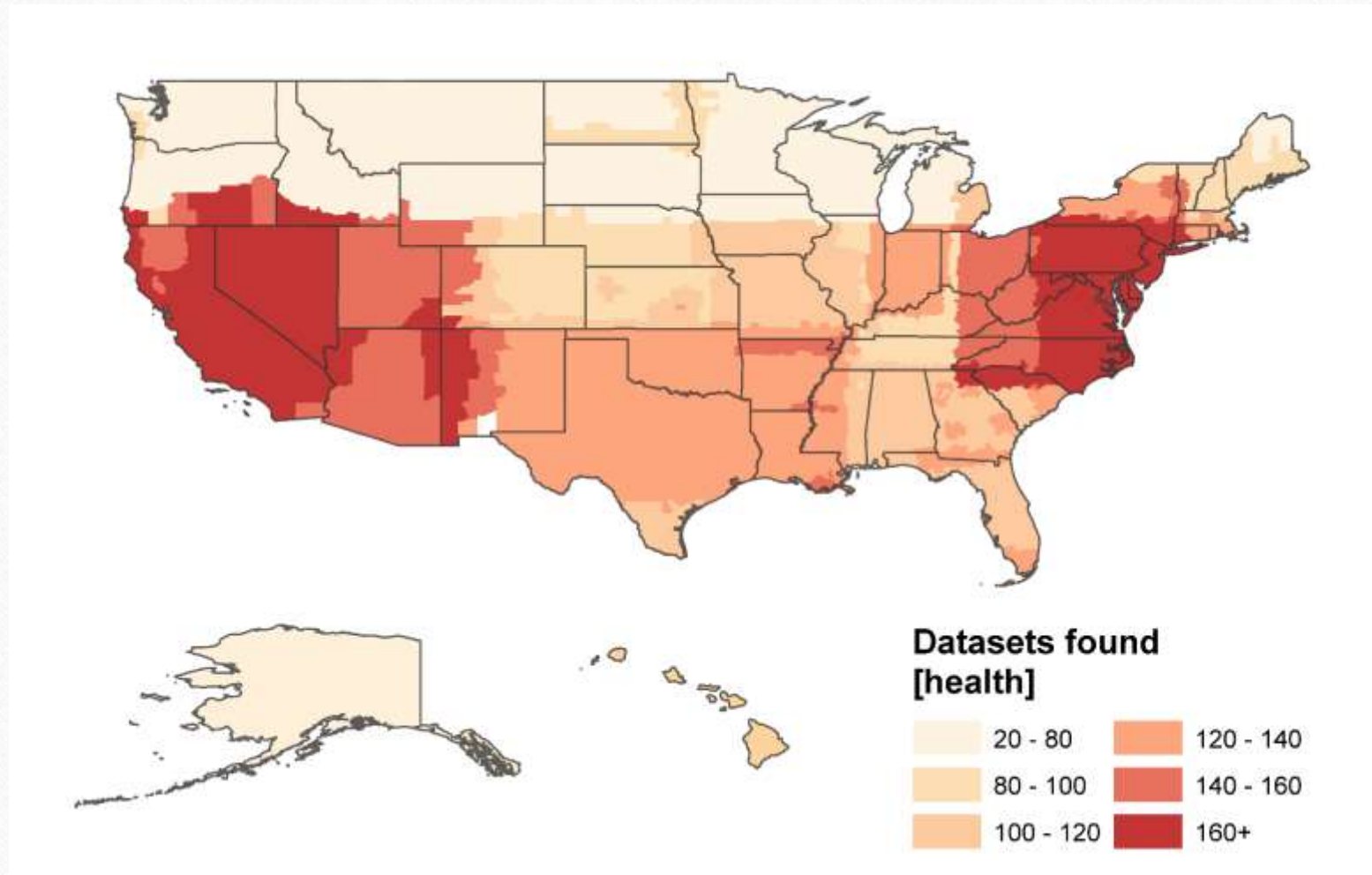




# Datasets tagged with environment

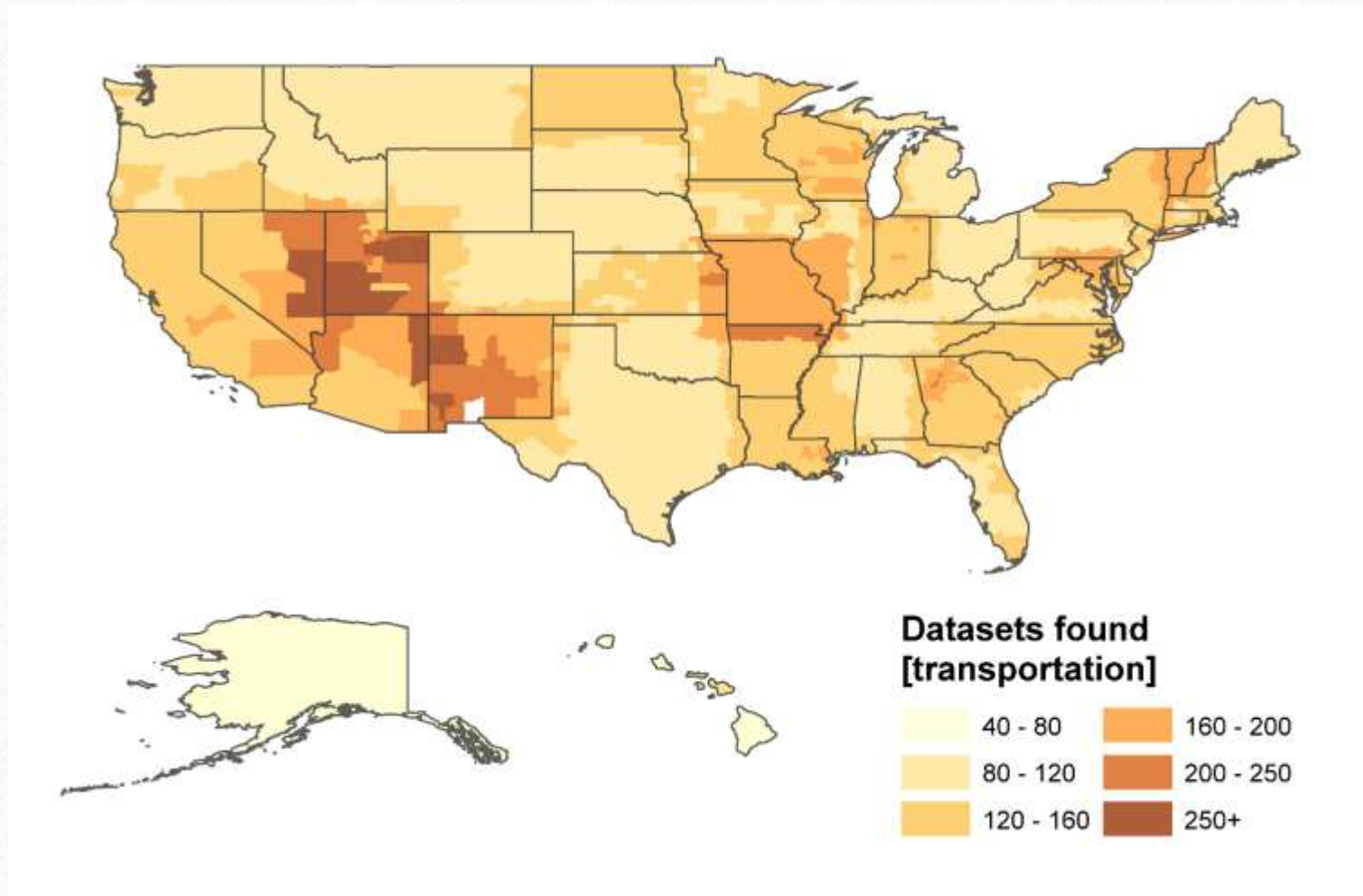


# Datasets tagged with health





# Datasets tagged with transportation





# Geography of open data

---

- Open data is not just a collection of numbers and attributes
- Locations - geographic distribution
- Exploring the geography of open data
  - Answering the question of where
  - Another perspective to evaluate data opening
- Future: web mapping, more precise dataset number, better summary of data content

Thank you!