

Oahu

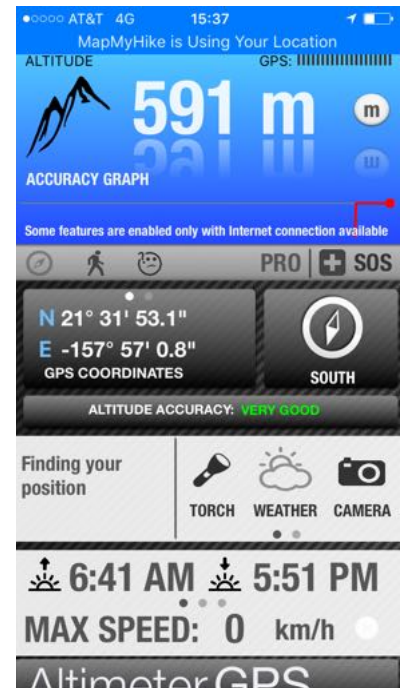
10 Nov 2016

Poamoho

Site 1, beating, litter

N21° 31.883' W157° 57.015'

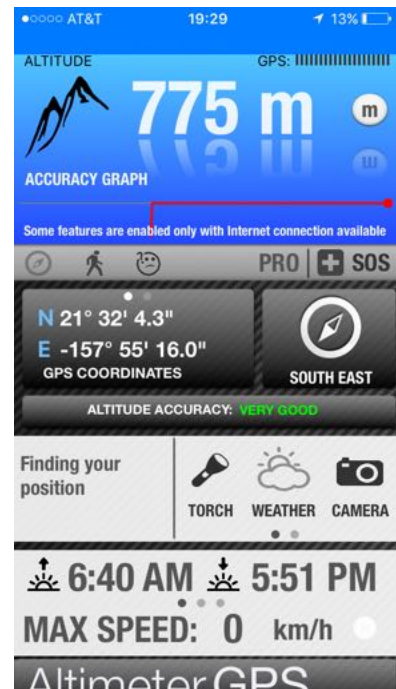
590 m



Site 2 (mid)
Poamoho mid sample
N21° 32.024' W157° 55.474'
731 m



Poamoho top sample
N21° 32.069' W157° 55.266'
772 m



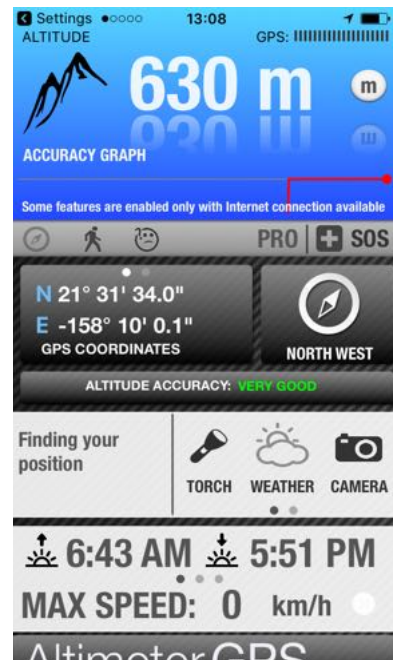
Kaala

Site 1 (low)

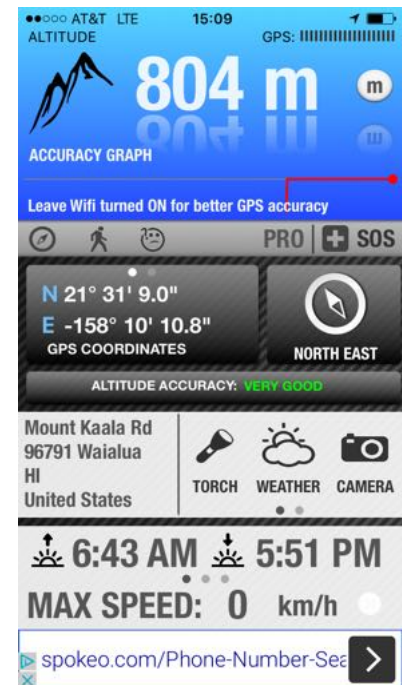
Kaala Sample 1

N21° 31.567' W158° 10.001'

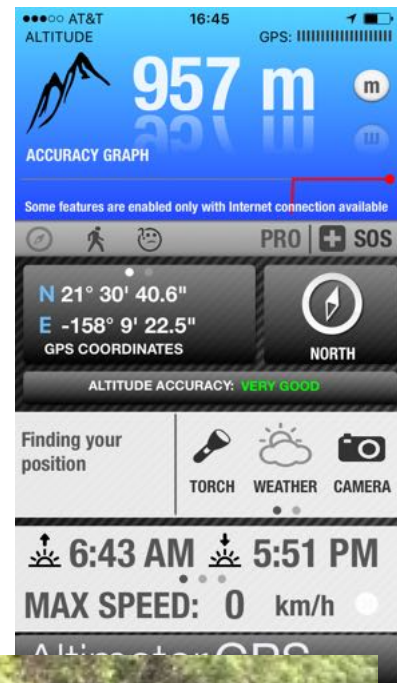
649 m



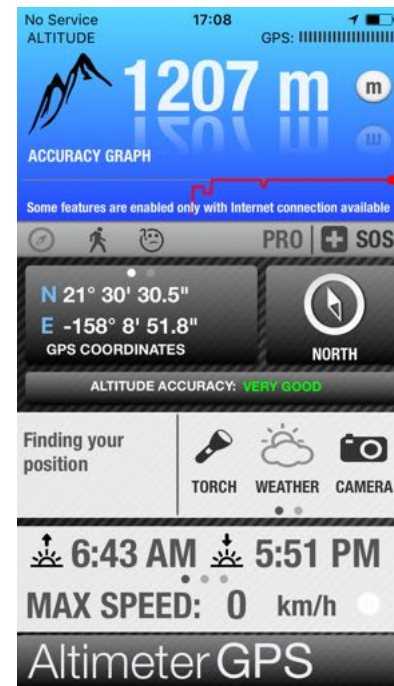
Site 2
Kaala Sample 2
N21° 31.147' W158° 10.177'
817 m



Site 3
Kaala Sample 3
N21° 30.675' W158° 09.374'
960 m

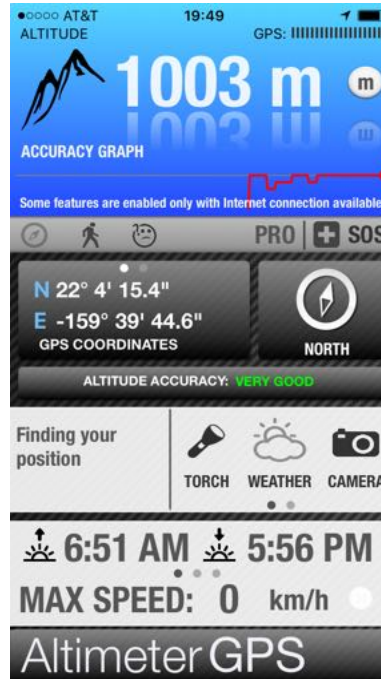


Site 4 (top, by diesel generator)
Kaala Sample 4
N21° 30.508' W158° 08.862'
1205 m


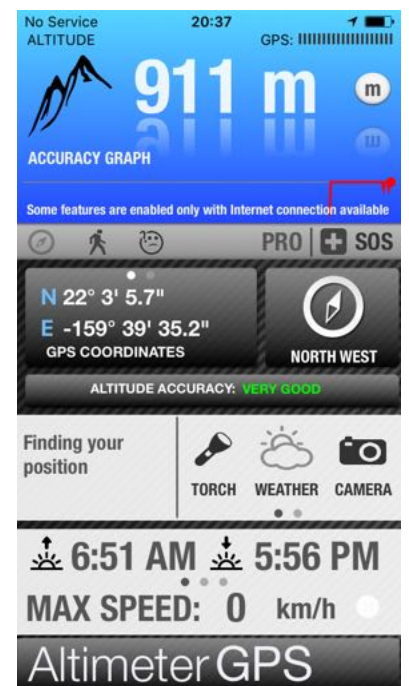


Kauai

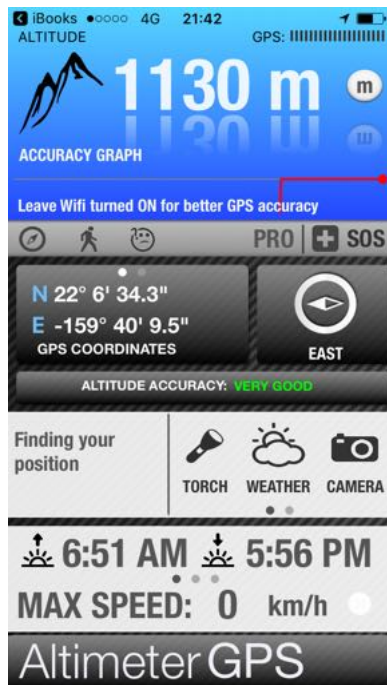
Waimea Canyon overlook, 14 Nov



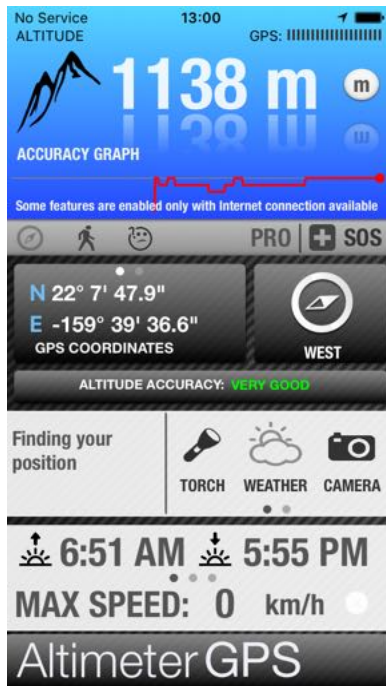
Kukui Loop Trail:
N22° 03.076' W159° 39.545'
871 m



Puu Hinahina Lookout:



Cabins

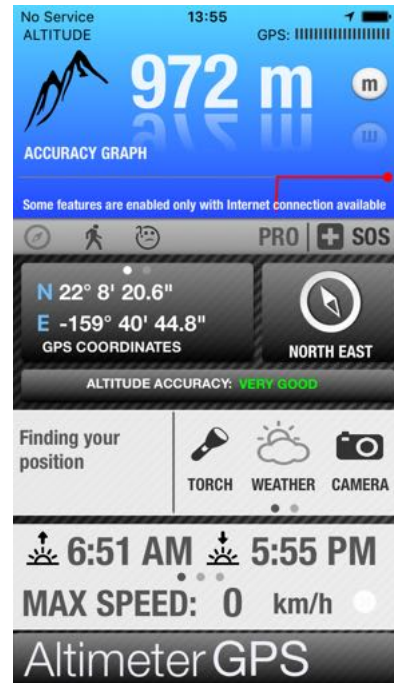


Nualolo trail, hike, Sample site, low, mid 15 Nov


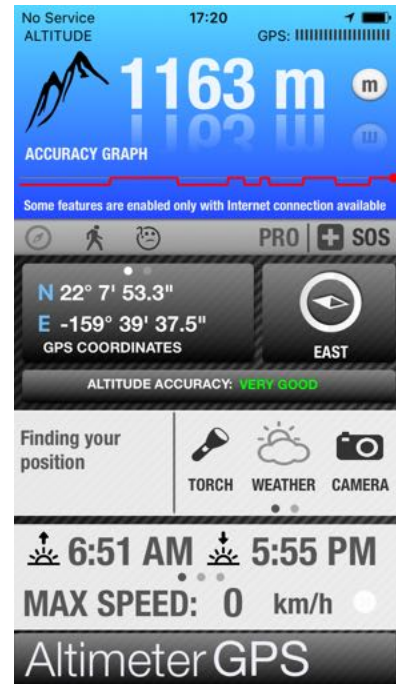
N22° 08.342' W159° 40.744'

979 m

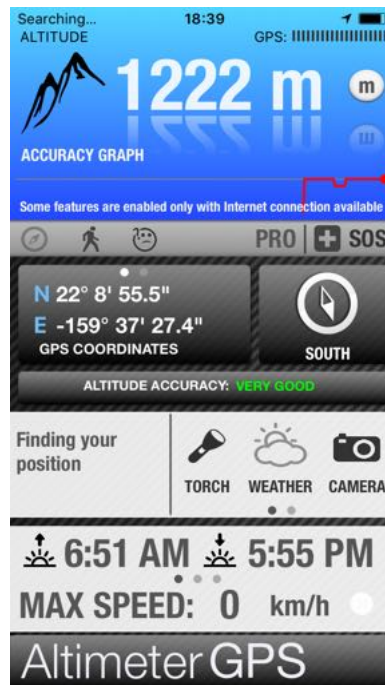
Low site – 2 miles down trail;



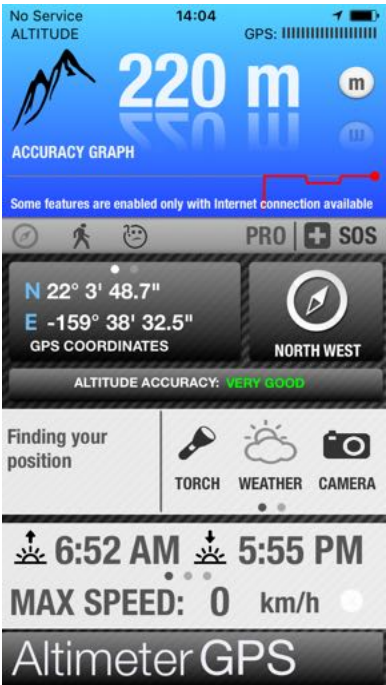
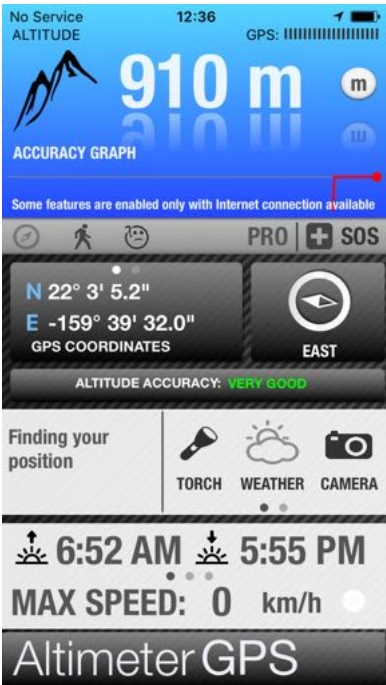
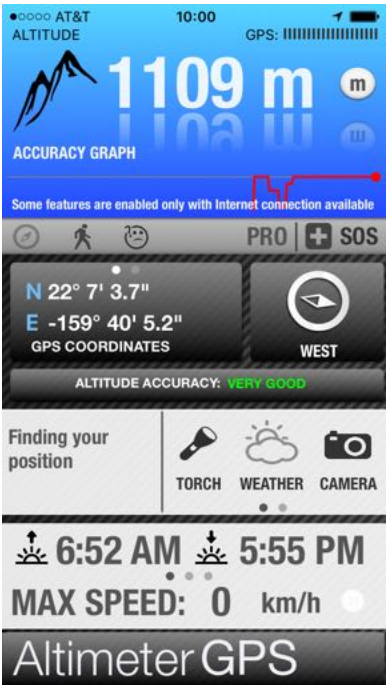
Top (high) site, near Kokee lodge.
N22° 07.893' W159° 39.626'
1170 m



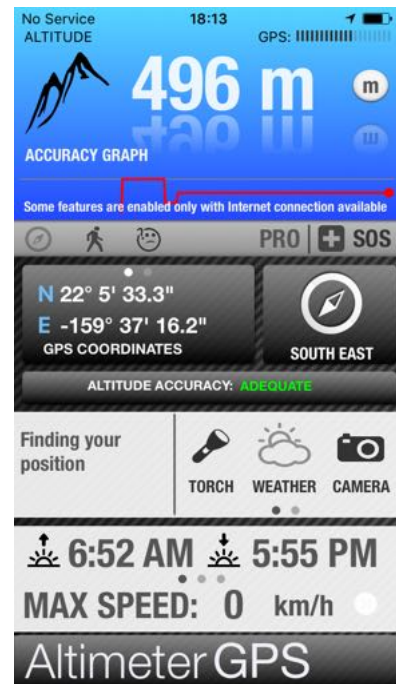
Ridge evening, 15 Nov



Hike down, 16 Nov


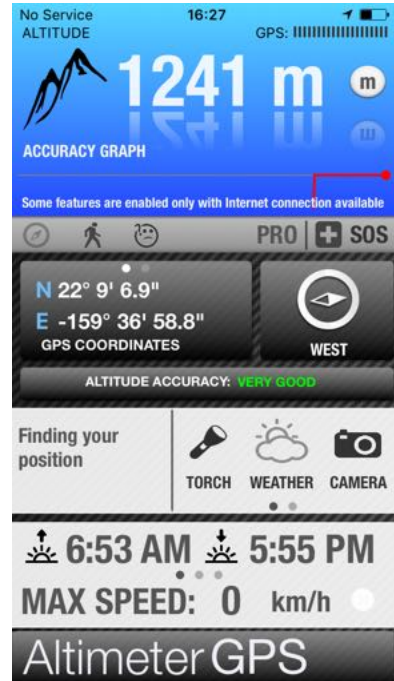
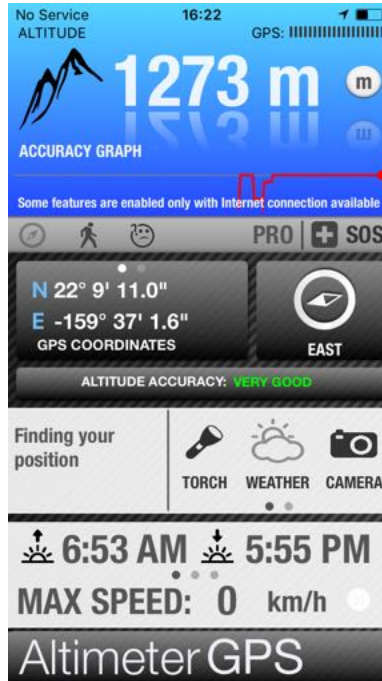
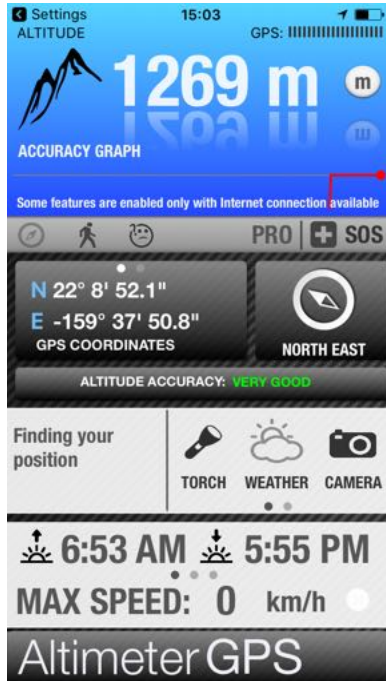


Bottom, 16 Nov, back of valley lomolima
N22° 05.563' W159° 37.285'
465 m

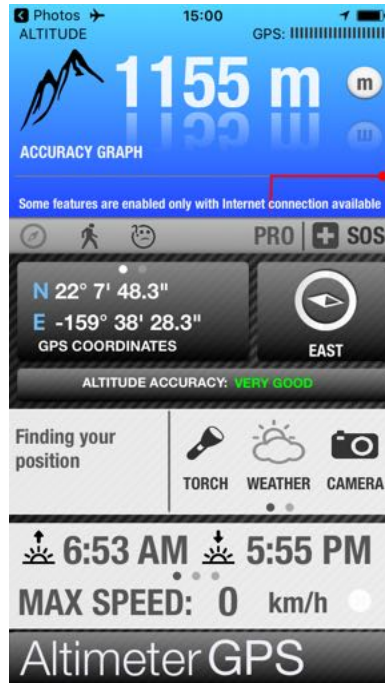
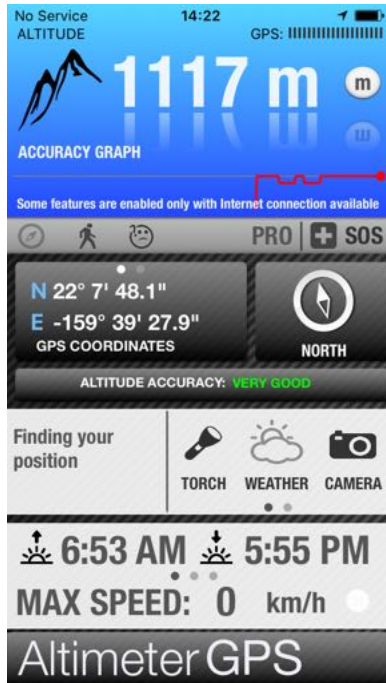


17 Nov, top, sampling

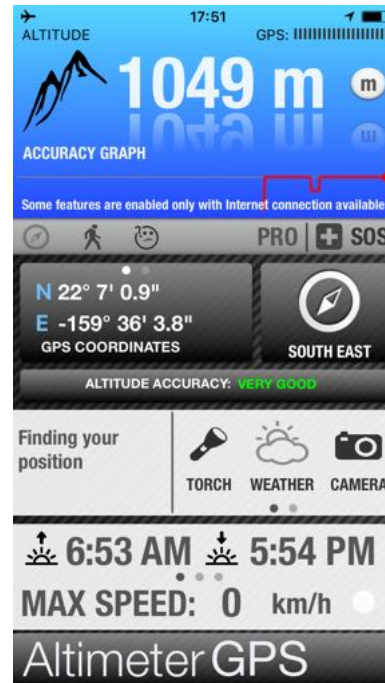
N22° 09.116' W159° 36.981'
1241 m



18 Nov, Camp 10 Rd
N22° 06.982' W159° 36.044'
1054 m

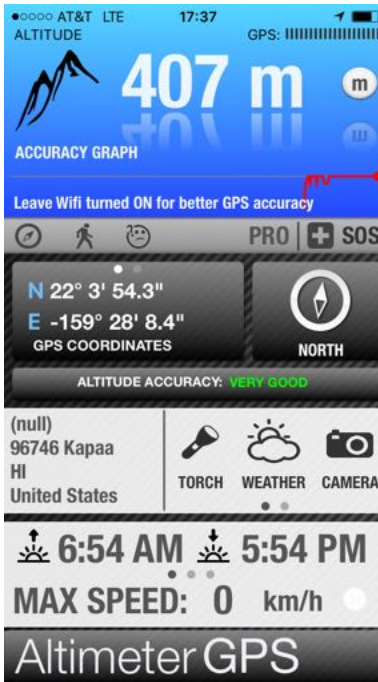
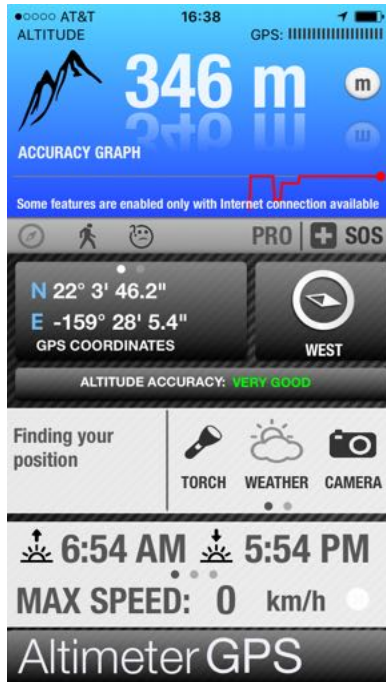


sampling Mohihi Ditch
N22° 06.982' W159° 36.044'
1054 m

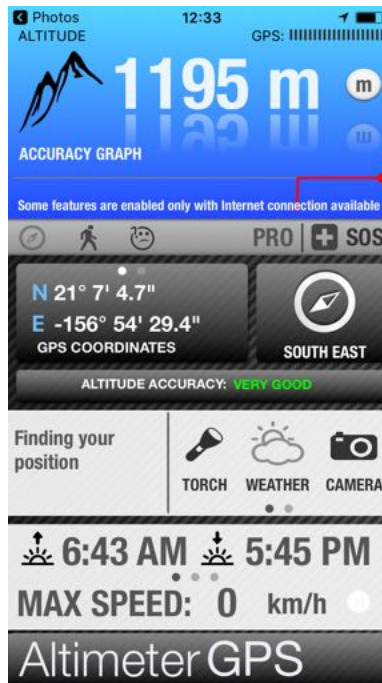
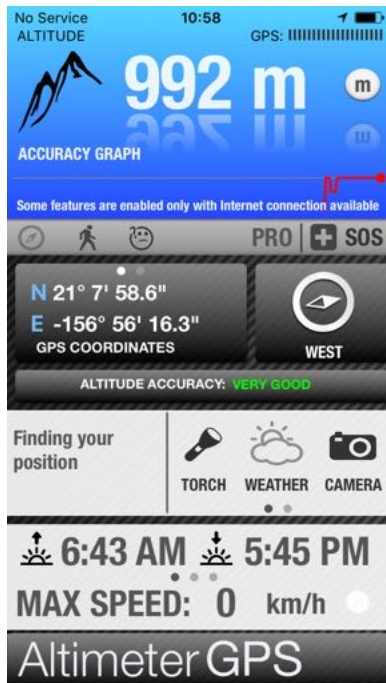


Blue Hole, 20 Nov

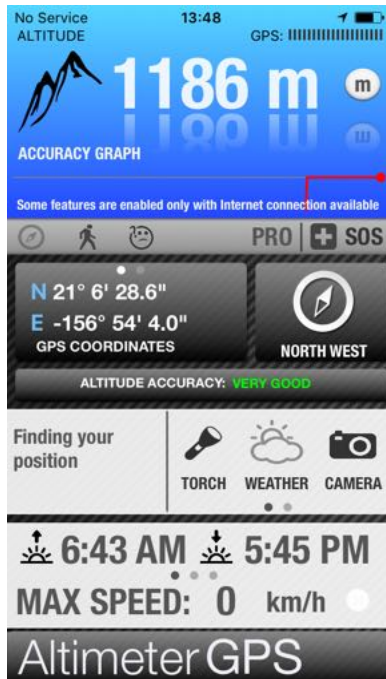
N22° 03.904' W159° 28.143'
413 m



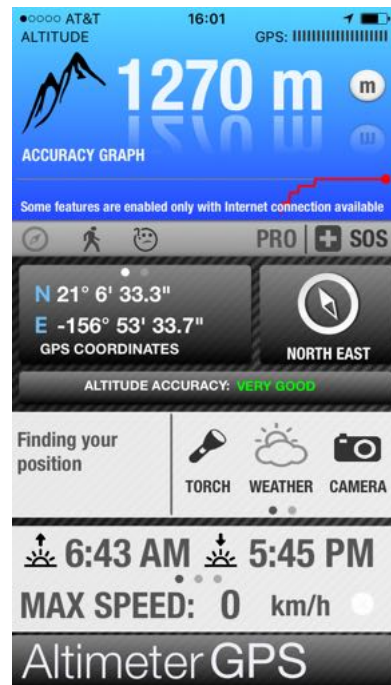
Molokai
along trail 22 Nov



Cabin 22 Nov



Top Sample by fence, 22 Nov
Beat 1, near Fence
N21° 06.556' W156° 53.558'
1268 m



night collecting, around cabin—see above

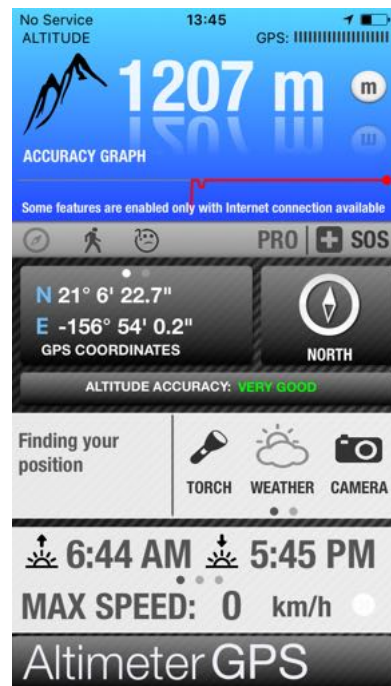
23 Nov, Mid and lower samples

trail junction sample site

N21° 06.385' W156° 53.988'
1210 m

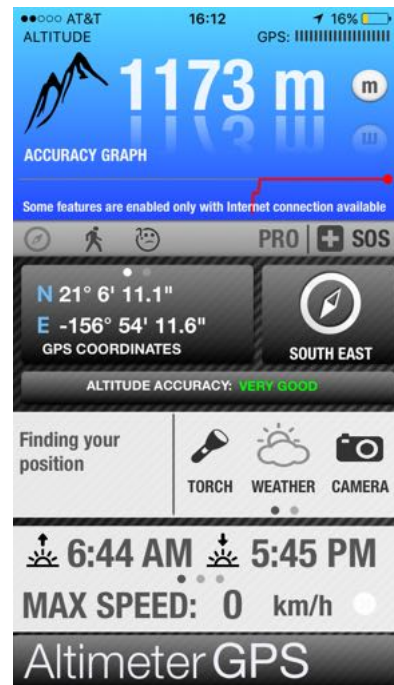
Beat mid

N21° 06.381' W156° 54.006'
1222 m



Lower

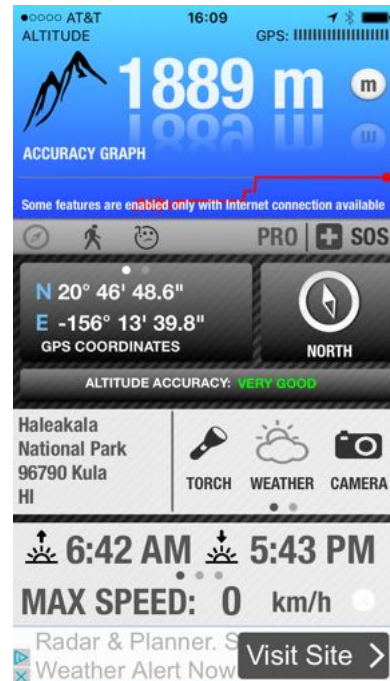
N21° 06.182' W156° 54.191'
1162 m



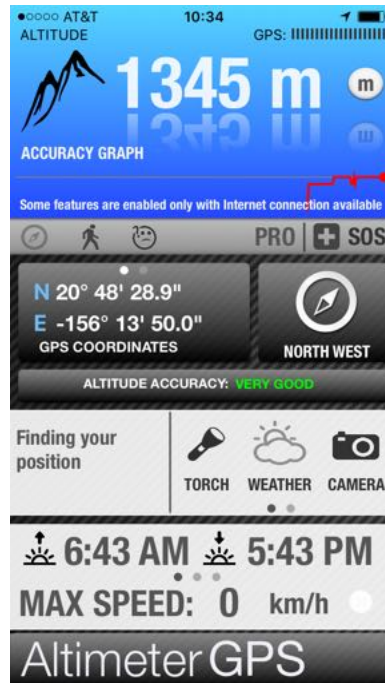
Maui, 3 sites

26 Nov 2016

Upper Waikamoi, beating soil
N20° 48.480' W156° 13.837'
1876 m



27 Nov 2016
Flume, beating, soil
N20° 46.795' W156° 13.665'
1338 m



Maile trail, top, beating soil
N20° 48.146' W156° 15.278'
1386 m

