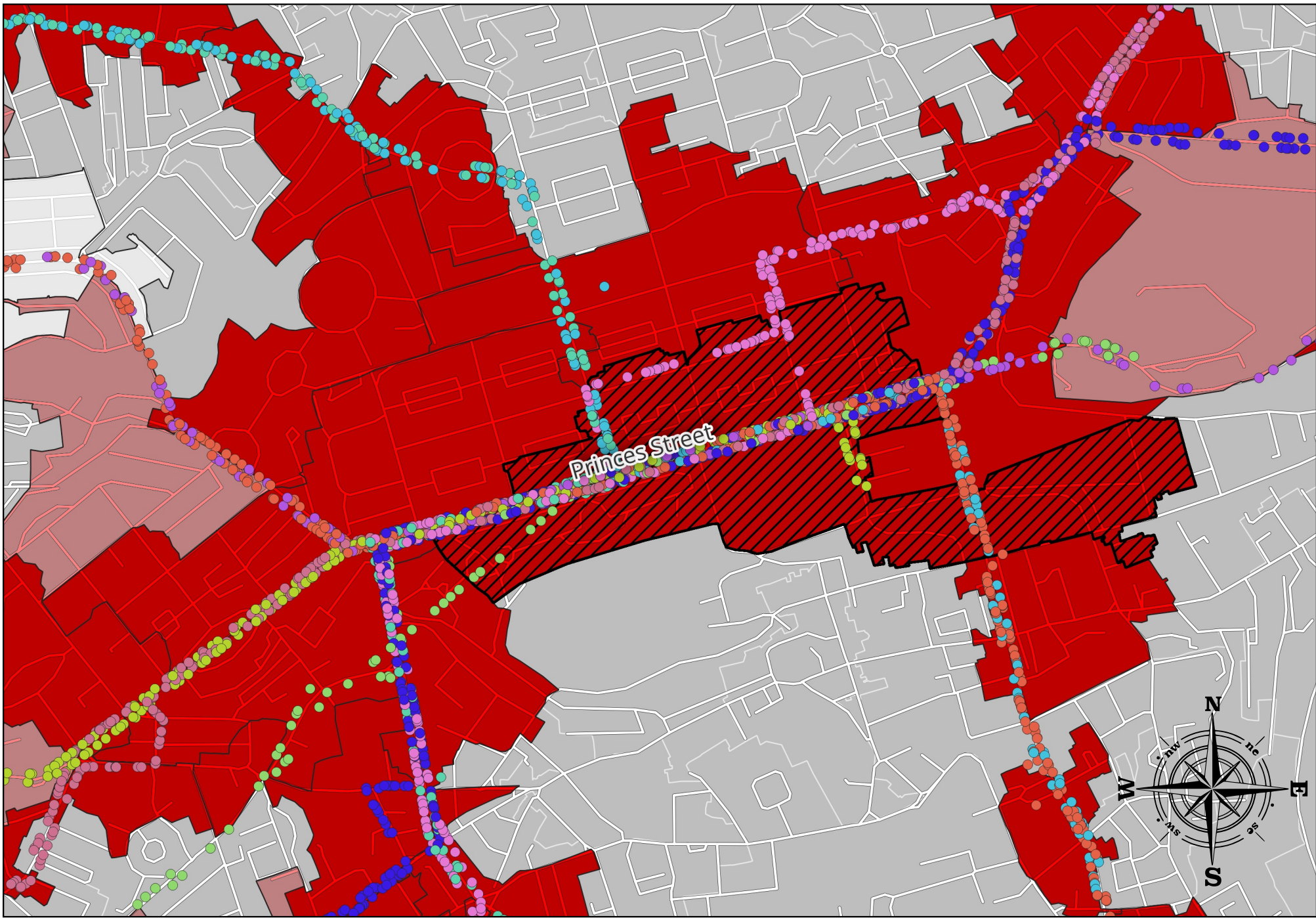
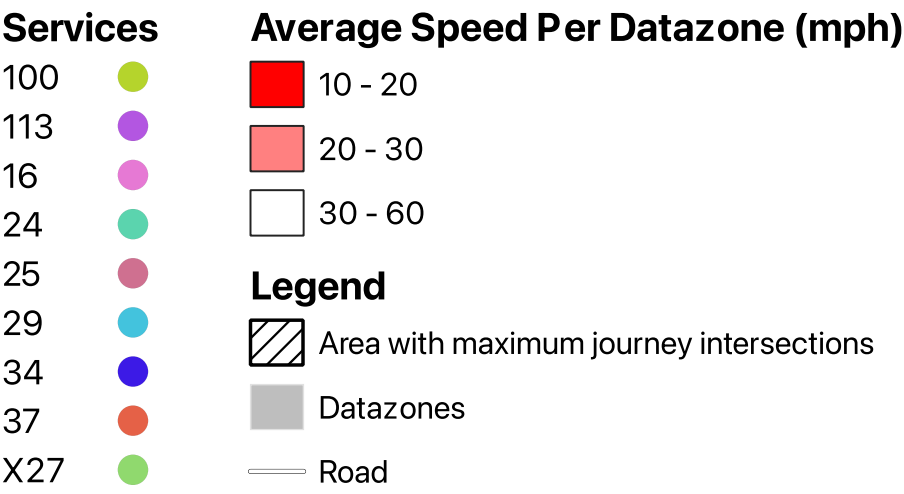
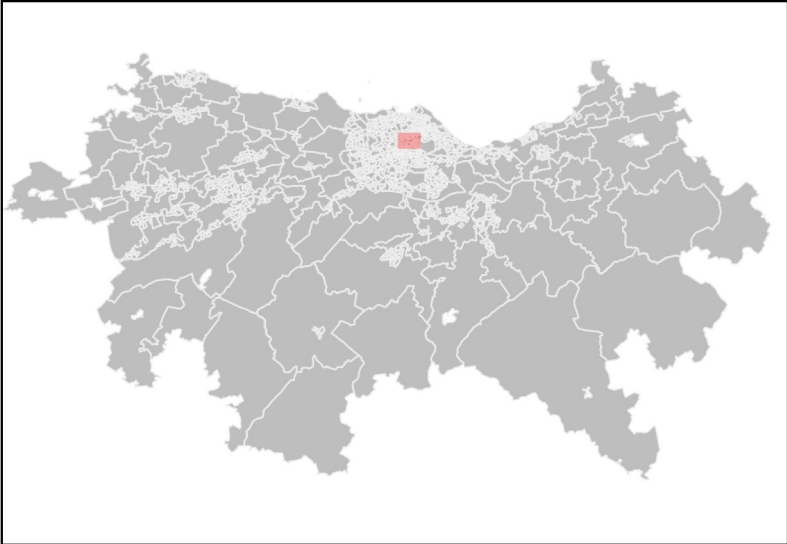


Traffic Congestion

This map displays the average speed of buses in every datazone and identifies the most heavily congested street in Edinburgh, which also happens to be the street with the highest number of bus stops and journey intersections.



City Of Edinburgh, Scotland 0 0.5 1 mi



Map Author: Sachin Sasidharan Nair
Created: 26/12/2023
Coordinate System: EPSG:27700
Data Sources: Heriot-Watt University, Edinburgh

