

EXOTIC PLANTATION NO.: Fi-30

DISTRICT: Lakes

AGENCY: Eurocan

A. LOCATION

1. NTS mapsheet no.: 93F12a - East Ootsa
2. Plantation no.:
3. Opening no.: TSHL A00130, CP 079, Blk 7, 8

B. SITE

1. BGC subzone & association: SBSe
2. Elevation:
3. Aspect:
4. Slope:
5. Site condition (e.g. edatopic grid):

C. PLANTATION

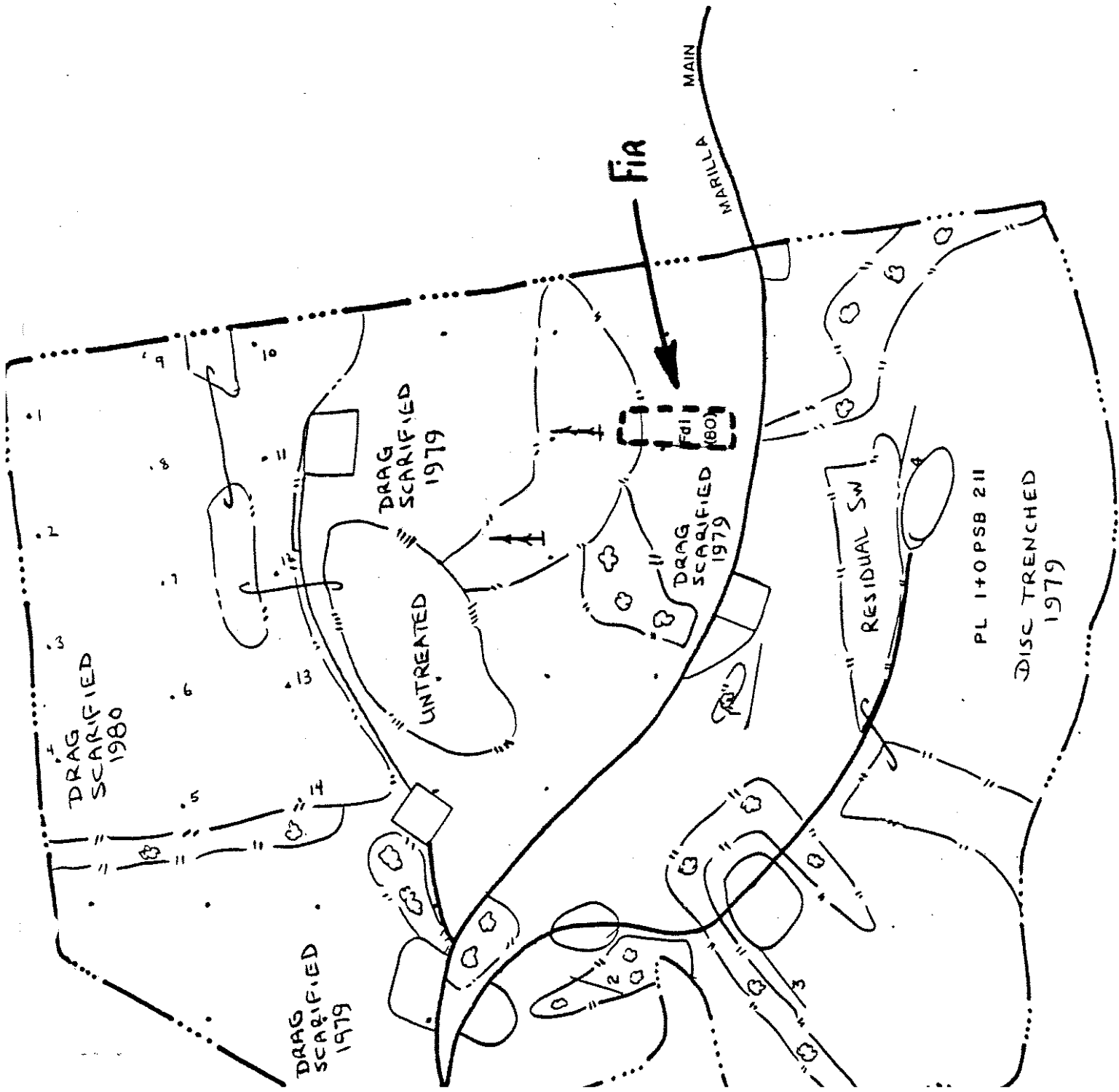
1. Species: Interior Douglas fir
2. Stock type, age, nursery: BR 2+0
3. Mo./yr. planted: 1980
4. Planted by: Eurocan
5. Seedlot no.: 114, 867, 2615, 2906 origin:
6. No. of trees planted: 400 (50 per seedlot per block)
7. Plantation area (ha): 0.24
8. Survey data:

yr of survey	19__	19__	19__	19__
survival	%	%	%	%
height				
DBH				

D. REMARKS, PROBLEMS, PATHOLOGY:

- Note: Lw planted beside Fir (see Lw-9);  
Location of individual seedlots is not known

E. CURRENT STATUS



1:5000

0 50 100m 200m 300m



1980 - PL 140 PSB 211 32625 TRI  
SEEDLOT 2486

SCALE 1:5000

TSHL A-00130

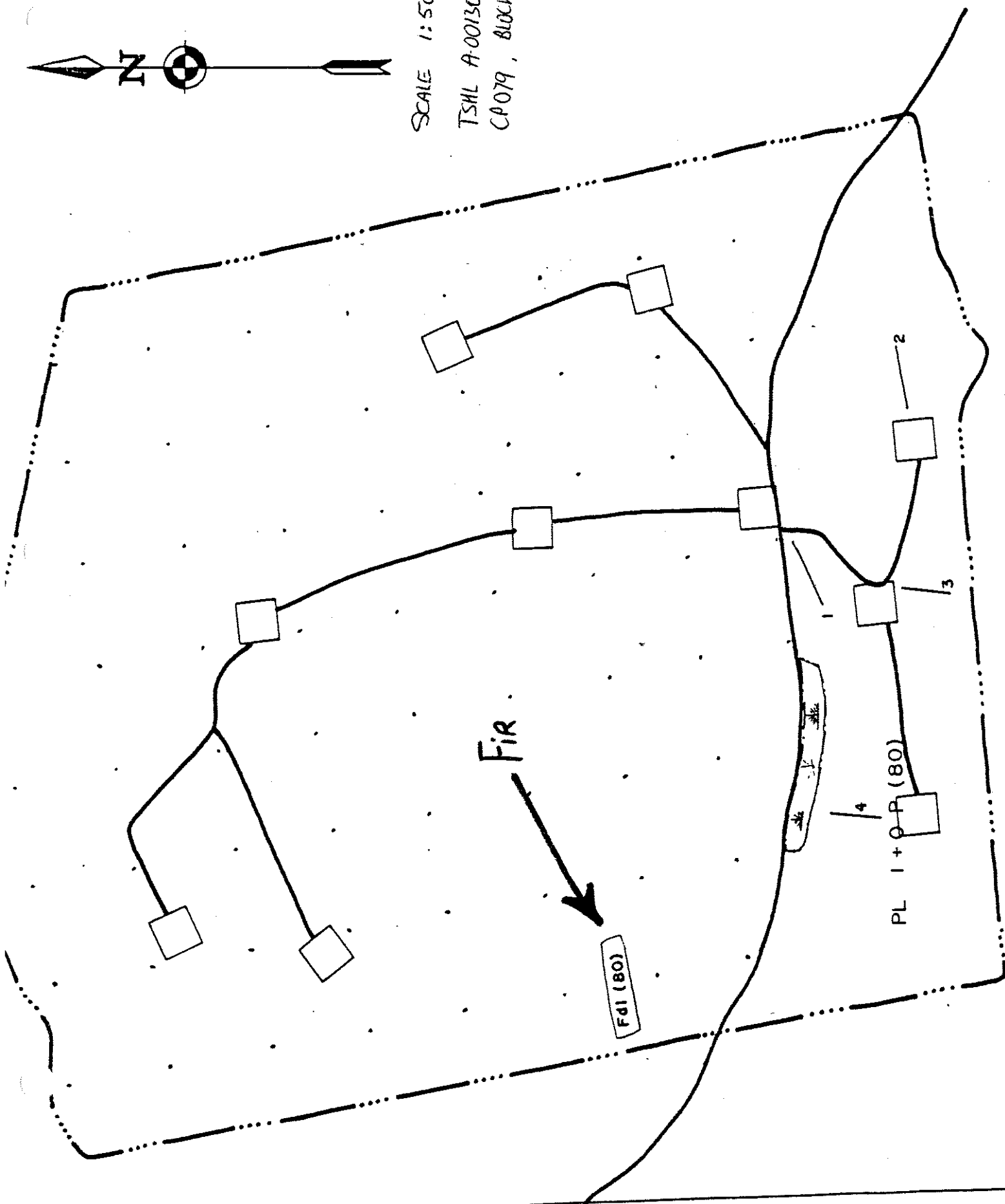
CP079 BLOCK 7

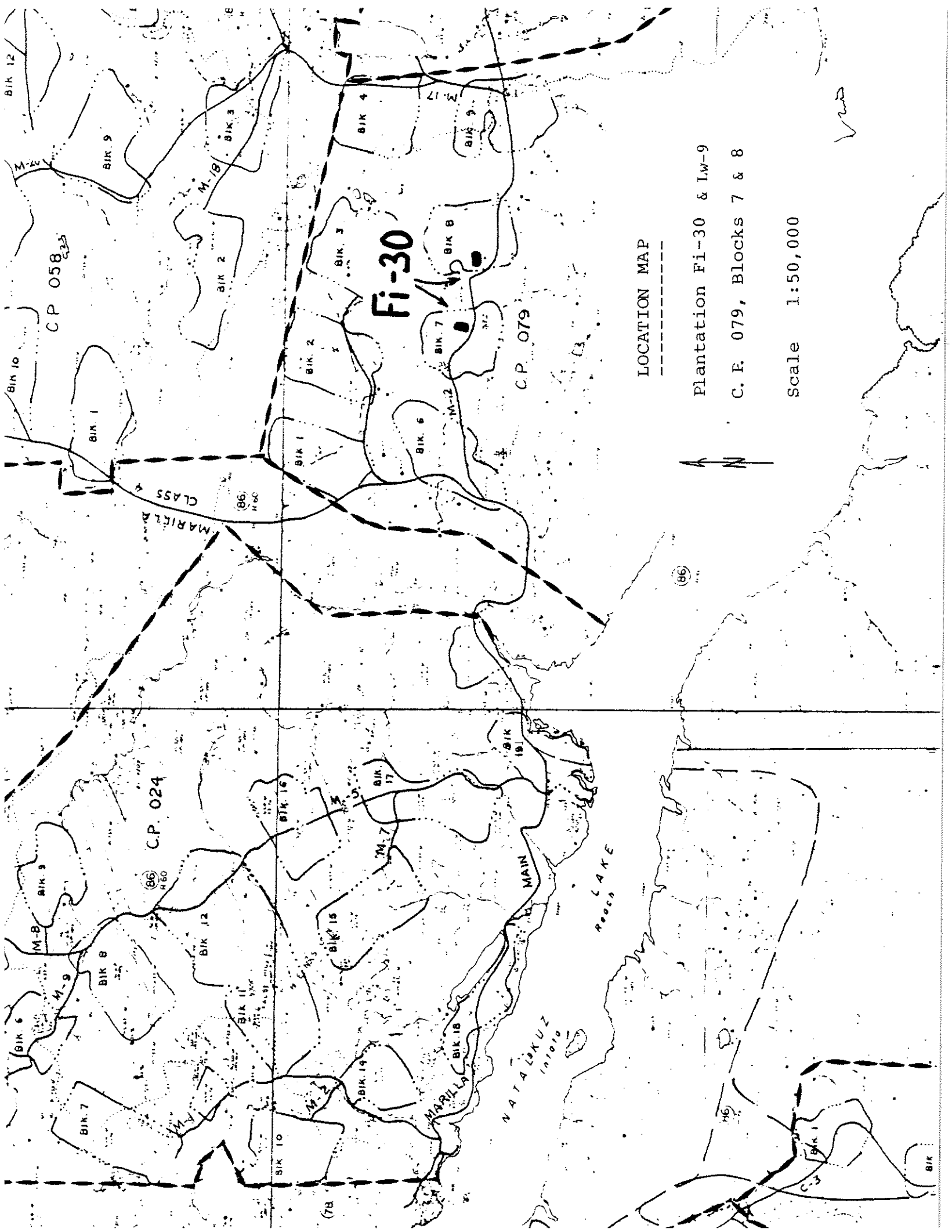
LEGEND



SCALE 1:5000

TSHL A-00130  
CP079, BLOCK 8





Fi-30

LOCATION MAP

Plantation Fi-30 & LW-9

C. E. 079, Blocks 7 & 8

Scale 1:50,000

W.D.