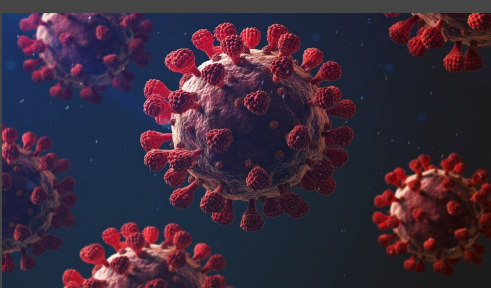


COVID IN FINLAND



5,548,361

Population

157,531

Total Cases

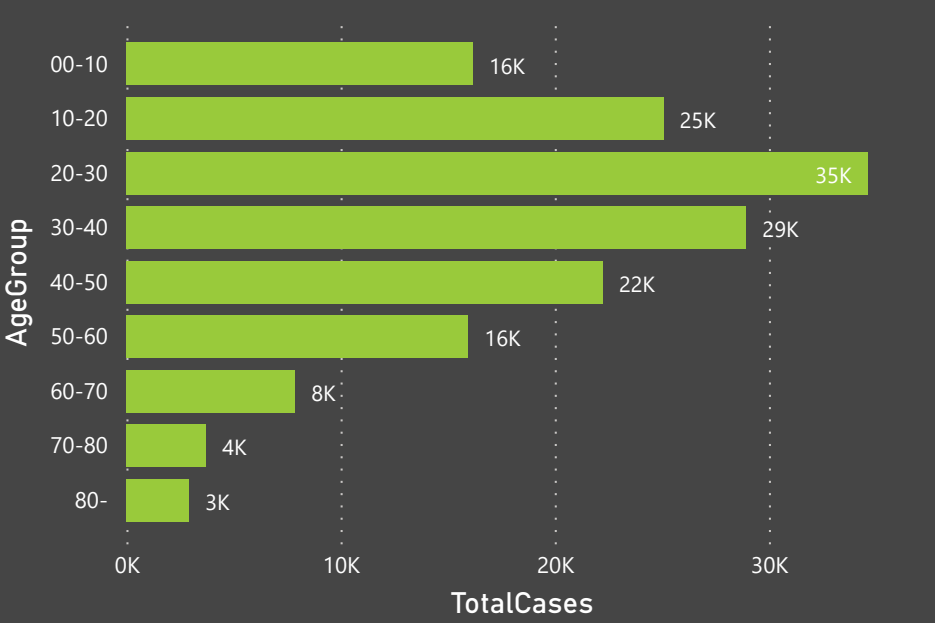
1,158

Total Deaths

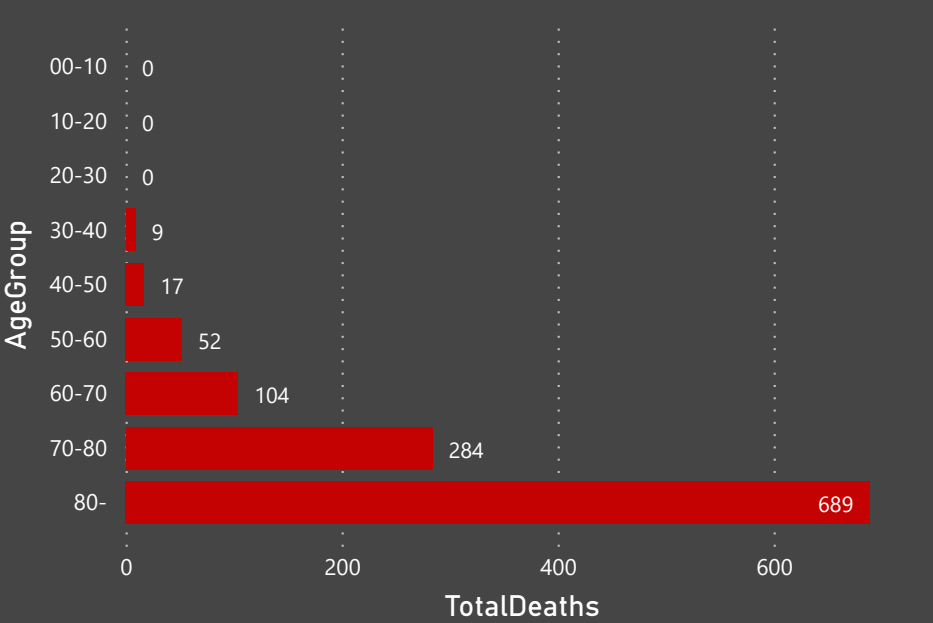
8,074,036

Vaccinations

TotalCases by AgeGroup



TotalDeaths by AgeGroup



TOP 10 CITIES WITH HIGHEST NUMBER OF CASES

City	Number of cases	Population
Vaasa	2,060	67,810
Lahti	4,333	120,382
Kuopio	2,160	121,616
Jyväskylä	3,475	144,570
Turku	9,525	195,881
Oulu	4,133	209,518
Vantaa	15,515	239,029
Tampere	6,806	245,079
Espoo	14,393	296,467
Helsinki	41,376	661,802

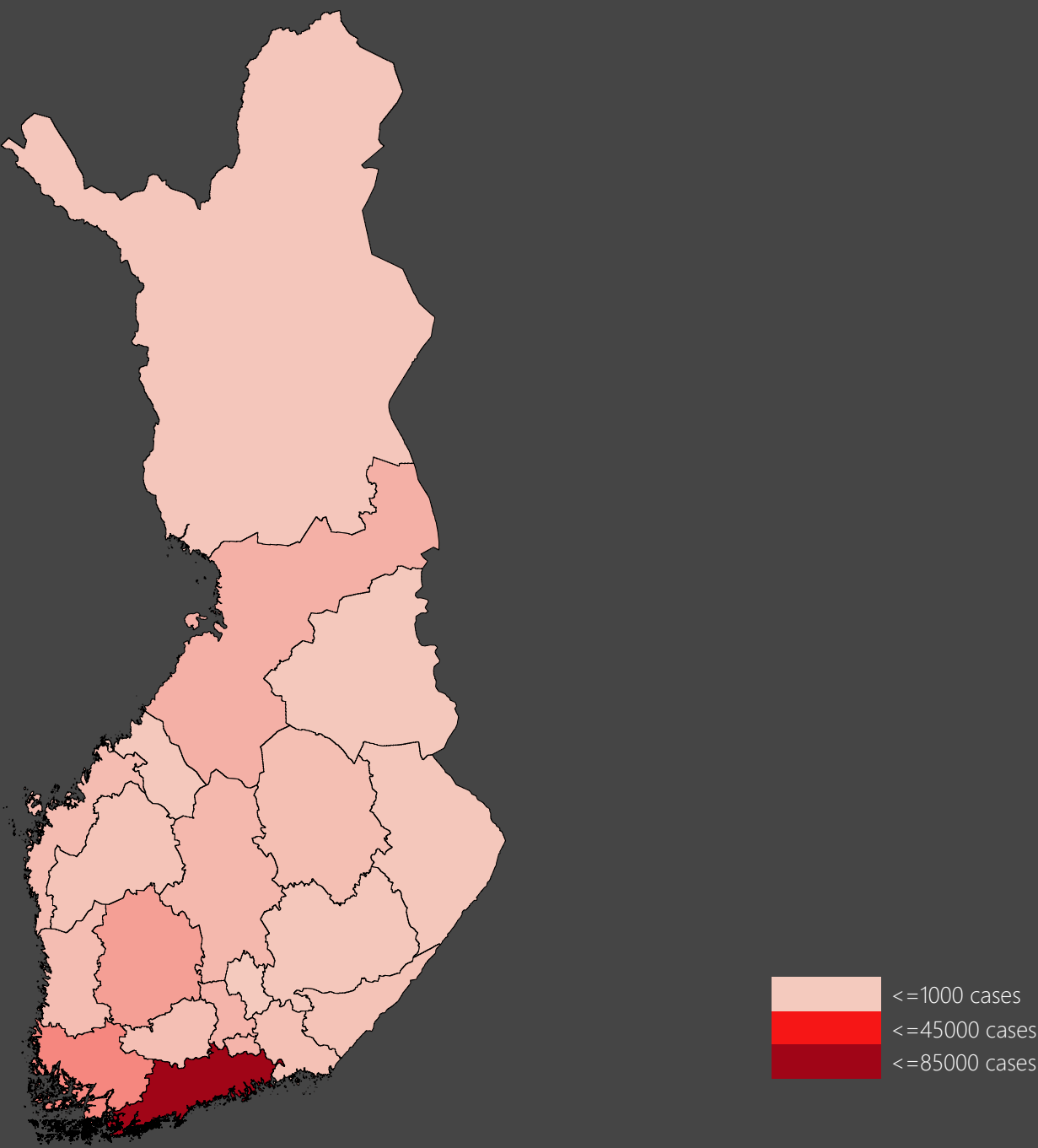
TotalCases by Gender



TotalDeaths by Gender



FINNISH MAP BASED ON NUMBER OF CONFIRMED CASES



Regions

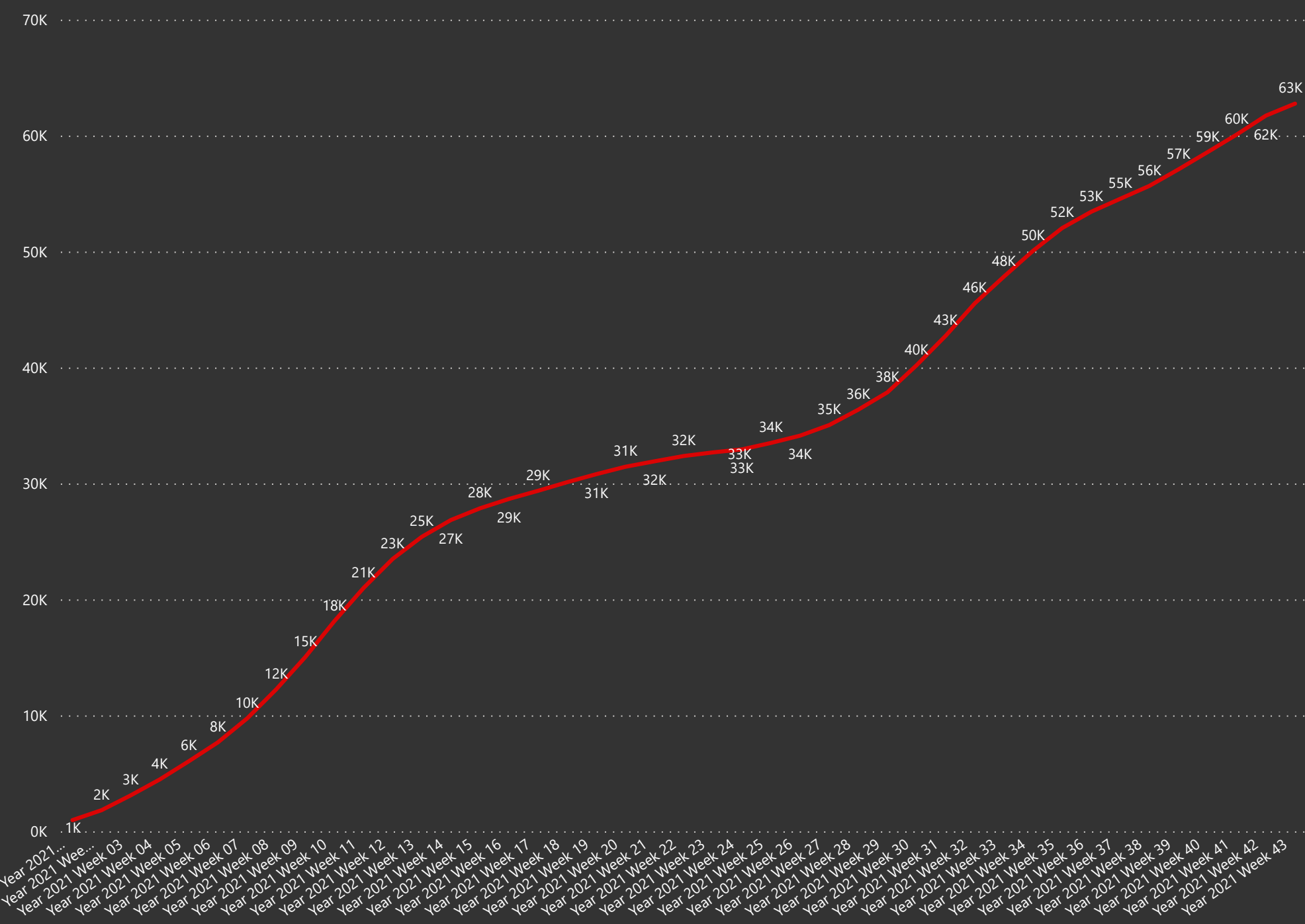
Total Cases

Regions	Total Cases
Helsinki and Uusimaa	84,501
Southwest Finland	16,227
Pirkanmaa	10,698
North Ostrobothnia	6,644
Päijät-Häme	5,678
Central Finland	4,832
Vaasa	3,922
Satakunta	3,589
North Savo	3,182
Kanta-Häme	3,113
Kymenlaakso	2,767
South Karelia	2,215
South Ostrobothnia	2,014
Lappi	1,385
South Savo	1,373
North Karelia	1,369
Central Ostrobothnia	1,035
Kainuu	982
Länsi-Pohja	960
Itä-Savo	557

REGIONS

- ☐ Central Finland
- ☐ Central Ostrobothnia
- ☒ Helsinki and Uusimaa
- ☐ Itä-Savo
- ☐ Kainuu
- ☐ Kanta-Häme
- ☐ Kymenlaakso
- ☐ Länsi-Pohja
- ☐ Lappi
- ☐ North Karelia
- ☐ North Ostrobothnia
- ☐ North Savo
- ☐ Päijät-Häme
- ☐ Pirkanmaa
- ☐ Satakunta
- ☐ South Karelia
- ☐ South Ostrobothnia
- ☐ South Savo
- ☐ Southwest Finland
- ☐ Vaasa

TOTAL CASES BY REGION



NUMBER OF NEW CASES, LONG-TERM UNEMPLOYED AND STRUCTURALLY UNEMPLOYED PEOPLE OVER 2 YEARS

