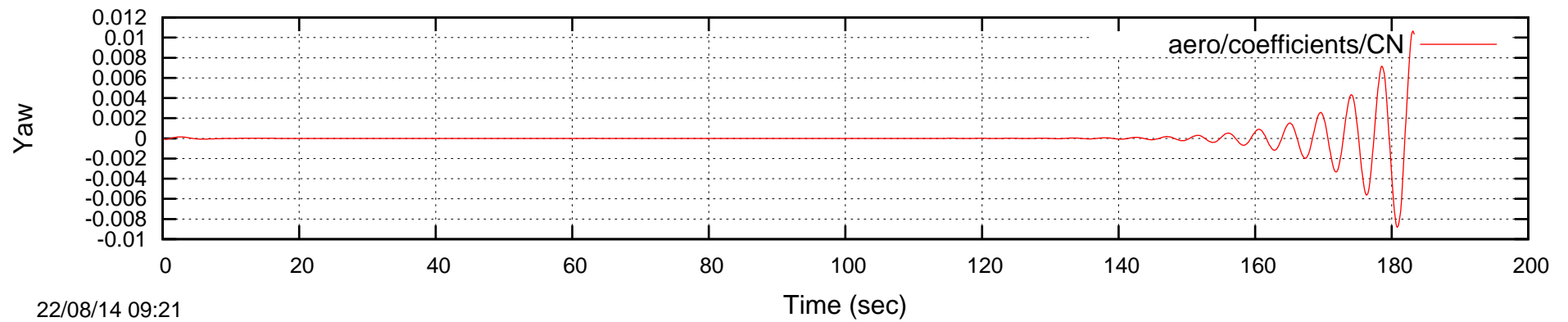
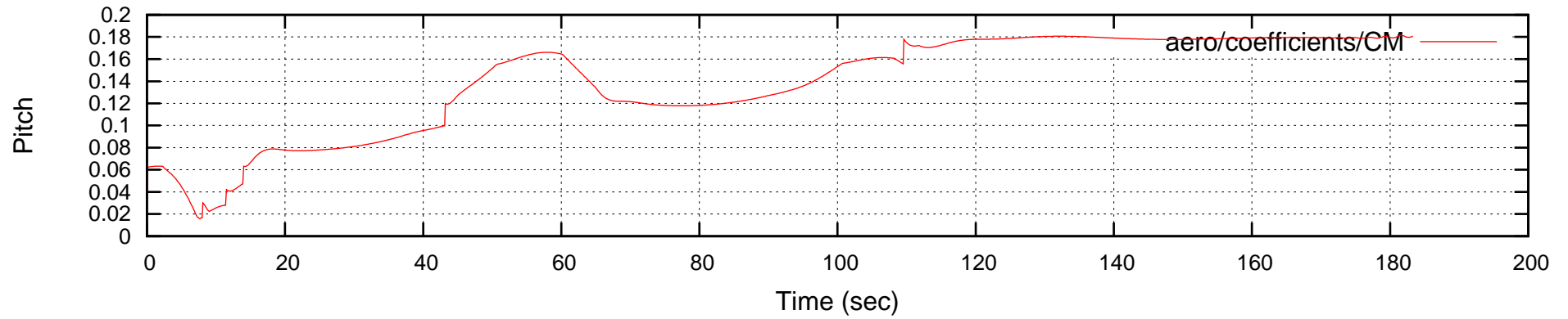
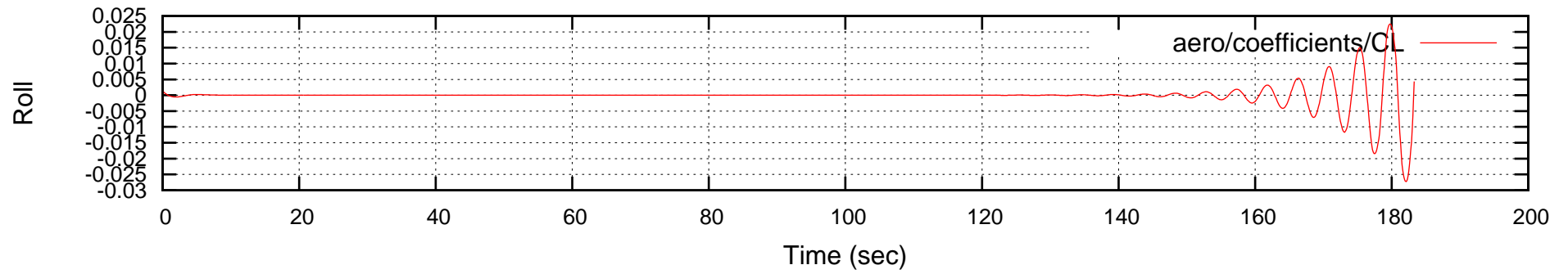
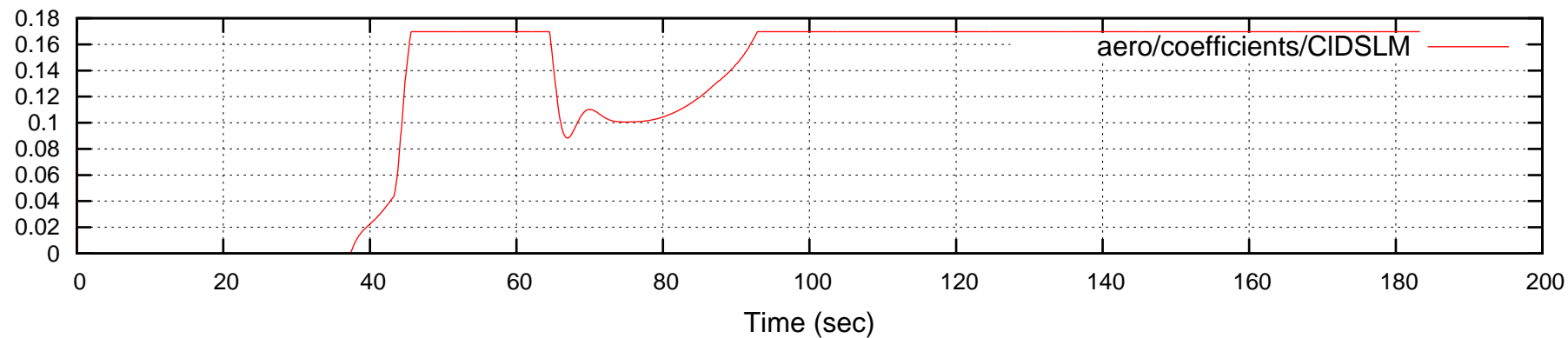


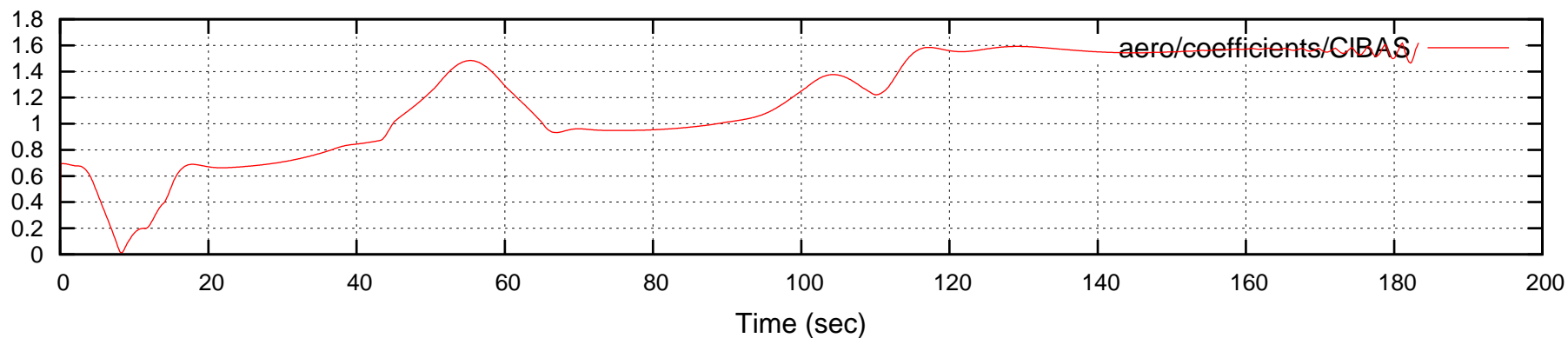
Moments



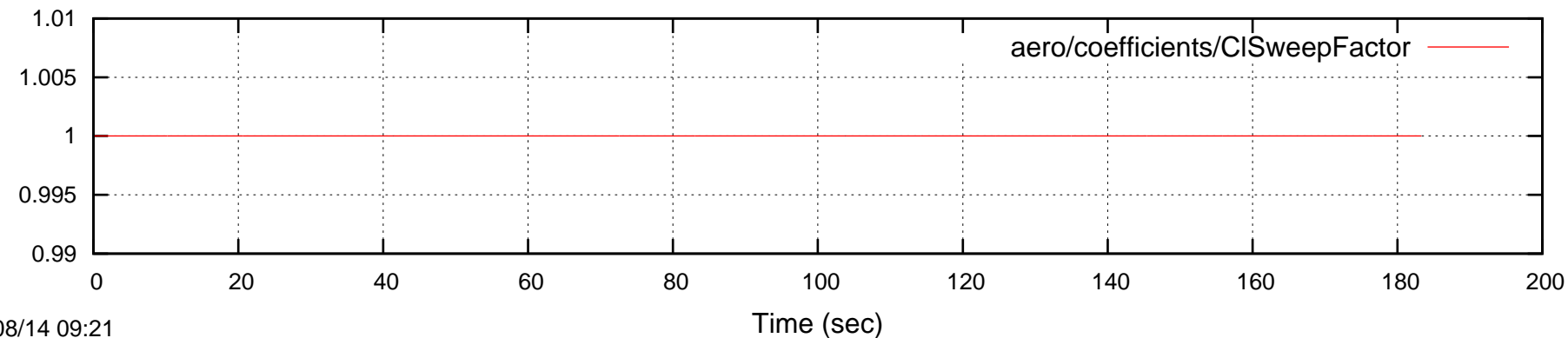
aero/coefficients/CIDSLM

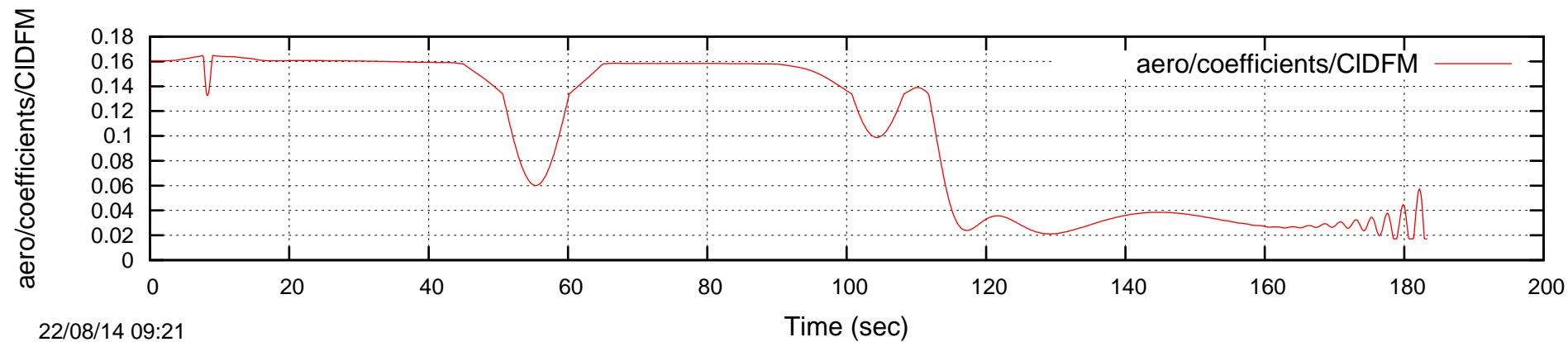
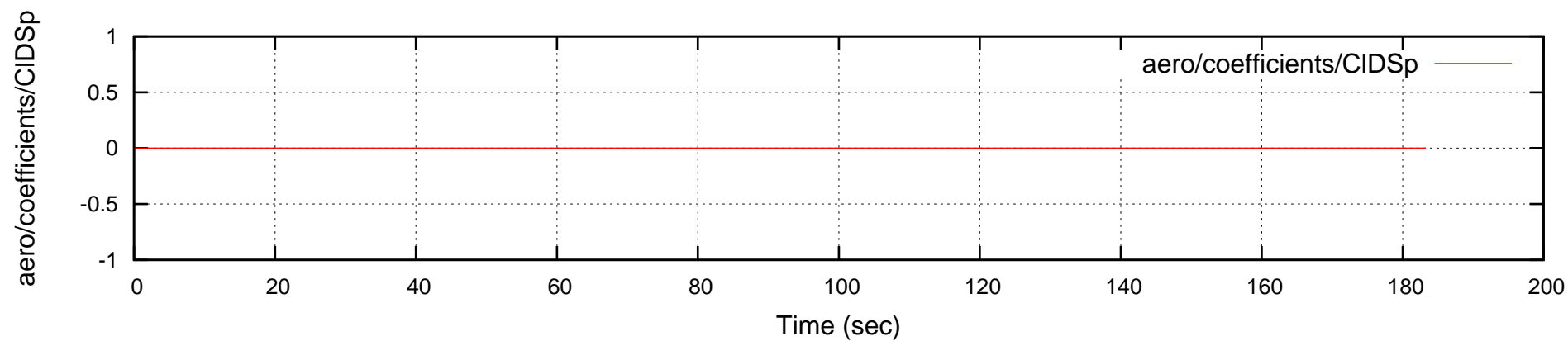
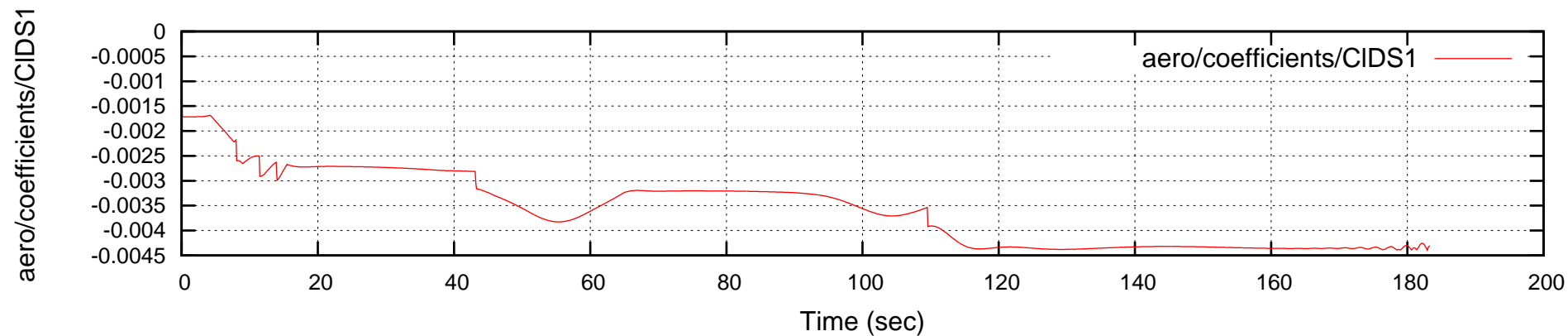


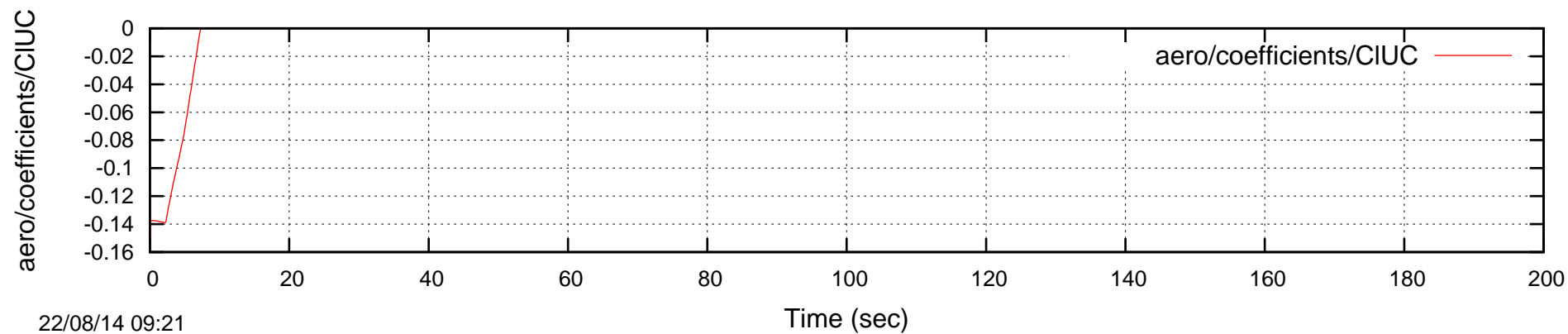
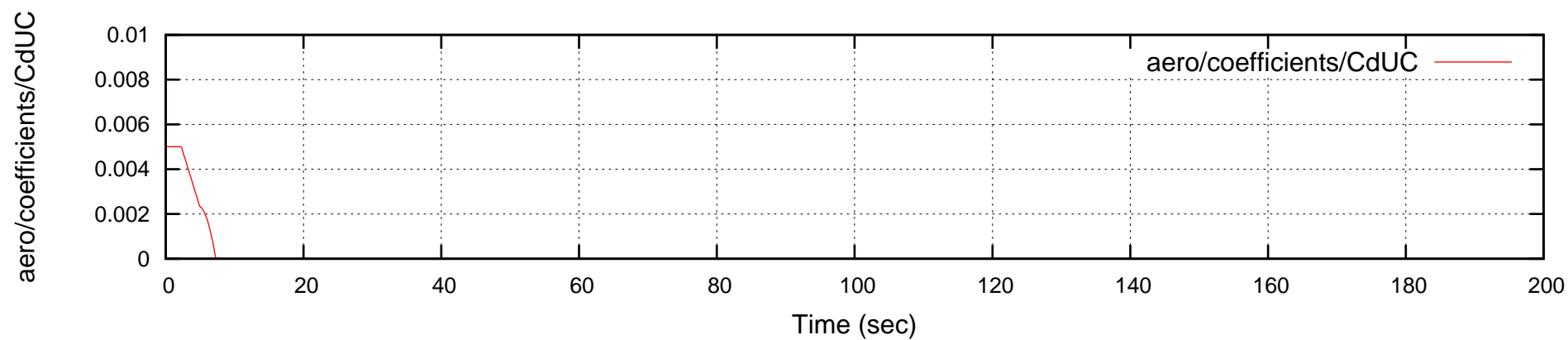
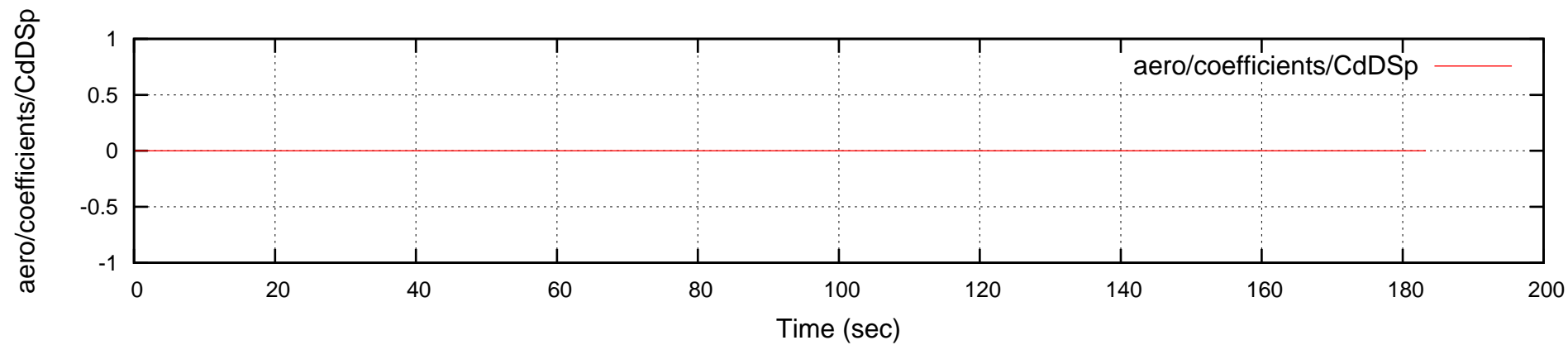
aero/coefficients/CIBAS



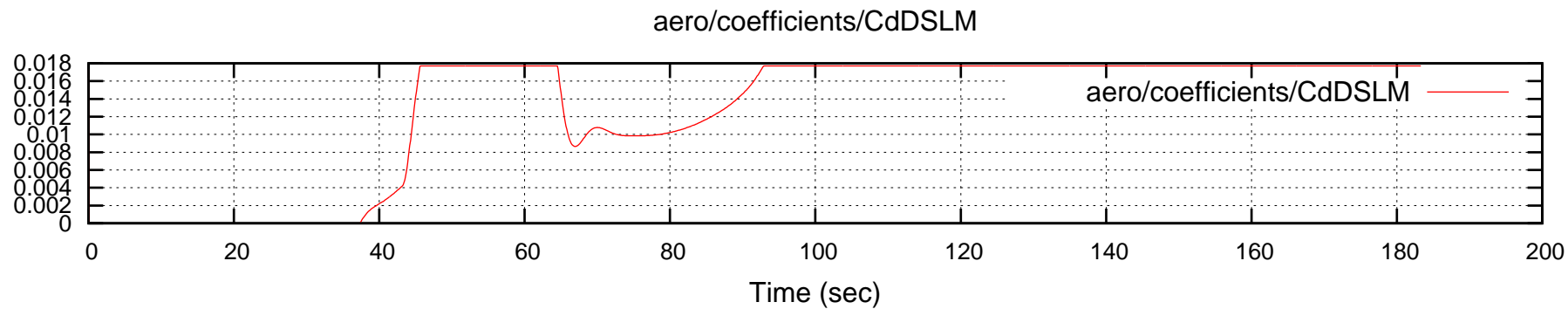
aero/coefficients/CISweepFactor



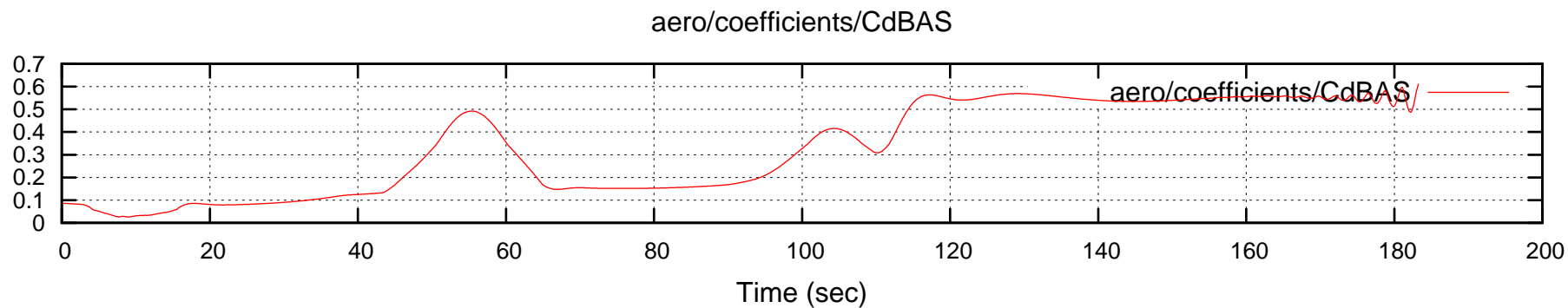




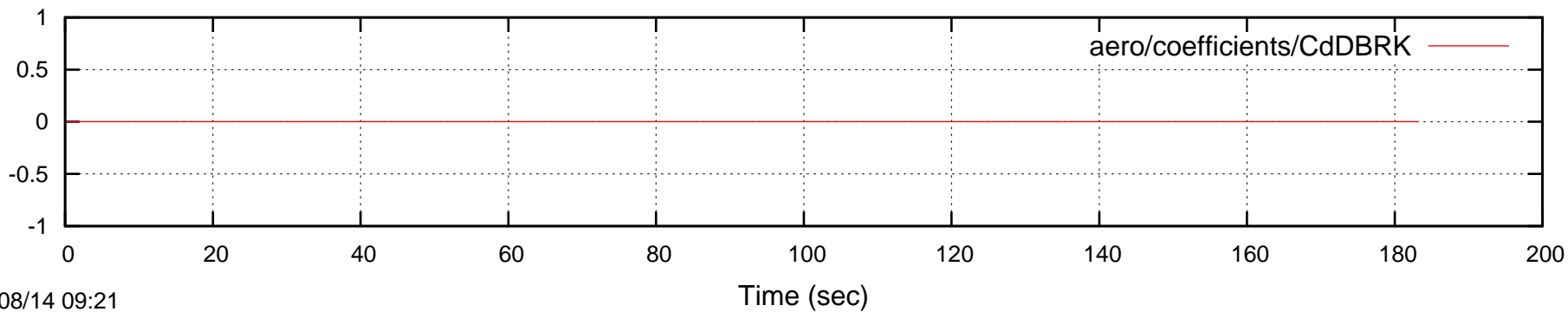
aero/coefficients/CdDSLM



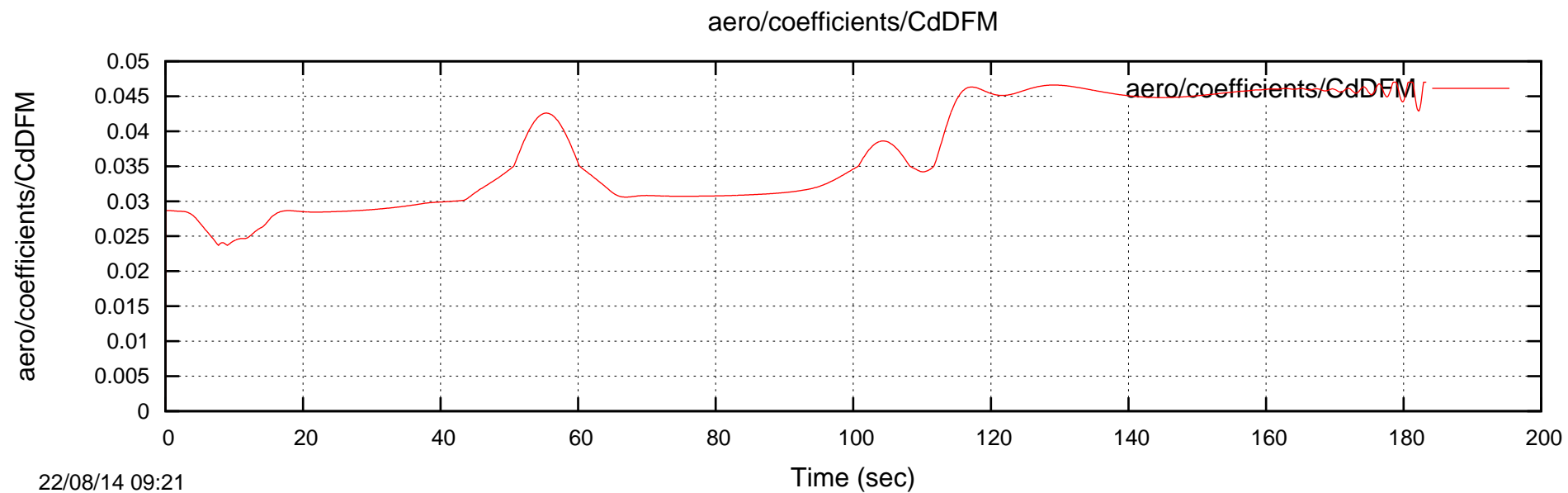
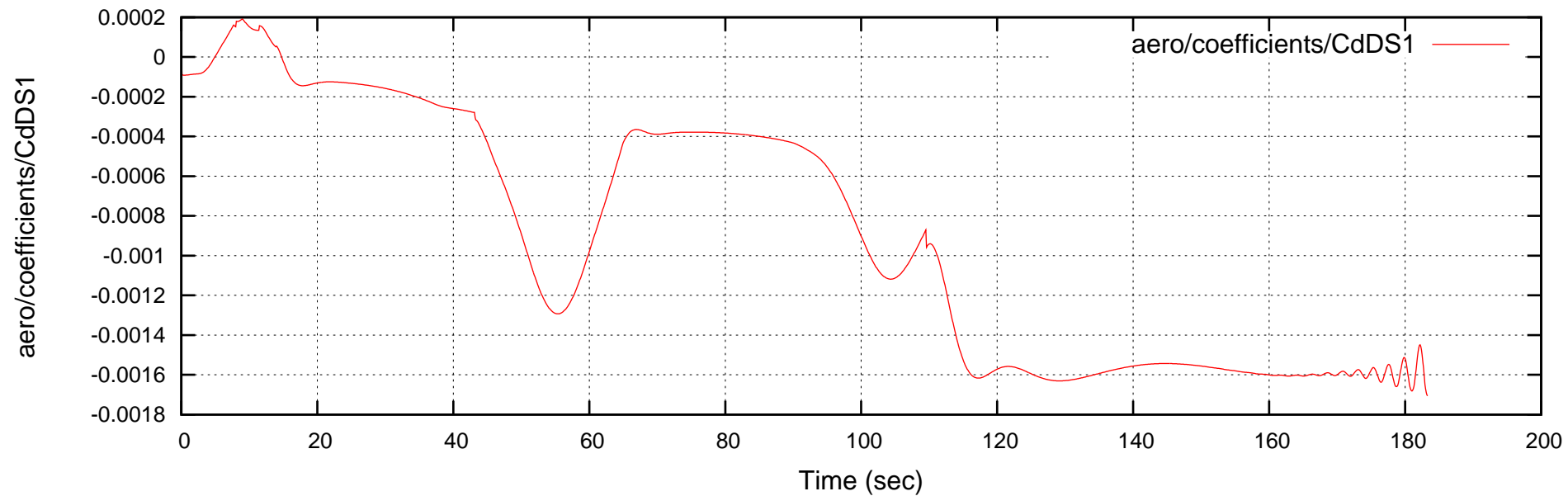
aero/coefficients/CdBAS

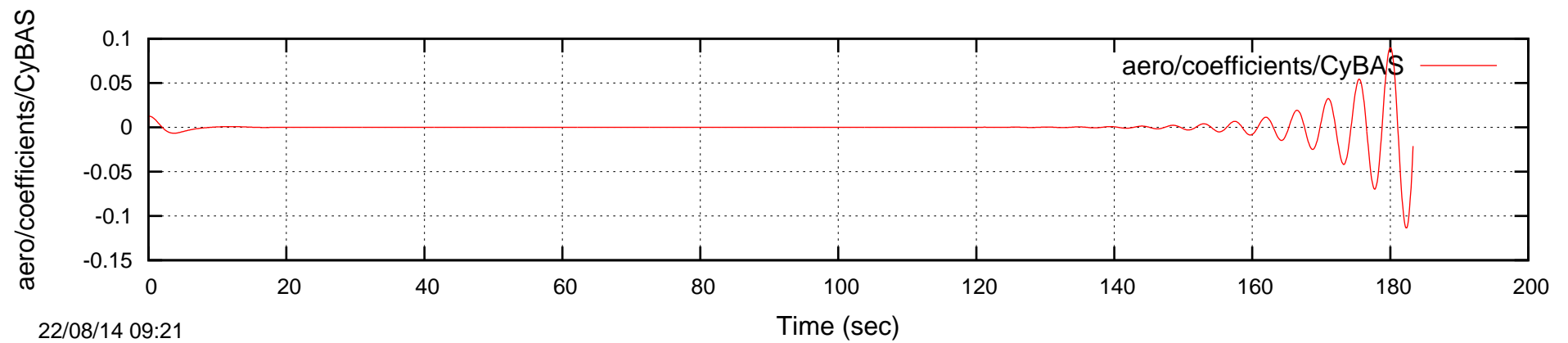
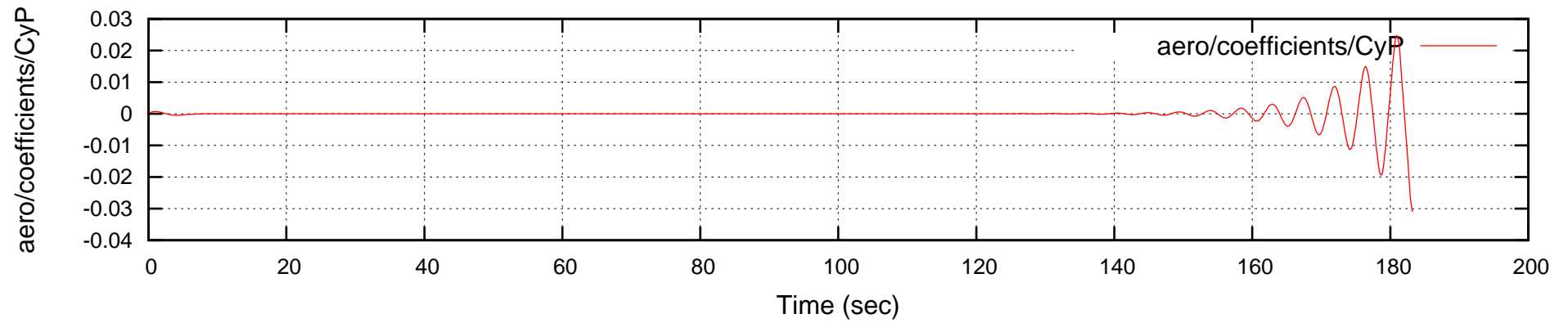
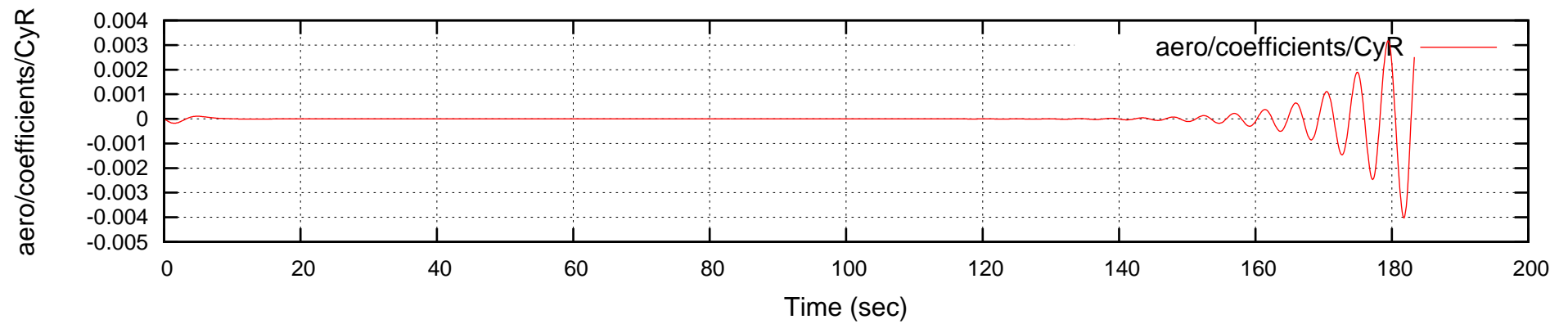


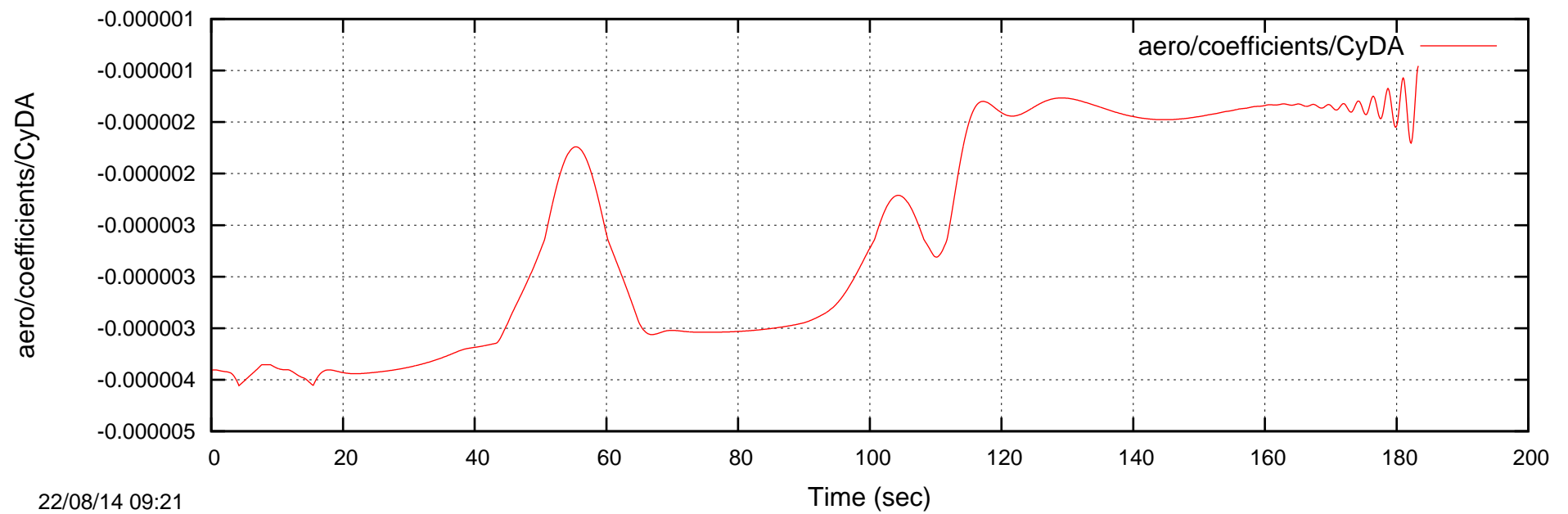
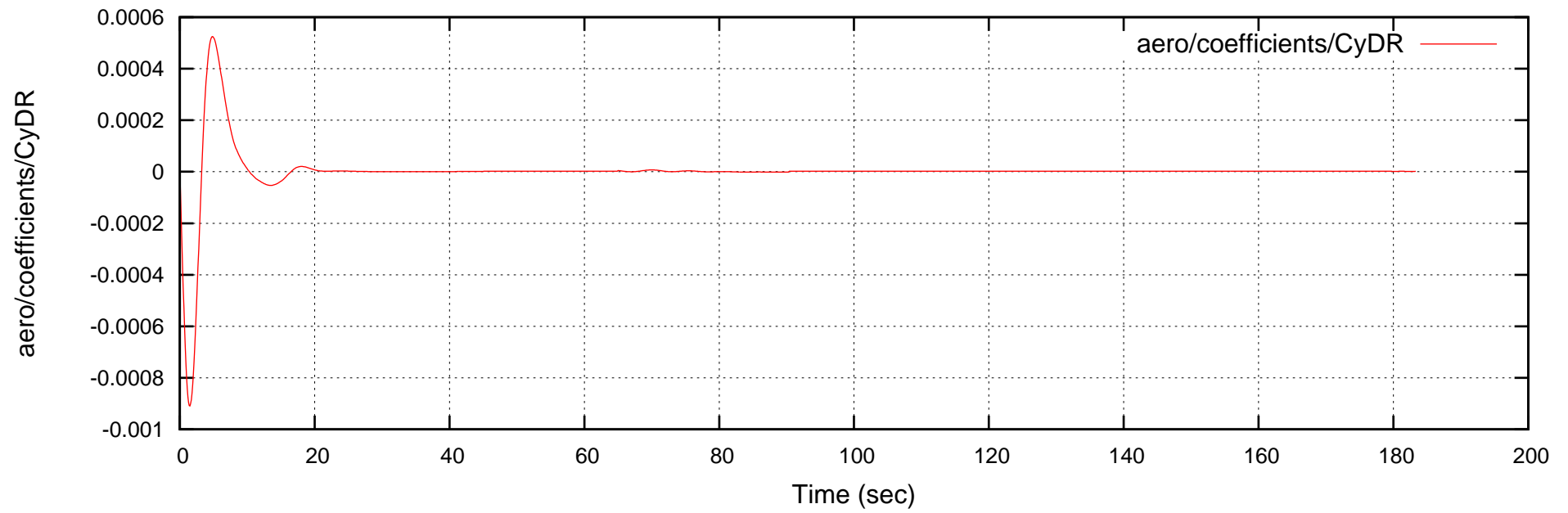
aero/coefficients/CdDBRK

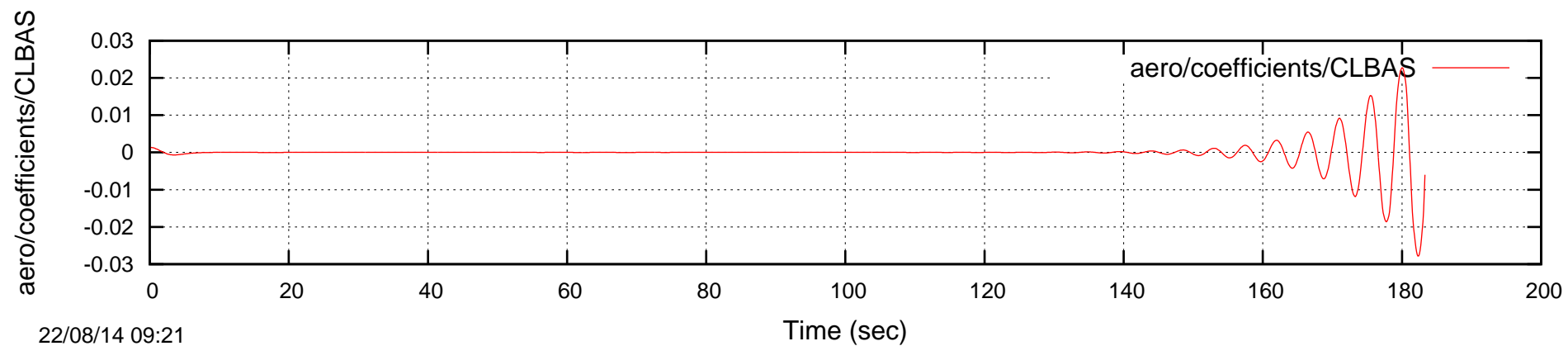
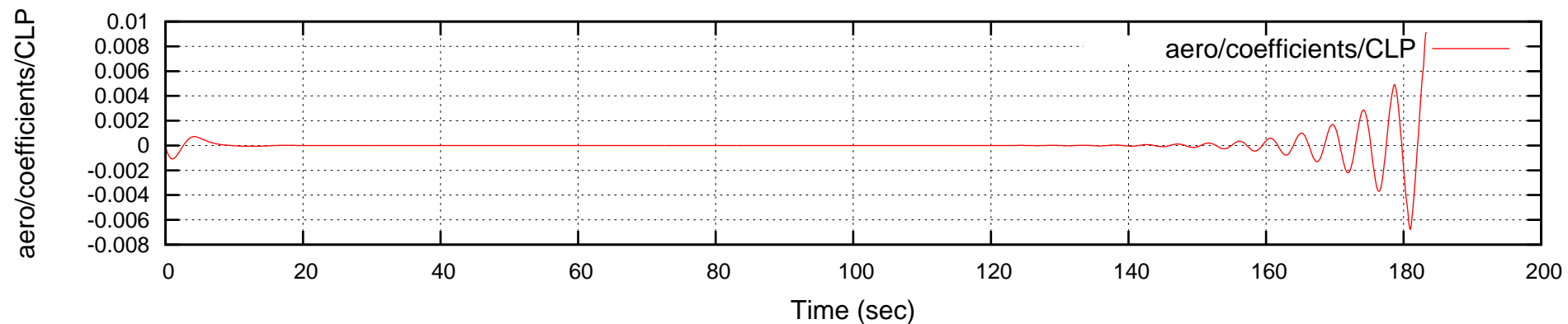
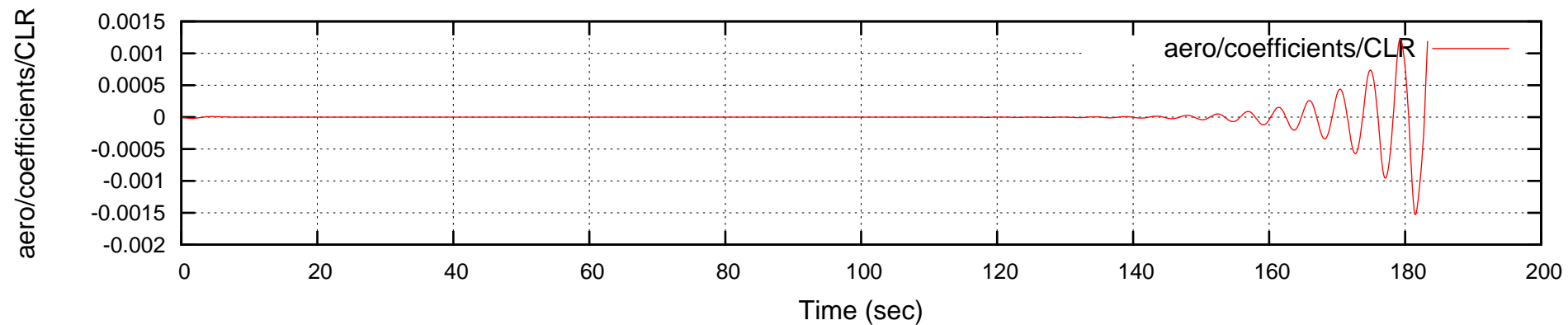


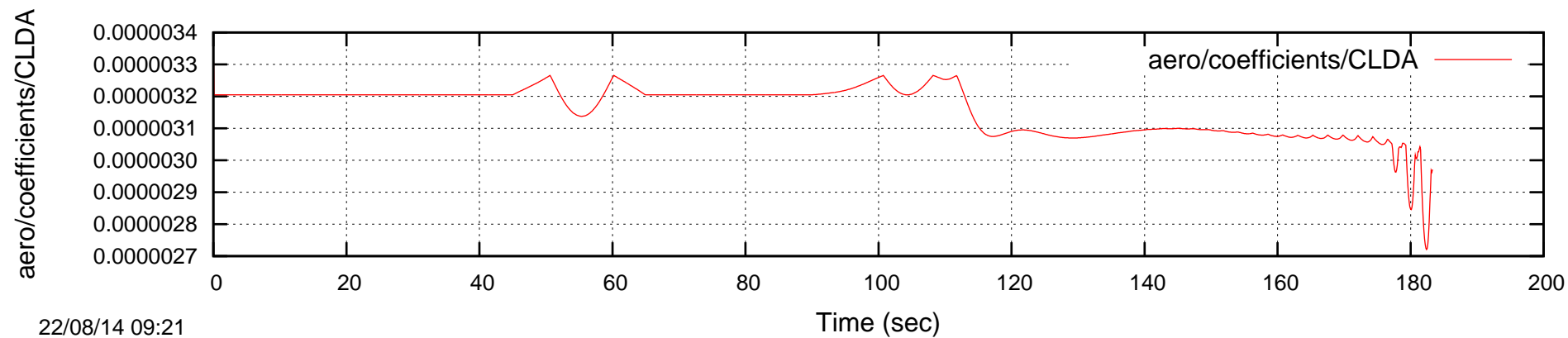
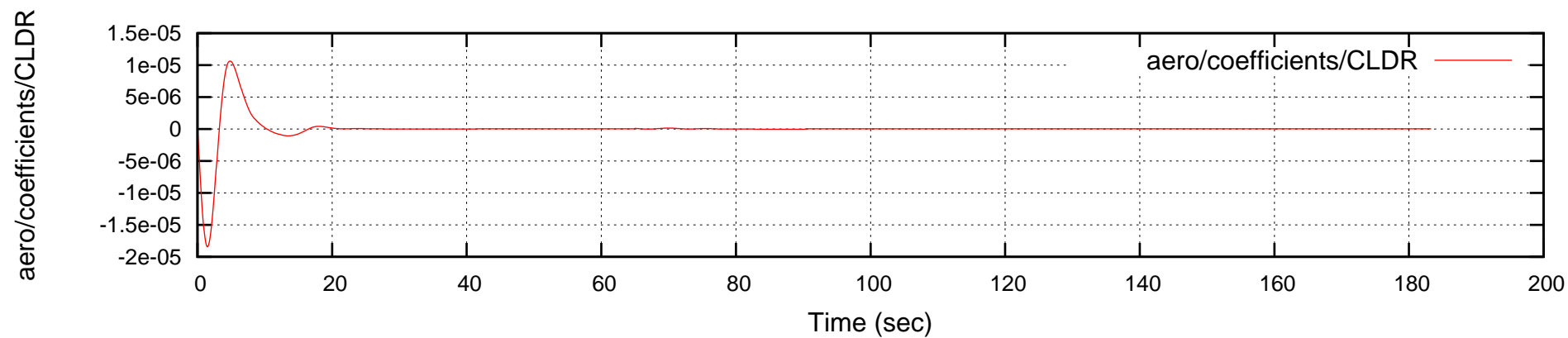
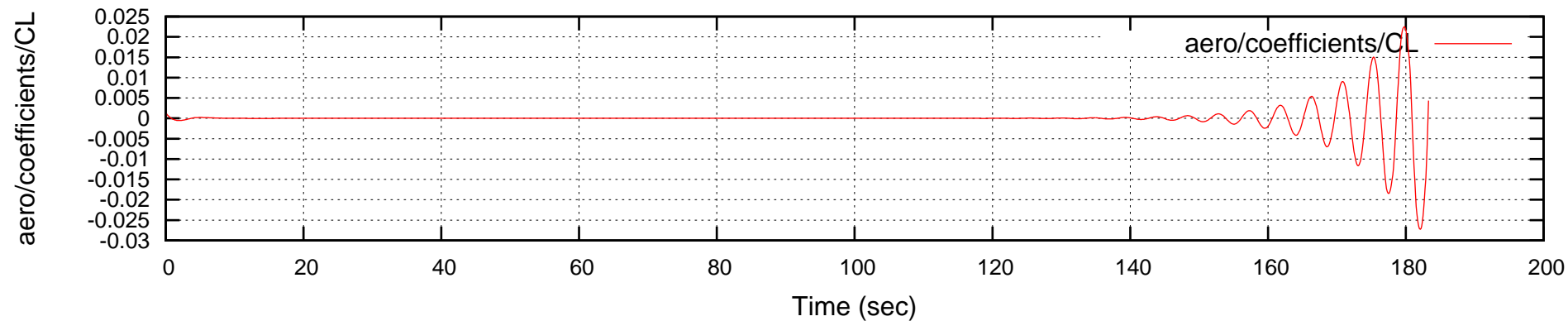
22/08/14 09:21



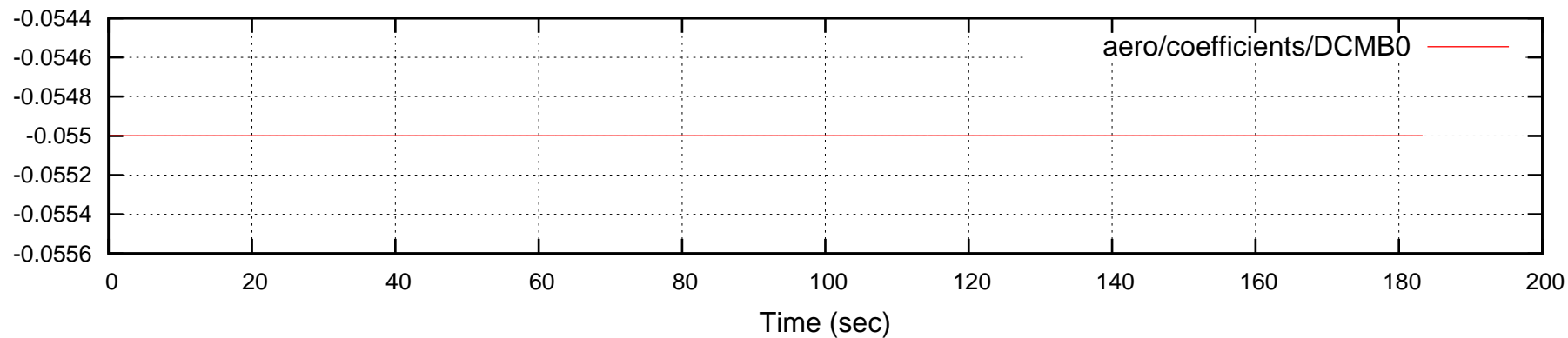




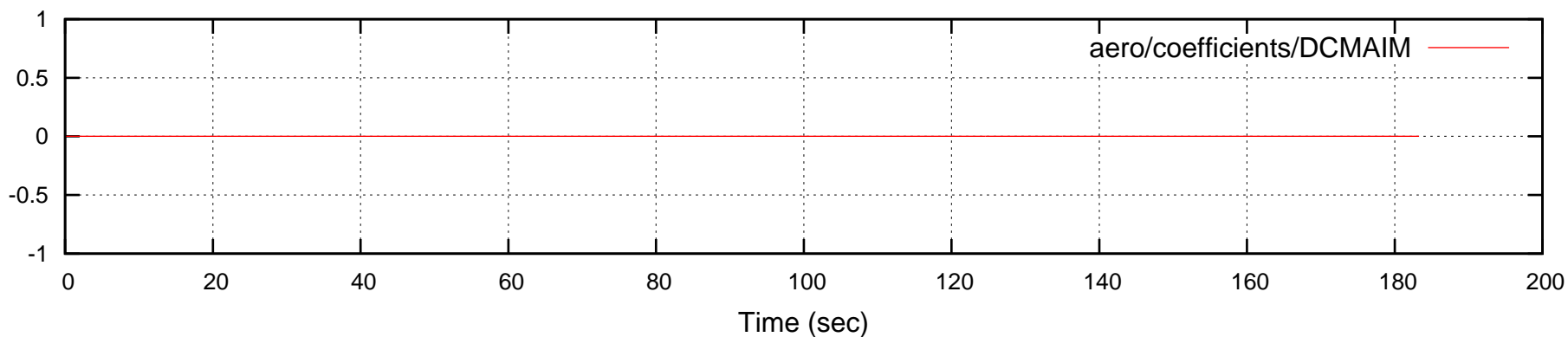




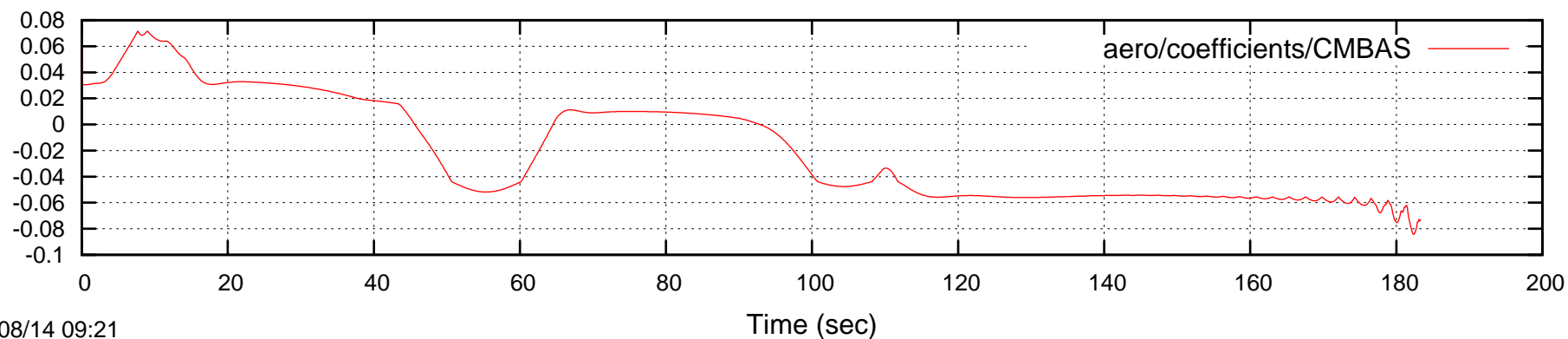
aero/coefficients/DCMB0



aero/coefficients/DCMAIM

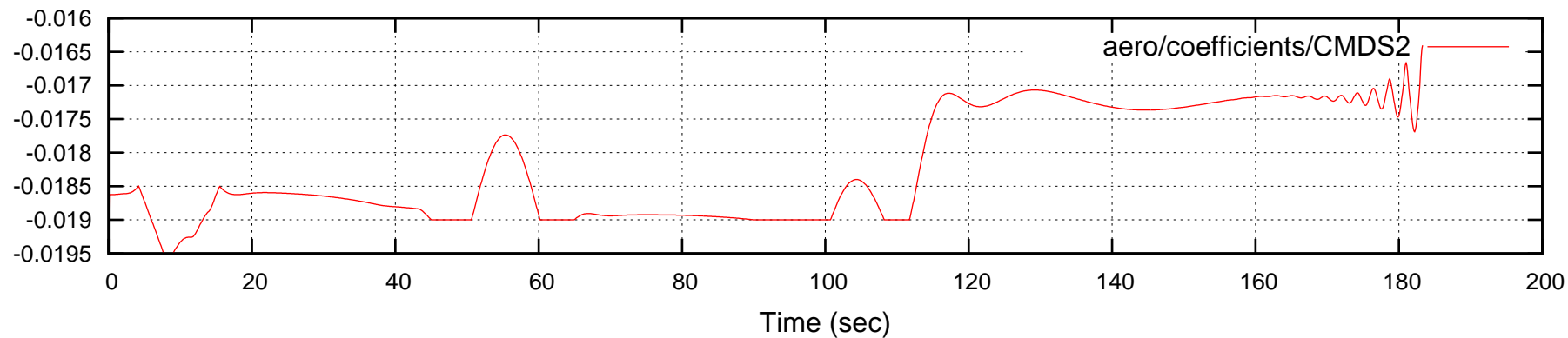


aero/coefficients/CMBAS

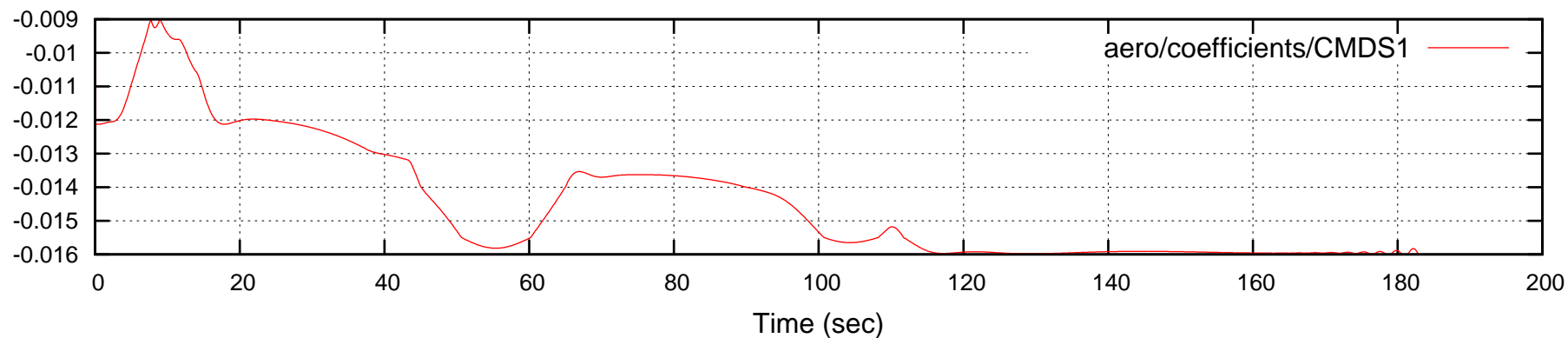


22/08/14 09:21

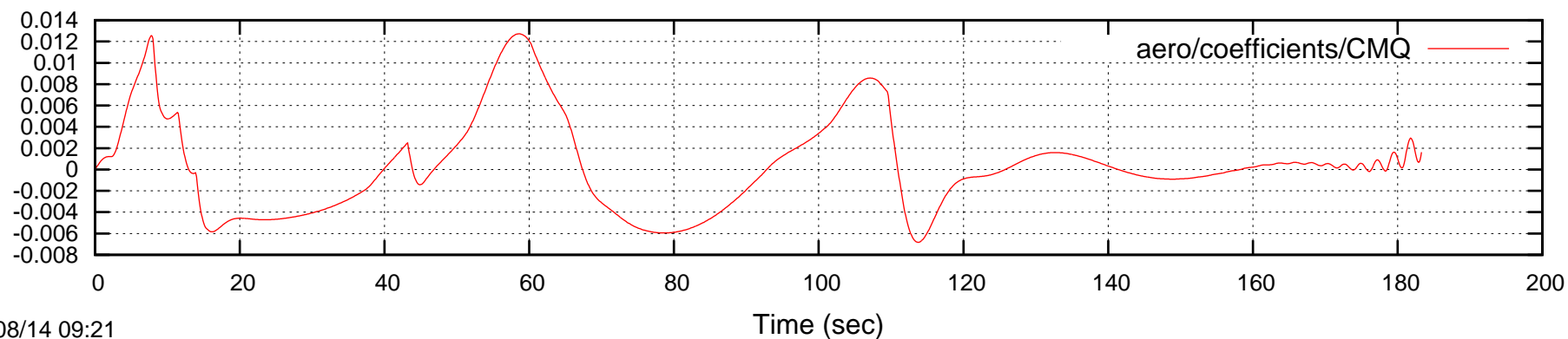
aero/coefficients/CMDS2

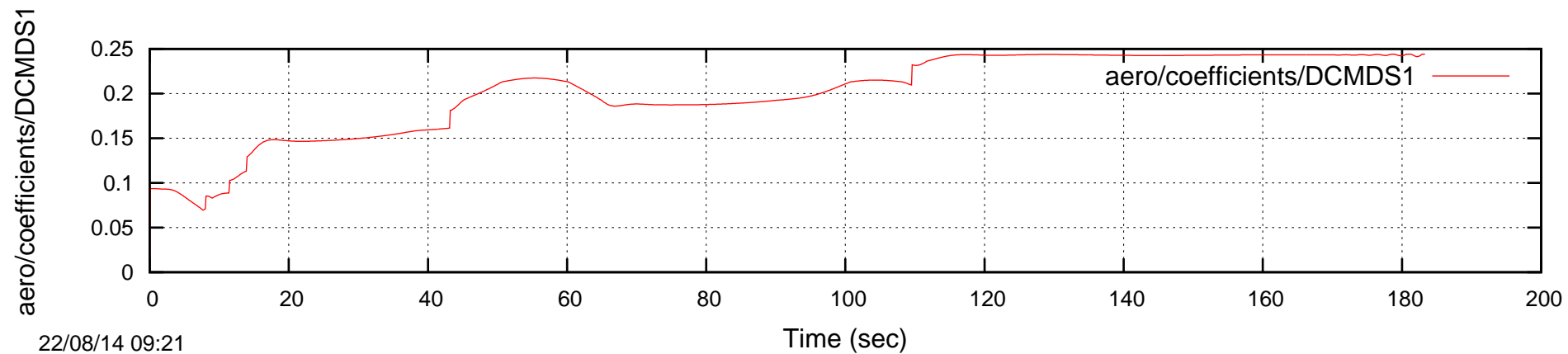
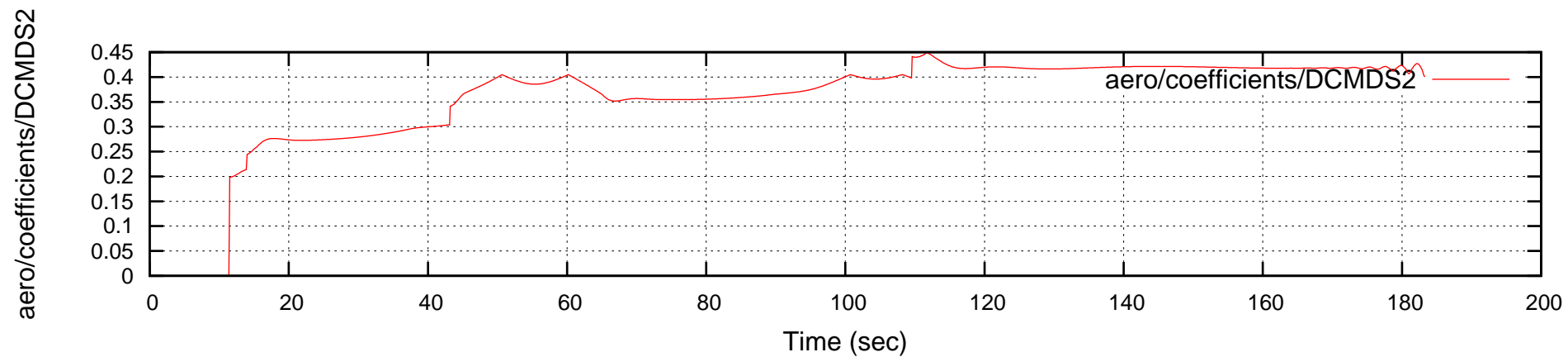
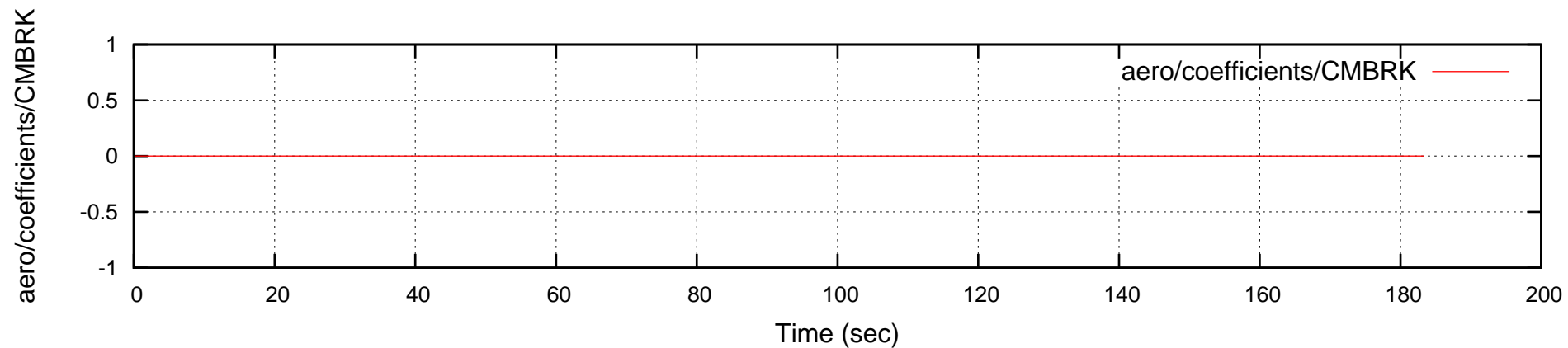


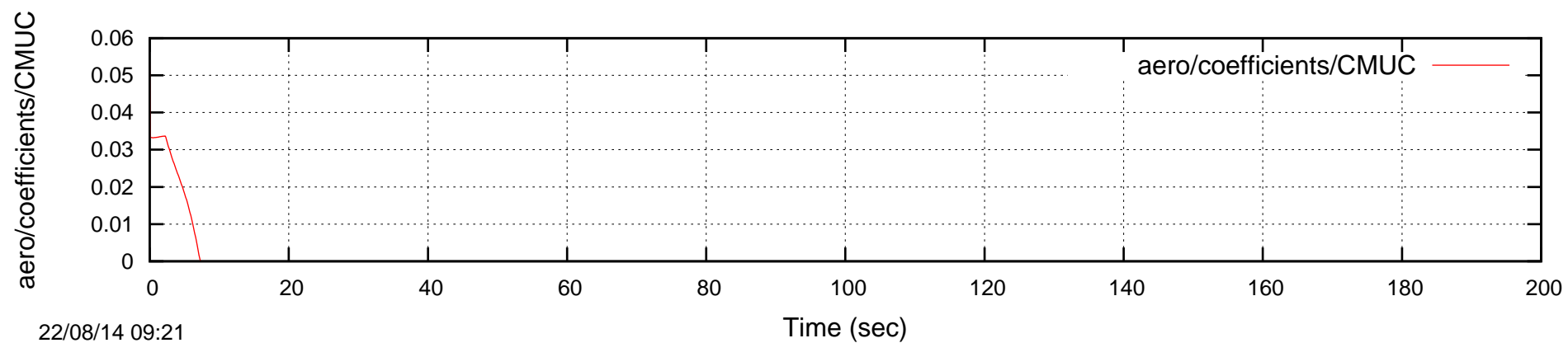
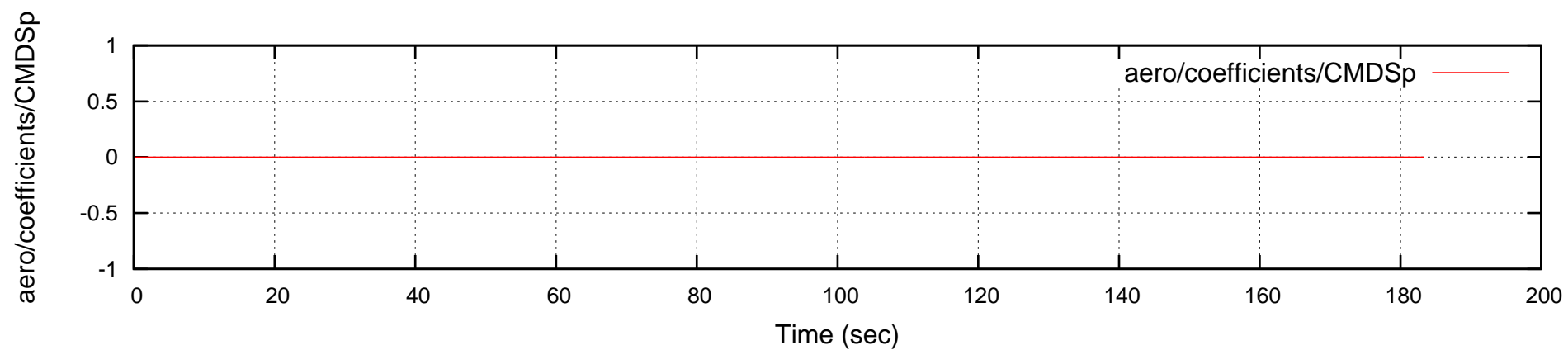
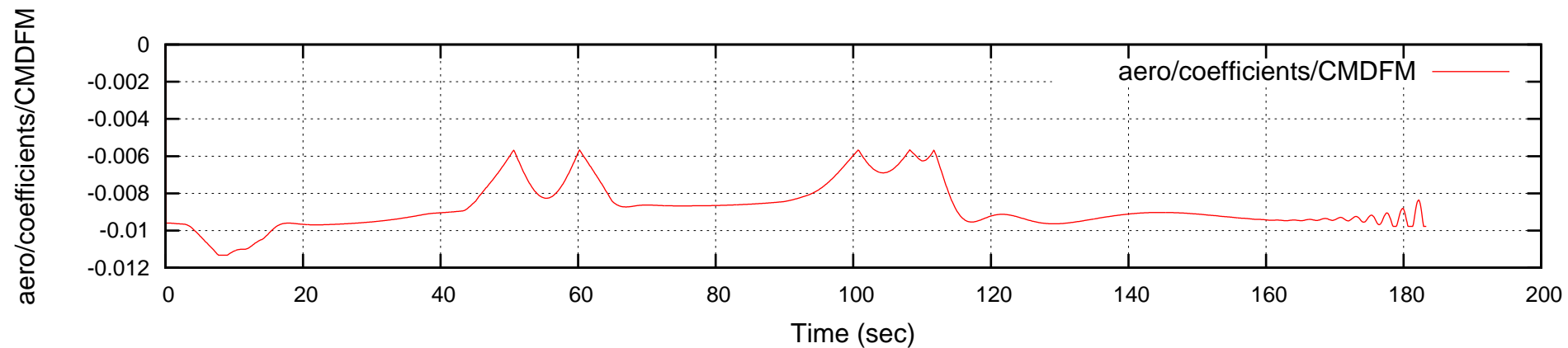
aero/coefficients/CMDS1

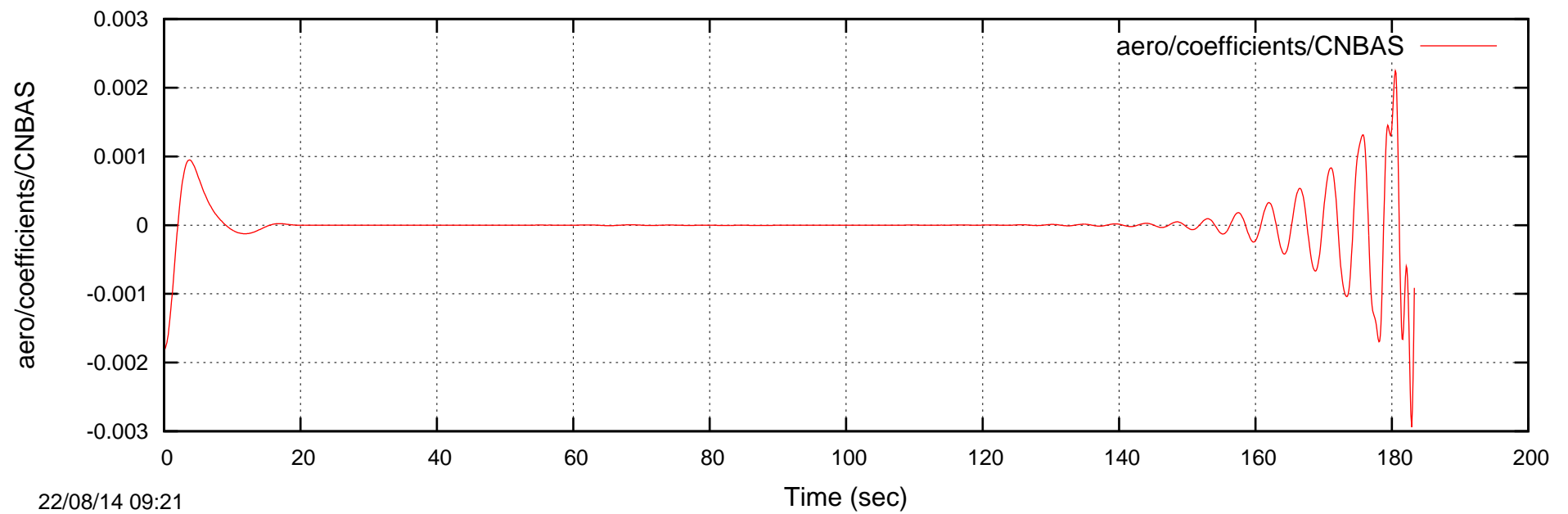
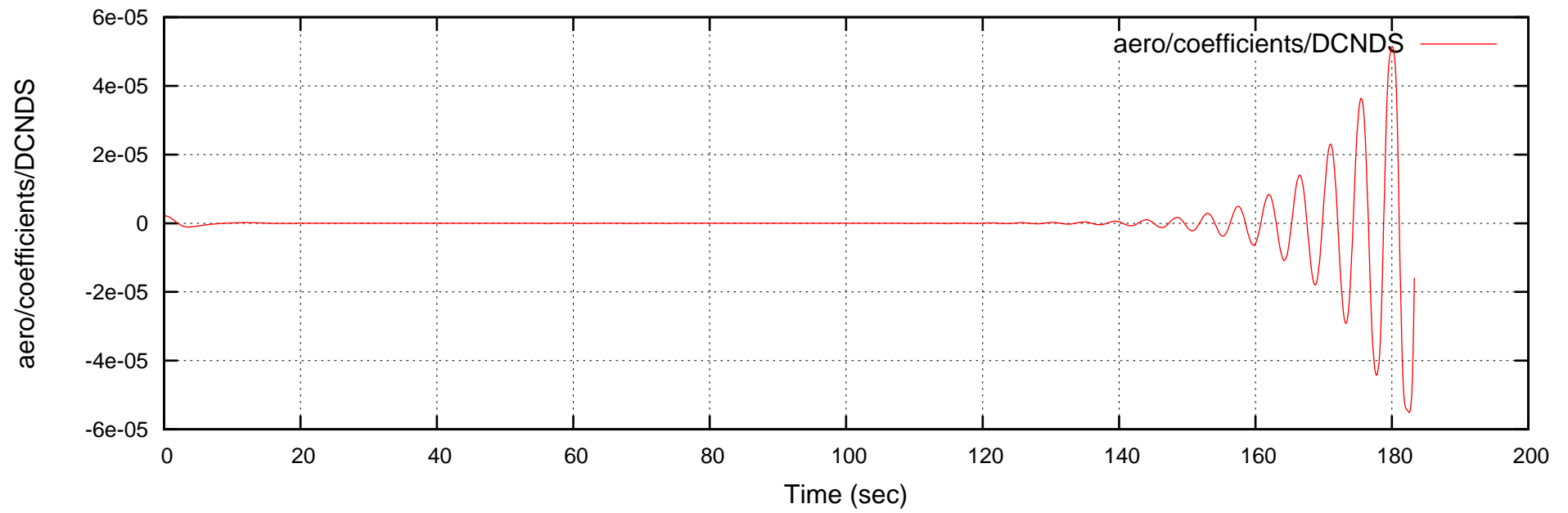


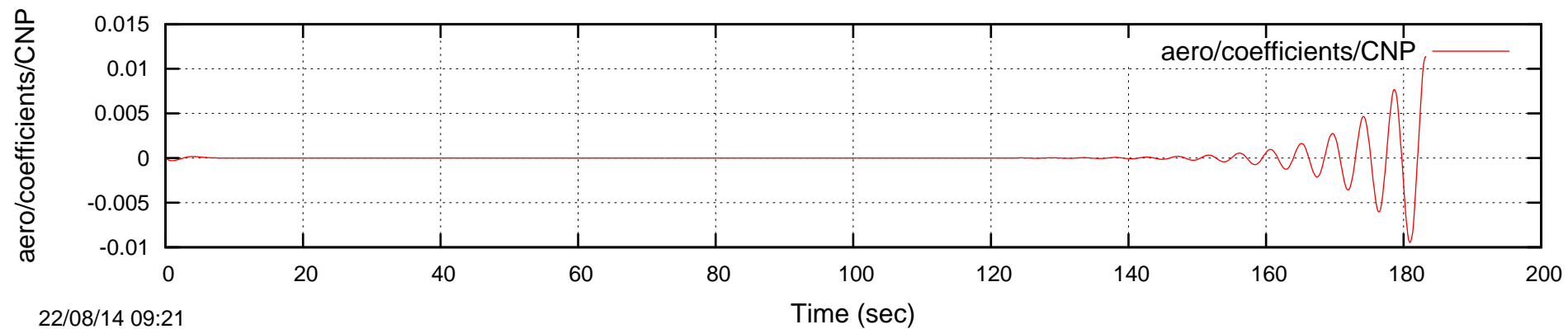
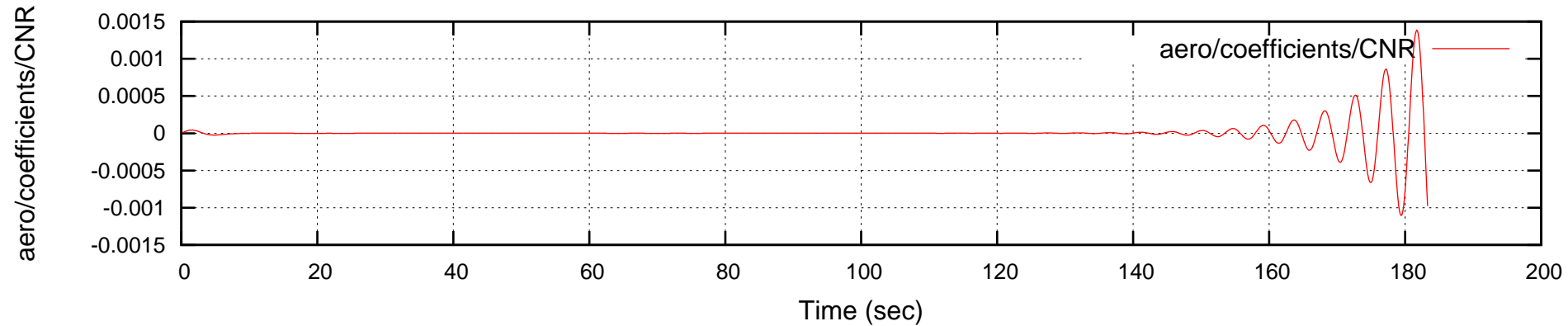
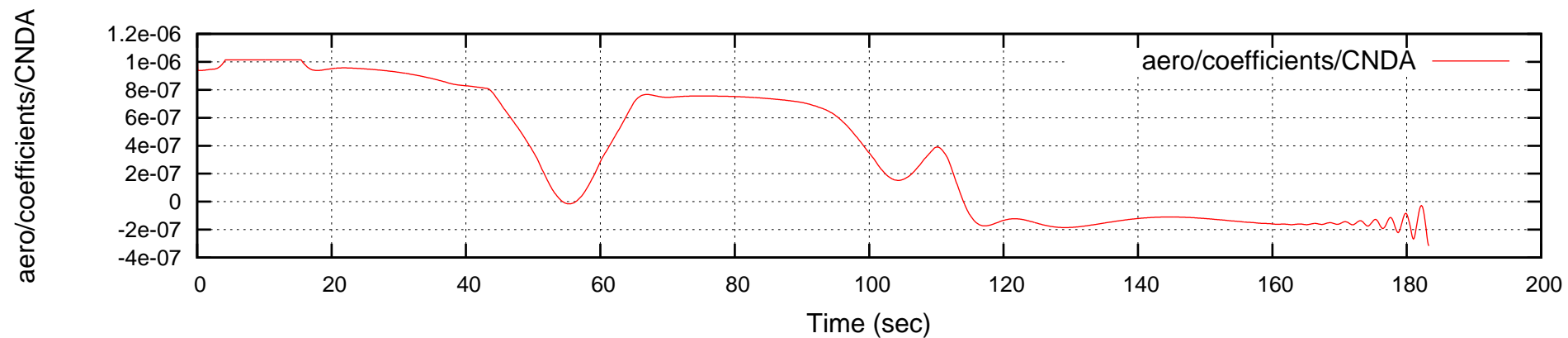
aero/coefficients/CMQ



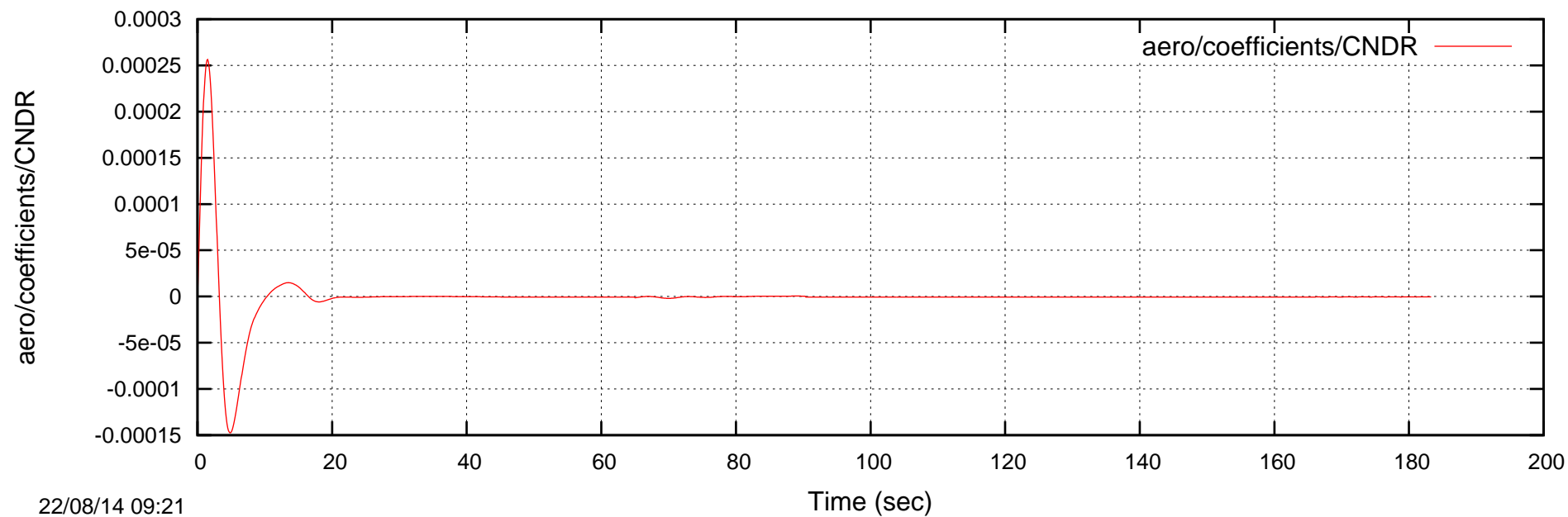
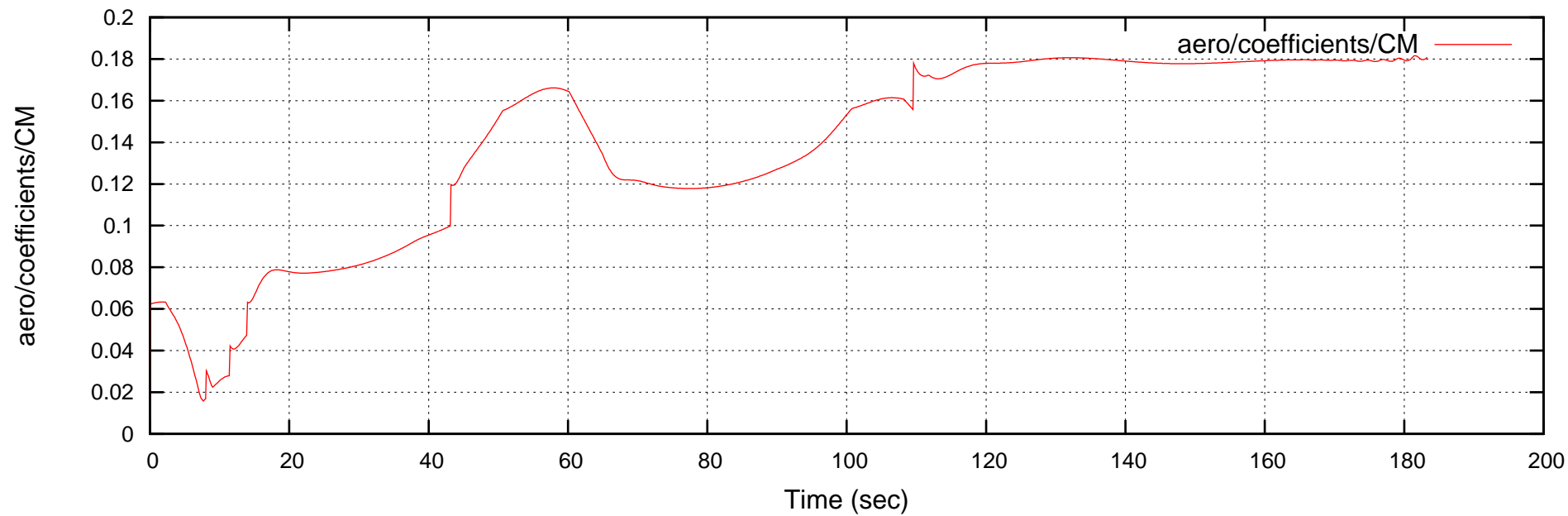




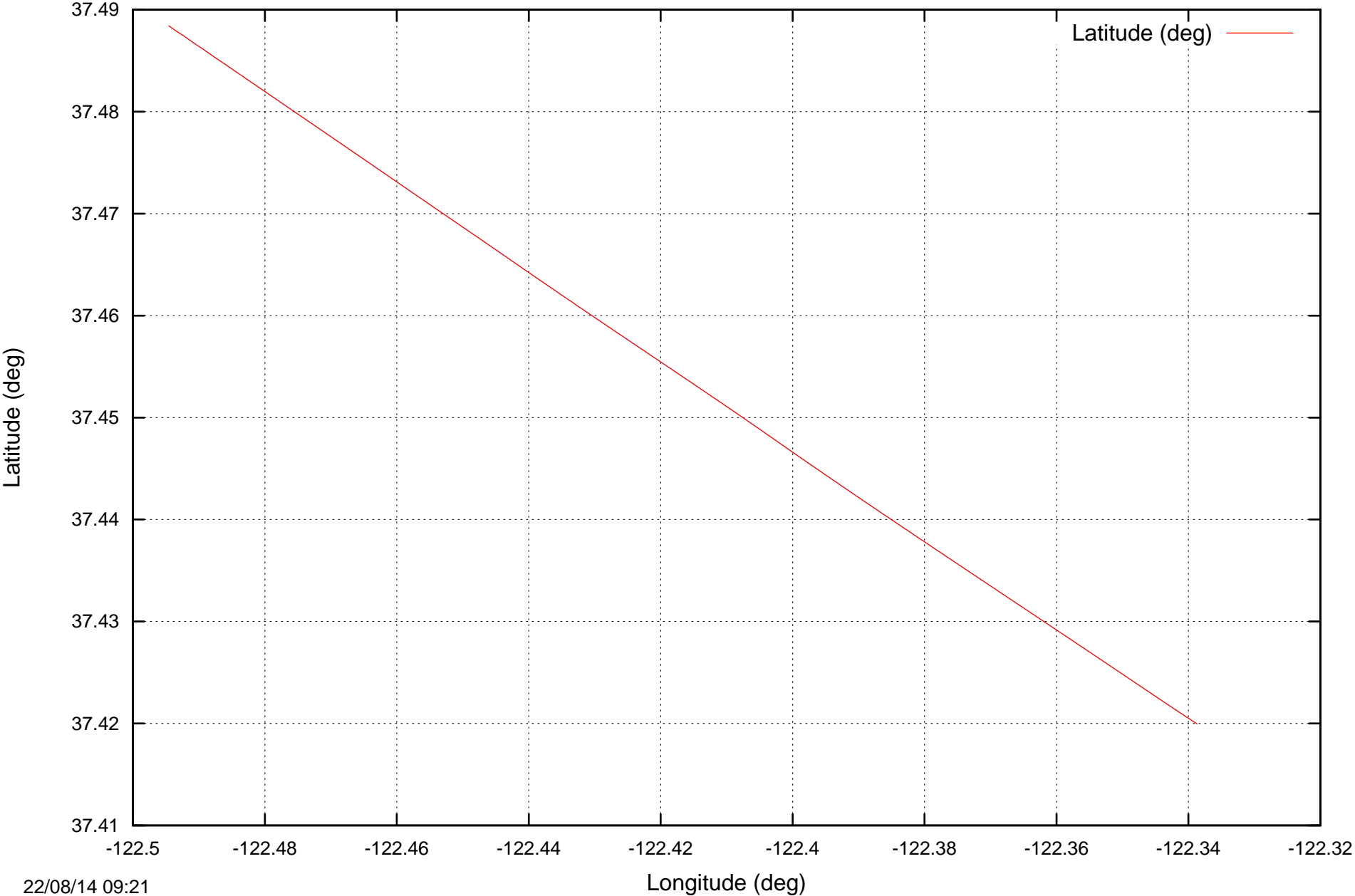




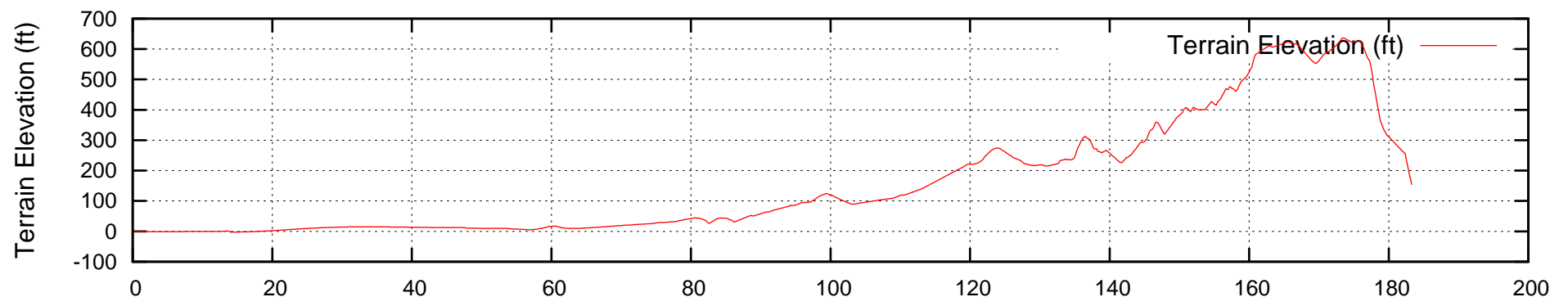
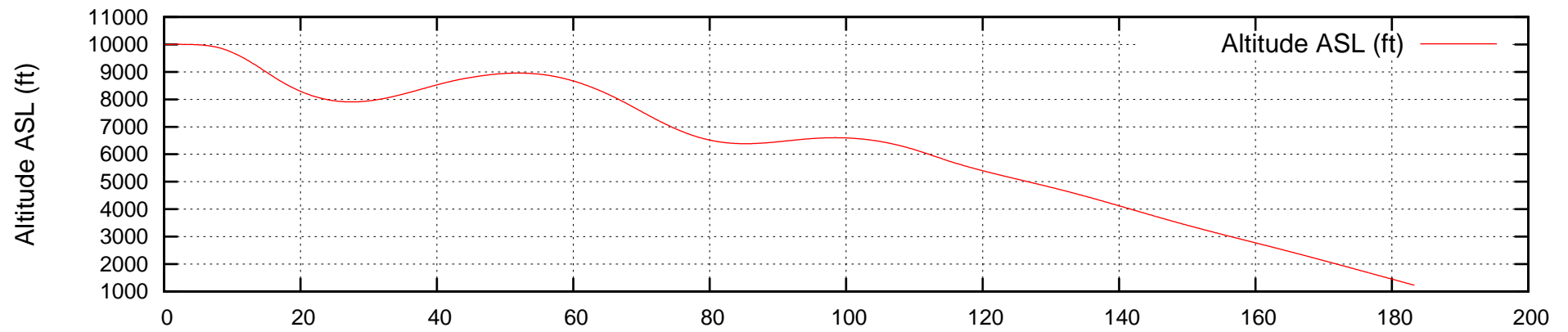
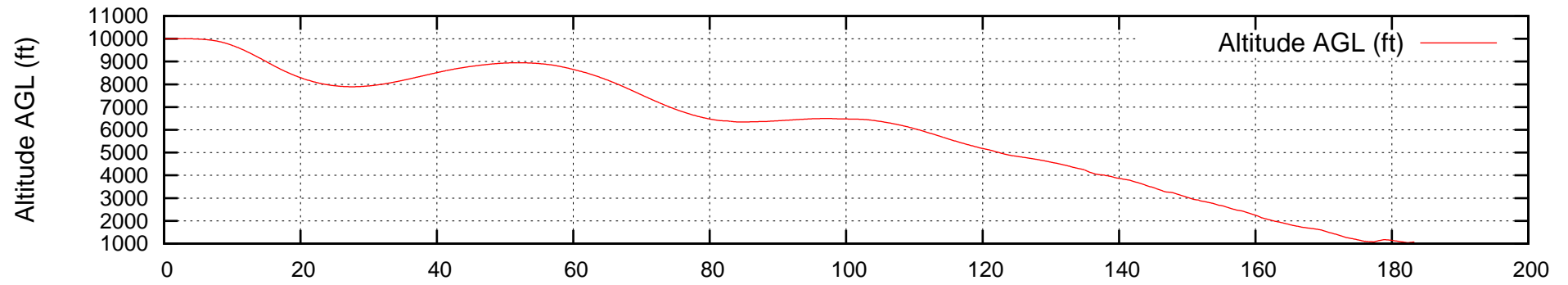
22/08/14 09:21



Ground Track



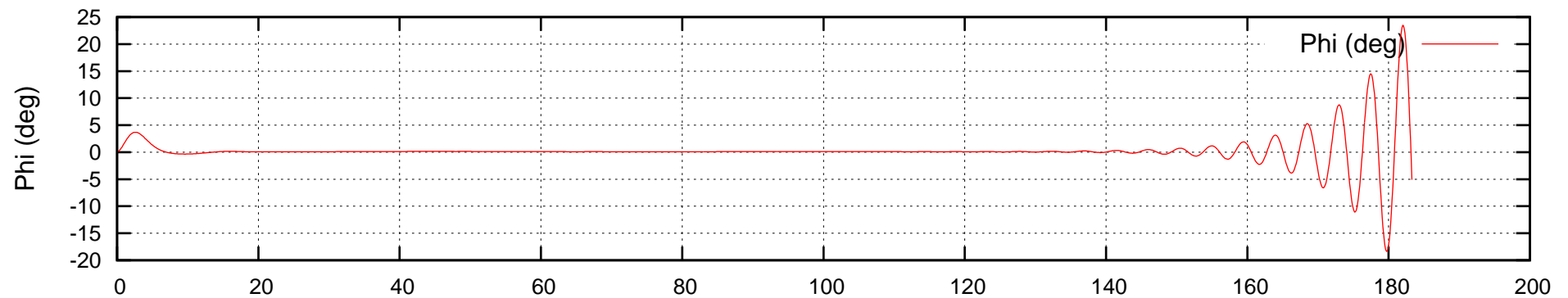
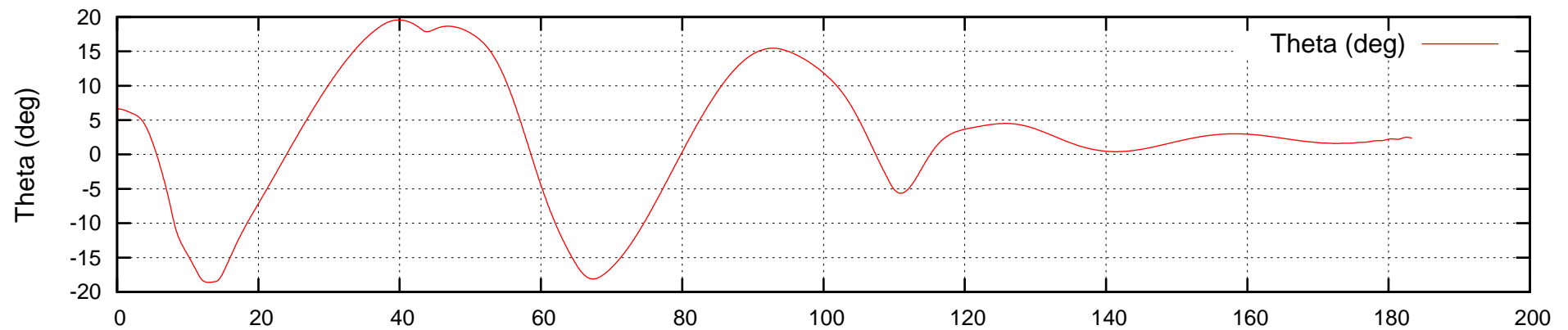
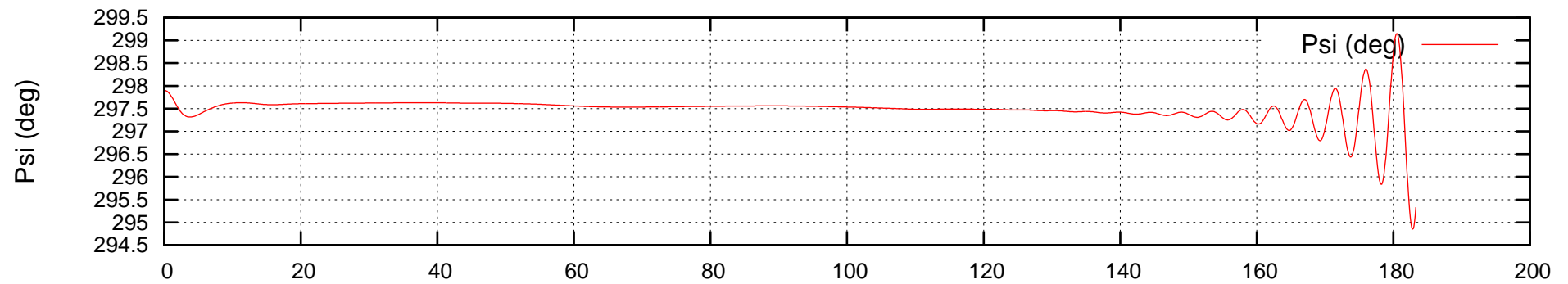
Altitudes



22/08/14 09:21

Time (sec)

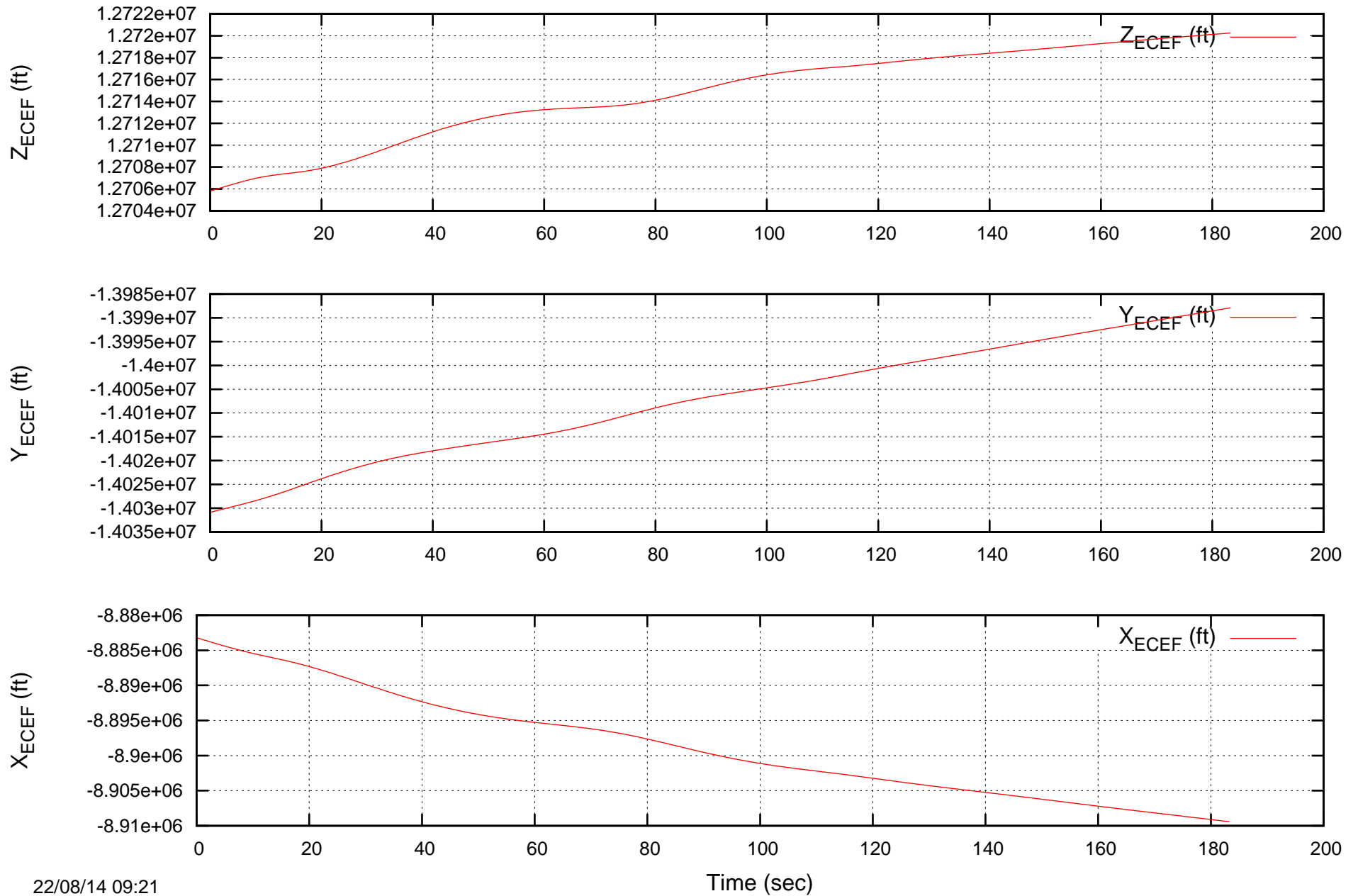
Euler Angles Time History



22/08/14 09:21

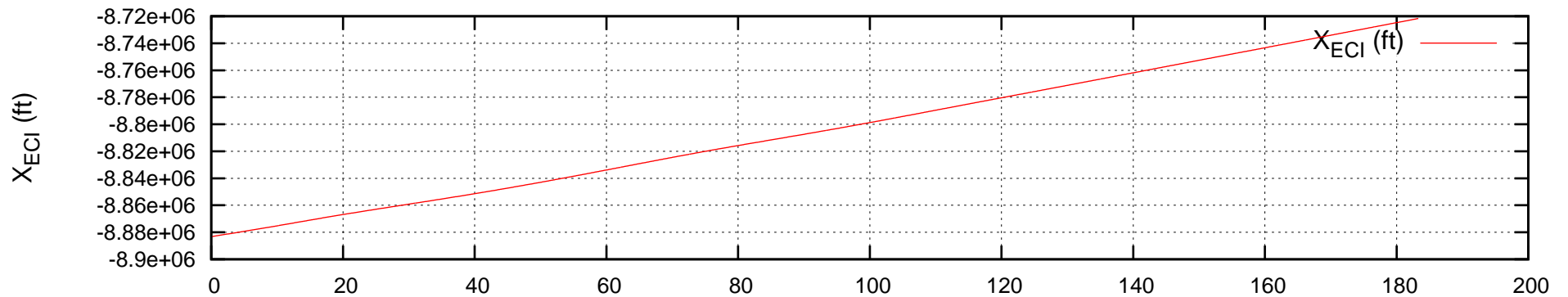
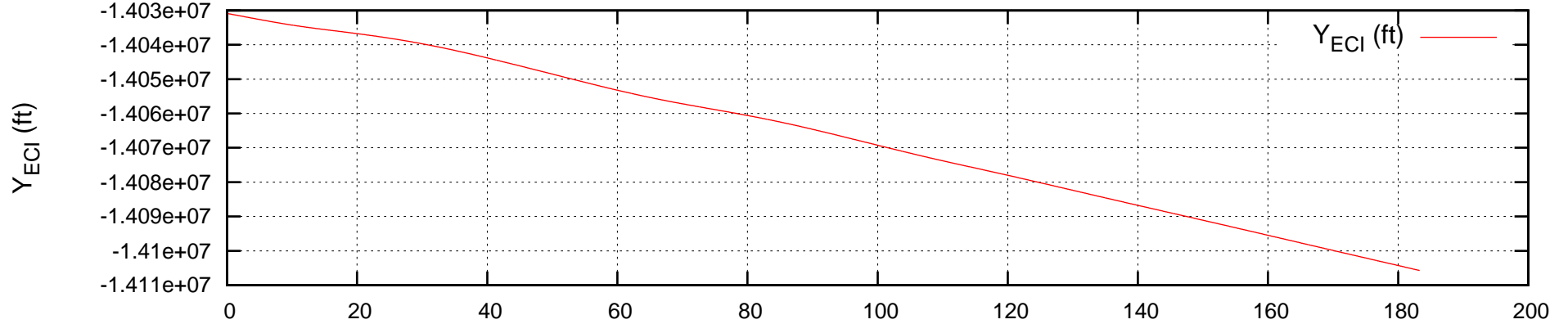
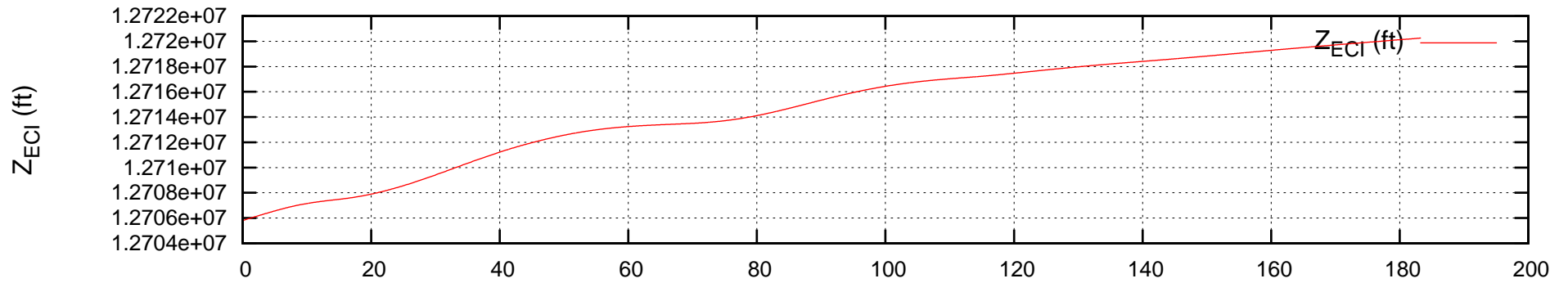
Time (sec)

ECEF Position Time History

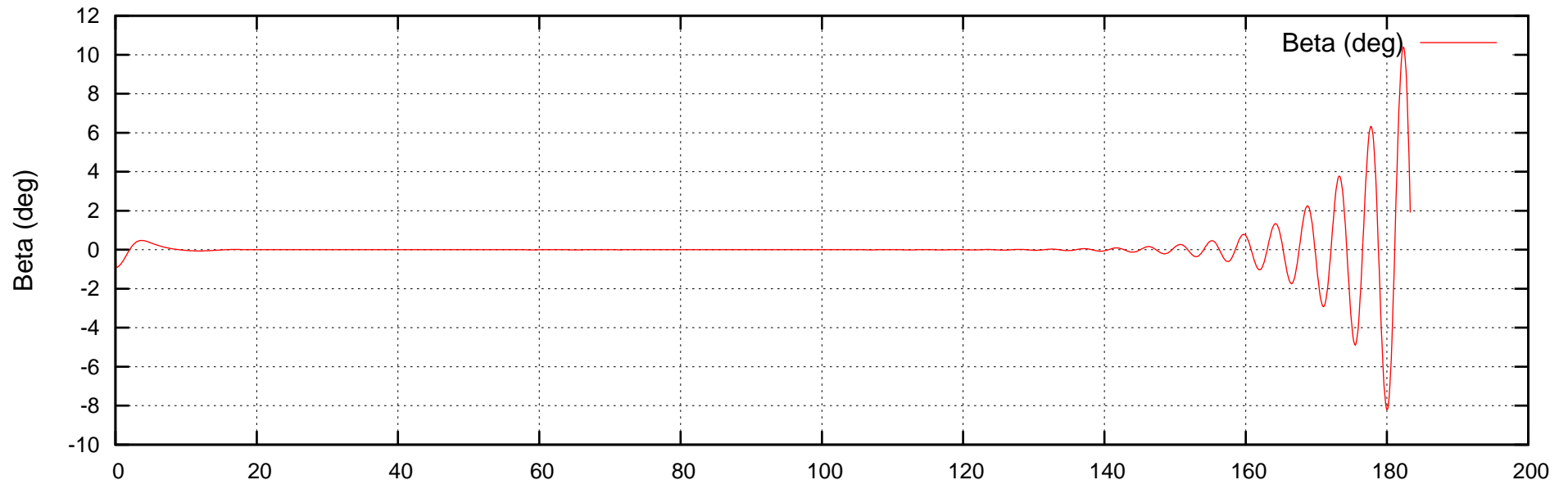
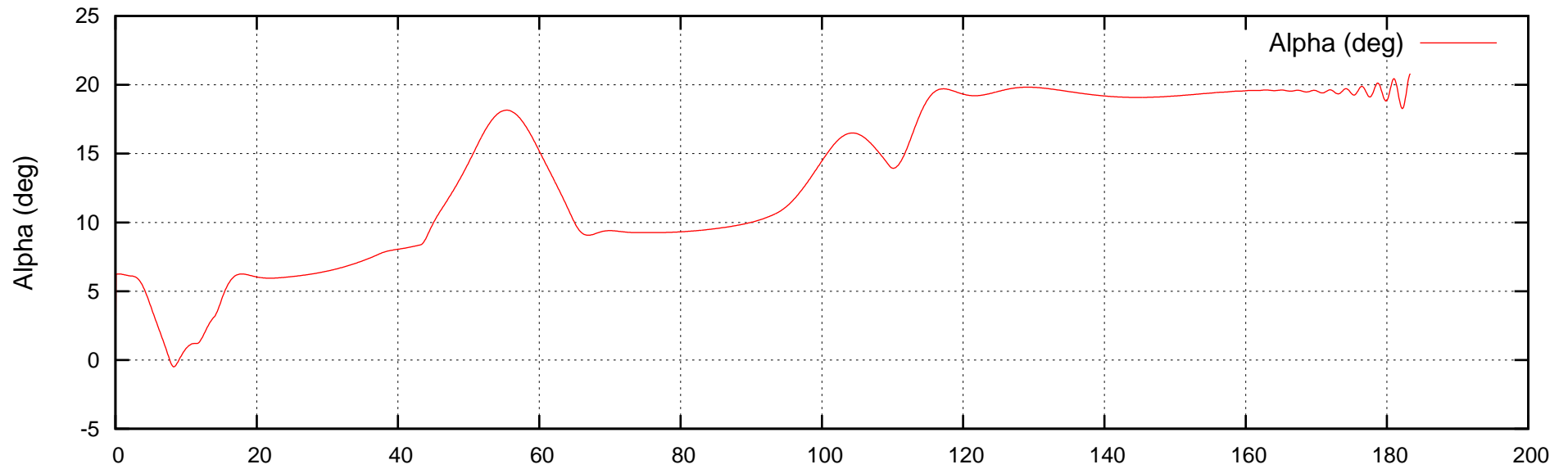


22/08/14 09:21

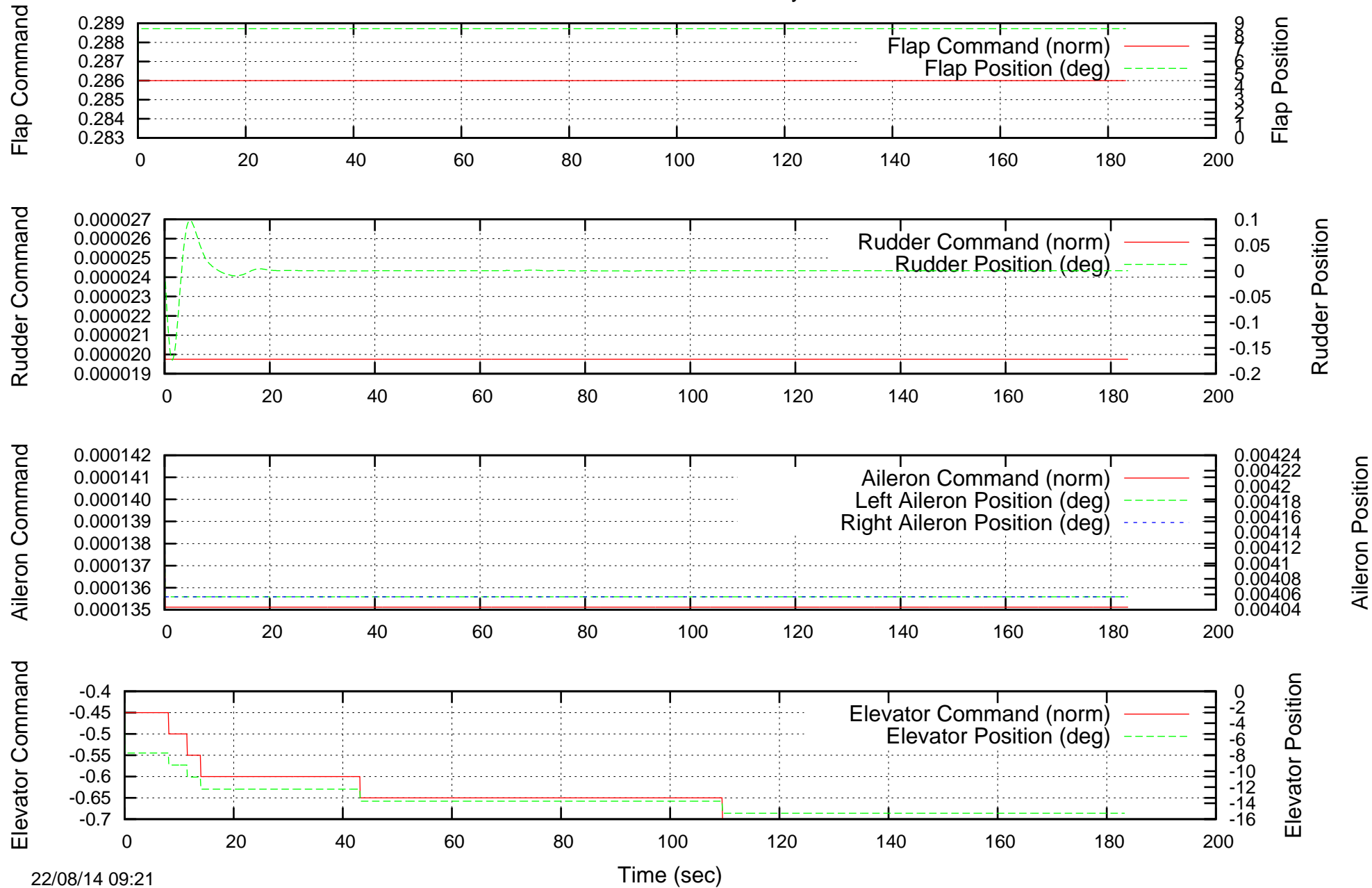
ECI Position Time History



Aerodynamic Angle Time History



Aerosurface Time History



22/08/14 09:21

Time (sec)

