
















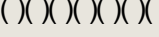





Interagency Wildland Fire GIS Standard Operating Procedures—Line Symbols

	Active Burnout		Planned Fireline
	Aerial Hazard		Planned Secondary Line
	Aerial Ignition		Proposed Burnout
	Completed Burnout		Proposed Dozer Line
	Completed Dozer Line		Retardant Drop
	Completed Line		Uncontrolled Fire Edge
	Escape Route		Water Drop
	Fire Break Planned or Incomplete		
	Fire Spread Prediction (Date Time)		
	Foam Drop		
	Highlighted Geographic Feature		
	Highlighted Manmade Feature		
	Line Break Completed		
	Management Action Point (MAP)		

