

Precision-Guided Munitions: Background and Issues for Congress

Updated April 15, 2020

Congressional Research Service

<https://crsreports.congress.gov>

R45996



R45996

April 15, 2020

John R. Hoehn

Analyst in Military
Capabilities and Programs

Precision-Guided Munitions: Background and Issues for Congress

Over the years, the U.S. military has become reliant on precision-guided munitions (PGMs) to execute military operations. PGMs are used in ground, air, and naval operations. Defined by the Department of Defense (DOD) as “[a] guided weapon intended to destroy a point target and minimize collateral damage,” PGMs can include air- and ship-launched missiles, multiple launched rockets, and guided bombs. These munitions typically use radio signals from the global positioning system (GPS), laser guidance, and inertial navigation systems (INS)—using gyroscopes—to improve a weapon’s accuracy to reportedly less than 3 meters (approximately 10 feet).

Precision munitions were introduced to military operations during World War II; however, they first demonstrated their utility operationally during the Vietnam War and gained prominence in Operation Desert Storm in 1991. Since the 1990s, due in part to their ability to minimize collateral damage, PGMs have become critical components in U.S. operations, particularly in Afghanistan, Iraq, and Syria. The proliferation of anti-access/area denial (A2/AD) systems is likely to increase the operational utility of PGMs. In particular, peer competitors like China and Russia have developed sophisticated air defenses and anti-ship missiles that increase the risk to U.S. forces entering and operating in these regions. Using advanced guidance systems, PGMs can be launched at long ranges to attack an enemy without risking U.S. forces. As a result, DOD has argued it requires longer range munitions to meet these new threats.

The Air Force, Army, Navy, and Marine Corps all use PGMs. In FY2021, the Department of Defense (DOD) requested approximately \$4.1 billion for more than 41,337 weapons in 15 munitions programs. DOD projects requesting approximately \$3.3 billion for 20,456 weapons in FY2022, \$3.9 billion for 23,306 weapons in FY2023, \$3.9 billion for 18,376 weapons in FY2024, and \$3.6 billion for 16,325 weapons in FY2025. Previously DOD obligated \$1.96 billion for 13,985 weapons in FY2015, \$2.98 billion for 35,067 weapons in FY2016, \$3.63 billion for 44,446 weapons in FY2017, \$5.05 billion for 68,988 weapons in FY2018, and \$4.3 billion in FY2019 for 60,62 munitions. In FY2020, Congress authorized \$5.30 billion for 56,067 weapons.

Current PGM programs can be categorized as air-launched, ground-launched, or naval-launched.

- **Air-Launched:** Paveway Laser Guided Bomb, Joint Direct Attack Munition (JDAM), Small Diameter Bomb, Small Diameter Bomb II, Hellfire Missile, Joint Air-to-Ground Missile, Joint Air-to-Surface Strike Missile (JASSM), Long Range Anti-Ship Missile (LRASM), and Advanced Anti-Radiation Guided Missile.
- **Ground-Launched:** Guided Multiple Launch Rocket System (GMLRS), Army Tactical Missile System (ATACMS), and Precision Strike Missile (PrSM);
- **Naval PGMs:** Tomahawk Cruise Missile, Standard Missile-6 (SM-6), and Naval Strike Missile.

Congress may consider several issues regarding PGMs, including

- planned procurement quantities and stockpile assessments,
- defense industrial base production capacity,
- development timelines,
- supply chain security,
- affordability and cost-effectiveness, and
- emerging factors that may affect PGM programs.

Contents

Introduction	1
Background	2
Air-Launched Precision-Guided Munitions	6
Paveway Laser-Guided Bombs	6
Joint Direct Attack Munition (JDAM)	8
Small Diameter Bomb (SDB) and Small Diameter Bomb II	10
AGM-114 Hellfire Missile	13
AGM-169 Joint Air-to-Ground Missile (JAGM)	15
AGM-158A/B Joint Air-to-Surface Strike Missile (JASSM) and AGM-158C Long-Range Anti-Ship Missile (LRASM)	16
AGM-88E Advanced Anti-Radiation Guided Missile (AARGM)	19
Ground-Launched Guided Munitions	21
Guided Multiple Launch Rocket System (GMLRS)	21
Army Tactical Missile System (ATACMS)	22
Precision Strike Missile (PrSM)	23
Naval Precision-Guided Munitions	24
Tomahawk Cruise Missile	24
Standard Missile-6 (SM-6)	26
Naval Strike Missile (NSM)	27
Potential Issues for Congress	29

Figures

Figure 1. Inflation-Adjusted PGM Procurement	1
Figure 2. PGM Operational Usage and Procurement	4
Figure 3. Potential Chinese Reconnaissance Strike Complex	5
Figure 4. Comparison of Ranges of Military Equipment	6
Figure 5. Paveway II	7
Figure 6. Loading a Paveway II into an F-35B	8
Figure 7. GBU-31/32 Joint Direct Attack Munitions (JDAM)	9
Figure 8. JDAM Tail Kits	10
Figure 9. Small Diameter Bomb	11
Figure 10. Model of a GBU-53 Small Diameter Bomb II	12
Figure 11. AGM-114 Hellfire	14
Figure 12. Diagram of an AGM-169 JAGM	15
Figure 13. AGM-158 Attached to an F/A-18D Hornet	18
Figure 14. JASSM in Flight	18
Figure 15. Model of an AGM-88E AARGM	20
Figure 16. GMLRS Launching	21
Figure 17. ATACMS Long-Range Precision Tactical Missile System	22
Figure 18. Notional Design of PrSM	24
Figure 19. Tomahawk Block IV Cruise Missile	25

Figure 20. SM-6 Launching from a Ship.....	27
Figure 21. Naval Strike Missile in Flight	28
Figure 22. Illustration of Naval Strike Missile with Attributes	28

Tables

Table 1. JDAM Requested and Programmed Procurement in the FYDP	10
Table 2. Small Diameter Bomb and Small Diameter Bomb II Requested and Programmed Procurement in the FYDP	12
Table 3. AGM-114 Hellfire Missile Requested and Programmed Procurement in the FYDP	14
Table 4. AGM-169 JAGM Requested and Programmed Procurement in the FYDP	16
Table 5. JASSM and LRASM Requested and Programmed Procurement in the FYDP	19
Table 6. ARRGm Requested and Programmed Procurement in the FYDP	20
Table 7. GMLRS Requested and Programmed Procurement in the FYDP	22
Table 8. ATACMS Requested and Programmed Procurement in the FYDP	23
Table 9. PrSM Requested and Programmed Procurement.....	24
Table 10. Tomahawk Missile Requested and Programmed Procurement in the FYDP	26
Table 11. SM-6 Requested and Programmed Procurement in the FYDP	26
Table 12. Naval Strike Missile Requested and Programmed Procurement in the FYDP	29
 Table A-1. PGM Procurement Cost and Quantities, by Service (FY1998-FY2009).....	31
Table A-2. PGM Procurement Cost and Quantities, by Service (FY2010-FY2020).....	32
Table B-1. PGM Procurement Cost and Quantities, by Program (FY1998-FY2009).....	33
Table B-2. PGM Procurement Cost and Quantities, by Program (FY2010-FY2020).....	36

Appendixes

Appendix A. Prior Year Procurement by Service	31
Appendix B. Prior Year Procurement by Program	33

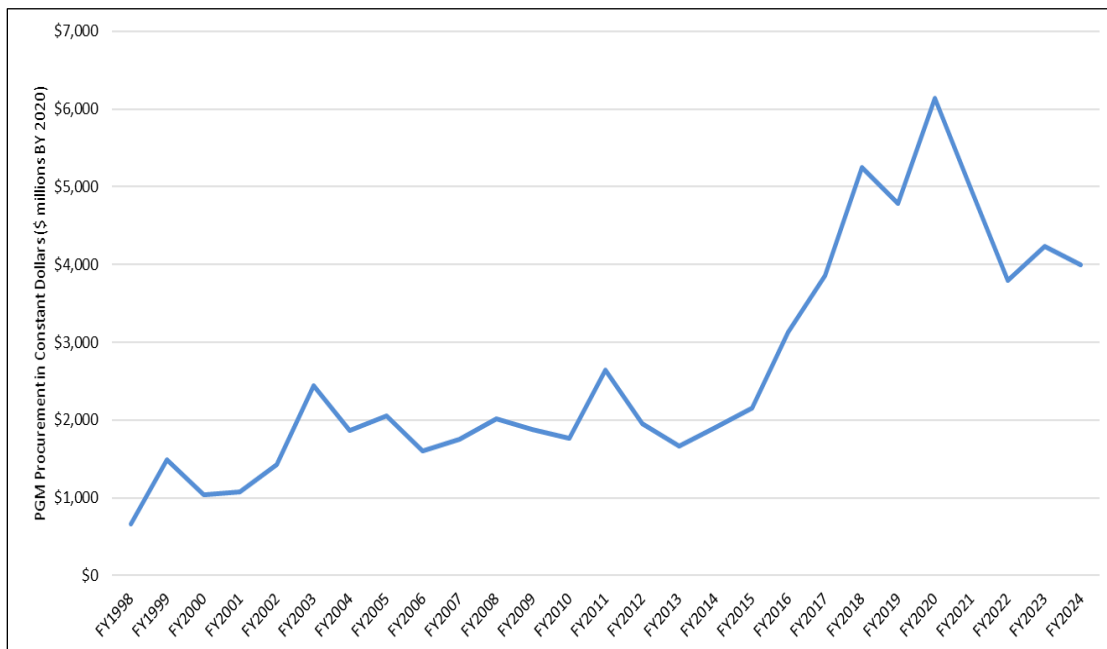
Contacts

Author Information.....	38
-------------------------	----

Introduction

This report focuses on selected precision-guided munitions (PGMs) fielded by the Air Force, Army, Navy, and Marine Corps. Over the years, the U.S. military has relied on PGMs to execute ground, air, and naval military operations. PGMs have become ubiquitous in U.S. military operations; funding for these weapons has increased dramatically from FY1998 to the present as depicted in. In FY2021, the Department of Defense (DOD) requested approximately \$4.1 billion for more than 41,337 weapons in 15 munitions programs. DOD projects requesting approximately \$3.3 billion for 20,456 weapons in FY2022, \$3.9 billion for 23,306 weapons in FY2023, \$3.9 billion for 18,376 weapons in FY2024, and \$3.6 billion for 16,325 weapons in FY2025.¹

Figure I. Inflation-Adjusted PGM Procurement
Guided Missiles, Bombs and Rockets from FY1998-FY2025



Source: Department of Defense Budget FY2000-2020 P-I Procurement budget requests, at <https://comptroller.defense.gov/Budget-Materials/>, Department of Defense National Defense Budget Estimate for FY2020 pp. 58-59, at https://comptroller.defense.gov/Portals/45/Documents/defbudget/fy2020/FY20_Green_Book.pdf, Air Force FY2020 Missile procurement budget justifications; Army FY2020 Missile procurement budget justifications; Navy FY2020 Weapons procurement budget justifications.

Notes: FY1998 through FY2020 totals are actual dollars appropriated. FY2021 is the requested amount. FY2022 through FY2025 are projected amounts.

Congress, through the defense authorization and appropriations bills, has historically exercised its role in the decision to approve, reject, or modify DOD's proposals for PGMs. In addition, these programs pose a number of potential oversight issues for Congress. Congress's decisions on these issues could affect future U.S. military capabilities and funding requirements. Potential issues for Congress include

¹ Air Force FY2020 Missile Procurement budget justifications; Army FY2020 Missile Procurement budget justifications; Navy FY2020 Weapons Procurement budget justifications.

- planned procurement quantities and stockpile assessments,
- defense industrial base production capacity,
- development timelines,
- supply chain security,
- affordability and cost-effectiveness, and
- emerging factors that may affect PGM programs.

Background

DOD defines a PGM as “[a] guided weapon intended to destroy a point target and minimize collateral damage.”² In addition to these virtues, PGMs also offer other advantages over unguided weapons, namely range and the reduction in numbers of combat sorties required to deliver the desired effects on the battle field. The main disadvantage of these weapons is cost; particularly long range missiles. PGMs include air- and ship-launched missiles, multiple launched rockets, and guided bombs. Current munitions typically use a combination of radio signals from the global positioning system (GPS), laser guidance, and inertial navigation systems (INS)—using gyroscopes—to improve a weapon’s accuracy to reportedly less than 3 meters (approximately 10 feet).³ PGMs have transformed attack operations from the air; instead of using hundreds of bomber sorties to attack a single target, a single sortie from a PGM-carrying platform can attack multiple targets while minimizing collateral damage.

Guided munitions were first developed in the 1940s, when the U.S. Army Air Corps tested radio guidance to glide bombs onto a target.⁴ Prior to precision guidance, bomber missions reported an accuracy of 1,200 feet; 16% of munitions dropped by crews landed within 1,000 feet of their intended target.⁵ According to defense analyst Barry Watts, guidance systems showed promise in improving weapon accuracy; however, these systems were not fully fielded during the Second World War. This can partly be attributed to technological challenges in developing guidance systems, as well as relatively large unit costs per munition used. Guidance systems during this era used television signals, and required a chase aircraft to provide command and control for the weapon to strike its target.

DOD continued to develop PGMs through the 1950s and 1960s, where they gained prominence during the Vietnam War with the introduction of the laser-guided bomb. Laser-guided bombs became a preferred munition for bombing operations; an Air Force study in 1973 found that the U.S. military used more than 10,500 laser-guided bombs the previous year, with 5,107 weapons achieving a direct hit and another 4,000 achieving a circular error probable of 25 feet.⁶ During the

² Department of Defense, *DOD Dictionary of Military and Associated Terms*, July 2019, at <https://www.jcs.mil/Portals/36/Documents/Doctrine/pubs/dictionary.pdf/>.

³ IHS Janes, “GBU-39/B Small Diameter Bomb (SDB I), GBU-39B/B Laser SDB (LSDB),” June 7, 2019, at <https://janes.ihs.com/Janes/Display/jalw9077-jalw>.

⁴ Barry D. Watts, *Six Decades of Guided Munitions and Battle Networks: Progress and Prospects*, Center for Strategic and Budgetary Assessments, Washington, DC, March 2007, at <https://csbaonline.org/uploads/documents/2007.03.01-Six-Decades-Of-Guided-Weapons.pdf>.

⁵ John T. Correll, “Daylight Precision Bombing,” *Air Force Magazine*, October 2008, at <http://www.airforcemag.com/MagazineArchive/Pages/2008/October%202008/1008daylight.aspx>.

⁶ *Circular error probable* is the metric used to identify how accurate a specific munition is. This metric measures the distance 50% of a type of weapon will land from the aim point. Barry D. Watts, *Six Decades of Guided Munitions and Battle Networks: Progress and Prospects*, Center for Strategic and Budgetary Assessments, Washington, DC, March

1970s and 1980s, all of the military services developed guided missiles capable of attacking fixed and moving targets. Laser-guided bombs gained prominence during Operation Desert Storm in 1991. Although PGMs represented only 6% of the total munitions used during the campaign,⁷ they struck a number of critical targets, reduced the number of combat sorties required, and limited collateral damage to civilian structures.⁸

Operations over the past decade in Afghanistan, Iraq, and Syria have demonstrated DOD's increasing reliance on PGMs and how important they have become for modern military operations. The Air Force reports that nearly 139,000 weapons have been used in combat operations in the Middle East since 2014.⁹ Counter-Islamic State (IS) operations in Iraq and Syria have used numerous weapons: in 2015, coalition air forces used more than 28,000 weapons; in 2016, the campaign used an additional 30,700 weapons; and in 2017 (the height of operations), the campaign used 39,500 weapons (see **Figure 2** for a graphical representation of operational usage compared to DOD procurement). Nearly all of the weapons employed were PGMs, particularly Joint Direct Attack Munitions (JDAMs) and Hellfire Missiles.

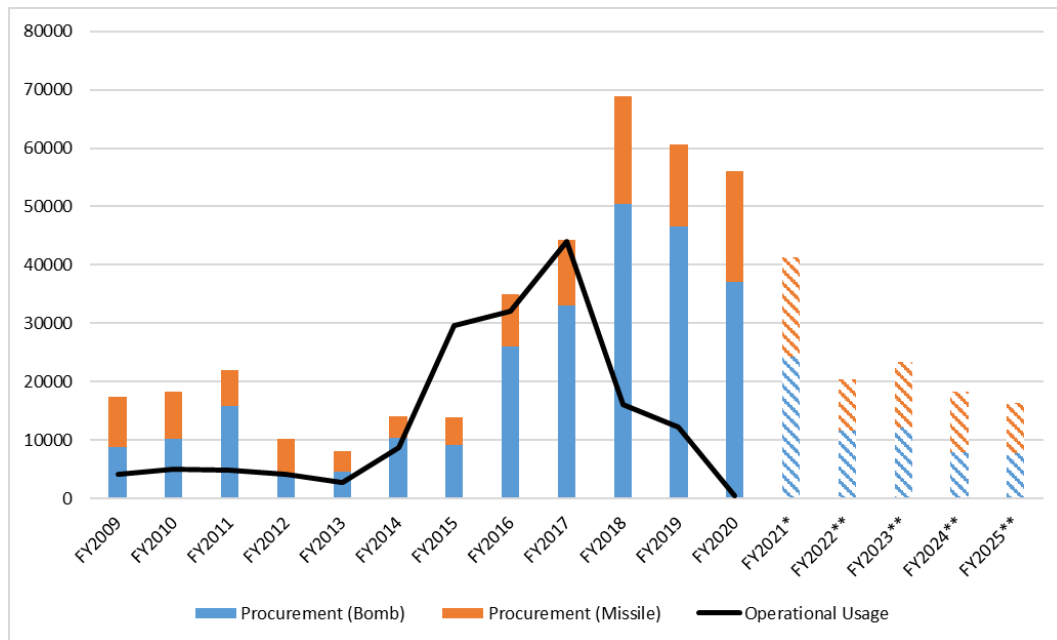
2007, pp. 9-10, at <https://csbaonline.org/uploads/documents/2007.03.01-Six-Decades-Of-Guided-Weapons.pdf>.

⁷ During Operation Desert Storm, the stockpile of laser guided bombs was limited due to cost. A single Paveway bomb tail kit in 1991 cost approximately \$20,000, a reduction from \$40,000 in 1998. See Malcolm W. Browne, "Invention That Shaped the Gulf War: the Laser-Guided Bomb," *New York Times*, February 26, 1991, pp. C-1, at <https://www.nytimes.com/1991/02/26/science/invention-that-shaped-the-gulf-war-the-laser-guided-bomb.html>.

⁸ Eliot Cohen, Tom Keaney, et al., *Gulf War Air Power Study Volume IV: Weapons, Tactics, and Training and Space Operations*, U.S. Air Force, Washington, DC, 1993, <https://media.defense.gov/2010/Sep/27/2001329817/-1/-1/0/AFD-100927-066.pdf>.

⁹ Air Force Central reports the number of U.S. and coalition weapons used in Afghanistan, Iraq, and Syria. Air Force Central, "Airpower Summaries," press release, September 1, 2019, <https://www.afcent.af.mil/About/Airpower-Summaries/>.

Figure 2. PGM Operational Usage and Procurement
Operational Usage in Afghanistan, Iraq, and Syria



Source: Department of Defense Budget FY2000-2021 P-I Procurement budget requests, at <https://comptroller.defense.gov/Budget-Materials/>; Air Force FY2021 missile procurement budget justifications; Army FY2021 missile procurement budget justifications; Navy FY2021 weapons procurement budget justifications, and Air Forces Central Air Power Summary.

Notes: Bomb procurement includes JDAM, Small Diameter Bomb, and Small Diameter Bomb II. Missile procurement includes Advanced Anti-Radiation Guided Missile, Army Tactical Missile System, Guided Multiple Launch Rocket System, Hellfire, Joint Air-to-Surface Strike Missile, Long Range Anti-Ship Missile, and Tomahawk. * denotes the Administration's request, ** denotes programmed funding and quantities.

In addition to PGM use in current operations, the proliferation of anti-access/area denial (A2/AD) systems is likely to increase the operational utility of PGMs.¹⁰ Anti-access systems can be defined as capabilities “associated with denying access to major fixed-point targets, especially large forward bases.”¹¹ Area denial systems can be defined as capabilities “that threaten mobile targets over an area of operations, principally maritime forces, to include those beyond the littorals.”¹² Peer competitors like China and Russia have developed sophisticated air defenses, such as the S-300PMU (SA-20) and S-400 (SA-21),¹³ the HQ-9 surface-to-air missile (China), the DF-21D and DF-26 anti-ship ballistic missiles (China), and the 3M-54 Kaliber anti-ship cruise missile

¹⁰ Jan van Tol, Mark Gunzinger, Andrew Krepinevich, et al., *AirSea Battle: A Point-of-Departure Operational Concept*, Center for Strategic and Budgetary Assessments, Washington, DC, May 2010, <https://csbaonline.org/uploads/documents/2010.05.18-AirSea-Battle.pdf>.

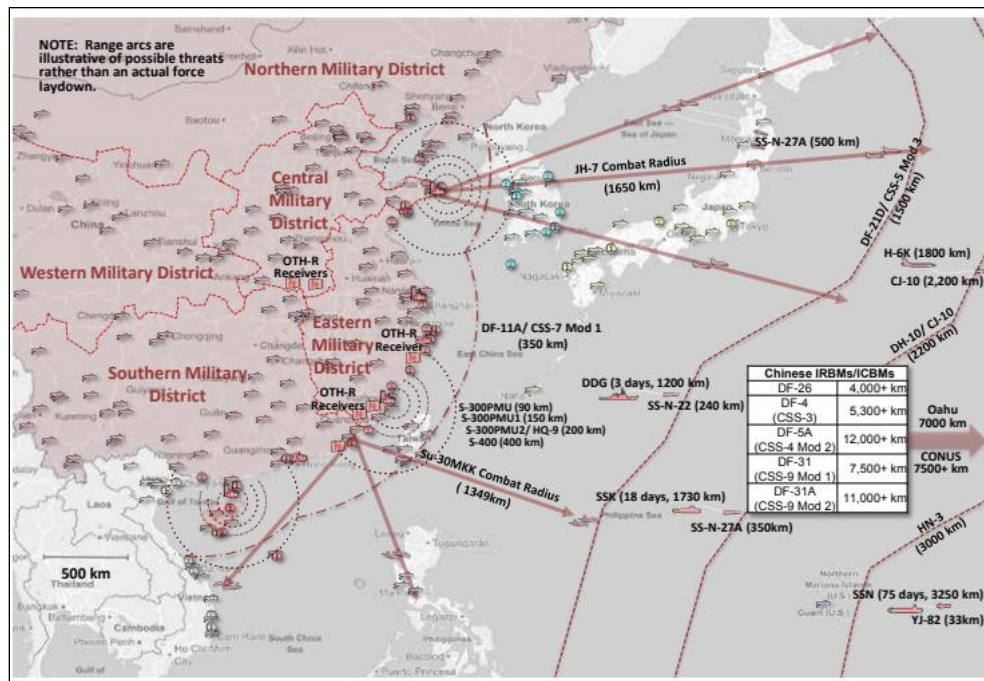
¹¹ Jan Van Tol et al., *AirSea Battle: A Point-of-Departure Operational Concept*, Center for Strategic and Budgetary Assessments, Washington, DC, May 18, 2010, p. 1, <https://csbaonline.org/uploads/documents/2010.05.18-AirSea-Battle.pdf>.

¹² Jan Van Tol et al., *AirSea Battle: A Point-of-Departure Operational Concept*, Center for Strategic and Budgetary Assessments, Washington, DC, May 18, 2010, p. 1, <https://csbaonline.org/uploads/documents/2010.05.18-AirSea-Battle.pdf>.

¹³ According to IHS Janes, the S-400 has a maximum range of 400 kilometers. IHS Janes “S-400,” October 7, 2019, at <https://janes.ihs.com/Janes/Display/jlad0593-jaad>.

(Russia).¹⁴ **Figure 3** illustrates ranges of potential A2/AD systems. These systems outrange U.S. weapons systems at what experts assess as unacceptable risk—some of these weapons have reported ranges in excess of 1,000 nautical miles.¹⁵ As a result, U.S. ships and aircraft would need to engage targets at long ranges in order to not put themselves in danger. For instance, naval ships could be threatened at ranges of 809 nautical miles from bases that field DF-21D anti-ship ballistic missiles.¹⁶

Figure 3. Potential Chinese Reconnaissance Strike Complex



Source: Bryan Clark, Peter Haynes, and Bryan McGrath, et al., *Restoring American Seapower: A New Fleet Architecture for the United States Navy*, Center for Strategic and Budgetary Assessments, Washington, DC, February 9, 2017, p. 11, https://csbaonline.org/uploads/documents/CSBA6292-Fleet_Architecture_Study_REPRINT_web.pdf.

Note: The figure notes state “Data to build this chart derived from OSD, Military and Security Developments Involving the People’s Republic of China 2016.”

The effectiveness of these missiles is often debated, as is the amount of risk an anti-ship ballistic missile presents to naval forces. Some analysts argue that in a combat situation, aircraft carriers would not enter these weapons’ engagement zones because of the threat. Others argue that while there is some risk posed to naval forces, aircraft carriers and major surface combatants would nonetheless be able to operate effectively. Similarly, an S-400 (SA-21) presents risks to aircraft at ranges of up to 215 nautical miles. Many weapons in the U.S. inventory have relatively short

¹⁴ According to IHS Janes, the DF-21D has a range of 1,500 kilometers, and the DF-26 has a range of approximately 4,000 kilometers. See IHS Janes “DF-21,” February 21, 2019, at <https://janes.ihs.com/Janes/Display/jsws0411-jsws>, and IHS Janes “DF-26,” February 1, 2019, at <https://janes.ihs.com/Janes/Display/jsws399-jsws>.

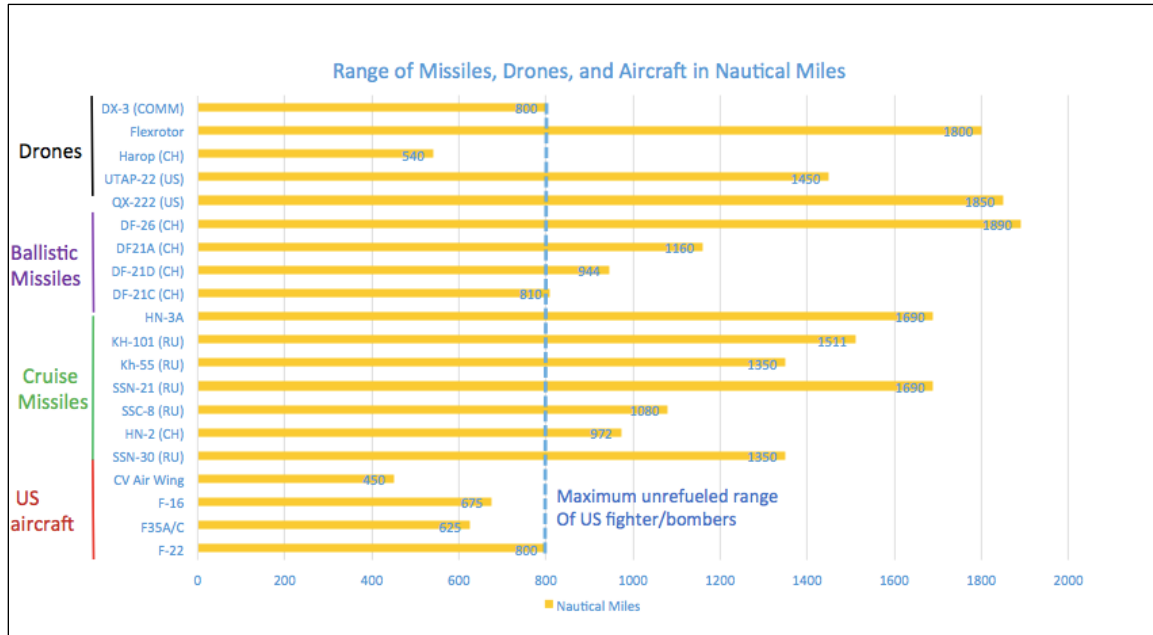
¹⁵ Jan van Tol, Mark Gunzinger, Andrew Krepinevich, et al., *AirSea Battle: A Point-of-Departure Operational Concept*, Center for Strategic and Budgetary Assessments, Washington, DC, May 2010, <https://csbaonline.org/uploads/documents/2010.05.18-AirSea-Battle.pdf>.

¹⁶ See IHS Janes “DF-21,” February 21, 2019, at <https://janes.ihs.com/Janes/Display/jsws0411-jsws>.

ranges.¹⁷ **Figure 4** illustrates the impact that A2/AD systems have on potential military operations. Some analysts argue that U.S. forces would substantially increase their operational risk at ranges in excess of 500 nautical miles (NM).¹⁸

Figure 4. Comparison of Ranges of Military Equipment

U.S. Military Aircraft vs. Adversary Drones and Missiles



Source: <https://warontherocks.com/2018/03/america-is-well-within-range-of-a-big-surprise-so-why-cant-it-see/>.

Air-Launched Precision-Guided Munitions

Paveway Laser-Guided Bombs

The Paveway is a family of guidance kits that attach to unguided bombs. The assembly includes a guidance seeker on the nose of the bomb, which looks for a laser to mark a target, and a tail kit to guide the bomb onto the target. The Paveway series was originally developed during the Vietnam War to enable tactical aircraft—like the F-4 Phantom and the A-6 Intruder—to deliver precise munitions onto a target.¹⁹ Paveway has received several upgrades, with the development of Paveway III (in the 1990s), which improves low-altitude guidance,²⁰ and Paveway IV (in the late 1990s), which adds satellite guidance to improve accuracy.²¹ The U.S. military predominately

¹⁷ Guided bombs have a maximum range of 40 nautical miles; longer-range missiles typically have a range around 150-500 nautical miles.

¹⁸ Jan van Tol, Mark Gunzinger, Andrew Krepinevich, et al., *AirSea Battle: A Point-of-Departure Operational Concept*, Center for Strategic and Budgetary Assessments, Washington, DC, May 2010, <https://csbaonline.org/uploads/documents/2010.05.18-AirSea-Battle.pdf>.

¹⁹ IHS Janes “GBU-10/12/16/58 Paveway II,” October 17, 2018, at <https://janes.ihs.com/Janes/Display/jalwa051-jalw>.

²⁰ IHS Janes “GBU-22, GBU-24, GBU-27 Paveway III, and Enhanced Paveway III,” September 10, 2019, at <https://janes.ihs.com/Janes/Display/jalw3671-jalw>.

²¹ IHS Janes “Paveway IV (PGB),” February 13, 2019, at <https://janes.ihs.com/Janes/Display/jalw9213-jalw>.

uses Paveway II (see **Figure 5** and **Figure 6**) and Paveway III kits; Paveway IV is used exclusively by foreign militaries.

According to IHS Janes, Raytheon has produced more than 350,000 Paveway kits, with Lockheed Martin producing an additional 200,000 kits.²² Funding for Paveway procurement appears in the Air Force's General Purpose Bomb line item; however, the Air Force does not report procurement quantities in its budget justification documentation.²³ DOD has exported Paveway II kits to more than 30 countries, and exported Paveway III kits to at least 9 countries. Paveway IV is used by the United Kingdom, the Philippines, Saudi Arabia, and Qatar.²⁴

Figure 5. Paveway II



Source: https://upload.wikimedia.org/wikipedia/commons/2/2d/Paveway_II_p1230135.jpg.

²² IHS Janes “GBU-10/12/16/58 Paveway II,” October 17, 2018, at <https://janes.ihs.com/Janes/Display/jalwa051-jalw>.

²³ U.S. Air Force FY2020 Procurement of Ammunition Line Item 353020 General Purpose Bombs, at https://apps.dtic.mil/procurement/Y2020/AirForce/stamped/U_P40_353020_BSA-13_BA-1_APP-3011F_PB_2020.pdf.

²⁴ IHS Janes “Paveway IV (PGB),” February 13, 2019, at <https://janes.ihs.com/Janes/Display/jalw9213-jalw>.

Figure 6. Loading a Paveway II into an F-35B



Source: <https://dod.defense.gov/OIR/gallery/igphoto/2001907433/>.

Note: In this photo, Marines load a GBU-12 Paveway II laser-guided bomb onto an F-35B Lightning II aircraft on the flight deck of the *USS Wasp* during a certification exercise in the Pacific Ocean, April 18, 2018. Marine Corps photo by Cpl. Stormy Mendez.

Joint Direct Attack Munition (JDAM)

JDAM modifies unguided bombs—such as the 500-pound Mk-82, the 1,000-pound Mk-83, and the 2,000-pound Mk-84—with GPS guidance. (For a fully assembled JDAM, see **Figure 7**; for a JDAM tail kit, see **Figure 8**.) When a JDAM kit is attached, the weapon is designated as GBU-31/32/38 depending on the weight of the bomb.²⁵ These weapons have a reported range of 13 nautical miles.²⁶ The Air Force and Navy began studying how to deliver such weapons in a program known as the Advanced Bomb Family during the 1980s.²⁷ The first JDAMs were delivered in 1997, and underwent operational testing between 1998 and 1999.²⁸ JDAM kits are reported to have an accuracy to within 3 meters (approximately 10 feet).²⁹ The first operational use of a JDAM was during Operation Allied Freedom in Kosovo by a B-2 Spirit bomber. Since their development, JDAMs have been integrated with all U.S. fixed-wing strike platforms.

JDAMs have received several upgrades since their introduction into service. One of the major developments has been developing a laser guidance system in addition to receiving GPS

²⁵ U.S. Air Force, “Joint Direct Attack Munition GBU-31/32/38 Fact Sheet,” press release, June 18, 2003, <https://www.af.mil/About-Us/Fact-Sheets/Display/Article/104572/joint-direct-attack-munition-gbu-313238/>.

²⁶ IHS Janes “GBU-31/32/38 Joint Direct Attack Munition (JDAM),” June 18, 2019, at <https://janes.ihs.com/Janes/Display/jalw3667-jalw>.

²⁷ IHS Janes “GBU-31/32/38 Joint Direct Attack Munition (JDAM),” June 18, 2019, at <https://janes.ihs.com/Janes/Display/jalw3667-jalw>.

²⁸ According to the Air Force, approximately 450 JDAMs were dropped during the operational testing phase. See U.S. Air Force, “Joint Direct Attack Munition GBU-31/32/38 Fact Sheet,” press release, June 18, 2003, <https://www.af.mil/About-Us/Fact-Sheets/Display/Article/104572/joint-direct-attack-munition-gbu-313238/>.

²⁹ IHS Janes “GBU-31/32/38 Joint Direct Attack Munition (JDAM),” June 18, 2019, at <https://janes.ihs.com/Janes/Display/jalw3667-jalw>.

guidance. Adding laser guidance enables JDAMs to strike both moving and fixed targets. In February 2020, Boeing announced its intention to develop a “powered” JDAM to provide a low-cost alternative to cruise missiles.³⁰ According to *Air Force Magazine*, this new JDAM would use a 500-pound bomb, and would be the size of a 2,000-pound bomb. Boeing has not stated a unit cost for this new development.

Figure 7. GBU-31/32 Joint Direct Attack Munitions (JDAM)



Source: <https://www.nationalmuseum.af.mil/Visit/Museum-Exhibits/Fact-Sheets/Display/Article/197589/gbu-3132-joint-direct-attack-munitions-jdam/>.

Note: The GBU-31/32 JDAM on display in the Cold War Gallery at the National Museum of the U.S. Air Force (U.S. Air Force photo).

DOD has procured more than 371,000 JDAM kits since 1998, and it plans to procure an additional 75,000 between FY2020 and FY2024.³¹ According to IHS Janes, the Air Force originally projected procuring 270,000 JDAM kits. Production peaked at 30,000 kits prior to 2007 before declining until 2015. Increased operational use in Iraq and Syria, in particular, resulted in a reduction in JDAM stockpiles, leading to increased procurement from FY2016 through FY2020. **Table 1** outlines the FY2020 request, along with the programmed force between FY2021 through FY2024. The DOD projects to reduce JDAM procurement in the future years defense program (FYDP); the current programmed force for FY2021 reduces procurement from more than 40,000 tailkits in FY2020 to approximately 10,000 tailkits in FY2021 and ends the FYDP with approximately 3,700 tailkits in FY2024. In addition to U.S. military use, JDAMs have been exported to 26 countries, including Australia, Bahrain, Denmark, Finland, Israel, Italy, Japan, Kuwait, Pakistan, Saudi Arabia, Singapore, South Korea, Taiwan, Turkey, and the United Arab Emirates.³²

³⁰ Tobias Naegele, “Powered JDAM: Boeing’s New Alternative to Cruise Missiles,” *Air Force Magazine*, February 28, 2020, <https://www.airforcemag.com/power-jdam-boeings-new-alternative-to-cruise-missiles/>.

³¹ See Department of Defense Budget FY2000-2020 P-1 Procurement budget requests, at <https://comptroller.defense.gov/Budget-Materials/>.

³² IHS Janes “GBU-31/32/38 Joint Direct Attack Munition (JDAM),” June 18, 2019, at <https://janes.ihs.com/Janes/Display/jalw3667-jalw>.

Table 1. JDAM Requested and Programmed Procurement in the FYDP

	FY2020	FY2021 ^a	FY2022 ^b	FY2023 ^b	FY2024 ^b	FY2025 ^b	Grand Total
Cost (\$millions)	\$1,039.47	\$524.87	\$349.99	\$321.44	\$163.25	\$186.71	\$2,585.73
Quantity	28,388	20,338	8,675	9,206	3,878	3,878	74,363

Source: U.S. Air Force FY2021 Procurement of Ammunition Line Item 353620 Joint Direct Attack Munition, and U.S. Navy FY2021 Procurement of Ammunition Line Item 0148 JT Direct Attack Munition (JDAM).

- a. Denotes the Administration's request.
- b. Denotes programmed funding and quantities.

Figure 8. JDAM Tail Kits



Source: <https://www.hill.af.mil/News/Article-Display/Article/909505/munitions-airmen-key-players-during-combat-exercises-at-hill-afb/>.

Notes: "Airmen from the 325th Maintenance Squadron, Tyndall Air Force Base, FL., lift a GBU-32 bomb tail section onto the primary bomb body at Hill AFB, UT. The bombs being assembled were later dropped by aircraft participating in exercise Combat Hammer at Hill AFB and the Utah Test and Training Range." (U.S. Air Force photo by Paul Holcomb.)

Small Diameter Bomb (SDB) and Small Diameter Bomb II

The Small Diameter Bomb, designated as GBU-39 (**Figure 9**), is a 250-pound guided bomb. The SDB can use both GPS and laser guidance, enabling it to strike both fixed and moving targets.³³ In 1997, responding to improvements in accuracy due to GPS, the Air Force stated a need to develop a smaller bomb to reduce collateral damage. The SDB reached initial operating capability

³³ U.S. Air Force, "GBU-39B Small Diameter Bomb Weapon System Fact Sheet," press release, August 28, 2006, <https://www.af.mil/About-Us/Fact-Sheets/Display/Article/104573/gbu-39b-small-diameter-bomb-weapon-system/>.

in 2006.³⁴ According to the Air Force, the SDB has a range of approximately 40 nautical miles.³⁵ The SDB was specifically designed around space constraints in both the F-22 Raptor and F-35 Lightning II aircraft to enable these fighter aircraft to carry SDBs internally, while protecting their low observable signature.³⁶

Figure 9. Small Diameter Bomb



Source: <https://www.jber.jb.mil/News/Articles/Article/592933/operational-f-22s-employ-small-diameter-bombs-during-wsep/>.

Notes: During a Combat Hammer exercise, Alaska F-22 Raptors became the first operational F-22 unit to drop GBU-39 small diameter bombs. Combat Hammer—a weapons system evaluation program sponsored by the 86th Fighter Weapons Squadron—provided an opportunity for an operational unit to employ the bombs in a realistic tactical training environment. (U.S. Air Force photo/Tech. Sgt. Dana Rosso.)

The Air Force developed a second small diameter bomb, the GBU-53 laser-guided smaller diameter bomb, or SDB II (see **Figure 10**).³⁷ The added laser guidance enables the SDB II to strike both fixed and moving targets. SDB II uses Link 16 and ultra-high frequency datalinks, along with infrared guidance, to provide course corrections.³⁸ Development for the SDB II began in 2005, and the Air Force declared initial operating capability in 2019.³⁹ The U.S. exports SDB II to Australia and South Korea as of 2019.⁴⁰

³⁴ U.S. Air Force, “GBU-39B Small Diameter Bomb Weapon System Fact Sheet,” press release, August 28, 2006, <https://www.af.mil/About-Us/Fact-Sheets/Display/Article/104573/gbu-39b-small-diameter-bomb-weapon-system/>.

³⁵ U.S. Air Force, “GBU-39B Small Diameter Bomb Weapon System Fact Sheet,” press release, August 28, 2006, <https://www.af.mil/About-Us/Fact-Sheets/Display/Article/104573/gbu-39b-small-diameter-bomb-weapon-system/>.

³⁶ IHS Janes “GBU-39/B Small Diameter Bomb (SDB I), GBU-39B/B Laser SDB (LSDB), June 7, 2019, at <https://janes.ihs.com/Janes/Display/jalw9077-jalw>.

³⁷ The SDB II is a separate procurement line item in both budget justifications and in Congressional authorization and appropriations.

³⁸ IHS Janes “StormBreaker bomb (GBU-53/B SDB II),” July 8, 2019, at <https://janes.ihs.com/Janes/Display/jalwa099-jalw>.

³⁹ IHS Janes “StormBreaker bomb (GBU-53/B SDB II),” July 8, 2019, at <https://janes.ihs.com/Janes/Display/jalwa099-jalw>.

⁴⁰ IHS Janes “StormBreaker bomb (GBU-53/B SDB II),” July 8, 2019, at <https://janes.ihs.com/Janes/Display/jalwa099-jalw>.

Figure 10. Model of a GBU-53 Small Diameter Bomb II

Source: <https://janes.ihs.com/Janes/Display/jalwa099-jalw>.

The Air Force procures SDBs as of 2019. From FY2005 through FY2019, the Air Force purchased more than 28,000 SDBs for more than \$1.7 billion.⁴¹ Both the Air Force and the Navy requested more than 7,000 SDBs in FY2020 (the second-largest procurement on the line) for \$275 million, and plan to procure an additional 8,400 SDBs from FY2021 through FY2024.⁴² In addition both services are procuring SDB IIs. Procurement of the SDB II began in FY2018 with 80 bombs, increasing to 1,200 bombs in FY2019. DOD requested 1,900 bombs in FY2020 for approximately \$331 million, and it plans to purchase more than 10,500 SDB IIs from FY2021 through FY2024 for \$1.6 billion (see **Table 2**).⁴³

Table 2. Small Diameter Bomb and Small Diameter Bomb II Requested and Programmed Procurement in the FYDP

	FY2020	FY2021 ^a	FY2022 ^b	FY2023 ^b	FY2024 ^b	FY2025 ^b	Total
SDB Cost (\$millions)	\$273.29	\$95.83	\$45.48	\$45.47	\$91.41	\$93.05	\$644.53
SDB Quantity	7,078	2,462	1,158	1,180	2,435	2,435	16,748
SDB II Cost (\$millions)	\$291.73	\$352.14	\$388.42	\$404.04	\$347.41	\$309.10	\$2,092.84
SDB II Quantity	1,687	1,490	1,749	1,775	1,662	1,376	9,739

⁴¹ See Department of Defense Budget FY2000-2020 P-1 Procurement budget requests, at <https://comptroller.defense.gov/Budget-Materials/>.

⁴² U.S. Air Force FY2020 Procurement of Missiles Line Item SDB000 Small Diameter, at https://apps.dtic.mil/procurement/Y2020/AirForce/stamped/U_P40_SDB000_BSA-2_BA-2_APP-3020F_PB_2020.pdf.

⁴³ U.S. Air Force FY2020 Procurement of Missiles Line Item SDB0032 Small Diameter Bomb II, at https://apps.dtic.mil/procurement/Y2020/AirForce/stamped/U_P40_SDB002_BSA-2_BA-2_APP-3020F_PB_2020.pdf, and U.S. Navy FY2020 Weapons Procurement Line Item 2238 Small Diameter Bomb II (SDB II), at https://apps.dtic.mil/procurement/Y2020/Navy/stamped/U_P40_2238_BSA-2_BA-2_APP-1507N_PB_2020.pdf.

Source: U.S. Air Force FY2021 Procurement of Missiles Line Item SDB000 Small Diameter Bomb, U.S. Air Force FY2021 Procurement of Missiles Line Item SDB0032 Small Diameter Bomb II, and U.S. Navy FY2021 Weapons Procurement Line Item 2238 Small Diameter Bomb II (SDB II).

- a. Denotes the Administration's request.
- b. Denotes programmed funding and quantities.

AGM-114 Hellfire Missile

In the early 1970s, the Army developed a requirement for an anti-tank missile, which resulted in the AGM-114 Hellfire (see **Figure 11**).⁴⁴ The first Hellfire was introduced into service in 1982 on the Army's AH-64 Apache, using laser guidance to target tanks, bunkers, and structures.⁴⁵ Hellfire missiles have a maximum effective range of 4.3 nautical miles. By the mid-1980s, the Marine Corps had introduced Hellfire missiles to its attack helicopter fleet. Hellfire missiles have received continual upgrades over the past decades, including integrating infrared sensors, warheads to target small boats, and integration with the Apache's Longbow radar.⁴⁶ During the late 1990s and early 2000s, Hellfire missiles were introduced to the MQ-1 Predator, and later to the MQ-9 Reaper, enabling unmanned aerial vehicles to provide a strike capability.⁴⁷

Hellfire missiles have become a preferred munition for operations in the Middle East, particularly with increased utilization of unmanned aircraft like MQ-1s and MQ-9s. Hellfire missiles have been exported to a number of countries, including Australia, Bahrain, Egypt, India, Iraq, South Korea, Kuwait, Qatar, Saudi Arabia, Taiwan, Turkey, United Arab Emirates, and the United Kingdom.⁴⁸

The Army and the Marine Corps identified the need to replace the Hellfire missile. During the mid-2000s, the two services started a new development project called the Joint Air-to-Ground Missile (JAGM), which entered testing in 2012. Both services plan to replace the Hellfire with the JAGM; however, it is unclear when they plan to make the transition.


⁴⁴ IHS Janes "AGM-114 Hellfire and Longbow Hellfire," June 21, 2019, at <https://janes.ihs.com/Janes/Display/jalw3064-jalw>.

⁴⁵ IHS Janes "AGM-114 Hellfire and Longbow Hellfire," June 21, 2019, at <https://janes.ihs.com/Janes/Display/jalw3064-jalw>.

⁴⁶ IHS Janes "AGM-114 Hellfire and Longbow Hellfire," June 21, 2019, at <https://janes.ihs.com/Janes/Display/jalw3064-jalw>.

⁴⁷ U.S. Air Force, "MQ-1B Predator Fact Sheet," September 23, 2015, at <https://www.af.mil/About-Us/Fact-Sheets/Display/Article/104469/mq-1b-predator/>.

⁴⁸ IHS Janes "AGM-114 Hellfire and Longbow Hellfire," June 21, 2019, at <https://janes.ihs.com/Janes/Display/jalw3064-jalw>.

Figure 11. AGM-114 Hellfire

Source: https://commons.wikimedia.org/wiki/File:Lockheed_Martin_Longbow_Hellfire.jpg.

Note: This image depicts an “exploded” view, depicting the internal components of the missile.

All three military departments procure Hellfire missiles. From 1998 through 2018, DOD procured more than 71,500 missiles at a cost of \$7.2 billion.⁴⁹ Congress appropriated nearly \$484 million for approximately 6,000 missiles in FY2019. For FY2020, DOD requested approximately \$730 million for 9,000 Hellfire missiles, and it plans to purchase 13,100 missiles at a cost of \$1.2 billion between FY2021 and FY2024 (**Table 3**).⁵⁰ In its FY2020 recent budget request, DOD states that it is requesting to procure the maximum production of Hellfire missiles.⁵¹

Table 3. AGM-114 Hellfire Missile Requested and Programmed Procurement in the FYDP

	FY2020	FY2021 ^a	FY2022 ^b	FY2023 ^b	FY2024 ^b	FY2025 ^b	Total
Cost (\$millions)	\$726.71	\$516.61	\$196.74	\$233.44	\$188.21	\$41.82	\$1,903.52
Quantity	8,790	8,150	1,795	2,064	1,479	113	22,391

Source: U.S. Army FY2021 Missiles Procurement Line Item 1338C70000 Hellfire Sys Summary; U.S. Air Force FY2021 Missile Procurement Line Item PRDTA2 Predator Hellfire Missile; and U.S. Navy FY2021 Weapons Procurement Line Item 2254 Hellfire.

⁴⁹ See Department of Defense Budget FY2000-2020 P-1 Procurement budget requests, at <https://comptroller.defense.gov/Budget-Materials/>.

⁵⁰ U.S. Army FY2020 Missiles Procurement Line Item 1338C70000 Hellfire Sys Summary, at https://apps.dtic.mil/procurement/Y2020/Army/stamped/U_P40_1338C70000_BSA-20_BA-2_APP-2032A_PB_2020.pdf, U.S. Air Force FY2020 Missile Procurement Line Item PRDTA2 Predator Hellfire Missile, at https://apps.dtic.mil/procurement/Y2020/AirForce/stamped/U_P40_PRDTA2_BSA-2_BA-2_APP-3020F_PB_2020.pdf, and U.S. Navy FY2020 Weapons Procurement Line Item 2254 Hellfire, at https://apps.dtic.mil/procurement/Y2020/Navy/stamped/U_P40_2254_BSA-2_BA-2_APP-1507N_PB_2020.pdf.

⁵¹ Department of Defense, “FY2020 Program Acquisition Costs by Weapons System,” at https://comptroller.defense.gov/Portals/45/Documents/defbudget/fy2020/fy2020_Weapons.pdf.

- a. Denotes the Administration's request.
- b. Denotes programmed funding and quantities.

AGM-169 Joint Air-to-Ground Missile (JAGM)

The Joint Air-to-Ground Missile is designed to replace the Hellfire, TOW, and Maverick missiles. JAGM uses a new warhead/seeker paired with an existing AGM-114R rocket motor—which is the latest model—to provide improved target acquisition and discrimination (see **Figure 12**).⁵² The JAGM has a maximum effective range of 8.6 nautical miles when launched from a helicopter and 15.1 nautical miles when launched from fixed-wing aircraft.

JAGM underwent testing starting in 2010, and the missile entered initial operating capability in 2019, having been successfully integrated on the AH-64E Apache and AH-1Z Super Cobra attack helicopters. JAGM is expected to be integrated on other platforms as well, including the FA-18E/F Super Hornet, MQ-1C Grey Eagle, MH-60M Defensive Air Penetrator, MH-60S Seahawk, F-35 Lightning II, and P-8 Poseidon.⁵³ In addition, the Air Force has begun procuring JAGMs but has not announced publicly what platforms will employ the missile.

Figure 12. Diagram of an AGM-169 JAGM



Source: <https://janes.ihs.com/Janes/Display/jalw9220-jalw>.

Note: The JAGM's design integrates a new seeker onto the AGM-114R Hellfire II missile body (Lockheed Martin).

JAGM entered low-rate initial production in FY2017.⁵⁴ All three services are procuring JAGM, though the Air Force is requesting only 60 missiles in FY2020, with no projections of additional procurement.⁵⁵ DOD requested more than \$339 million and 1,000 missiles for FY2020, and it projects procuring approximately 4,600 additional missiles through FY2024 for about \$1.5 billion (see **Table 4**).

⁵² IHS Janes "Joint Air-to-Ground Missile (JAGM)," April 11, 2019, at <https://janes.ihs.com/Janes/Display/jalw9220-jalw>.

⁵³ IHS Janes "Joint Air-to-Ground Missile (JAGM)," April 11, 2019, at <https://janes.ihs.com/Janes/Display/jalw9220-jalw>.

⁵⁴ IHS Janes "Joint Air-to-Ground Missile (JAGM)," April 11, 2019, at <https://janes.ihs.com/Janes/Display/jalw9220-jalw>.

⁵⁵ U.S. Air Force FY2020 Missile Procurement Line Item JAGM00 Joint Air-to-Ground Munition, at https://apps.dtic.mil/procurement/Y2020/AirForce/stamped/U_P40_JAGM00_BSA-2_BA-2_APP-3020F_PB_2020.pdf.

Table 4. AGM-169 JAGM Requested and Programmed Procurement in the FYDP

	FY2020	FY2021 ^a	FY2022 ^b	FY2023 ^b	FY2024 ^b	FY2025 ^b	Total
Cost (\$millions)	\$285.02	\$262.78	\$215.87	\$289.57	\$286.32	\$285.40	\$1,624.96
Quantity	854	860	467	914	838	838	4,771

Source: U.S. Army FY2021 Missiles Procurement Line Item 2605C70302 Joint Air-to-Ground MSLS (JAGM); U.S. Air Force FY2021 Missile Procurement Line Item JAGM00 Joint Air-to-Ground Munition; and U.S. Navy FY2021 Weapons Procurement Line Item 2248 Joint Air Ground Missile (JAGM).

a. Denotes the Administration's request.

b. Denotes programmed funding and quantities.

AGM-158A/B Joint Air-to-Surface Strike Missile (JASSM) and AGM-158C Long-Range Anti-Ship Missile (LRASM)

The Joint Air-to-Surface Strike Missile was conceived in the mid-1990s as a stealthy cruise missile designed to strike targets in heavily defended airspace.⁵⁶ The JASSM is a 14-foot-long, 2,250-pound missile that can be carried internally on B-1B Lancer and B-52 Stratofortress aircraft and carried externally on a number of tactical fighters, including the F-16 Falcon, F-15E Strike Eagle, F/A-18 Hornet, F/A-18E/F Super Hornet, and F-35 Lightning II (see **Figure 13**).⁵⁷ The AGM-158A JASSM has a stated range of more than 200 nautical miles.⁵⁸ Initial operating capability was declared in 2005 (see **Figure 14**). AGM-158As have been exported to Australia, Finland, and Poland.⁵⁹

In 2004, the Air Force decided that it required additional range on the JASSM and developed an extended range version, the AGM-158B JASSM-ER.⁶⁰ The JASSM-ER uses the same body as the previous version with an improved infrared seeker, a two-way datalink, and enhanced anti-jam GPS receiver.⁶¹ The range of the JASSM-ER increased from more than 200 nautical miles to 500 nautical miles.⁶² This munition reached initial operating capability in 2014 on the B-1B Lancer. It reached full operating capability in 2018 with integration onto the F-15E Strike Eagle, and it is in full-rate production.⁶³ The Air Force originally planned to procure 2,866 JASSMs and JASSM-ERs, but it has since changed the requirement to 7,200 missiles;⁶⁴ as of 2019 the Air Force has

⁵⁶ U.S. Air Force, "JASSM - The Air Force's Next Generation Cruise Missile," press release, March 6, 2008, <https://www.afmc.af.mil/News/Article-Display/Article/155587/jassm-the-air-forces-next-generation-cruise-missile/>.

⁵⁷ IHS Janes "AGM-158A JASSM and AGM-158B JASSM-ER," July 23, 2019, at <https://janes.ihs.com/Janes/Display/jalw3784-jalw>.

⁵⁸ U.S. Air Force, "JASSM - The Air Force's Next Generation Cruise Missile," press release, March 6, 2008, <https://www.afmc.af.mil/News/Article-Display/Article/155587/jassm-the-air-forces-next-generation-cruise-missile/>.

⁵⁹ IHS Janes "AGM-158A JASSM and AGM-158B JASSM-ER," July 23, 2019, at <https://janes.ihs.com/Janes/Display/jalw3784-jalw>.

⁶⁰ IHS Janes "AGM-158A JASSM and AGM-158B JASSM-ER," July 23, 2019, at <https://janes.ihs.com/Janes/Display/jalw3784-jalw>.

⁶¹ IHS Janes "AGM-158A JASSM and AGM-158B JASSM-ER," July 23, 2019, at <https://janes.ihs.com/Janes/Display/jalw3784-jalw>.

⁶² U.S. Air Force, "JASSM - The Air Force's Next Generation Cruise Missile," press release, March 6, 2008, <https://www.afmc.af.mil/News/Article-Display/Article/155587/jassm-the-air-forces-next-generation-cruise-missile/>.

⁶³ IHS Janes "AGM-158A JASSM and AGM-158B JASSM-ER," July 23, 2019, at <https://janes.ihs.com/Janes/Display/jalw3784-jalw>.

⁶⁴ Department of Defense, "Comprehensive Selected Acquisition Reports for the Annual 2018 Reporting Requirements

procured more than 4,000 JASSMs. Japan has expressed interest in procuring JASSM-ERs, and Poland was approved to receive 70 missiles in 2016.⁶⁵ The Air Force announced plans in September 2019 to increase JASSM production to a maximum rate of 550 missiles per year.⁶⁶ The Service intends to grow the total JASSM inventory to approximately 10,000 missiles. In February 2020, the Air Force announced an \$818 million contract to produce the latest version of the JASSM-Extreme Range Missile. According to Inside Defense, this new contract will produce 790 JASSM-ER missiles over two production lots.⁶⁷ The new production contract includes 40 JASSM missiles to support foreign military sales; however, it is unclear which country will receive these missiles.

The Long Range Anti-Ship Missile (LRASM) was conceived by the Defense Advanced Research Projects Agency (DARPA) as a concept to use a JASSM body to replace the AGM-88 Harpoon.⁶⁸ Flight testing for LRASM began in 2012 on board a B-1B, and the missile was tested on an F/A-18E/F Super Hornet. LRASM uses a combination of passive radio-frequency sensors, and electro-optical/infrared seekers for terminal guidance.⁶⁹ Japan has expressed interest in procuring the LRASM. In September 2019, the Air Force announced its intent to procure up to 410 LRASM missiles, changing its plan from an original estimate of 110 missiles.⁷⁰

as Updated by the President's Fiscal Year 2020 Budget," press release, August 1, 2019, [https://media.defense.gov/2019/Aug/01/2002165676/-1/-1/1/DEPARTMENT-OF-DEFENSE-SELECTED-ACQUISITION-REPORTS-\(SARS\)-DECEMBER-2018.PDF](https://media.defense.gov/2019/Aug/01/2002165676/-1/-1/1/DEPARTMENT-OF-DEFENSE-SELECTED-ACQUISITION-REPORTS-(SARS)-DECEMBER-2018.PDF).

⁶⁵ IHS Janes "AGM-158A JASSM and AGM-158B JASSM-ER," July 23, 2019, at <https://janes.ihs.com/Janes/Display/jalw3784-jalw>.

⁶⁶ Sara Sirota, "Air Force reveals plans to grow stockpile of JASSM, LRASM missiles," *Inside Defense*, September 27, 2019, <https://insidedefense.com/daily-news/air-force-reveals-plans-grow-stockpile-jassm-lrasm-missiles>.

⁶⁷ Sara Sirota, "Air Force, Lockheed Martin finalize \$818 million JASSM-ER contract," *Inside Defense*, April 1, 2020, <https://insidedefense.com/insider/air-force-lockheed-martin-finalize-818-million-jassm-er-contract>.

⁶⁸ IHS Janes "AGM-158C Long-Range Anti-Ship Missile (LRASM)," July 8, 2019, at <https://janes.ihs.com/Janes/Display/jalwa137-jalw>.

⁶⁹ IHS Janes "AGM-158C Long-Range Anti-Ship Missile (LRASM)," July 8, 2019, at <https://janes.ihs.com/Janes/Display/jalwa137-jalw>.

⁷⁰ Sara Sirota, "Air Force reveals plans to grow stockpile of JASSM, LRASM missiles," *Inside Defense*, September 27, 2019, <https://insidedefense.com/daily-news/air-force-reveals-plans-grow-stockpile-jassm-lrasm-missiles>.

Figure 13. AGM-158 Attached to an F/A-18D Hornet



Source: [https://commons.wikimedia.org/wiki/File:F-18D_Hornet_\(HN-466\)Tour_de_Sky_2014-08-09_06_JDAM_AGM-154.JPG](https://commons.wikimedia.org/wiki/File:F-18D_Hornet_(HN-466)Tour_de_Sky_2014-08-09_06_JDAM_AGM-154.JPG).

Note: JDAM precision bomb and AGM-154C Joint Standoff Weapon glide bomb under the left wing of Finnish air force F-18D Hornet fighter (HN-466) on ground display at Oulu Airport at Tour de Sky 2014 air show.

Figure 14. JASSM in Flight



Source: <https://janes.ihs.com/Janes/Display/jalw3784-jalw>.

Note: A JASSM hit its target during 2009 Lot 7 reliability trials (Lockheed Martin).

The JASSM-ER and the LRASM are produced in the same facility.⁷¹ According to budget documents, DOD states that JASSM and LRASM procurement in FY2020 is at maximum production rate. The Air Force and Navy are procuring JASSM-ER and LRASM as of 2019. In FY2020, DOD requested to procure 430 JASSM-ER missiles and an additional 48 LRASMs (see **Table 5**). In September 2019, the Air Force announced plans to increased JASSM production to 500 missiles per year, with additional capacity to up produce 96 LRASMs.⁷² DOD projects reduced procurement quantities of JASSM-ER, while maintaining procurement quantities of LRASM through FY2024.

Table 5. JASSM and LRASM Requested and Programmed Procurement in the FYDP

	FY2020	FY2021 ^a	FY2022 ^b	FY2023 ^b	FY2024 ^b	FY2025 ^b	Total
JASSM Cost (\$millions)	\$483.43	\$505.95	\$750.65	\$758.29	\$758.40	\$761.89	\$4,018.60
JASSM Quantity	390	400	512	516	520	509	2,847
LRASM Cost (\$millions)	\$72.54	\$188.65	\$164.85	\$329.50	\$343.45	\$161.37	\$1,260.35
LRASM Quantity	17	53	48	92	100	46	356

Source: U.S. Air Force FY2021 Missile Procurement Line Item JASMO Joint Air-to-Surface Standoff Missile; U.S. Air Force FY2021 Missile Procurement Line Item LRASMO LRASM0; and U.S. Navy FY2021 Weapons Procurement Line Item 2291 LRASM.

a. Denotes the Administration's request.

b. Denotes programmed funding and quantities.

AGM-88E Advanced Anti-Radiation Guided Missile (AARGM)

The Advanced Anti-Radiation Guided Missile is designed to target enemy integrated air defenses, specifically guidance radars (see **Figure 15**). AARGM was conceived in 2001 to replace the High-Speed Anti-Radiation Missile (HARM). DOD identified several deficiencies in the HARM that limited its operational effectiveness during Operation Iraqi Freedom.⁷³ Thus, AARGM incorporated a new solid-propellant rocket motor that improved its range over the HARM, along with new guidance and seeker systems—using GPS inertial navigation for guidance and millimeter wave and W-band (higher than 40 GHz) sensors.⁷⁴

AARGM entered operational testing in 2010 and initial operational capability in 2012. AARGM has been integrated on the F/A-18C/D Hornet, F/A-18E/F Super Hornet, E/A-18G Growler, F-16C/D Falcon, and the F-35 Lightning II.

⁷¹ Department of Defense, "FY2020 Program Acquisition Costs by Weapons System," at https://comptroller.defense.gov/Portals/45/Documents/defbudget/fy2020/fy2020_Weapons.pdf.

⁷² Sara Sirota, "Air Force reveals plans to grow stockpile of JASSM, LRASM missiles," *Inside Defense*, September 27, 2019, at <https://insidedefense.com/daily-news/air-force-reveals-plans-grow-stockpile-jassm-lrasm-missiles>.

⁷³ IHS Janes "AGM-88E Advanced Anti-Radiation Guided Missile (AARGM)," July 31, 2019, at <https://janes.ihs.com/Janes/Display/jalw3723-jalw>.

⁷⁴ IHS Janes "AGM-88E Advanced Anti-Radiation Guided Missile (AARGM)," July 31, 2019, at <https://janes.ihs.com/Janes/Display/jalw3723-jalw>.

Figure 15. Model of an AGM-88E ARRG

Source: https://commons.wikimedia.org/wiki/File:AGM-88E_AARGM_mockup.jpg.

Both the Navy and the Air Force have procured the AARGM or its predecessor the HARM; however, neither service is procuring additional missiles as of FY2020.⁷⁵ The Navy, however, has requested \$183 million of procurement appropriations to modify its current stockpile of AARGMs. The Air Force has not requested appropriations to modify its stockpile of HARMs since FY2016.⁷⁶ **Table 6** describes the total DOD request for AARGM. AARGM has been exported to a number of countries, including Australia, Italy, Finland, Germany, and Poland.⁷⁷

Table 6. AARGM Requested and Programmed Procurement in the FYDP

	FY2020	FY2021 ^a	FY2022 ^b	FY2023 ^b	FY2024 ^b	FY2025 ^b	Total
Cost (\$millions)	\$183.74	\$147.57	\$128.22	\$198.92	\$237.40	\$270.72	\$1,166.56
AARGM Quantity	—	24	32	70	109	140	375

Source: U.S. Navy FY2021 Weapons Procurement Line Item 2327 HARM Mods.

- Denotes the Administration's request.
- Denotes programmed funding and quantities.

⁷⁵ Department of Defense, *Program Acquisition Cost by Weapon System*, Washington, DC, March 2019, p. 5-3, https://comptroller.defense.gov/Portals/45/Documents/defbudget/fy2020/fy2020_Weapons.pdf.

⁷⁶ See Department of Defense Budget FY2018 P-1 Procurement budget requests, at <https://comptroller.defense.gov/Budget-Materials/>.

⁷⁷ IHS Janes "AGM-88E Advanced Anti-Radiation Guided Missile (AARGM)," July 31, 2019, at <https://janes.ihs.com/Janes/Display/jalw3723-jalw>.

Ground-Launched Guided Munitions

Guided Multiple Launch Rocket System (GMLRS)

GMLRS (see **Figure 16**) is a GPS-guided 227-millimeter rocket that was jointly developed by the United States, France, Germany, Italy, and the United Kingdom.⁷⁸ Development began in 1999, and the U.S. military began procuring GMLRS in FY2003. GMLRS is capable of being launched from the M270 multiple launch rocket system (MLRS) and the M142 High Mobility Artillery Rocket System (HIMARS). GMLRS has a 200-pound unitary warhead and a maximum range of 70 kilometers.⁷⁹

Both the Army and the Marine Corps have procured GMLRS. Since 1998, DOD has spent nearly \$5.4 billion to procure more than 42,000 rockets.⁸⁰ DOD has requested more than \$1.2 billion for approximately 9,900 rockets in FY2020, and it plans to spend an additional \$4.3 billion for nearly 29,000 GMLRS between FY2021 and FY2024. In addition, GMLRS is being exported: Bahrain, United Arab Emirates, Poland, and Romania are procuring GMLRS, as are the development partners (France, Germany, Italy, and the United Kingdom).⁸¹ See **Table 7** for an overview of the current DOD request for GMLRS.

Figure 16. GMLRS Launching



Source: <https://www.lockheedmartin.com/en-us/products/guided-mlrs-unitary-rocket.html>.

⁷⁸ IHS Janes “227 mm MLRS/GMLRS rockets,” April 3, 2019, at https://janes.ihs.com/Janes/Display/jah_1074-jah_.

⁷⁹ IHS Janes “227 mm MLRS/GMLRS rockets,” April 3, 2019, at https://janes.ihs.com/Janes/Display/jah_1074-jah_.

⁸⁰ See Department of Defense Budget FY2000-2020 P-1 Procurement budget requests, at <https://comptroller.defense.gov/Budget-Materials/>.

⁸¹ IHS Janes “227 mm MLRS/GMLRS rockets,” April 3, 2019, at https://janes.ihs.com/Janes/Display/jah_1074-jah_.

Table 7. GMLRS Requested and Programmed Procurement in the FYDP

	FY2020	FY2021 ^a	FY2022 ^b	FY2023 ^b	FY2024 ^b	FY2025 ^b	Total
Cost (\$millions)	\$1,221.17	\$1,128.32	\$869.60	\$1,092.94	\$1,100.36	\$1,082.83	\$6,495.21
Quantity	8,523	7,360	5,876	7,267	6,957	6,592	42,575

Source: U.S. Army FY2021 Missile Procurement Line Item 6005C64400 Guided MLRS Rocket (GMLRS) and U.S. Navy FY2021 Procurement, Marine Corps Line Item 3025 Guided MLRS Rocket (GMLRS).

a. Denotes the Administration's request.

b. Denotes programmed funding and quantities.

Army Tactical Missile System (ATACMS)

ATACMS (see **Figure 17**) is a 610-millimeter rocket that can be launched from either the M270 MLRS (two rockets) or the M142 HIMARS (a single rocket). This rocket was originally developed in the 1980s and was later updated to provide GPS guidance.⁸² ATACMS underwent a second upgrade in 1991, which allowed ATACMS warheads to seek and attack armored targets.⁸³ Other upgrades have improved target discrimination and new penetrating warheads for hardened targets. In 2016, then-Secretary of Defense Ash Carter announced that the Strategic Capabilities Office had developed a new seeker that allowed the ATACMS rocket to target ships.⁸⁴ The Army has stated that it intends to retire the ATACMS and replace it with the new Precision Strike Missile.

Figure 17. ATACMS Long-Range Precision Tactical Missile System

Source: <https://www.lockheedmartin.com/content/dam/lockheed-martin/mfc/pc/army-tacticle-missile-system-block-ia-unitary-atacms/mfc-atacms-block-1a-unitary-pc.pdf>.

⁸² IHS Janes “610 mm Army Tactical Missile System rockets,” June 28, 2019, at https://janes.ihs.com/Janes/Display/jah_1090-jah_.

⁸³ IHS Janes “610 mm Army Tactical Missile System rockets,” June 28, 2019, at https://janes.ihs.com/Janes/Display/jah_1090-jah_.

⁸⁴ Sydney J. Freedberg Jr., “Carter, Roper Unveil Army’s New Ship-Killer Missile: ATACMS Upgrade,” *Breaking Defense*, October 28, 2016, at <https://breakingdefense.com/2016/10/army-atacms-missile-will-kill-ships-secdef-carter/>.

The Army is procuring ATACMS in FY2020, though this procurement will curtail as the Precision Strike Missile enters service. DOD requested to procure 240 missiles for \$340 million in FY2020;⁸⁵ it plans to procure 492 missiles for \$611 million between FY2021 and FY2024.

Table 8 provides an overview of the most recent request for ATACMS. Five hundred and six ATACMS have been exported to a number of countries, including the United Arab Emirates and Romania.⁸⁶

Table 8. ATACMS Requested and Programmed Procurement in the FYDP

	FY2020	FY2021 ^a	FY2022 ^b	FY2023 ^b	FY2024 ^b	FY2025 ^b	Total
Cost (\$millions)	\$300.78	\$-	\$-	\$-	\$-	\$-	\$300.78
Quantity	232	—	—	—	—	—	232

Source: U.S. Army FY2021 Missile Procurement Line Item 6472C98510 ARMY TACTICAL MSL SYS (ATACMS) – SYS SUS.

a. Denotes the Administration's request.

b. Denotes programmed funding and quantities.

Precision Strike Missile (PrSM)

The PrSM is a new development program intended to replace ATACMS. PrSM is designed to be launched from the M270 and the M142 HIMARS multiple rocket launcher system. The Army states that PrSM is designed to launch two missiles in a launcher pod compared to ATACMS single missile, has a range in excess of 400 kilometers, and has an anti-jam GPS antenna.⁸⁷ PrSM is in development and is planned to enter early operational service in FY2023. The Army has not stated when it intends to begin testing the PrSM. The Army states that although this missile might be sold to foreign militaries in the future, there are no purchase commitments from foreign governments as of 2019. The Army tested the PrSM at White Sands, NM, in its first flight test in December 2019.⁸⁸ In its second test in March 2019, the Army successfully tested the PrSMs short-range capabilities.

⁸⁵ U.S. Army Missile Procurement Line Item 6472C98510 ARMY TACTICAL MSL SYS (ATACMS) – SYS SUS, at https://apps.dtic.mil/procurement/Y2020/Army/stamped/U_P40_6472C98510_BSA-30_BA-2_APP-2032A_PB_2020.pdf

⁸⁶ IHS Janes “610 mm Army Tactical Missile System rockets,” June 28, 2019, at https://janes.ihs.com/Janes/Display/jah_1090-jah_.

⁸⁷ U.S. Army Acquisition Support Center “Precision Strike Missile Fact Sheet,” at <https://asc.army.mil/web/portfolio-item/ms-prsm/>.

⁸⁸ Sydney Freedberg Jr., “PRSM: Lockheed Long-Range Missile Passes Short-Range Stress Test,” *Breaking Defense*, March 19, 2020, <https://breakingdefense.com/2020/03/lockheed-long-range-missile-passes-short-range-stress-test/>.

Figure 18. Notional Design of PrSM

Source: <https://www.janes.com/article/83990/us-army-s-precision-strike-missile-moves-ahead-as-us-russia-inf-treaty-falters>.

Table 9. PrSM Requested and Programmed Procurement

	FY2020	FY2021 ^a	FY2022 ^b	FY2023 ^b	FY2024 ^b	FY2025 ^b	Total
Cost (\$millions)	\$49.94	\$168.42	\$210.06	\$335.09	\$309.91	\$49.94	\$1,073.41
Quantity	—	30	110	178	350	350	1,018

Source: U.S. Army FY2021 Missile Procurement Line Item 8540C29600 PRECISION STRIKE MISSILE (PRSM).

a. Denotes the Administration's request.

b. Denotes programmed funding and quantities.

Naval Precision-Guided Munitions

Tomahawk Cruise Missile

The Tomahawk cruise missile was originally developed during the early- to mid-1970s. It was designed to be launched by submarines and from surface combatants. Designed to fly at 570 miles per hour (Mach 0.74, or 74% of the speed of sound) for up to 870 nautical miles,⁸⁹ the Tomahawk has received a number of upgrades since it entered service. The Tomahawk Block IV is the current cruise missile in production and comes in two versions—one for surface ships and another for submarines (see **Figure 19**). Upgrades have included improvements to GPS guidance, satellite datalink communications, and propulsion.⁹⁰ The first operational use of the Tomahawk

⁸⁹ IHS Janes "Tomahawk/RGM/UGM-109A/B/C/D/E," September 2, 2019, at https://janes.ihs.com/Janes/Display/jnws0162-jnw_.

⁹⁰ IHS Janes "Tomahawk/RGM/UGM-109A/B/C/D/E," September 2, 2019, at <https://janes.ihs.com/Janes/Display/>

was during Operation Desert Storm, where the Navy launched 290 missiles from 12 submarines. Since then, IHS Janes reports that the Navy has used more than 1,600 missiles in Iraq, Bosnia, Serbia, Afghanistan, and Syria.⁹¹ The United Kingdom is the only export customer of the Tomahawk Block IV.

Figure 19. Tomahawk Block IV Cruise Missile



Source: <https://www.navy.mil/management/photodb/photos/021110-N-0000X-003.jpg>.

Notes: “A Tactical ‘Tomahawk’ Block IV cruise missile conducts a controlled flight test over the Naval Air Systems Command western test range complex in southern California. During the second such test flight, the missile successfully completed a vertical underwater launch, flew a fully guided 780-mile course, and impacted a designated target structure as planned.” (U.S. Navy photo.)

From FY1998 through FY2018, the Navy spent \$5.87 billion on 4,984 Tomahawk cruise missiles.⁹² The Navy has requested nearly \$387 million for 90 missiles in FY2020, and it projects to procure an additional 90 missiles for nearly \$374 million in FY2021, with no plans to procure additional missiles in FY2022-FY2024.⁹³ The Navy projects requesting \$819 million for additional procurement appropriations.⁹⁴ (See **Table 10** for the most recent Tomahawk request.)

jnws0162-jnw_.

⁹¹ IHS Janes “Tomahawk/RGM/UGM-109A/B/C/D/E,” September 2, 2019, at https://janes.ihs.com/Janes/Display/jnws0162-jnw_.

⁹² See Department of Defense Budget FY2000-2020 P-1 Procurement budget requests, at <https://comptroller.defense.gov/Budget-Materials/>.

⁹³ U.S. Navy FY2020 Weapons Procurement Line Item 2101 Tomahawk, at https://apps.dtic.mil/procurement/Y2020/Navy/stamped/U_P40_2101_BSA-1_BA-2_APP-1507N_PB_2020.pdf.

⁹⁴ U.S. Navy FY2020 Weapons Procurement Line Item 2101 Tomahawk, at https://apps.dtic.mil/procurement/Y2020/Navy/stamped/U_P40_2101_BSA-1_BA-2_APP-1507N_PB_2020.pdf.

Table 10. Tomahawk Missile Requested and Programmed Procurement in the FYDP

	FY2020	FY2021 ^a	FY2022 ^b	FY2023 ^b	FY2024 ^b	FY2025 ^b	Total
Cost (\$millions)	\$386.16	\$277.69	\$5.03	\$5.02	\$5.06	\$5.36	\$684.33
Quantity	90	155	—	—	—	—	245

Source: U.S. Navy FY2021 Weapons Procurement Line Item 2101 Tomahawk.

a. Denotes the Administration's request.

b. Denotes programmed funding and quantities.

Standard Missile-6 (SM-6)

The Standard Missile-6 was originally designed in 2004 as an anti-aircraft missile, derived from the Navy's SM-2 Block IV (see **Figure 20**).⁹⁵ Since its development, the SM-6 has been integrated into the Navy's Naval Integrated Fires-Counter Air (NIF-CA) program to strike enemy surface ships. The missile was designed to receive targeting information from AEGIS radars and has been upgraded to receive target information from the E-2D Advanced Hawkeye. In addition to anti-air and anti-surface missions, the SM-6 is also capable of performing anti-ballistic missile missions.⁹⁶ SM-6 entered low-rate initial production in FY2009 and full rate production in FY2013.⁹⁷

The SM-6 is funded under the Navy's procurement line item 2234 Standard Missile.⁹⁸ According to the latest Selected Acquisition Reports, DOD increased the requirement for SM-6 missiles from 1,800 to 2,331.⁹⁹ DOD requested \$488 million for 125 missiles in FY2020; it is projected that DOD will procure an additional 615 missiles between FY2021 and FY2024 at a cost of nearly \$2.9 billion.¹⁰⁰ **Table 11** provides an overview of the current DOD request for SM-6 missiles.

Table 11. SM-6 Requested and Programmed Procurement in the FYDP

	FY2020	FY2021 ^a	FY2022 ^b	FY2023 ^b	FY2024 ^b	FY2025 ^b	Total
Cost (\$millions)	\$488.31	\$539.83	\$625.14	\$600.76	\$905.19	\$840.14	\$3,999.37
Quantity	125	125	132	135	200	183	900

Source: U.S. Navy FY2021 Weapons Procurement Line Item 2234 Standard Missile.

⁹⁵ IHS Janes "Stand Missile-6 (SM-6)/Extended Range Active Missile (ERAM)," April 3, 2019, at https://janes.ihs.com/Janes/Display/jnw_0076-jnw_.

⁹⁶ Raytheon, "One missile, many missions: SM-6 Missile Gives Surface Forces More Power in More Places," press release, January 9, 2019, https://www.raytheon.com/news/feature/sm-6_anti-surface_warfare.

⁹⁷ U.S. Navy FY2014 Weapons Procurement Line Item 2234 Standard Missile, at https://apps.dtic.mil/procurement/Y2014/Navy/stamped/P40_2234_BSA-2_BA-2_APP-1507N_PB_2014.pdf.

⁹⁸ U.S. Navy FY2020 Weapons Procurement Line Item 2234 Standard Missile, at https://apps.dtic.mil/procurement/Y2020/Navy/stamped/U_P40_2234_BSA-2_BA-2_APP-1507N_PB_2020.pdf.

⁹⁹ Department of Defense, "Comprehensive Selected Acquisition Reports for the Annual 2018 Reporting Requirements as Updated by the President's Fiscal Year 2020 Budget," press release, August 1, 2019, [https://media.defense.gov/2019/Aug/01/2002165676/-1/-1/1/DEPARTMENT-OF-DEFENSE-SELECTED-ACQUISITION-REPORTS-\(SARS\)-DECEMBER-2018.PDF](https://media.defense.gov/2019/Aug/01/2002165676/-1/-1/1/DEPARTMENT-OF-DEFENSE-SELECTED-ACQUISITION-REPORTS-(SARS)-DECEMBER-2018.PDF).

¹⁰⁰ U.S. Navy FY2020 Weapons Procurement Line Item 2234 Standard Missile, at https://apps.dtic.mil/procurement/Y2020/Navy/stamped/U_P40_2234_BSA-2_BA-2_APP-1507N_PB_2020.pdf.

- a. Denotes the Administration's request.
- b. Denotes programmed funding and quantities.

Figure 20. SM-6 Launching from a Ship



Source: https://www.raytheon.com/news/feature/sm-6_anti-surface_warfare.

Naval Strike Missile (NSM)

The Naval Strike Missile was originally developed by the Norwegian company Kongsberg as a replacement for the Penguin anti-ship missile (see **Figure 21** and **Figure 22**).¹⁰¹ This missile is an anti-ship, low-observable cruise missile capable of flying close the surface of the ocean to avoid radar detection. IHS Janes states that “[t]he NSM airframe materials and missile shape are intended to minimise its infrared (IR) and radar signatures and radar cross section.”¹⁰² The NSM is designed to fly multiple flight profiles—different altitudes and speeds—with effective ranges of between 100 and 300 nautical miles at a cruise speed of up to 0.9 Mach. The Navy has integrated the NSM on its Littoral Combat Ship, which deployed into the Pacific region in September 2019.¹⁰³

The Navy began procuring the NSM in FY2019 under the Littoral Combat Ship Over-the-Horizon Missile procurement line (see **Table 12**). The Navy has requested \$38 million for 18 missiles, and it plans to spend approximately \$166 million for an additional 83 missile through

¹⁰¹ IHS Janes “Naval Strike Missile (NSM),” May, 21, 2019, at https://janes.ihs.com/Janes/Display/jnws0911-jnw_.

¹⁰² IHS Janes “Naval Strike Missile (NSM),” May, 21, 2019, at https://janes.ihs.com/Janes/Display/jnws0911-jnw_.

¹⁰³ David B. Larter, “US Navy deploys new ship-killer missile to China’s backyard,” *Defense News*, September 5, 2019, at <https://www.defensenews.com/naval/2019/09/06/the-us-navy-just-deployed-its-new-ship-killer-missile-to-chinas-backyard/>.

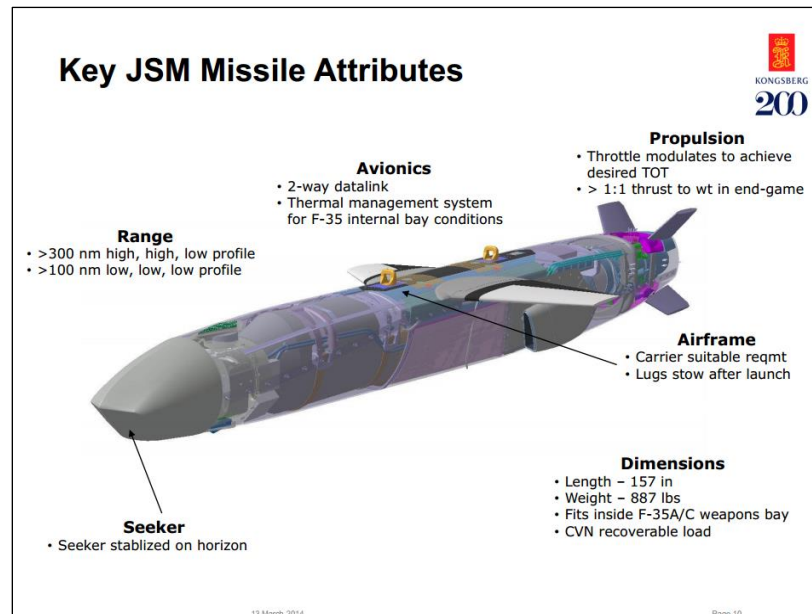
FY2024. According to its budget justification, the Navy does not have a specific requirement for the number of missiles it plans to procure.¹⁰⁴

Figure 21. Naval Strike Missile in Flight



Source: <https://www.kongsberg.com/news-and-media/news-archive/2019/raytheon-providing-us-marines-with-naval-strike-missile/>.

Figure 22. Illustration of Naval Strike Missile with Attributes



Source: <https://www.quora.com/Is-it-possible-to-have-a-stealthy-hypersonic-scramjet-or-does-the-geometry-of-the-air-intake-have-a-high-radar-cross-section.>

¹⁰⁴ U.S. Navy FY2020 Weapons Procurement Line Item 2292 LCS OTH Missile, at https://apps.dtic.mil/procurement/Y2020/Navy/stamped/U_P40_2292_BSA-2_BA-2_APP-1507N_PB_2020.pdf.

Table 12. Naval Strike Missile Requested and Programmed Procurement in the FYDP

	FY2020	FY2021 ^a	FY2022 ^b	FY2023 ^b	FY2024 ^b	FY2025 ^b	Total
Cost (\$millions)	\$38.14	\$32.91	\$60.12	\$74.30	\$80.77	\$79.78	\$366.01
Quantity	18	15	34	44	48	48	207

Source: U.S. Navy FY2021 Weapons Procurement Line Item 2292 LCS OTH Missile.

a. Denotes the Administration's request.

b. Denotes programmed funding and quantities.

Potential Issues for Congress

- Planned procurement quantities and stockpile assessment.** One potential issue for Congress is whether DOD's desired quantities of standoff munitions are appropriate. Current operations have demonstrated a large demand for all types of PGMs. A potential high-intensity conflict would potentially require large stockpiles of all types of weapons.¹⁰⁵ Several of these types of munitions—particularly JASSM, LRASM, and AARGM—are being procured in relatively small quantities, given their potential use rates in a high-intensity conflict scenario, along with the time it would take for replacement spent munitions once initial inventories are exhausted. A related issue is whether DOD has adequately assessed the sufficiency of existing and planned PGM stockpiles, particularly in light of recent use rates for such weapons. Congress has from time to time required DOD to assess munitions requirements, as well as to report on combatant command munitions requirements. More recently, Congress required DOD to provide an annual report on the munitions inventory, along with an unconstrained assessment of munitions requirements.¹⁰⁶
- Defense industrial base production capacity.** Another potential issue for Congress concerns the defense industrial base's capacity for building PGMs, particularly for meeting increased demands for such weapons during an extended-duration, high-intensity conflict. The question is part of a larger issue of whether various parts of the U.S. defense industrial base are adequate, in an era of renewed great power competition, to meet potential wartime mobilization demands.¹⁰⁷
- Supply chain security.** Another potential issue for Congress concerns supply chain security, meaning whether U.S. PGMs incorporate components, materials, or software of foreign origin. Supply chain security could affect wartime reliability of these weapons as well as the ability of the U.S. industrial base to

¹⁰⁵ Gary Roughead, Eric Edelman, et al., *Providing for the Common Defense*, National Defense Strategy Commission, The Assessment and Recommendations of the National Defense Strategy Commission, 2018, <https://www.usip.org/sites/default/files/2018-11/providing-for-the-common-defense.pdf>.

¹⁰⁶ See P.L. 115-232 §1061 and §1067.

¹⁰⁷ For more information, see CRS Report R43838, *Renewed Great Power Competition: Implications for Defense—Issues for Congress*, by Ronald O'Rourke.

build replacement PGMs in a timely manner during an extended-duration, high-intensity conflict.

- **Development timelines.** Congress may be concerned about the development timeline of PGMs compared with development timelines of adversary A2/AD capabilities. China and Russia have developed sophisticated systems over the past 10 years, while DOD has developed relatively few systems. Some analysts argue that these systems can exceed DOD munitions capabilities (such as range and speed).¹⁰⁸ Can and, if so, should DOD develop new systems and at a pace that can match or exceed that of Chinese or Russian weapons systems?
- **Affordability and cost-effectiveness.** Congress may also be concerned about the affordability of DOD's plans for procuring various PGMs in large numbers, and the cost-effectiveness of PGMs relative to other potential means of accomplishing certain DOD missions, particularly in a context of finite DOD resources and competing DOD program priorities. Another aspect of cost-effectiveness concerns the cost of the weapon compared to the cost of a target. For instance, in 2017 a U.S. ally used a \$3 million Patriot missile to engage a \$300 quadcopter drone.¹⁰⁹
- **Emerging factors that may affect PGM programs.** Another potential issue for Congress is how DOD's programs for developing and procuring PGMs might be affected by emerging factors such as
 - the U.S. withdrawal from the Intermediate Nuclear Force (INF) treaty;¹¹⁰
 - new U.S. military operational concepts for countering Chinese A2/AD forces in the Indo-Pacific region, such as the Army's new Multi-Domain Operations (MDO) operational concept and the Marine Corps' new Expeditionary Advanced Base Operations (EABO) concept, both of which possibly feature the potential use of such weapons from island locations in the Pacific as a way of countering China's A2/AD forces; and
 - emerging technologies such as hypersonics and artificial intelligence (AI).¹¹¹

¹⁰⁸ Gary Roughead, Eric Edelman, et al., *Providing for the Common Defense*, National Defense Strategy Commission, The Assessment and Recommendations of the National Defense Strategy Commission, 2018, <https://www.usip.org/sites/default/files/2018-11/providing-for-the-common-defense.pdf>.

¹⁰⁹ Chris Baraniuk, "Small drone 'shot with Patriot missile,'" *BBC*, March 15, 2017, at <https://www.bbc.com/news/technology-39277940>.

¹¹⁰ For more information on the INF treaty and its implications for U.S. policy, see CRS Report R43832, *Russian Compliance with the Intermediate Range Nuclear Forces (INF) Treaty: Background and Issues for Congress*, by Amy F. Woolf.

¹¹¹ For more information on each of these technologies, see CRS Report R45811, *Hypersonic Weapons: Background and Issues for Congress*, by Kelley M. Saylor, and CRS Report R45178, *Artificial Intelligence and National Security*, by Kelley M. Saylor.

Appendix A. Prior Year Procurement by Service

Table A-1. PGM Procurement Cost and Quantities, by Service (FY1998-FY2009)

Service		FY1998	FY1999	FY2000	FY2001	FY2002	FY2003	FY2004	FY2005	FY2006	FY2007	FY2008	FY2009
Army	Nominal Cost (\$m)	\$330.40	\$398.90	\$384.70	\$377.80	\$273.30	\$449.20	\$189.30	\$377.80	\$304.70	\$201.30	\$601.08	\$562.33
	Constant Cost (\$m FY2020)	\$489.34	\$582.93	\$554.16	\$535.58	\$380.80	\$612.57	\$251.80	\$490.33	\$386.28	\$250.22	\$735.72	\$678.65
	Quantity	1,209	2,096	2,310	2,300	2,224	978	846	1,110	1,082	943	5,004	5,597
Air Force	Nominal Cost (\$m)	\$48.60	\$79.50	\$189.20	\$203.70	\$343.70	\$543.70	\$540.00	\$717.00	\$413.40	\$609.40	\$438.81	\$551.44
	Constant Cost (\$m FY2020)	\$71.98	\$116.18	\$272.54	\$288.77	\$478.89	\$741.44	\$718.28	\$930.56	\$524.09	\$757.49	\$537.09	\$665.51
	Quantity	1,655	3,778	8,436	8,904	14,468	23,577	20,584	23,633	9,248	11,301	6,588	10,048
Navy	Nominal Cost (\$m)	\$71.20	\$538.60	\$148.20	\$182.10	\$405.40	\$798.80	\$674.20	\$491.10	\$547.70	\$600.70	\$606.56	\$447.86
	Constant Cost (\$m FY2020)	\$105.45	\$787.08	\$213.48	\$258.15	\$564.86	\$1,089.32	\$896.78	\$637.38	\$694.35	\$746.67	\$742.42	\$540.50
	Quantity	547	1,475	2,153	2,625	14,608	12,750	12,893	7,928	4,830	4,790	2,899	1,752

Source: Department of Defense Budget FY2000-2020 P-I Procurement budget requests, at <https://comptroller.defense.gov/Budget-Materials/>, Department of Defense National Defense Budget Estimate for FY2020 pp. 58-59, at https://comptroller.defense.gov/Portals/45/Documents/defbudget/fy2020/FY20_Green_Book.pdf, Air Force FY2020 Missile procurement budget justifications; Army FY2020 Missile procurement budget justifications; Navy FY2020 Weapons procurement budget justifications.

Table A-2. PGM Procurement Cost and Quantities, by Service (FY2010-FY2020)

Service		FY2010	FY2011	FY2012	FY2013	FY2014	FY2015	FY2016	FY2017	FY2018	FY2019	FY2020*	Total
Army	Nominal Cost (\$m)	\$580.41	\$486.71	\$442.13	\$240.23	\$382.52	\$163.73	\$365.12	\$968.50	\$1,639.33	\$1,425.64	\$2,232.32	\$13,377.47
	Constant Cost (\$m FY2020)	\$689.49	\$568.78	\$508.90	\$272.68	\$428.06	\$180.46	\$395.37	\$1,028.14	\$1,705.51	\$1,454.14	\$2,232.32	\$15,412.24
	Quantity	5,393	4,065	4,101	1,741	2,511	1,030	2,249	8,211	12,660	10,848	15,531	94,039
Air Force	Nominal Cost (\$m)	\$471.19	\$748.58	\$484.97	\$433.86	\$587.13	\$968.54	\$1,792.59	\$1,611.86	\$2,243.54	\$2,178.85	\$2,372.15	\$18,571.71
	Constant Cost (\$m FY2020)	\$559.74	\$874.82	\$558.21	\$492.47	\$657.04	\$1,067.50	\$1,941.08	\$1,711.11	\$2,334.11	\$2,222.41	\$2,372.15	\$20,893.44
	Quantity	11,386	16,955	5,440	5,194	11,226	12,612	32,568	35,701	48,111	46,363	49,602	417,378
Navy	Nominal Cost (\$m)	\$435.01	\$1,022.50	\$767.75	\$796.26	\$729.05	\$828.41	\$740.36	\$1,053.63	\$1,167.53	\$1,084.67	\$1,541.60	\$15,679.18
	Constant Cost (\$m FY2020)	\$516.77	\$1,194.93	\$883.69	\$903.81	\$815.86	\$913.05	\$801.69	\$1,118.51	\$1,214.66	\$1,106.35	\$1,541.60	\$18,287.35
	Quantity	1,573	1,087	783	1,184	497	343	250	534	8,217	4,696	5,152	93,566

Source: Department of Defense Budget FY2000-2020 P-I Procurement budget requests, at <https://comptroller.defense.gov/Budget-Materials/>, Department of Defense National Defense Budget Estimate for FY2020 pp. 58-59, at https://comptroller.defense.gov/Portals/45/Documents/defbudget/fy2020/FY20_Green_Book.pdf, Air Force FY2020 Missile procurement budget justifications; Army FY2020 Missile procurement budget justifications; Navy FY2020 Weapons procurement budget justifications.

Appendix B. Prior Year Procurement by Program

Table B-1. PGM Procurement Cost and Quantities, by Program (FY1998-FY2009)

Program		FY1998	FY1999	FY2000	FY2001	FY2002	FY2003	FY2004	FY2005	FY2006	FY2007	FY2008	FY2009
ARRGM	Nominal Cost (\$m)	\$-	\$-	\$-	\$89.10	\$4.90	\$3.90	\$-	\$-	\$-	\$-	\$-	\$41.02
	Constant Cost (\$m FY2020)	\$-	\$-	\$-	\$126.31	\$6.83	\$5.32	\$-	\$-	\$-	\$-	\$-	\$49.51
	Quantity	-	-	-	270	-	-	-	-	-	-	-	-
ATACMS	Nominal Cost (\$m)	\$89.80	\$90.60	\$90.80	\$95.10	\$35.00	\$137.50	\$57.60	\$160.80	\$104.10	\$76.30	\$84.78	\$-
	Constant Cost (\$m FY2020)	\$133.00	\$132.40	\$130.80	\$134.82	\$48.77	\$187.51	\$76.62	\$208.70	\$131.97	\$94.84	\$103.77	\$-
	Quantity	109	96	110	100	24	156	60	156	98	18	84	-
GMLRS	Nominal Cost (\$m)	\$-	\$-	\$-	\$-	\$-	\$130.50	\$106.80	\$111.30	\$121.60	\$125.00	\$263.71	\$309.21
	Constant Cost (\$m FY2020)	\$-	\$-	\$-	\$-	\$-	\$177.96	\$142.06	\$144.45	\$154.16	\$155.38	\$322.78	\$373.17
	Quantity	-	-	-	-	-	822	786	954	984	925	2,070	2,652
Hellfire	Nominal Cost (\$m)	\$260.40	\$308.30	\$313.80	\$282.70	\$238.30	\$191.10	\$46.10	\$202.80	\$210.10	\$244.50	\$387.89	\$483.52
	Constant Cost (\$m FY2020)	\$385.66	\$450.53	\$452.03	\$400.77	\$332.03	\$260.60	\$61.32	\$263.21	\$266.35	\$303.92	\$474.78	\$583.54
	Quantity	1,100	2,000	2,425	2,200	2,200	137	172	1,020	1,423	2,958	4,611	5,584
JAGM	Nominal Cost (\$m)	\$-	\$-	\$-	\$-	\$-	\$-	\$-	\$-	\$-	\$-	\$-	\$-
	Constant Cost (\$m FY2020)	\$-	\$-	\$-	\$-	\$-	\$-	\$-	\$-	\$-	\$-	\$-	\$-
	Quantity	-	-	-	-	-	-	-	-	-	-	-	-
JASSM	Nominal Cost (\$m)	\$-	\$-	\$-	\$0.20	\$42.70	\$53.80	\$100.90	\$139.20	\$98.70	\$156.50	\$160.04	\$139.70
	Constant Cost (\$m FY2020)	\$-	\$-	\$-	\$0.28	\$59.50	\$73.37	\$134.21	\$180.66	\$125.13	\$194.53	\$195.88	\$168.60

Program		FY1998	FY1999	FY2000	FY2001	FY2002	FY2003	FY2004	FY2005	FY2006	FY2007	FY2008	FY2009
	Quantity	-	-	-	-	76	100	240	288	75	163	111	100
JDAM	Nominal Cost (\$m)	\$64.30	\$117.30	\$270.40	\$272.70	\$602.80	\$752.30	\$689.40	\$665.50	\$306.10	\$280.70	\$167.10	\$175.09
	Constant Cost (\$m FY2020)	\$95.23	\$171.42	\$389.51	\$386.59	\$839.91	\$1,025.91	\$917.00	\$863.72	\$388.06	\$348.91	\$204.53	\$211.30
	Quantity	2,202	4,523	10,300	11,229	28,945	35,620	32,666	29,756	11,605	10,585	5,724	6,242
LRASM	Nominal Cost (\$m)	\$-	\$-	\$-	\$-	\$-	\$-	\$-	\$-	\$-	\$-	\$-	\$-
	Constant Cost (\$m FY2020)	\$-	\$-	\$-	\$-	\$-	\$-	\$-	\$-	\$-	\$-	\$-	\$-
	Quantity	-	-	-	-	-	-	-	-	-	-	-	-
SDB	Nominal Cost (\$m)	\$-	\$-	\$-	\$-	\$-	\$-	\$-	\$29.10	\$52.20	\$114.70	\$94.65	\$132.82
	Constant Cost (\$m FY2020)	\$-	\$-	\$-	\$-	\$-	\$-	\$-	\$37.77	\$66.18	\$142.57	\$115.85	\$160.29
	Quantity	-	-	-	-	-	-	-	199	567	2,030	1,395	2,612
SDB II	Nominal Cost (\$m)	\$-	\$-	\$-	\$-	\$-	\$-	\$-	\$-	\$-	\$-	\$-	\$-
	Constant Cost (\$m FY2020)	\$-	\$-	\$-	\$-	\$-	\$-	\$-	\$-	\$-	\$-	\$-	\$-
	Quantity	-	-	-	-	-	-	-	-	-	-	-	-
SM-6	Nominal Cost (\$m)	\$-	\$-	\$-	\$-	\$-	\$-	\$-	\$-	\$-	\$-	\$-	\$-
	Constant Cost (\$m FY2020)	\$-	\$-	\$-	\$-	\$-	\$-	\$-	\$-	\$-	\$-	\$-	\$-
	Quantity	-	-	-	-	-	-	-	-	-	-	-	-
Tomahawk	Nominal Cost (\$m)	\$26.30	\$439.20	\$-	\$-	\$73.00	\$437.10	\$352.00	\$277.20	\$373.00	\$353.00	\$475.83	\$280.27
	Constant Cost (\$m FY2020)	\$38.95	\$641.82	\$-	\$-	\$101.71	\$596.07	\$468.21	\$359.77	\$472.87	\$438.78	\$582.41	\$338.24
	Quantity	-	624	-	-	25	350	322	298	408	355	496	207

Source: Department of Defense Budget FY2000-2020 P-I Procurement budget requests, at <https://comptroller.defense.gov/Budget-Materials/>, Department of Defense National Defense Budget Estimate for FY2020 pp. 58-59, at https://comptroller.defense.gov/Portals/45/Documents/defbudget/fy2020/FY20_Green_Book.pdf, Air Force FY2020 Missile procurement budget justifications; Army FY2020 Missile procurement budget justifications; Navy FY2020 Weapons procurement budget justifications.

Table B-2. PGM Procurement Cost and Quantities, by Program (FY2010-FY2020)

Program		FY2010	FY2011	FY2012	FY2013	FY2014	FY2015	FY2016	FY2017	FY2018	FY2019	FY2020*	Grand Total
ARRGM	Nominal Cost (\$m)	\$47.83	\$51.91	\$76.56	\$83.89	\$94.06	\$106.49	\$120.80	\$180.05	\$183.37	\$179.89	\$183.74	\$1,447.49
	Constant Cost (\$m FY2020)	\$56.81	\$60.66	\$88.12	\$95.22	\$105.26	\$117.37	\$130.80	\$191.14	\$190.77	\$183.48	\$183.74	\$1,591.34
	Quantity	33	44	72	-	-	-	-	-	-	-	-	419
ATACMS	Nominal Cost (\$m)	\$-	\$-	\$-	\$-	\$35.60	\$-	\$-	\$-			\$340.61	\$1,398.59
	Constant Cost (\$m FY2020)	\$-	\$-	\$-	\$-	\$39.84	\$-	\$-	\$-	\$-	\$-	\$340.61	\$1,763.63
	Quantity	-	-	-	-	24	-	-	-			240	1,275
GMLRS	Nominal Cost (\$m)	\$353.31	\$264.55	\$333.17	\$214.29	\$273.03	\$127.15	\$251.06	\$408.84	\$1,027.97	\$975.51	\$1,274.79	\$6,671.77
	Constant Cost (\$m FY2020)	\$419.71	\$309.16	\$383.48	\$243.23	\$305.53	\$140.14	\$271.86	\$434.01	\$1,069.46	\$995.01	\$1,274.79	\$7,316.34
	Quantity	3,228	2,592	3,194	1,608	2,166	768	1,866	3,360	6,528	7,818	9,910	52,231
Hellfire	Nominal Cost (\$m)	\$422.45	\$439.99	\$221.42	\$146.08	\$166.17	\$395.94	\$784.04	\$681.68	\$821.05	\$483.97	\$730.71	\$8,463.01
	Constant Cost (\$m FY2020)	\$501.84	\$514.19	\$254.86	\$165.81	\$185.95	\$436.39	\$848.99	\$723.65	\$854.19	\$493.64	\$730.71	\$9,944.97
	Quantity	4,684	2,970	2,162	1,315	1,143	3,405	6,639	6,797	10,501	6,066	9,000	80,512
JAGM	Nominal Cost (\$m)	\$-	\$-	\$-	\$-	\$-	\$-	\$27.74	\$83.83	\$182.22	\$280.57	\$339.32	\$913.68
	Constant Cost (\$m FY2020)	\$-	\$-	\$-	\$-	\$-	\$-	\$30.04	\$88.99	\$189.58	\$286.18	\$339.32	\$934.11
	Quantity	-	-	-	-	-	-	-	469	899	796	1,051	3,215
JASSM	Nominal Cost (\$m)	\$52.52	\$168.23	\$236.19	\$230.19	\$271.15	\$329.16	\$425.58	\$431.65	\$433.12	\$602.83	\$503.43	\$4,575.77
	Constant Cost (\$m FY2020)	\$62.38	\$196.60	\$271.86	\$261.28	\$303.44	\$362.79	\$460.83	\$458.22	\$450.60	\$614.88	\$503.43	\$5,078.47
	Quantity	-	171	202	233	187	240	340	360	360	360	430	4,036

Program		FY2010	FY2011	FY2012	FY2013	FY2014	FY2015	FY2016	FY2017	FY2018	FY2019	FY2020*	Grand Total
JDAM	Nominal Cost (\$m)	\$192.32	\$346.38	\$127.25	\$144.61	\$250.47	\$228.44	\$533.98	\$682.11	\$1,149.39	\$1,010.55	\$1,148.90	\$10,178.07
	Constant Cost (\$m FY2020)	\$228.46	\$404.79	\$146.47	\$164.14	\$280.29	\$251.78	\$578.21	\$724.11	\$1,195.78	\$1,030.75	\$1,148.90	\$11,995.77
	Quantity	7,517	13,061	4,259	4,678	10,415	8,786	22,478	28,596	42,864	39,688	40,388	412,127
LRASM	Nominal Cost (\$m)	\$-	\$-	\$-	\$-	\$-	\$-	\$-	\$125.75	\$169.46	\$165.58	\$143.20	\$603.99
	Constant Cost (\$m FY2020)	\$-	\$-	\$-	\$-	\$-	\$-	\$-	\$133.50	\$176.30	\$168.89	\$143.20	\$621.88
	Quantity	-	-	-	-	-	-	-	36	50	50	48	184
SDB	Nominal Cost (\$m)	\$141.69	\$119.22	\$20.14	\$1.97	\$-	\$51.30	\$135.12	\$251.36	\$384.25	\$209.36	\$275.44	\$2,013.32
	Constant Cost (\$m FY2020)	\$168.32	\$139.33	\$23.18	\$2.24	\$-	\$56.54	\$146.31	\$266.84	\$399.76	\$213.54	\$275.44	\$2,214.16
	Quantity	2,694	2,785	150	-	-	443	3,494	4,507	7,471	5,744	7,078	41,169
SDB II	Nominal Cost (\$m)	\$-	\$-	\$-	\$-	\$-	\$-	\$-	\$-	\$20.97	\$192.13	\$330.90	\$544.00
	Constant Cost (\$m FY2020)	\$-	\$-	\$-	\$-	\$-	\$-	\$-	\$-	\$21.81	\$195.97	\$330.90	\$548.69
	Quantity	-	-	-	-	-	-	-	-	90	1,260	1,925	3,275
SM-6	Nominal Cost (\$m)	\$-	\$246.65	\$356.88	\$332.54	\$300.19	\$404.46	\$417.25	\$491.21	\$491.26	\$490.21	\$488.31	\$4,018.96
	Constant Cost (\$m FY2020)	\$-	\$288.25	\$410.77	\$377.45	\$335.93	\$445.79	\$451.82	\$521.46	\$511.09	\$500.01	\$488.31	\$4,330.87
	Quantity	-	67	89	89	93	100	101	125	125	125	125	1,039
Tomahawk	Nominal Cost (\$m)	\$276.50	\$596.67	\$297.61	\$293.58	\$307.46	\$317.46	\$202.31	\$297.51	\$187.35	\$98.57	\$386.73	\$6,348.64
	Constant Cost (\$m FY2020)	\$328.46	\$697.29	\$342.55	\$333.24	\$344.06	\$349.89	\$219.07	\$315.82	\$194.92	\$100.54	\$386.73	\$7,651.42
	Quantity	196	417	196	196	206	243	149	196	100	-	90	5,074

Source: Department of Defense Budget FY2000-2020 P-I Procurement budget requests, at <https://comptroller.defense.gov/Budget-Materials/>, Department of Defense National Defense Budget Estimate for FY2020 pp. 58-59, at https://comptroller.defense.gov/Portals/45/Documents/defbudget/fy2020/FY20_Green_Book.pdf, Air Force FY2020 Missile procurement budget justifications; Army FY2020 Missile procurement budget justifications; Navy FY2020 Weapons procurement budget justifications.

Author Information

John R. Hoehn
Analyst in Military Capabilities and Programs

Disclaimer

This document was prepared by the Congressional Research Service (CRS). CRS serves as nonpartisan shared staff to congressional committees and Members of Congress. It operates solely at the behest of and under the direction of Congress. Information in a CRS Report should not be relied upon for purposes other than public understanding of information that has been provided by CRS to Members of Congress in connection with CRS's institutional role. CRS Reports, as a work of the United States Government, are not subject to copyright protection in the United States. Any CRS Report may be reproduced and distributed in its entirety without permission from CRS. However, as a CRS Report may include copyrighted images or material from a third party, you may need to obtain the permission of the copyright holder if you wish to copy or otherwise use copyrighted material.