
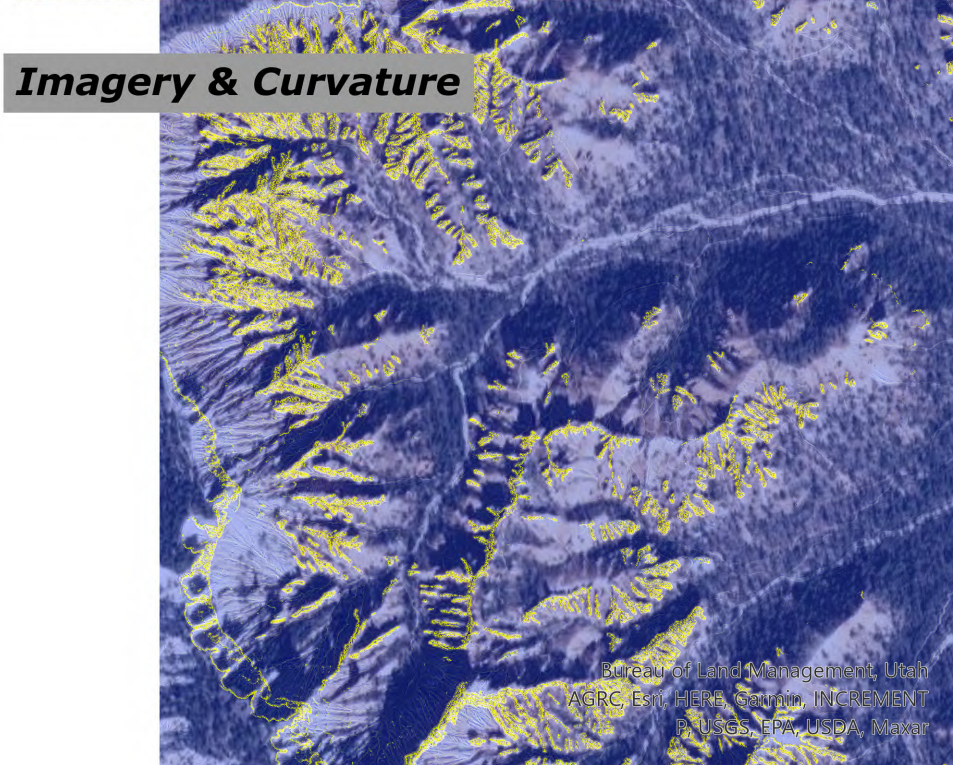


Imagery & Contours

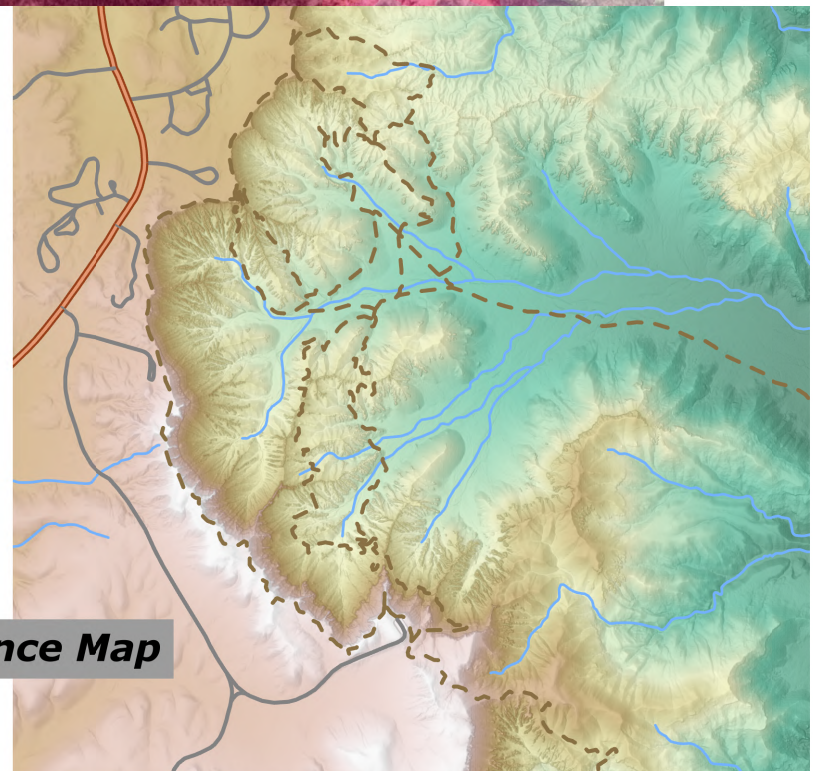


Imagery & Classified Hypsometric Tint
 Bureau of Land Management, Utah
 AGRC, Esri, HERE, Garmin, INCREMENT
 P, USGS, EPA, USDA, Maxar



Imagery & Curvature

Author: Isaac Bell
 Data Sources:
 Kennelly et al., Esri,
 Utah Geospatial
 Resource Center



Reference Map