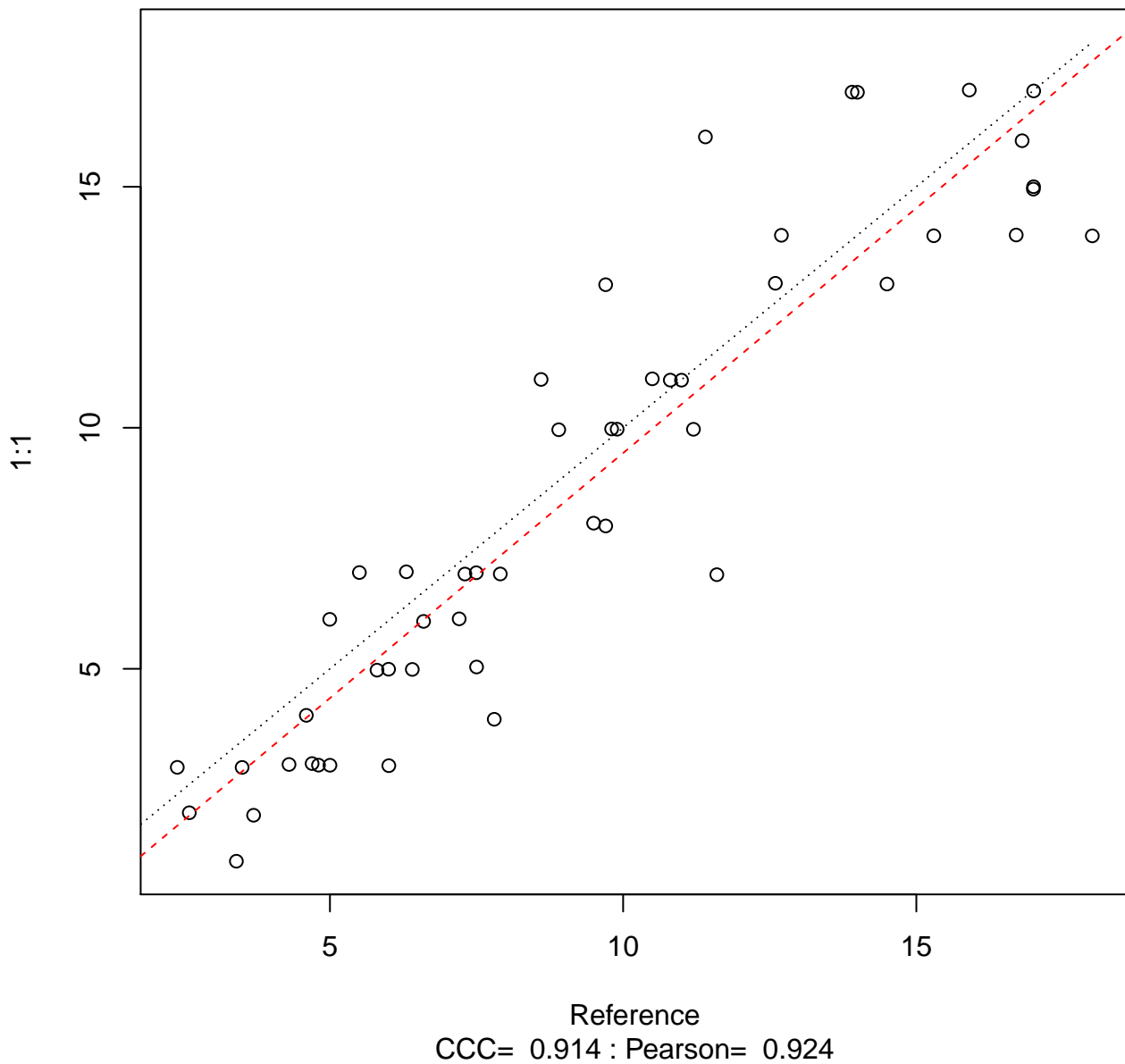
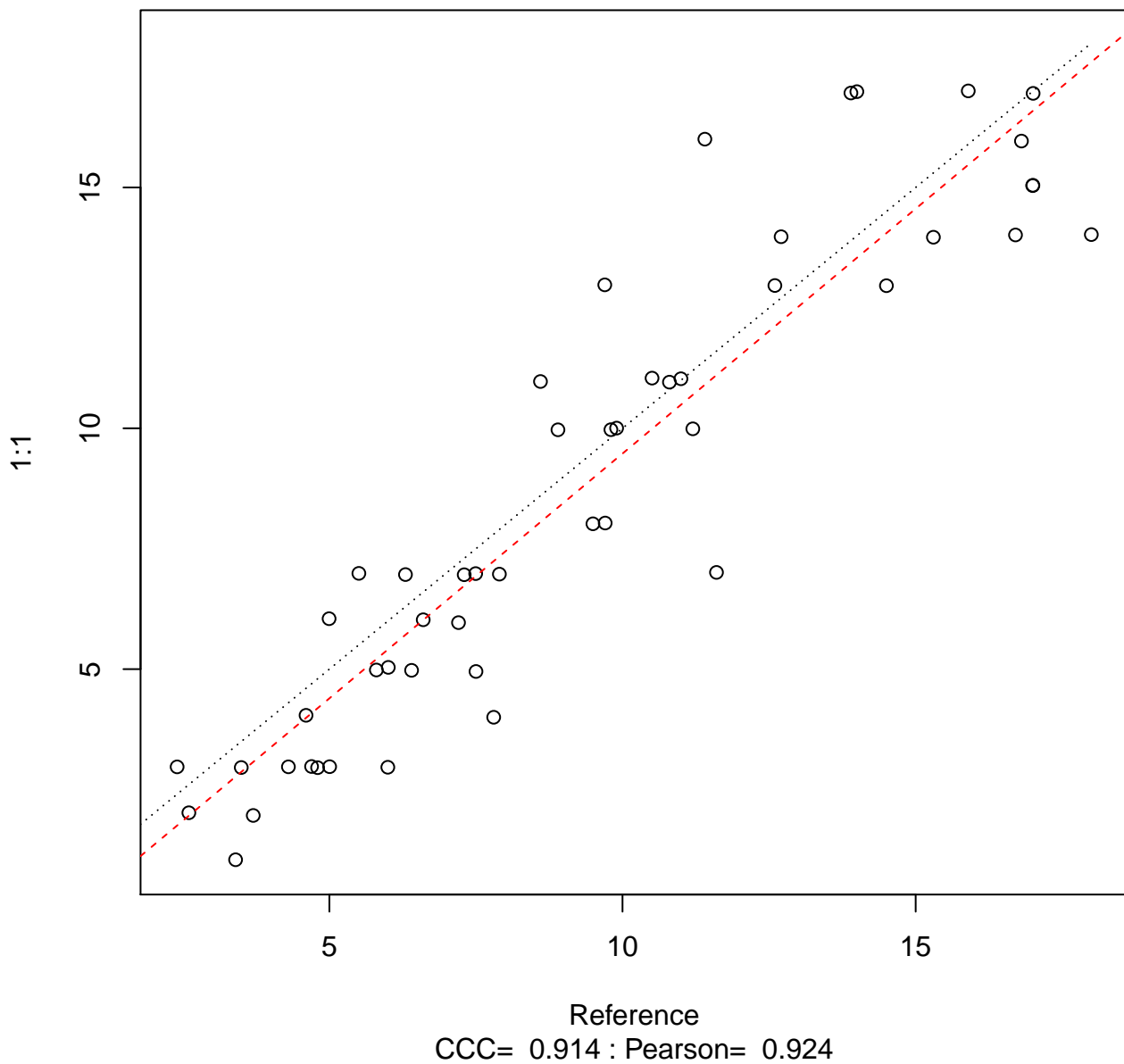


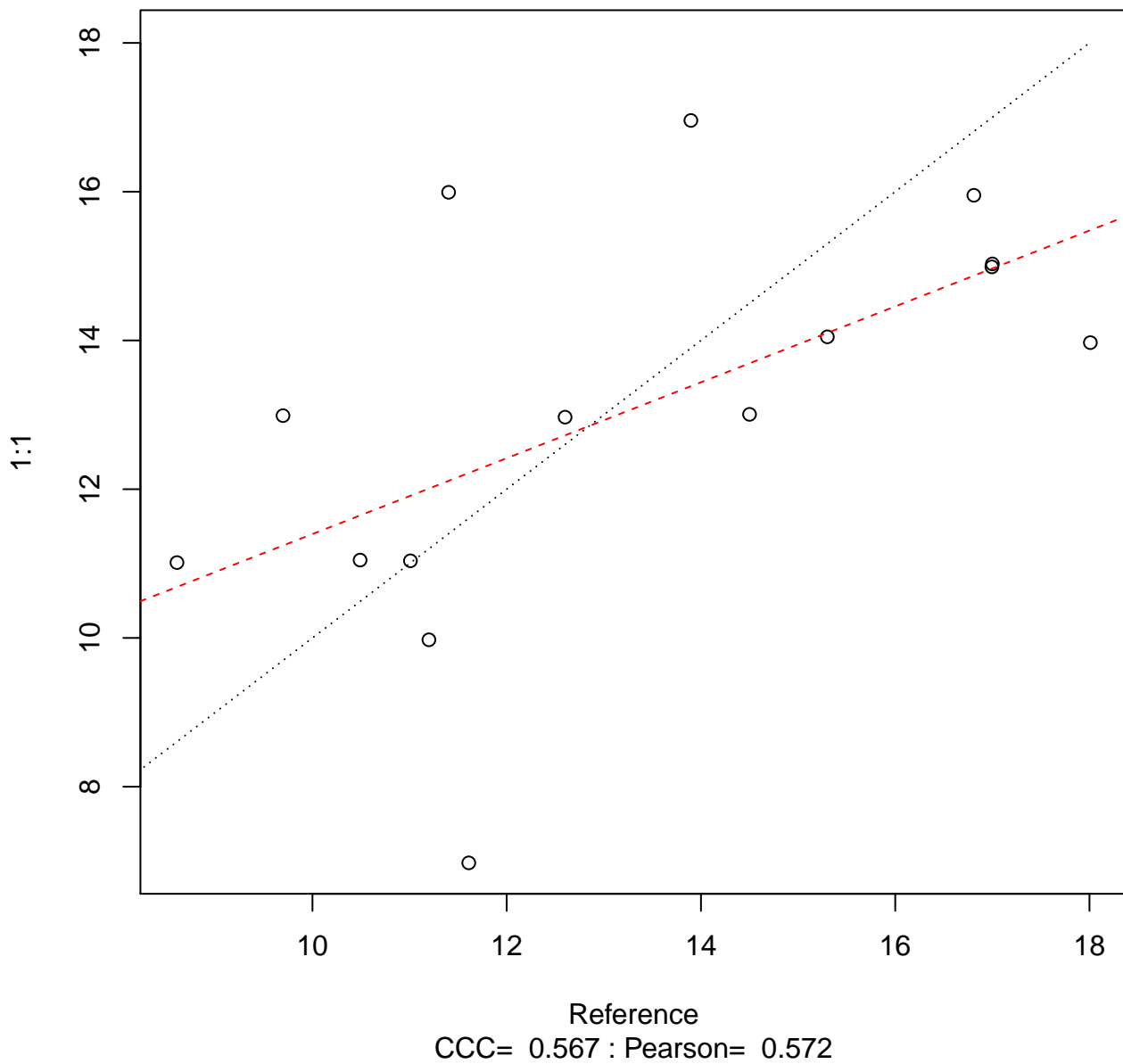
FU 2021 All pooled



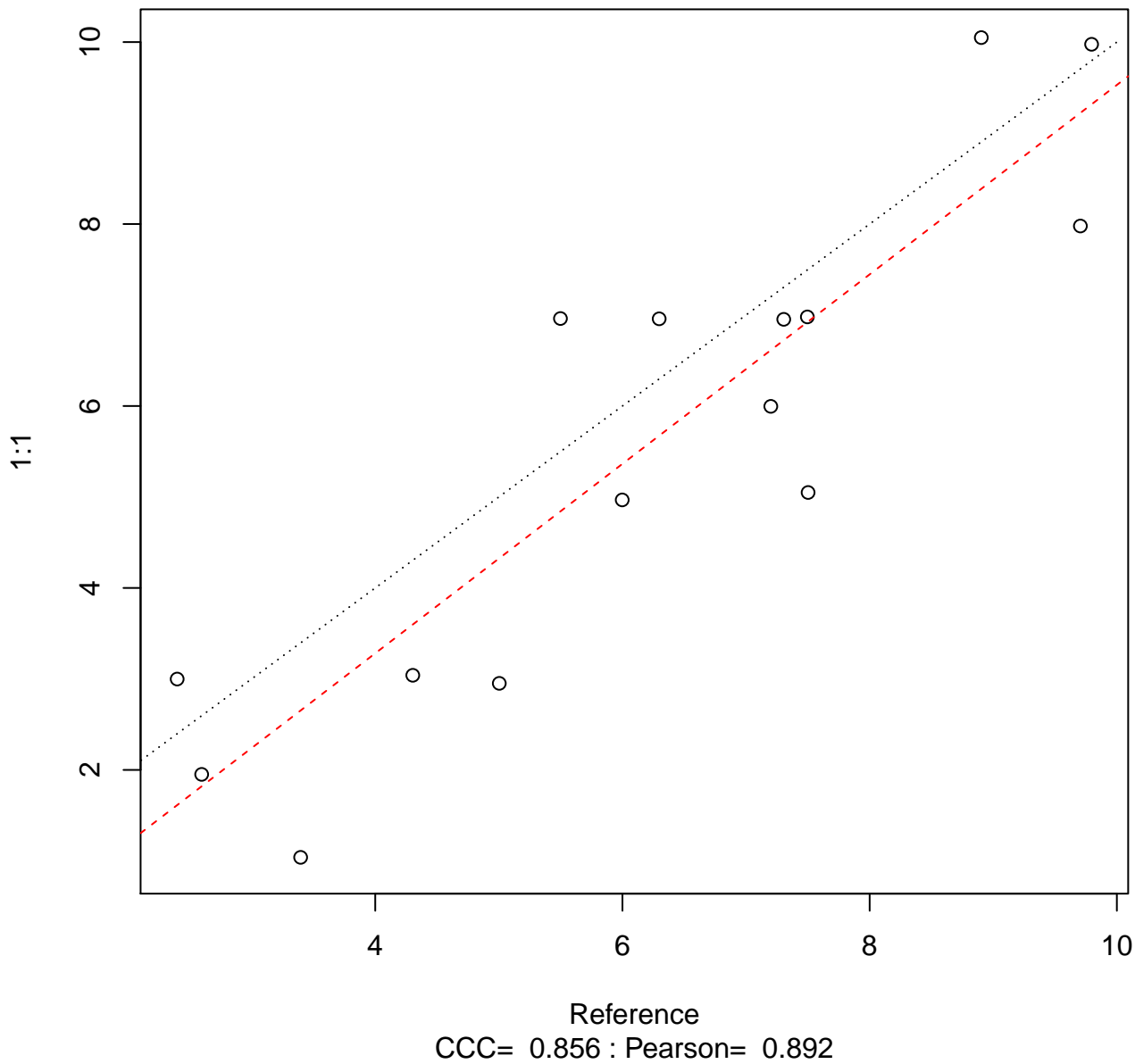
FU:2021:Visibility:Good



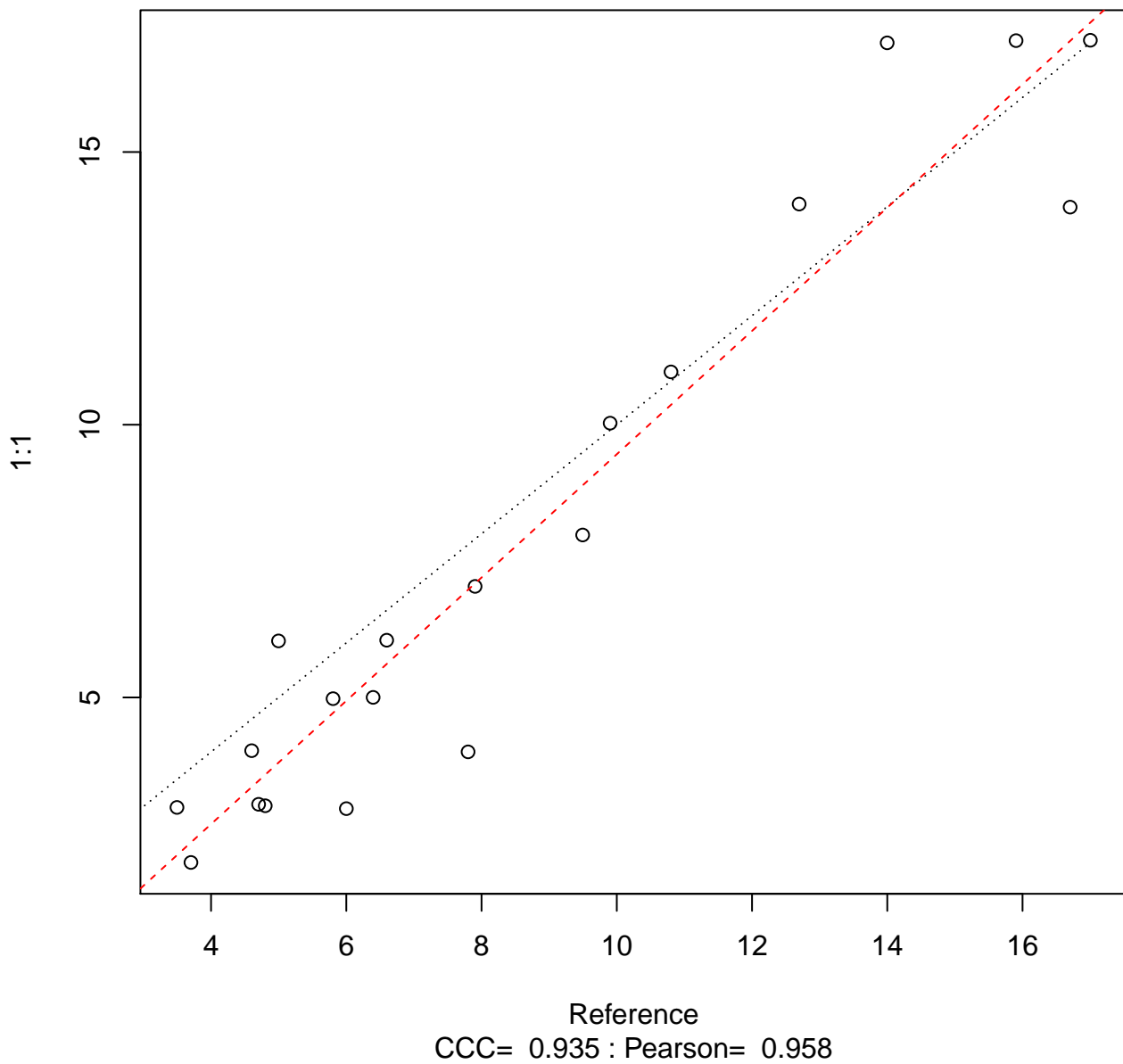
FU:2021:Density:High



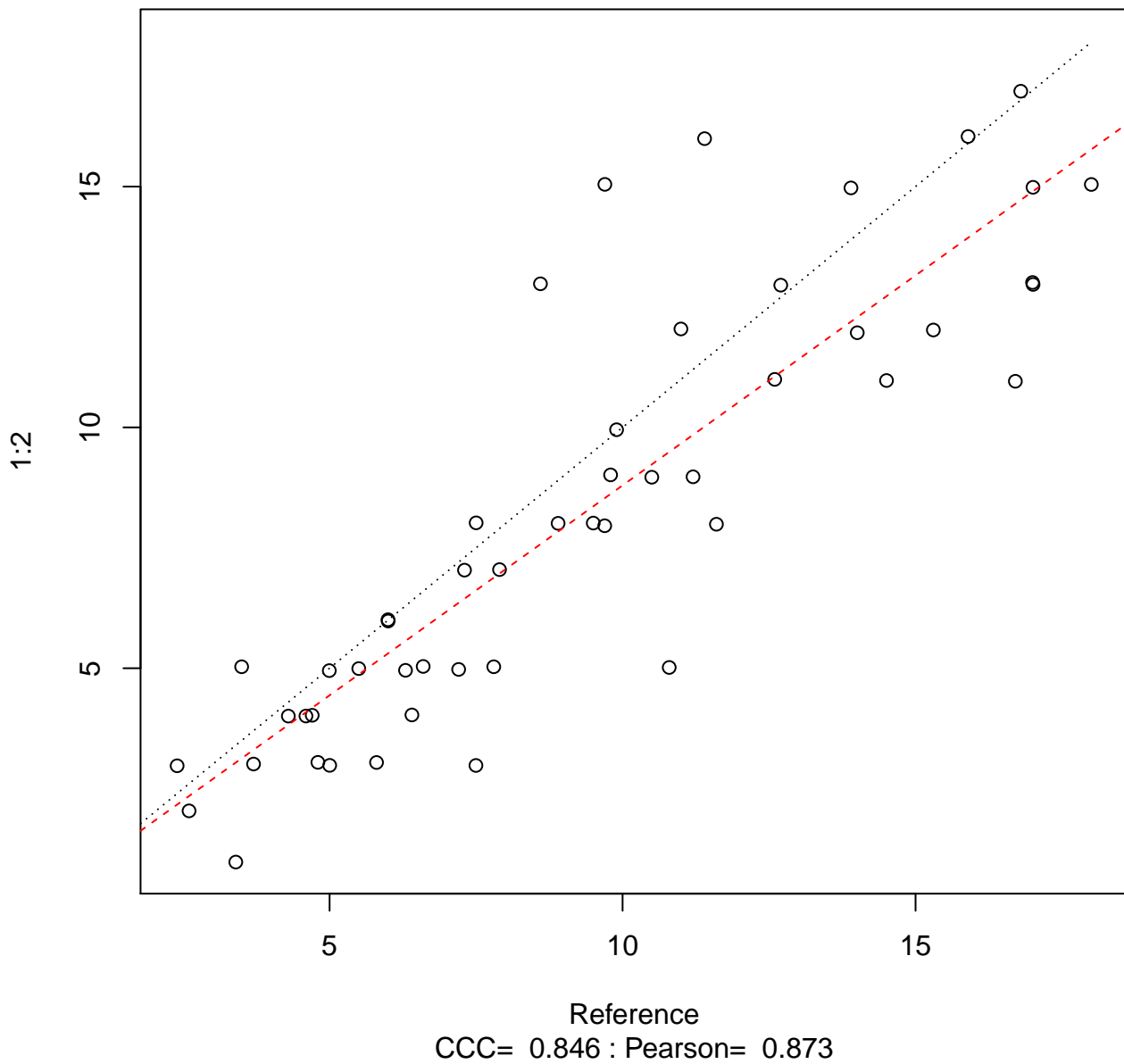
FU:2021:Density:Low



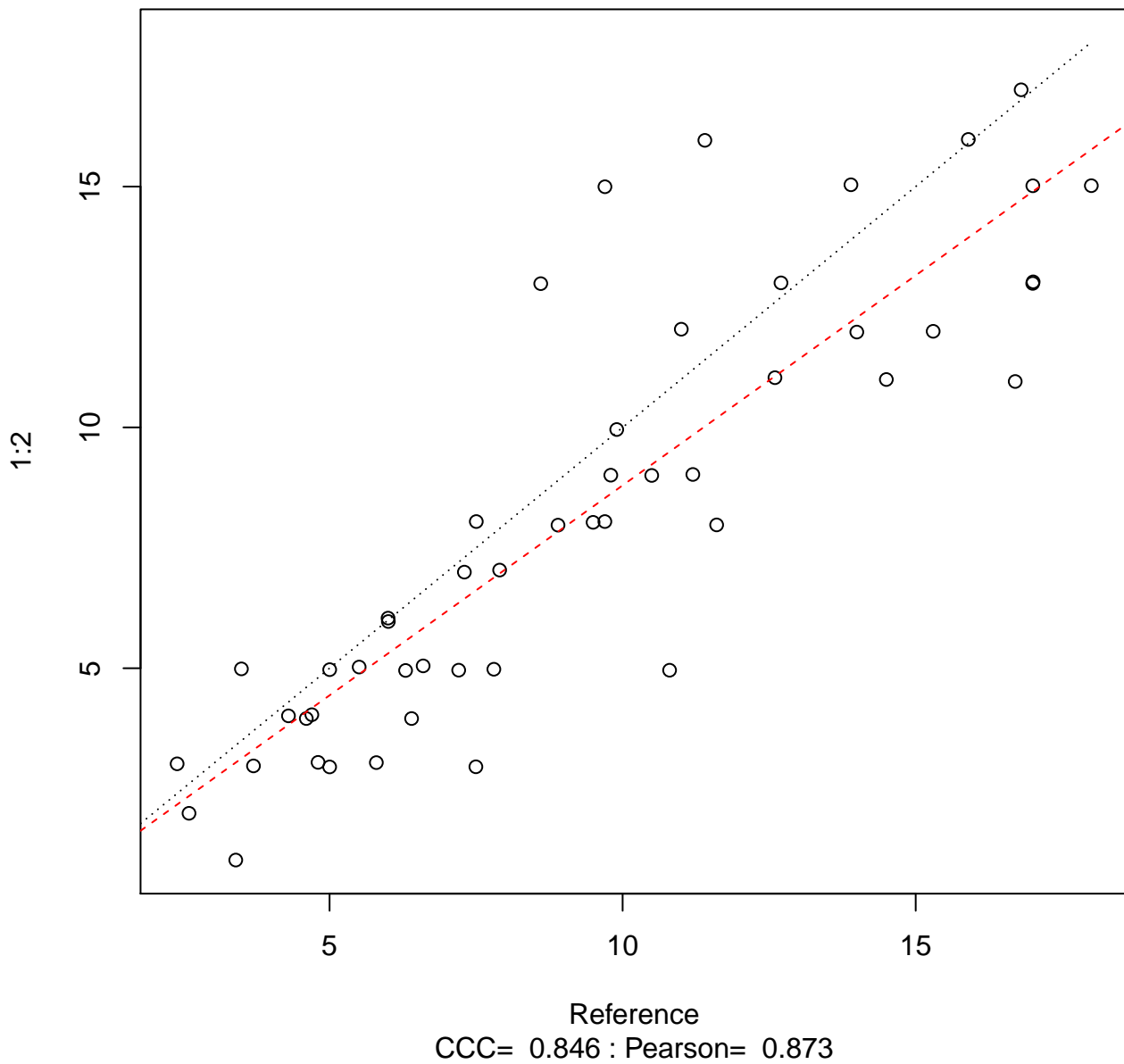
FU:2021:Density:Moderate



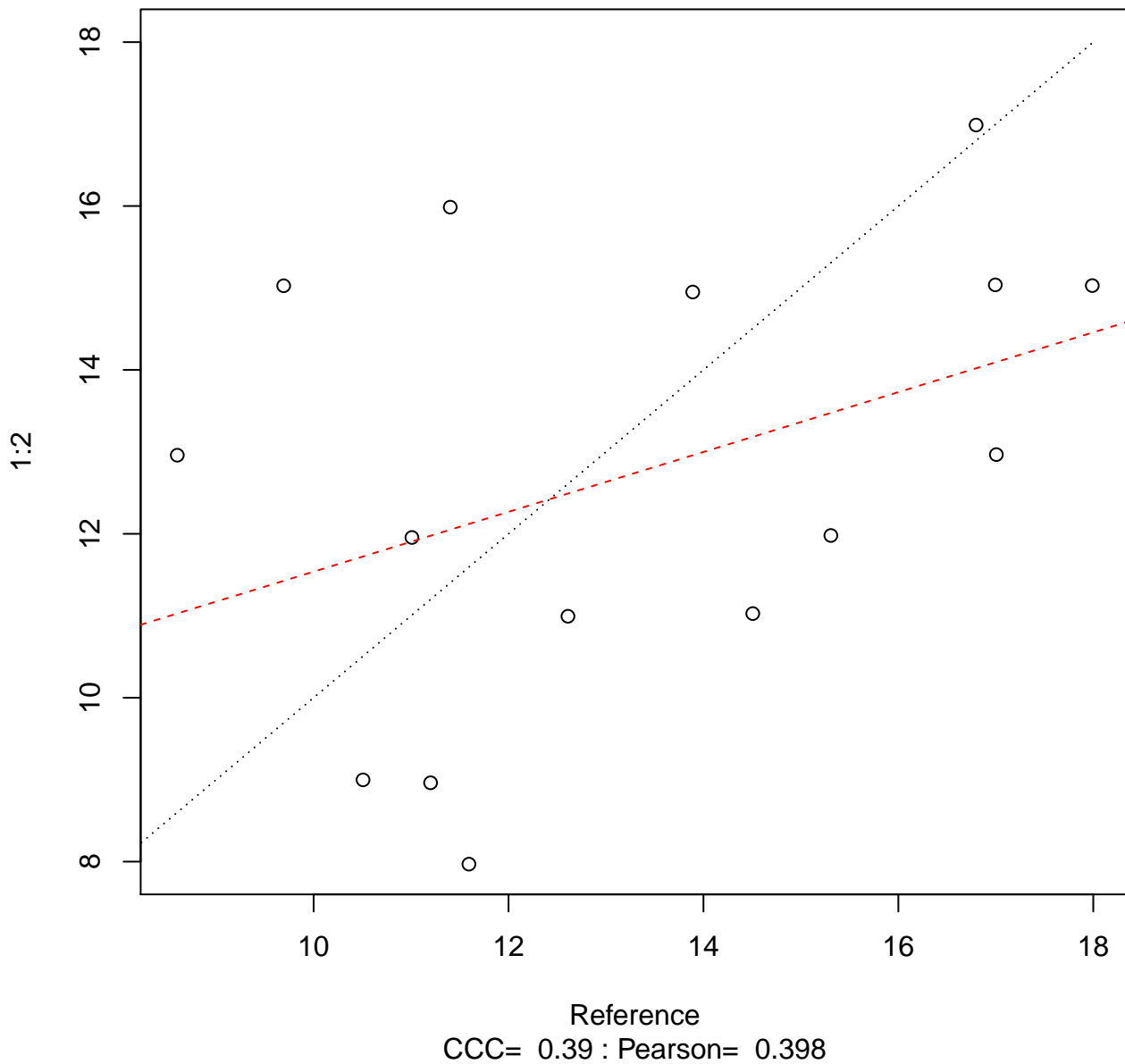
FU 2021 All pooled



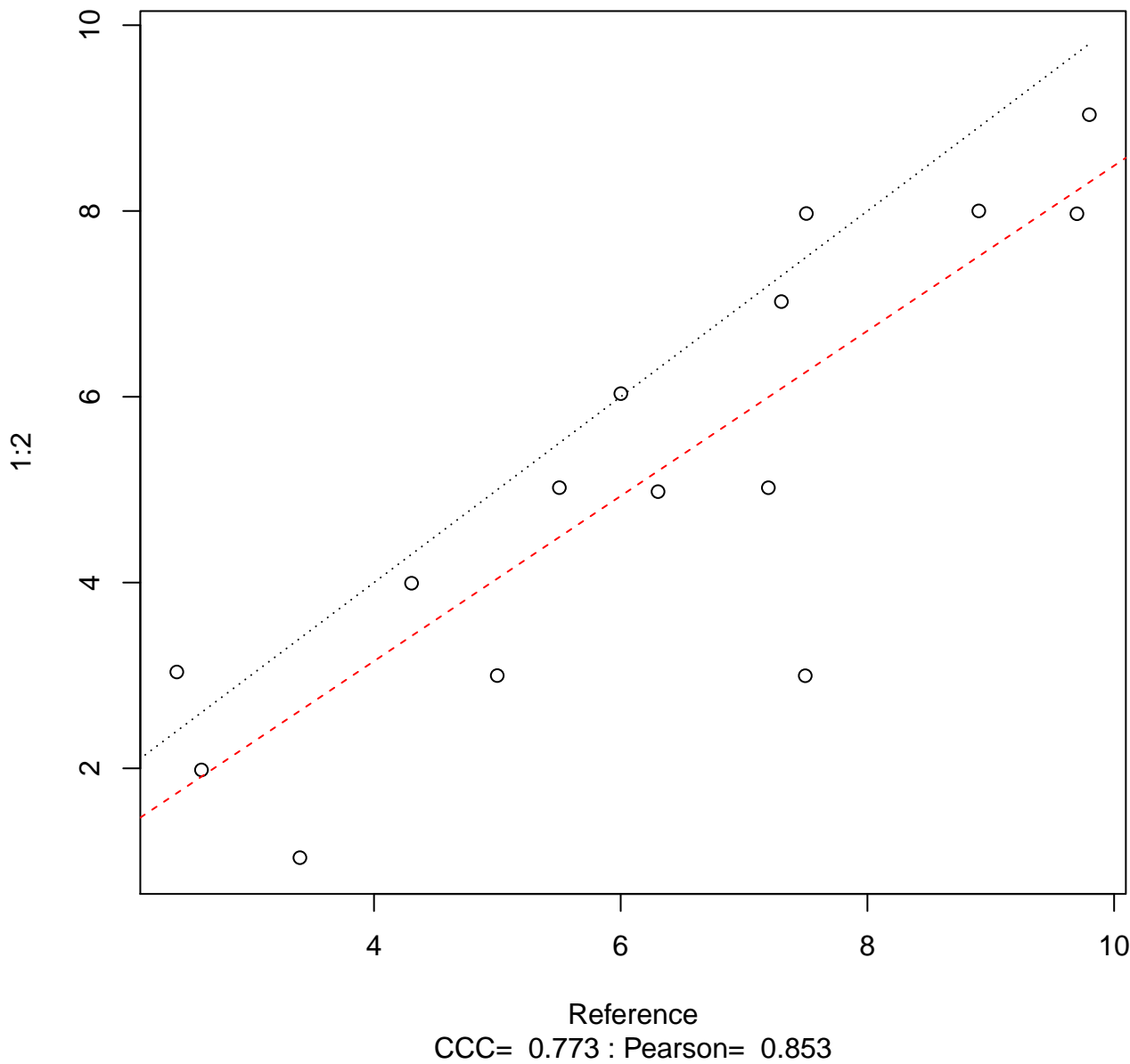
FU:2021:Visibility:Good



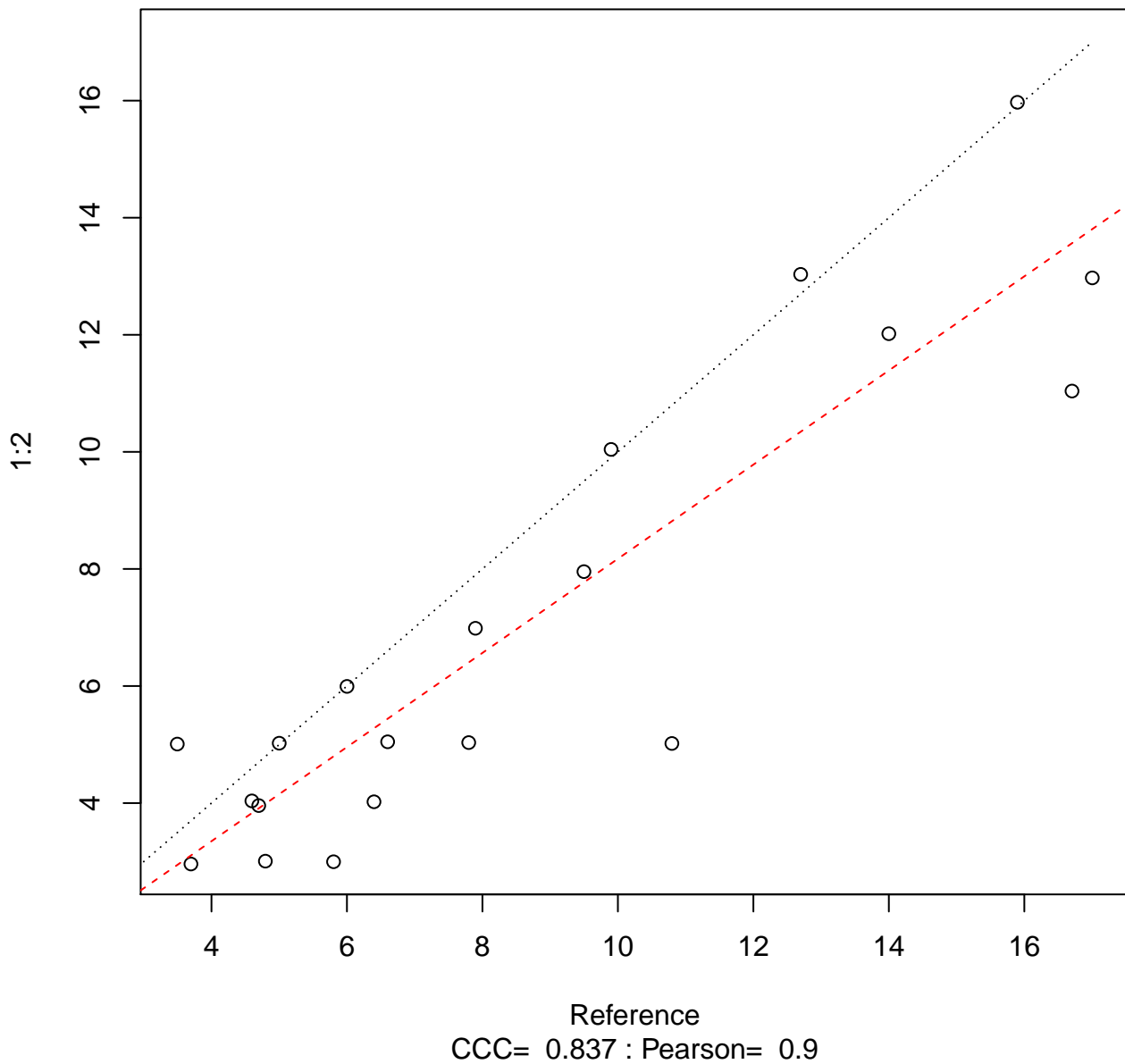
FU:2021:Density:High



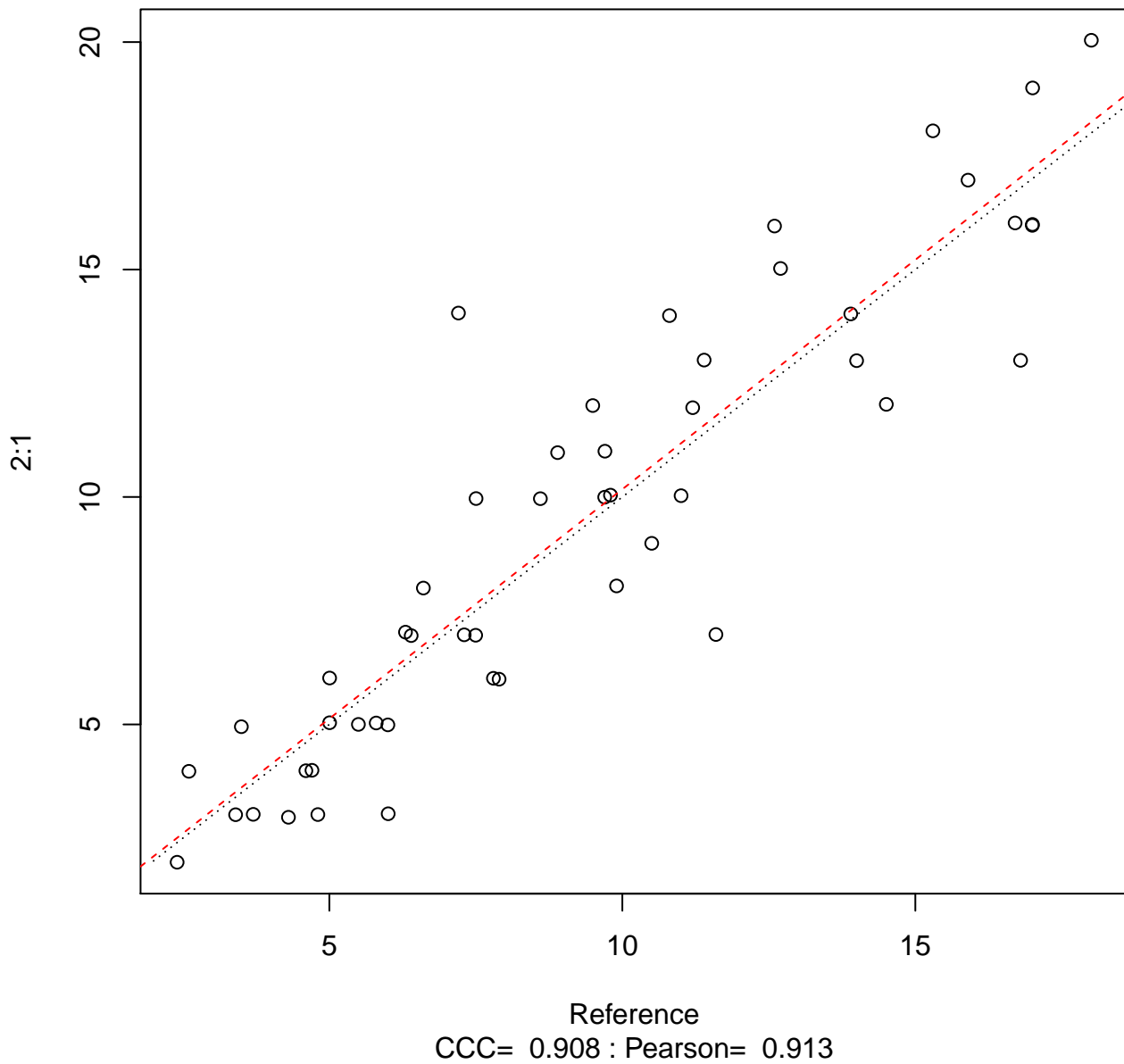
FU:2021:Density:Low



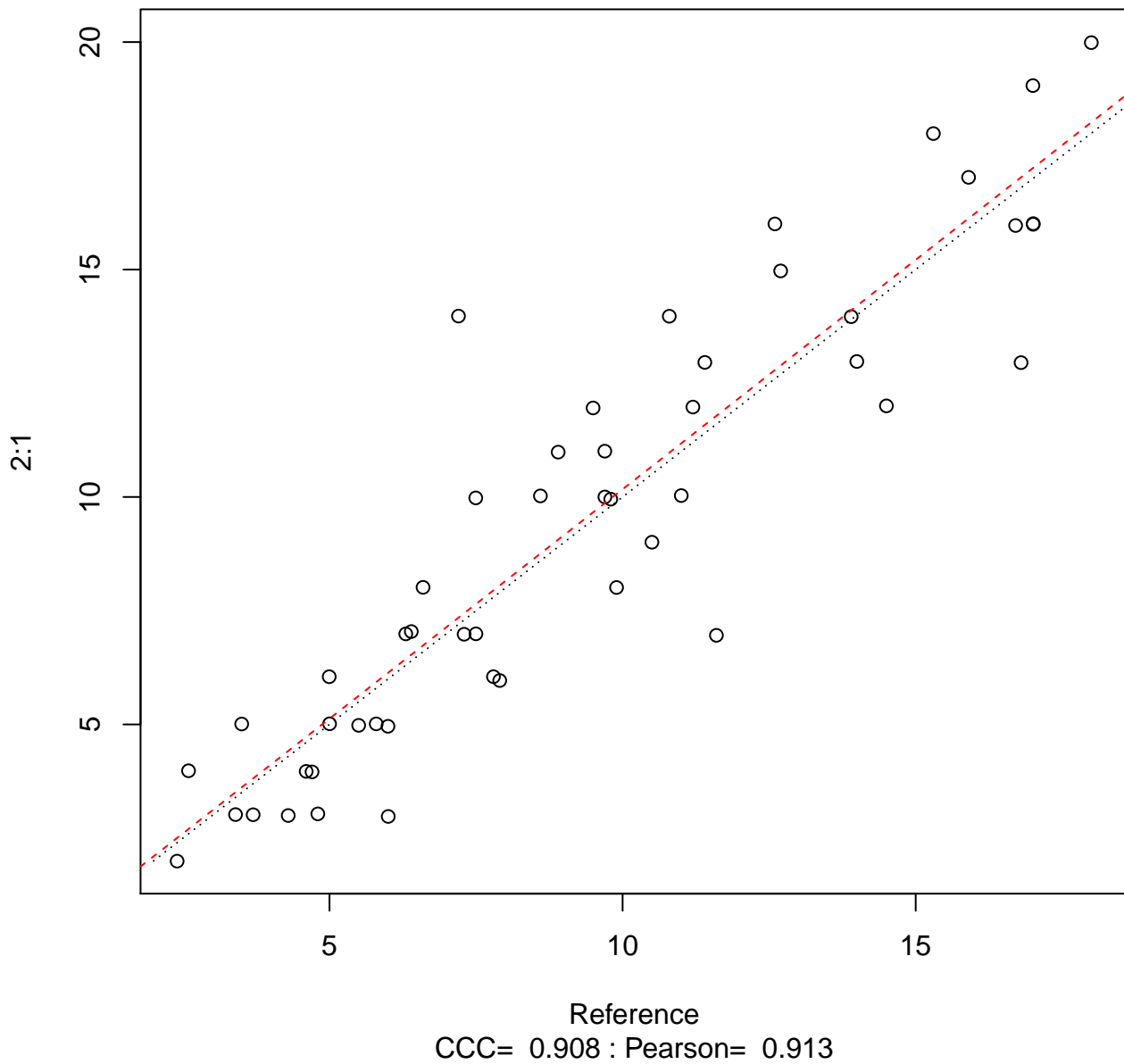
FU:2021:Density:Moderate



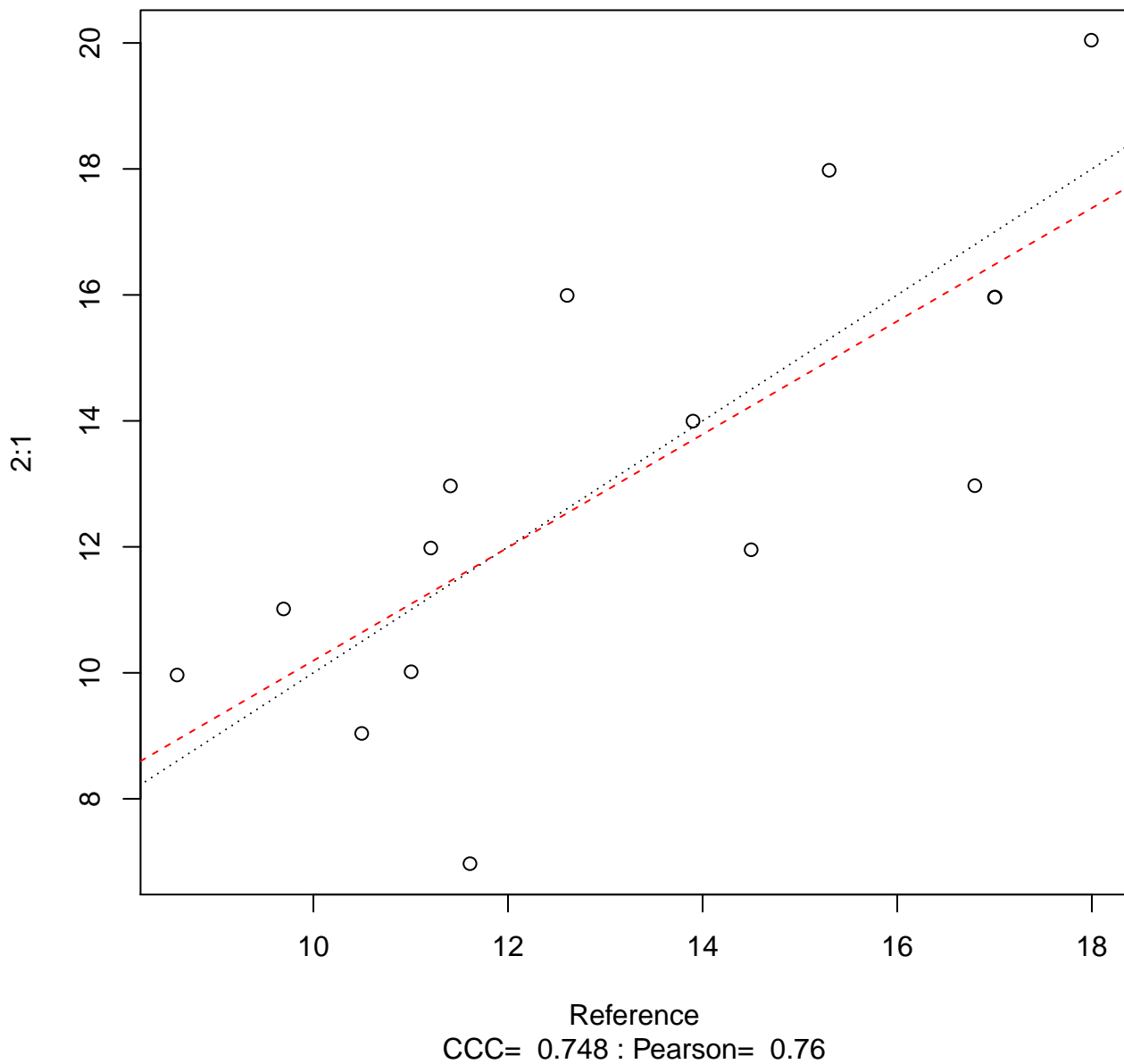
FU 2021 All pooled



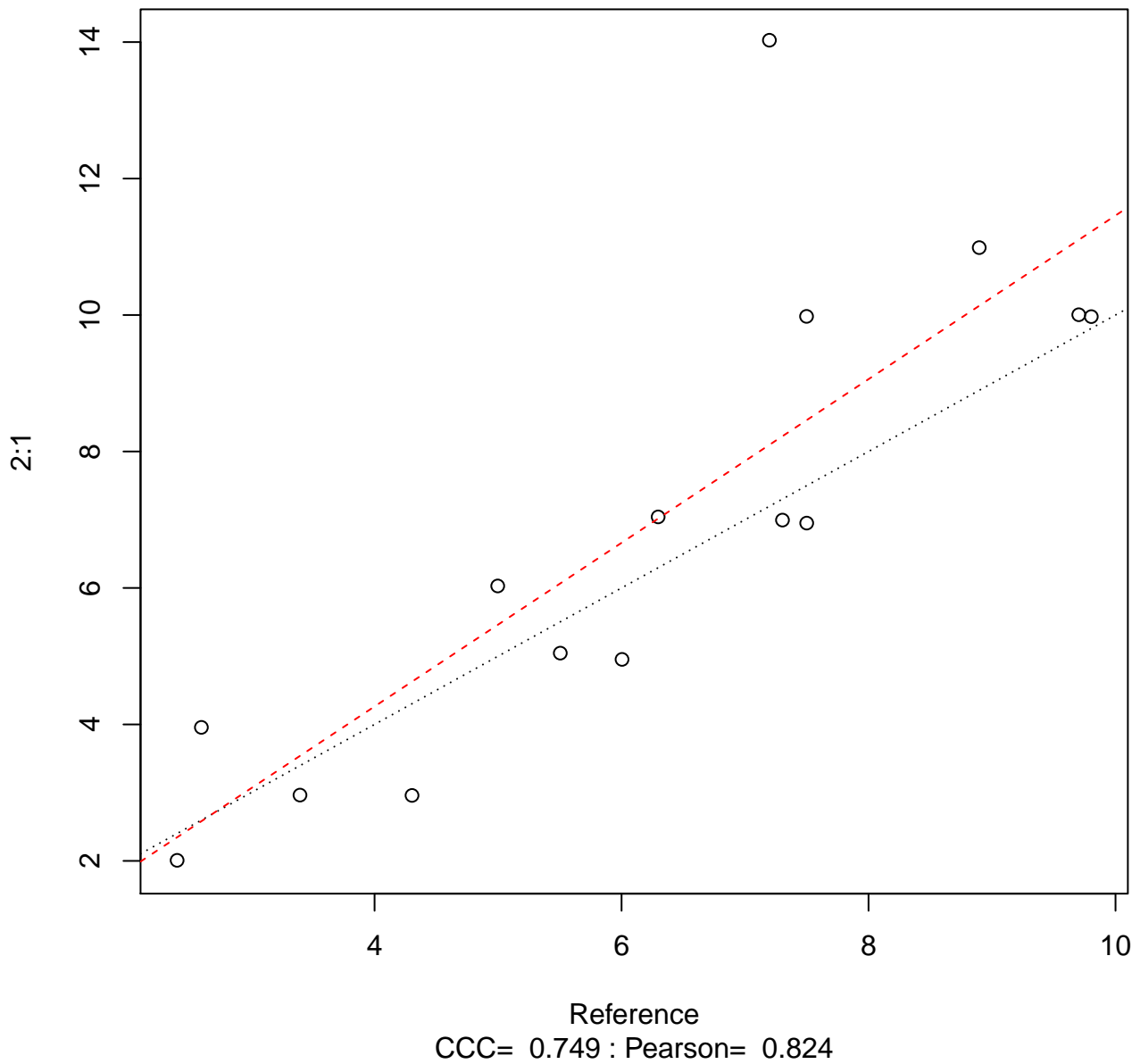
FU:2021:Visibility:Good



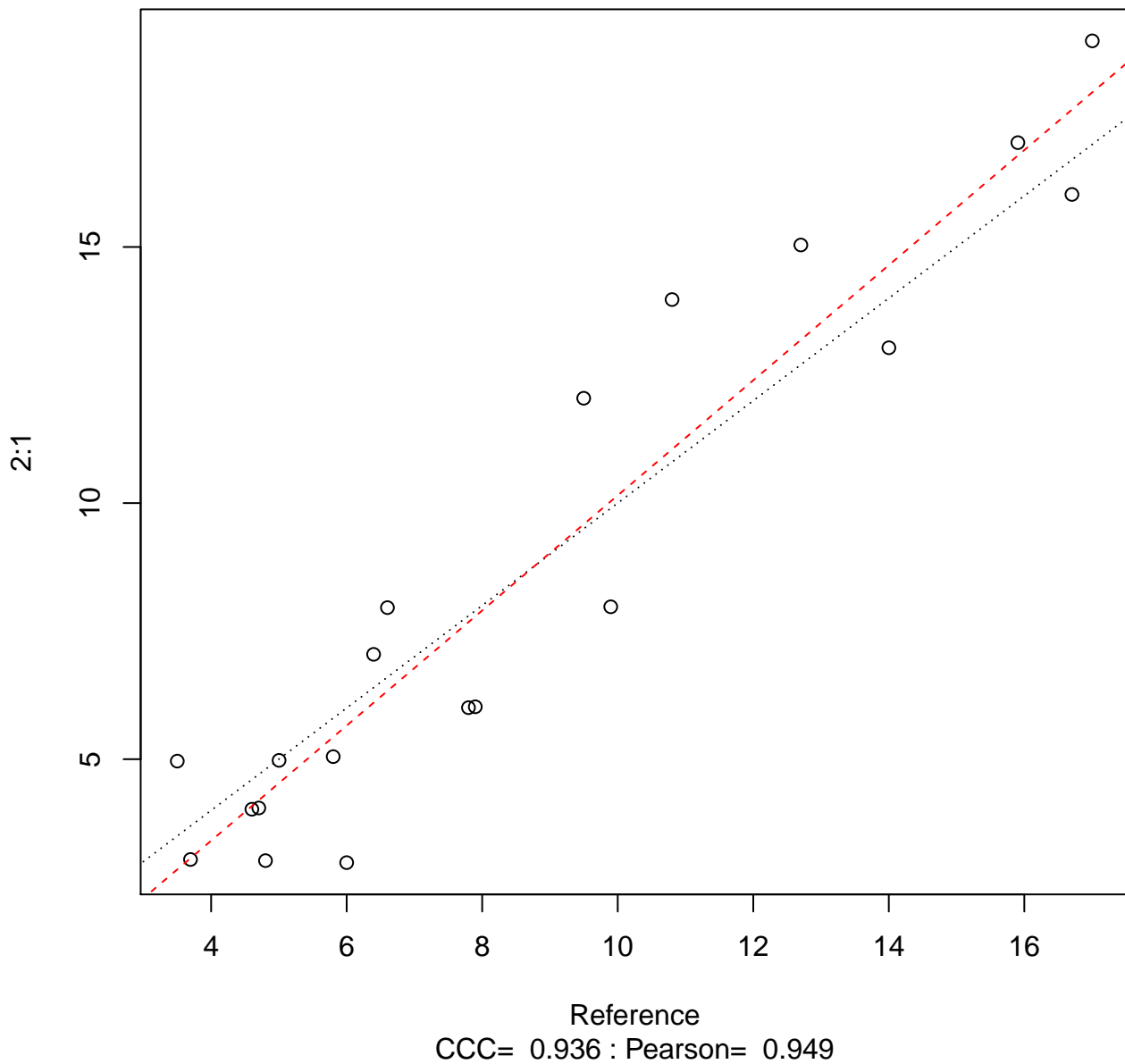
FU:2021:Density:High



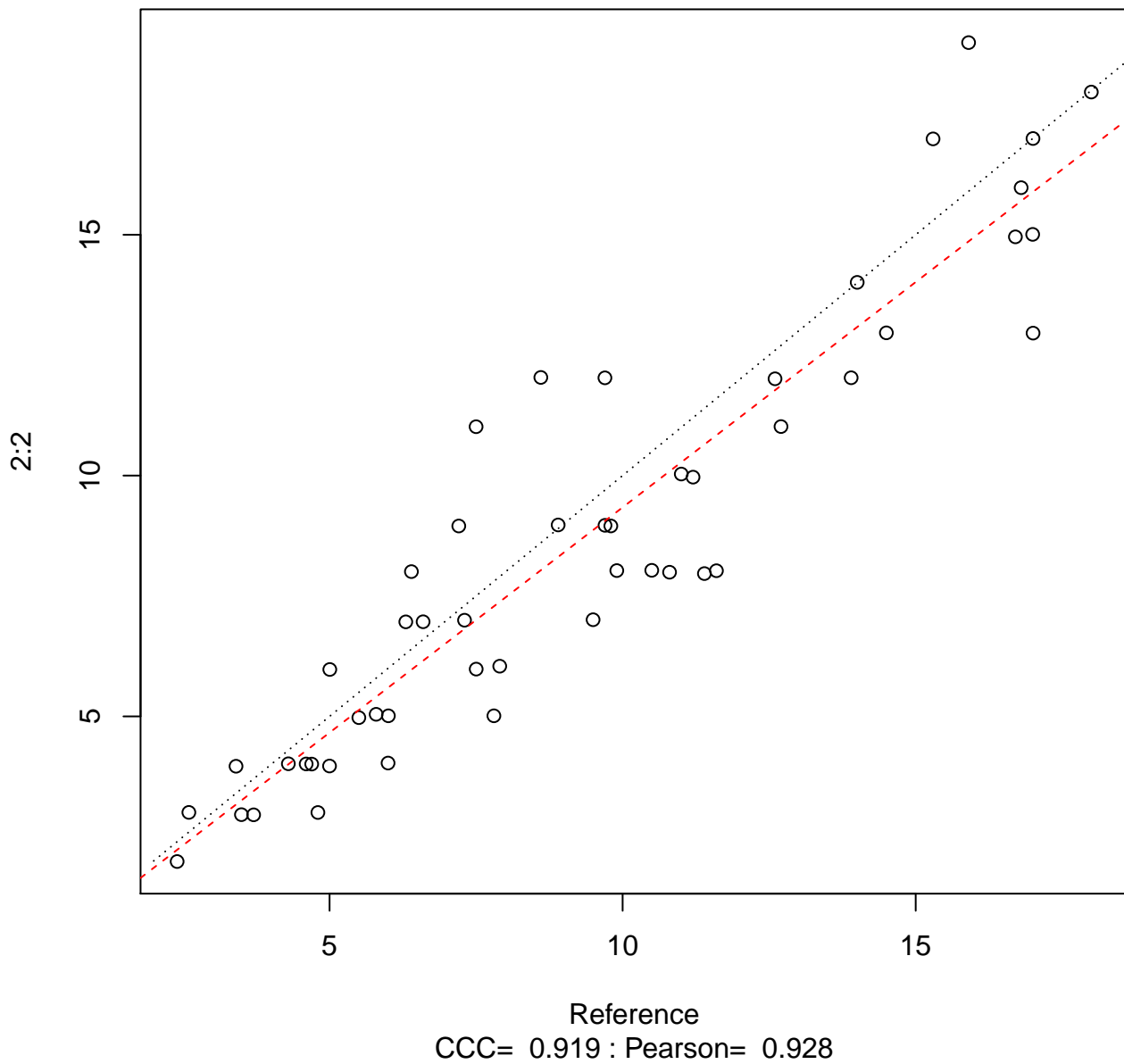
FU:2021:Density:Low



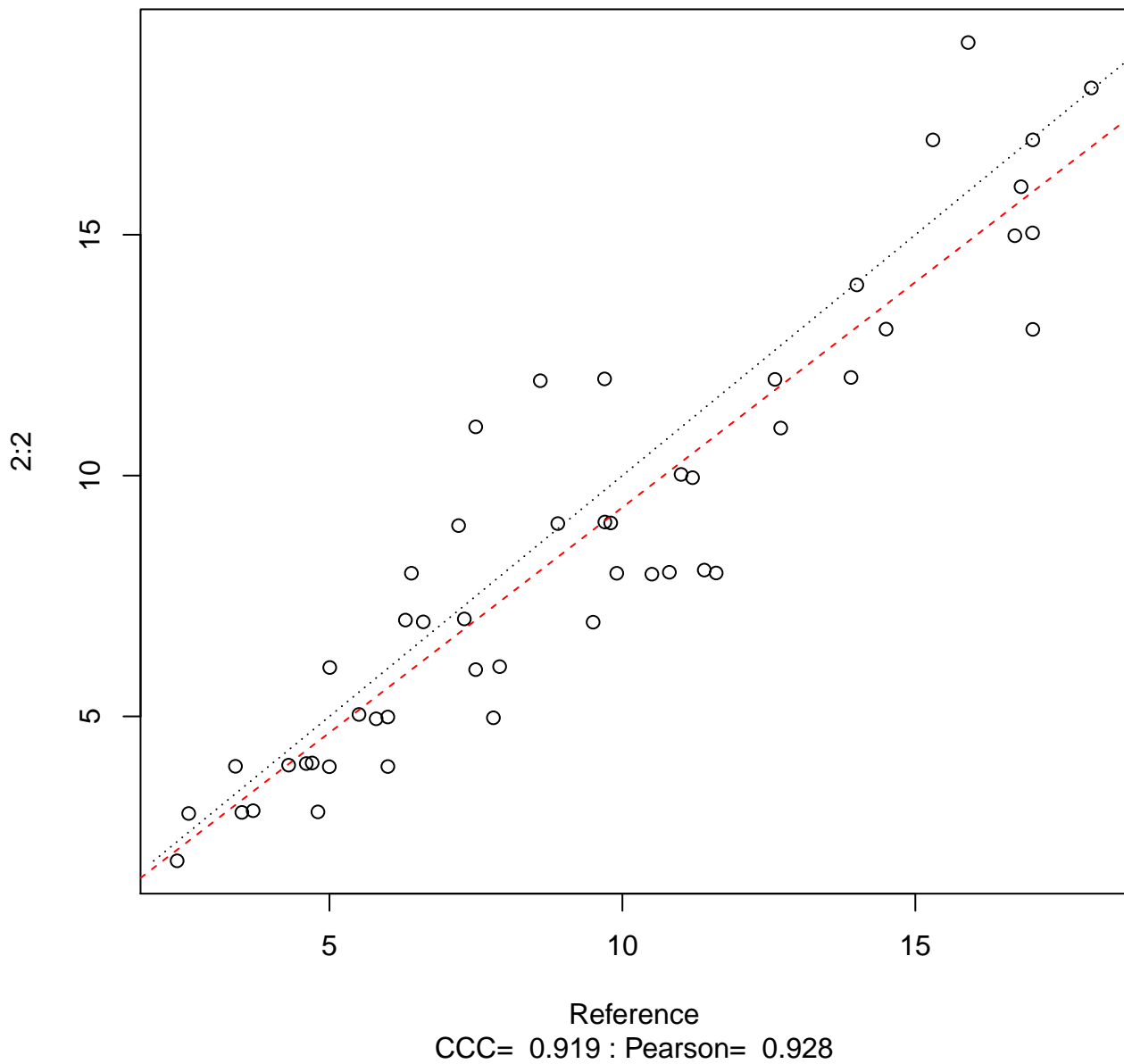
FU:2021:Density:Moderate



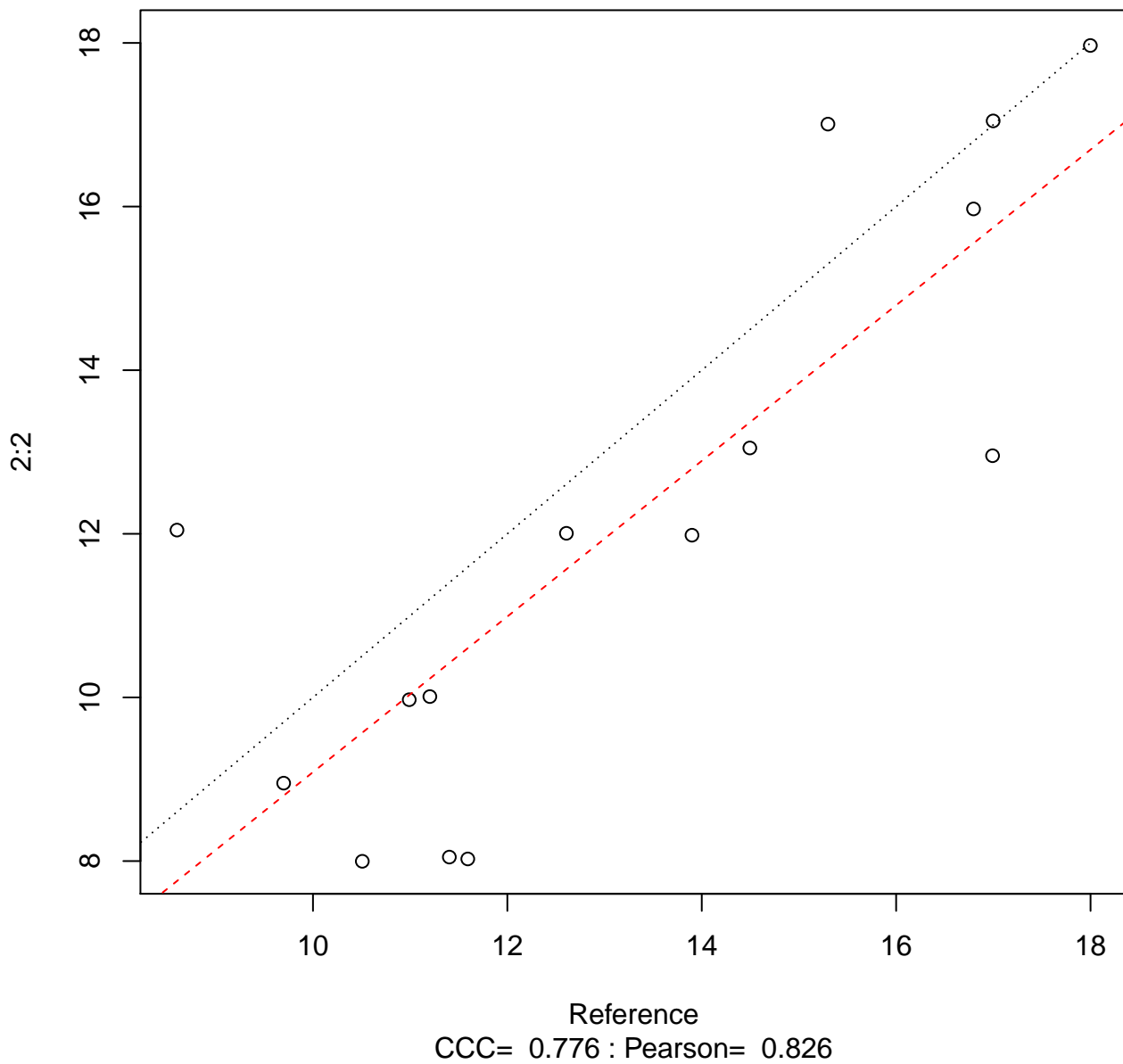
FU 2021 All pooled



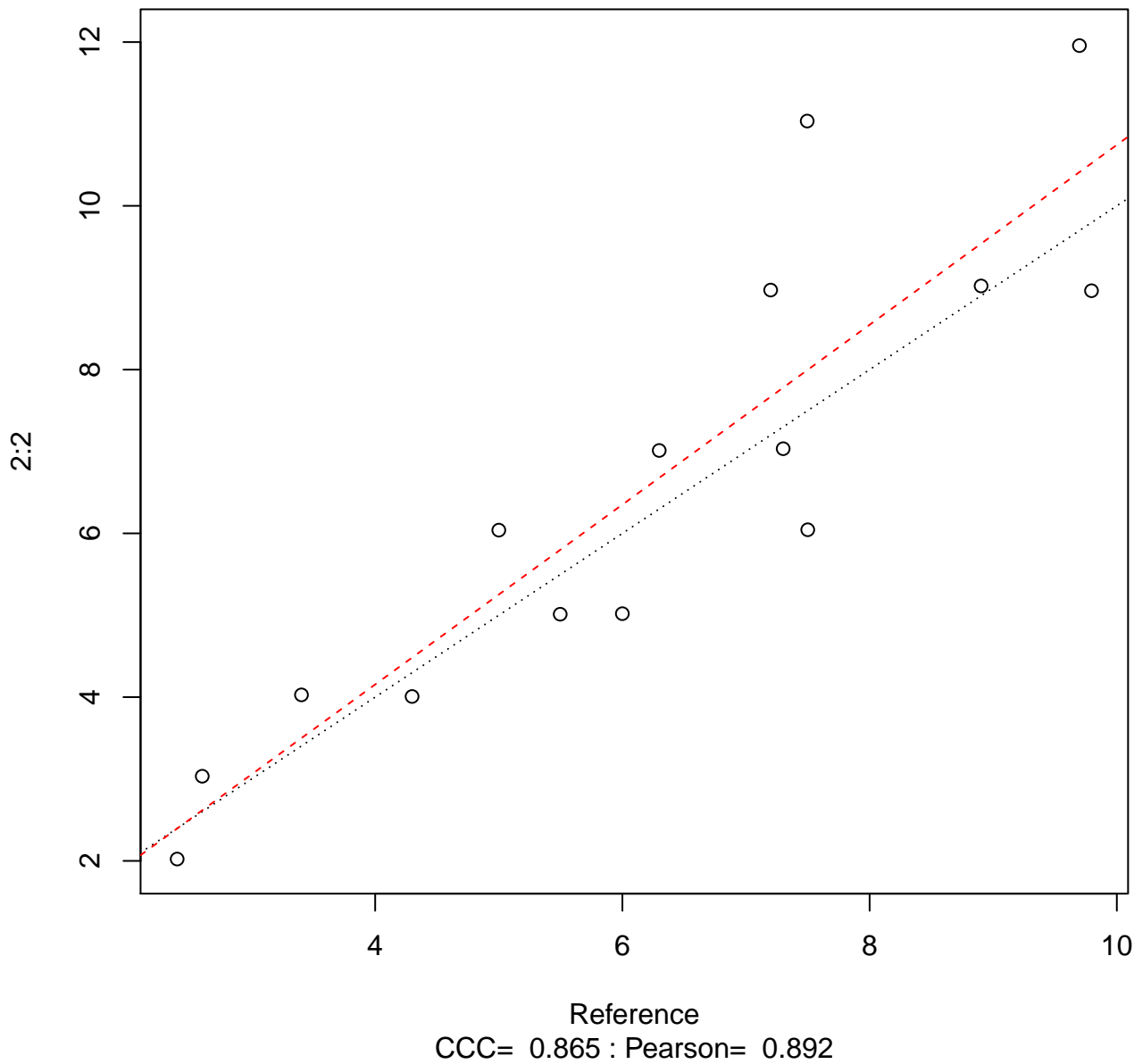
FU:2021:Visibility:Good



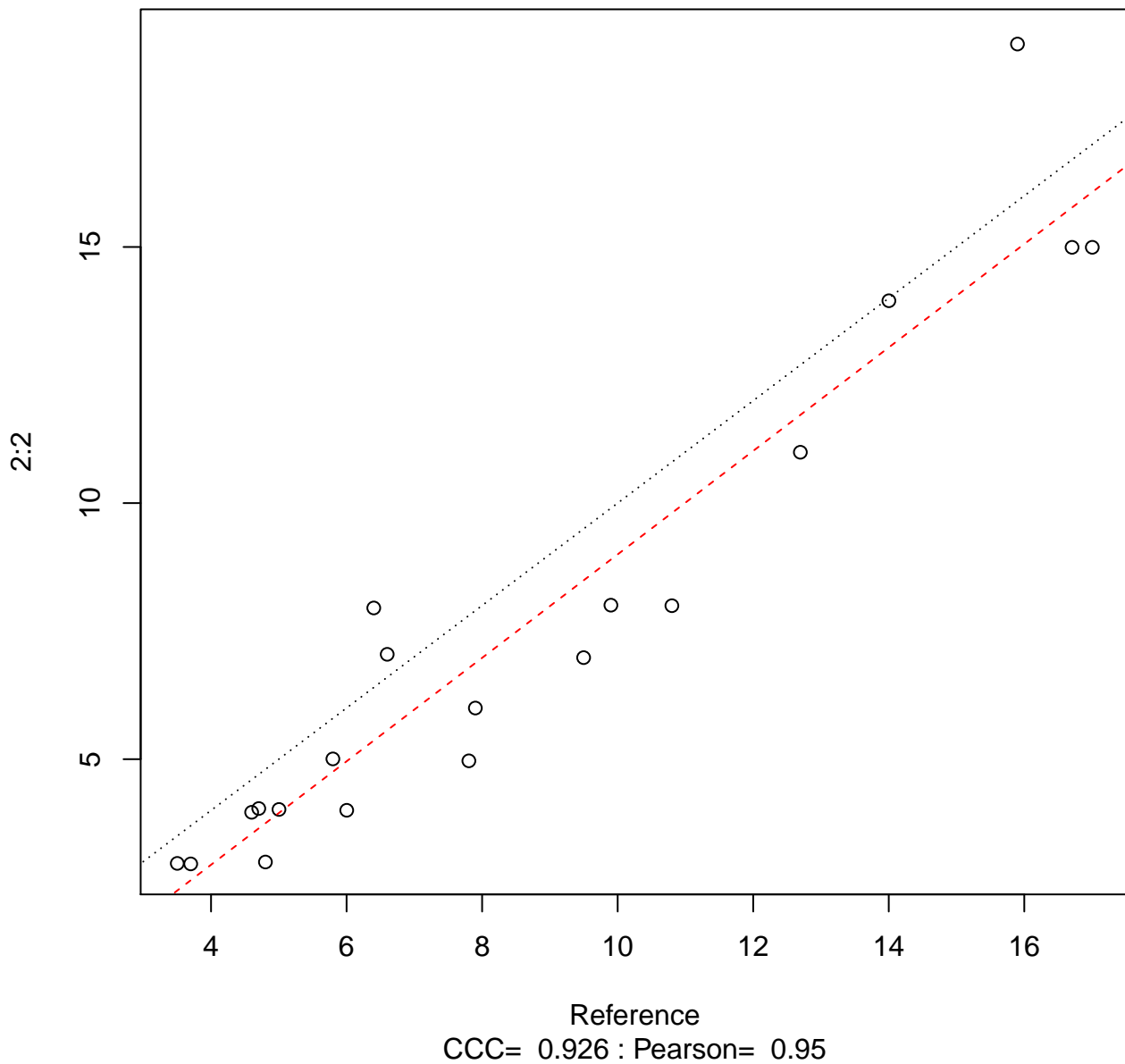
FU:2021:Density:High



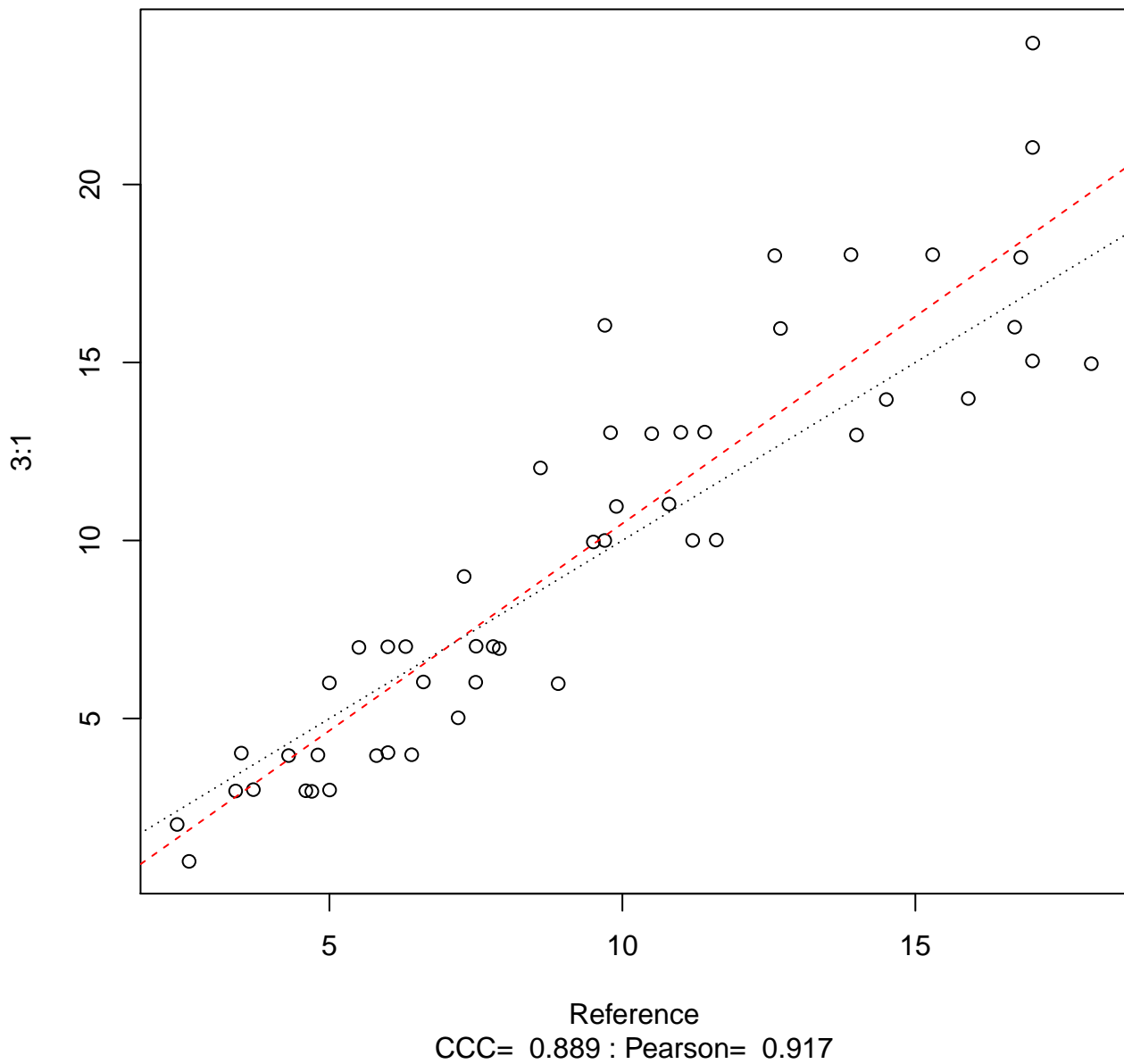
FU:2021:Density:Low



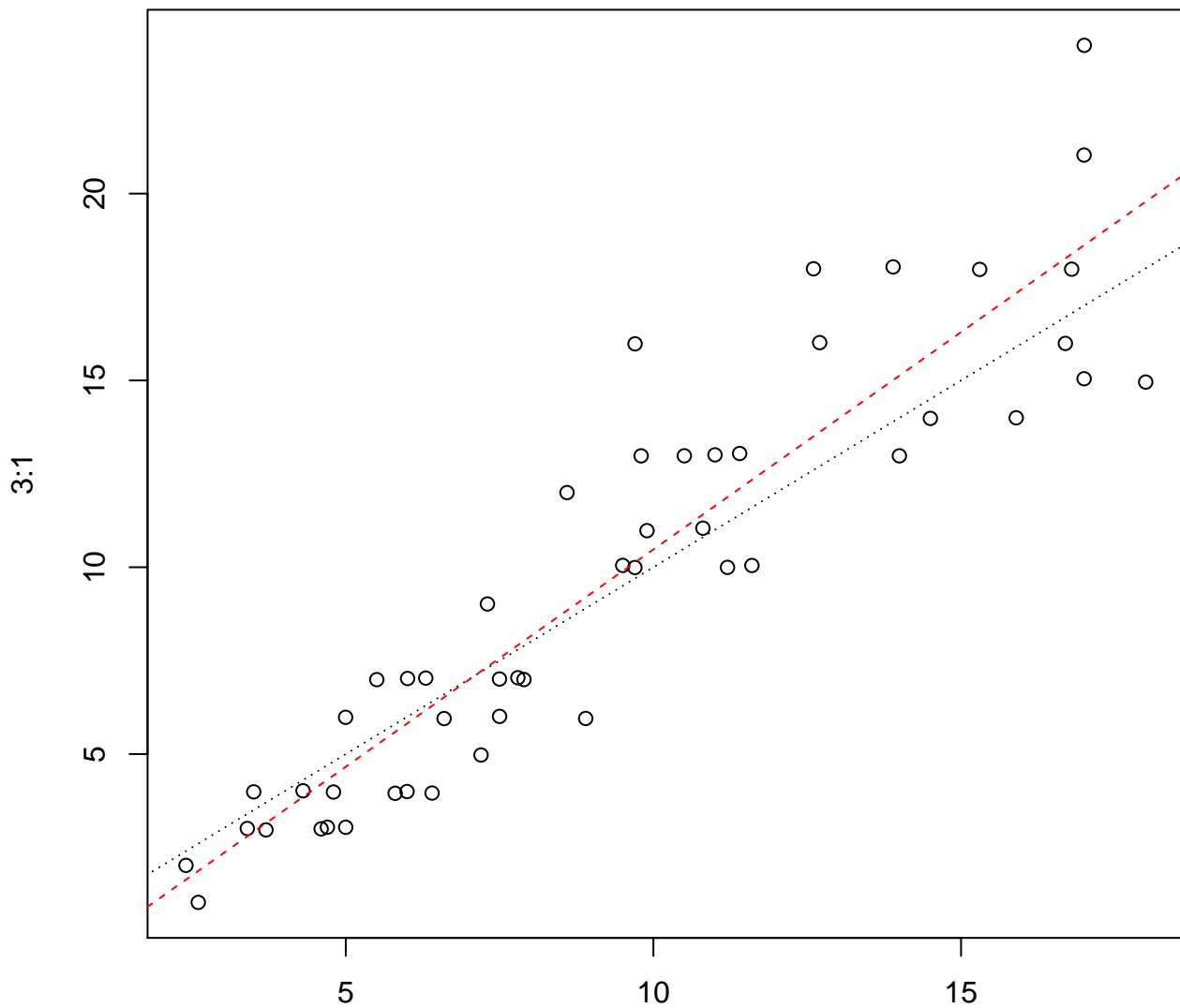
FU:2021:Density:Moderate



FU 2021 All pooled

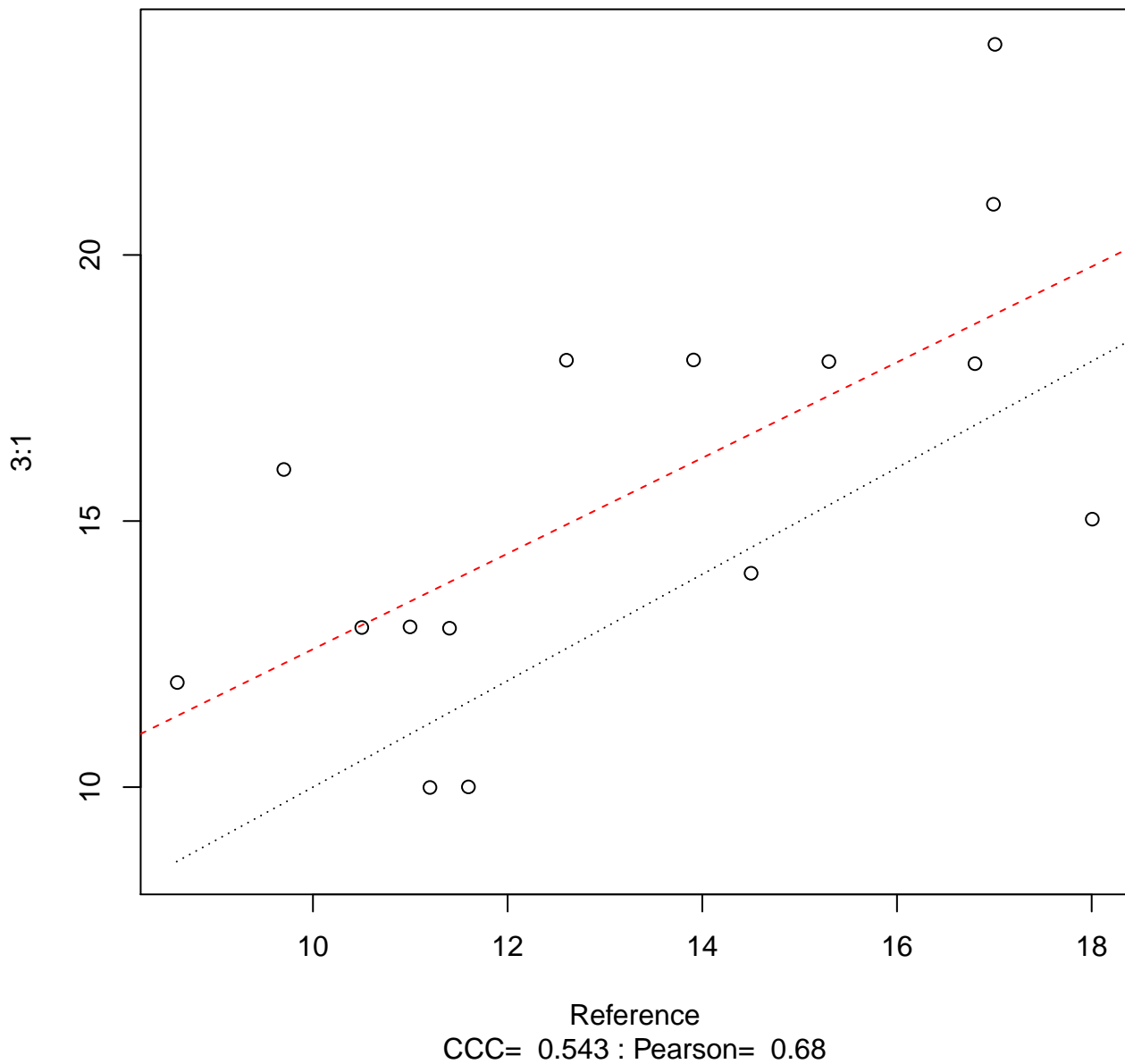


FU:2021:Visibility:Good

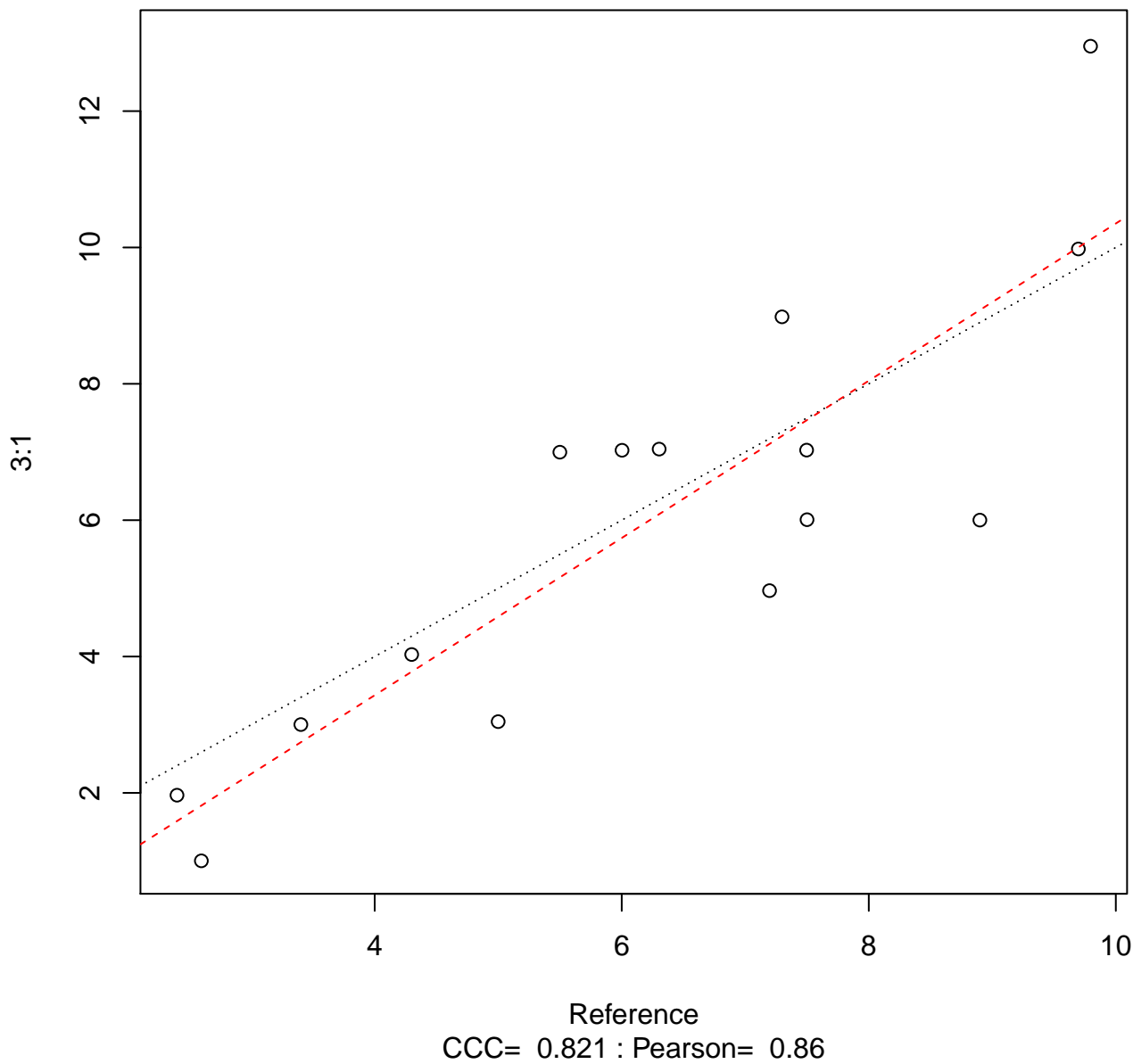


Reference
CCC= 0.889 : Pearson= 0.917

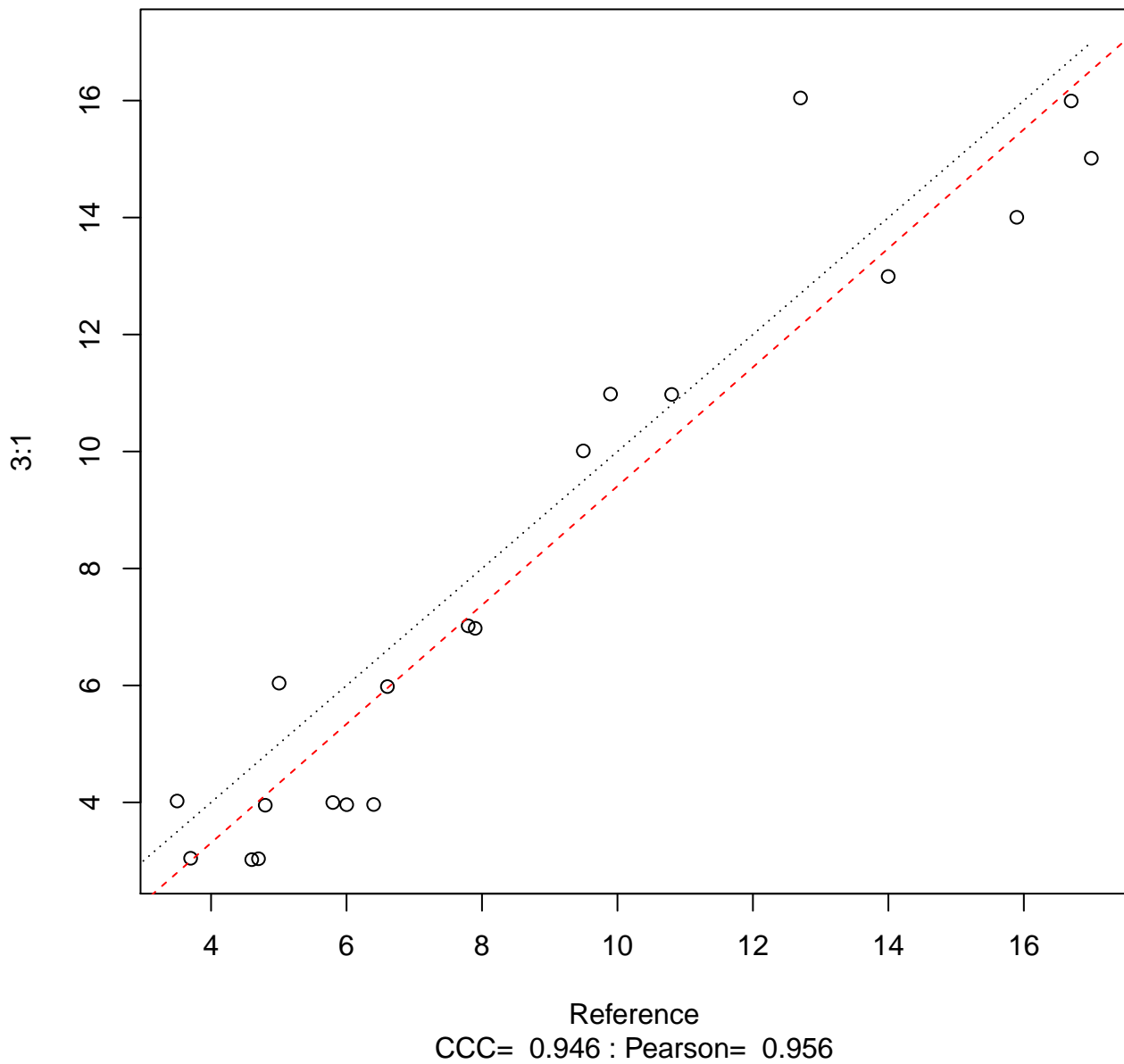
FU:2021:Density:High



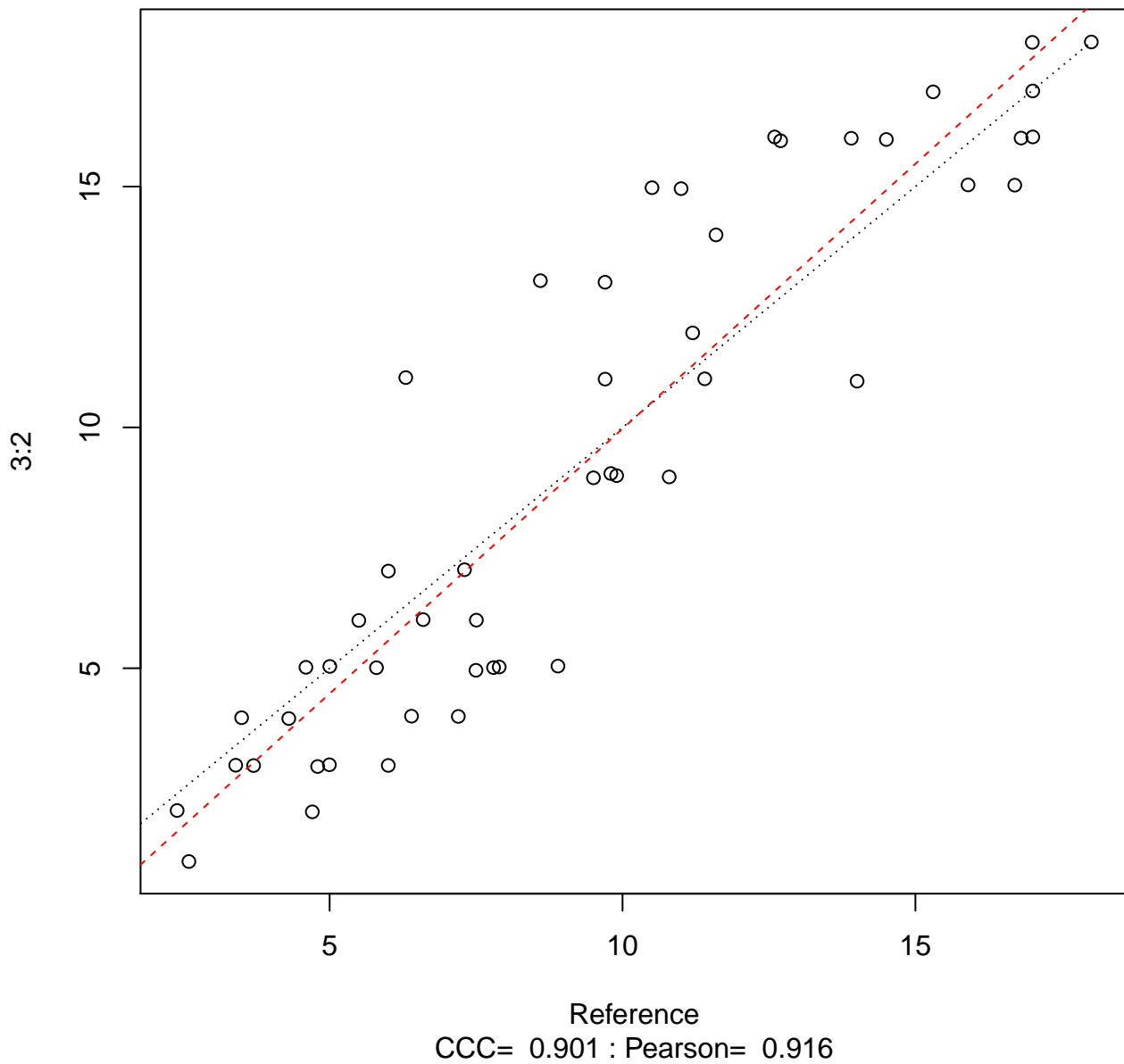
FU:2021:Density:Low



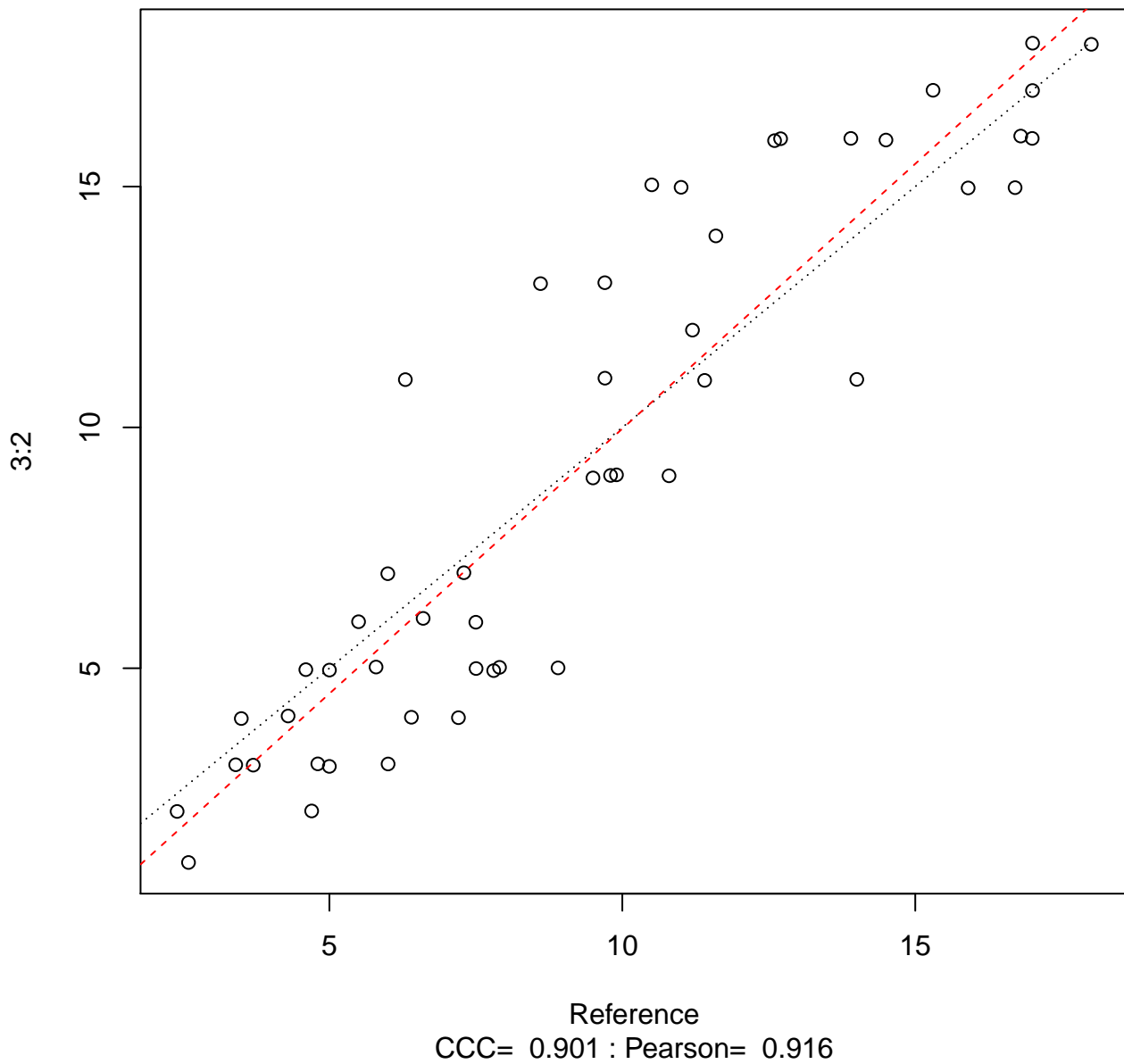
FU:2021:Density:Moderate



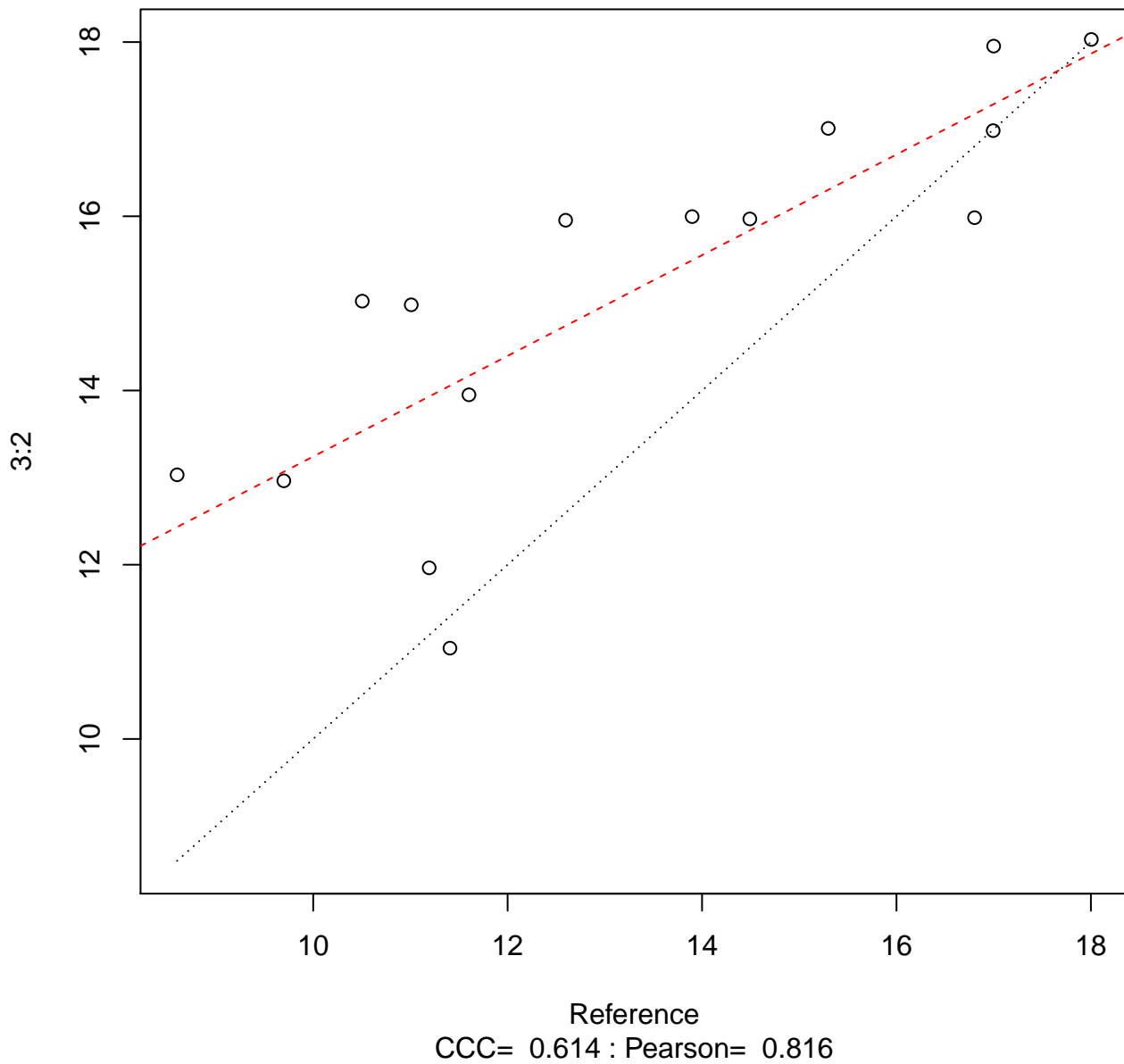
FU 2021 All pooled



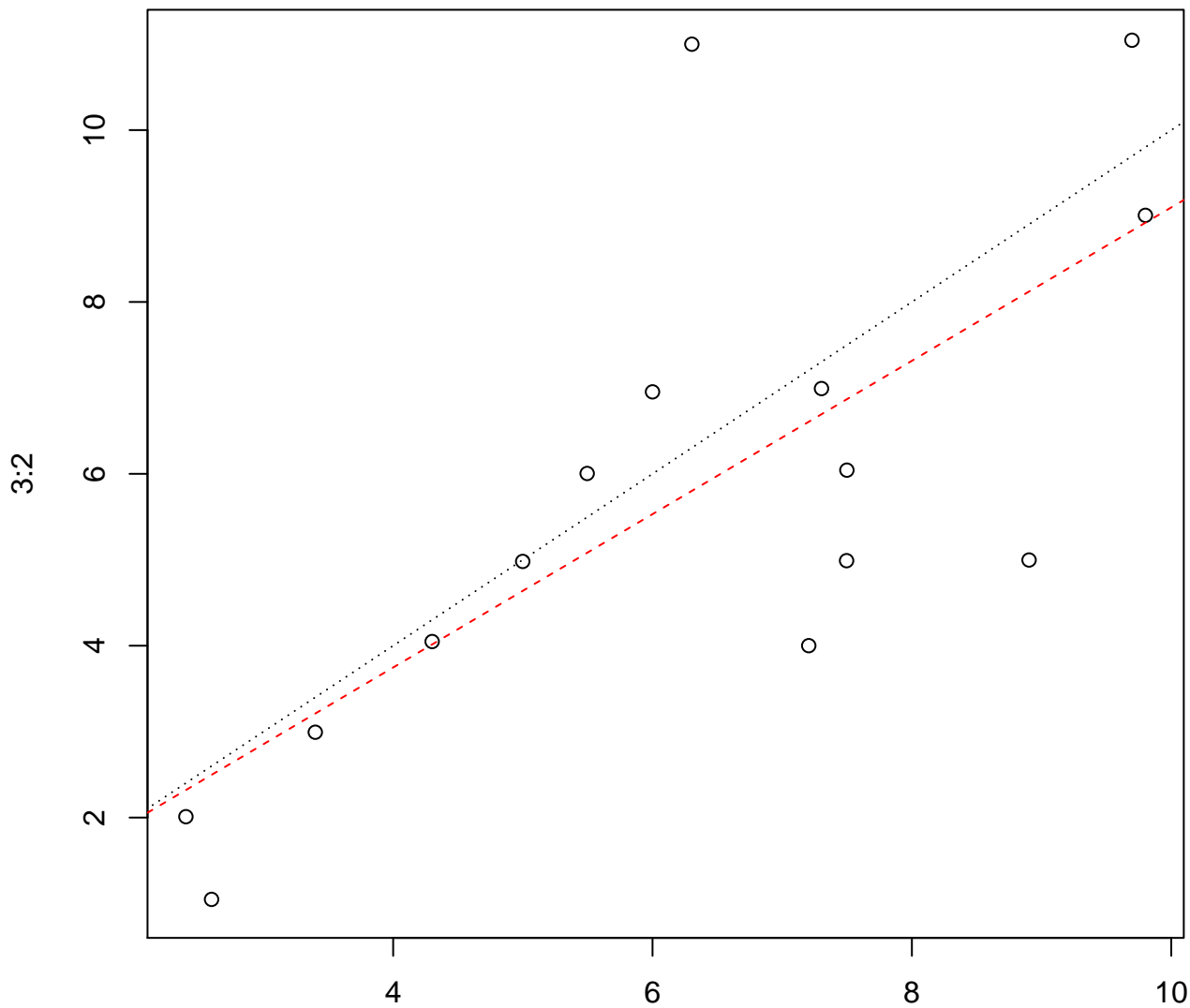
FU:2021:Visibility:Good



FU:2021:Density:High

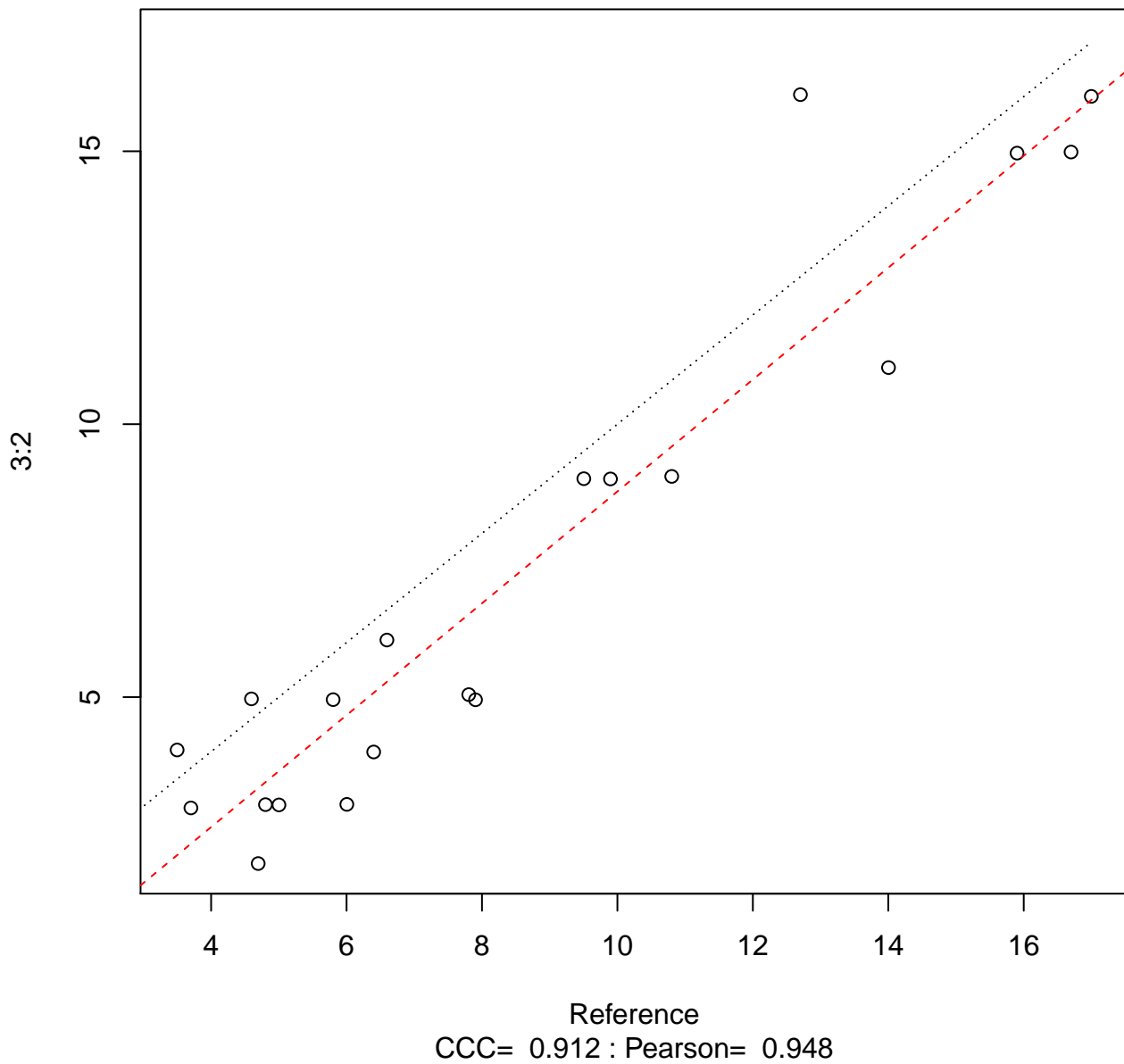


FU:2021:Density:Low

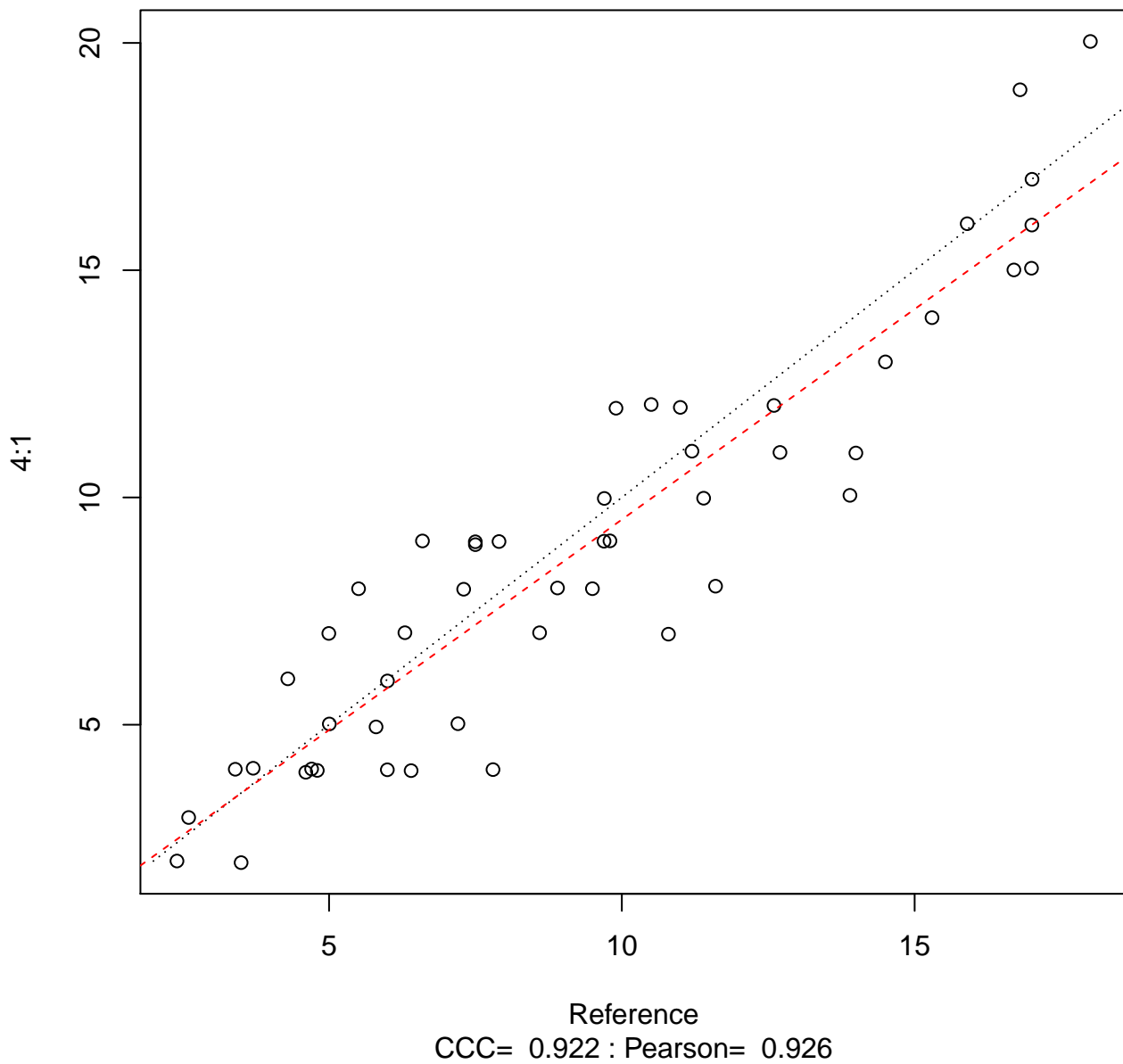


Reference
CCC= 0.693 : Pearson= 0.721

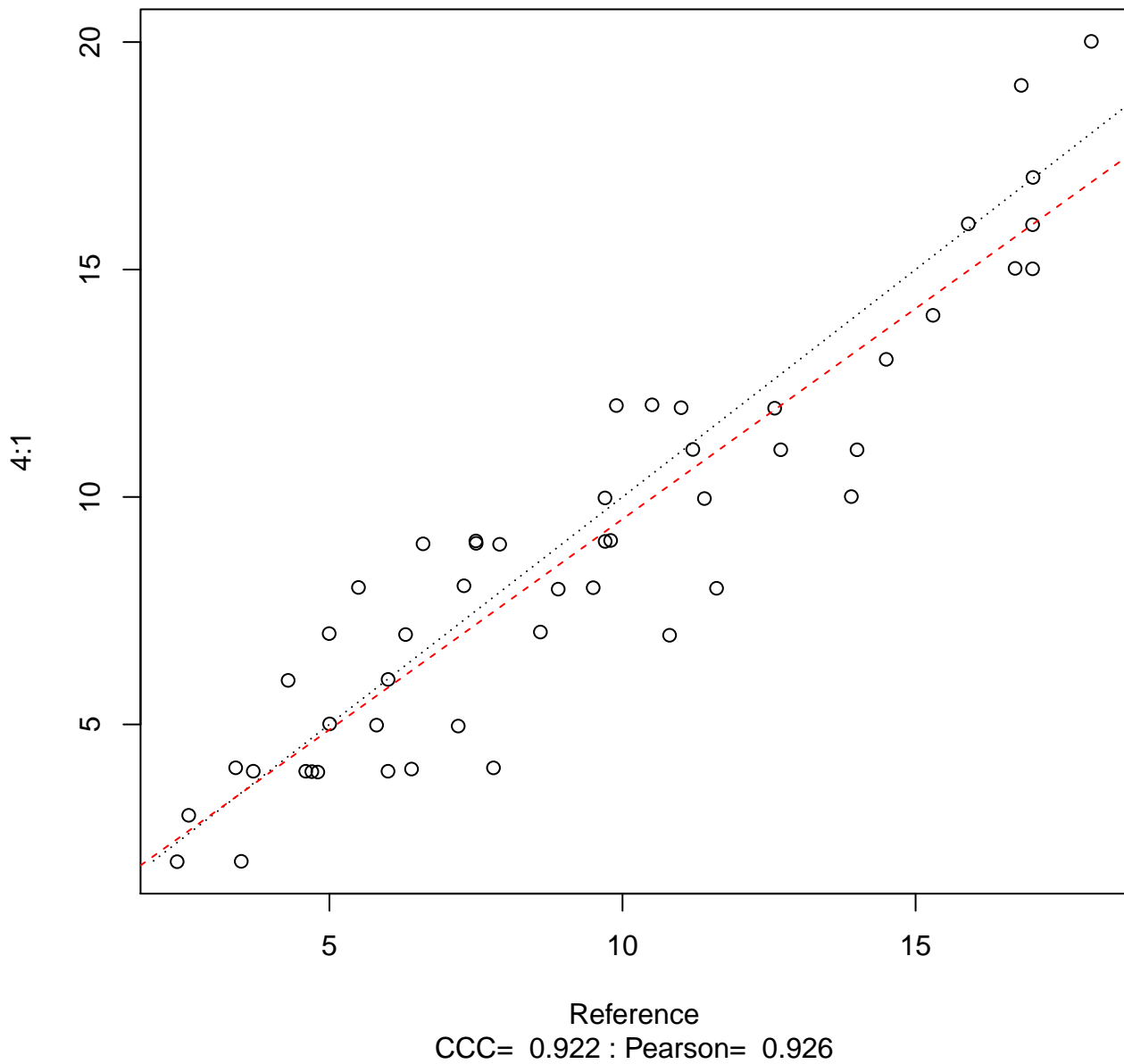
FU:2021:Density:Moderate



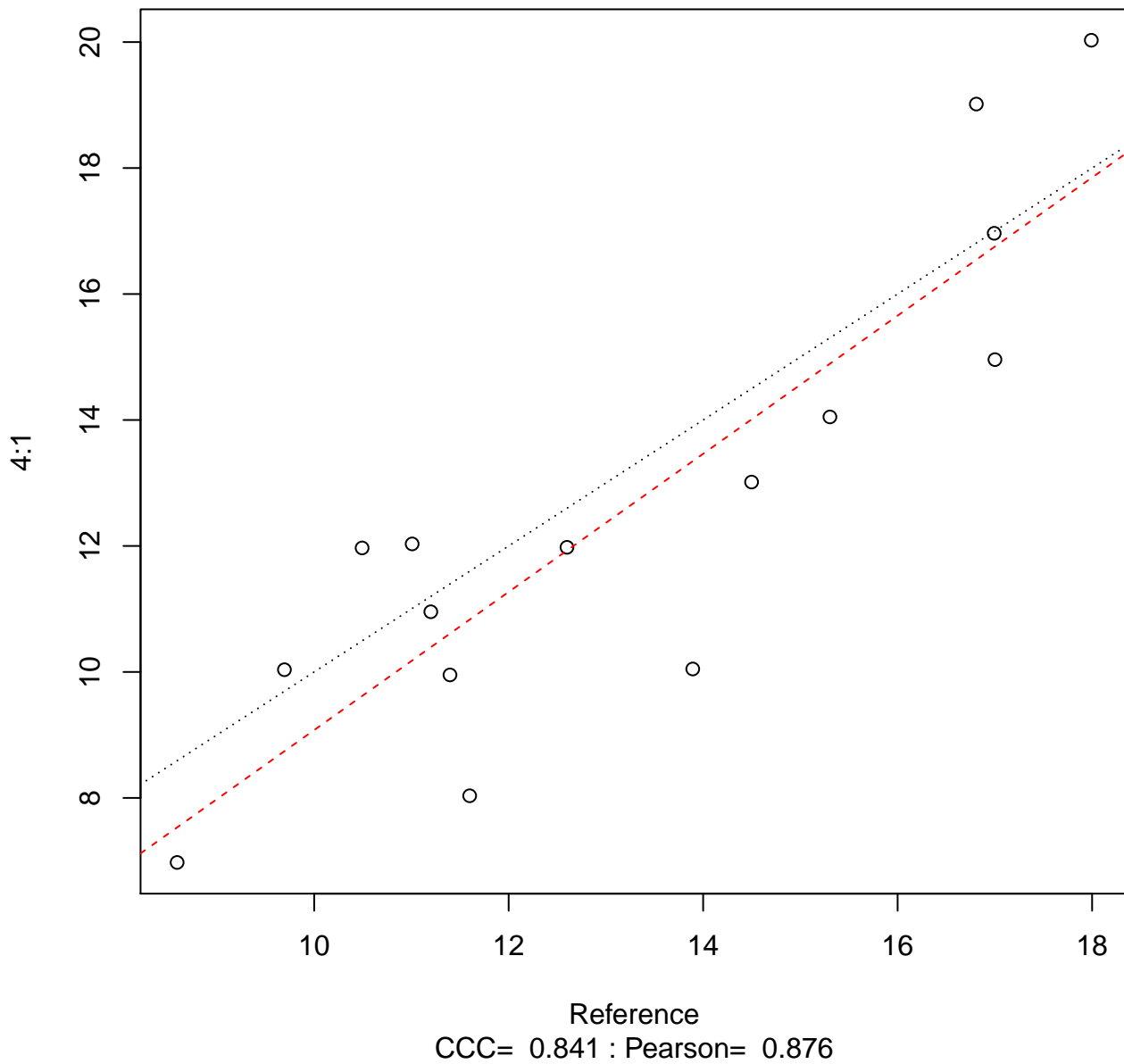
FU 2021 All pooled



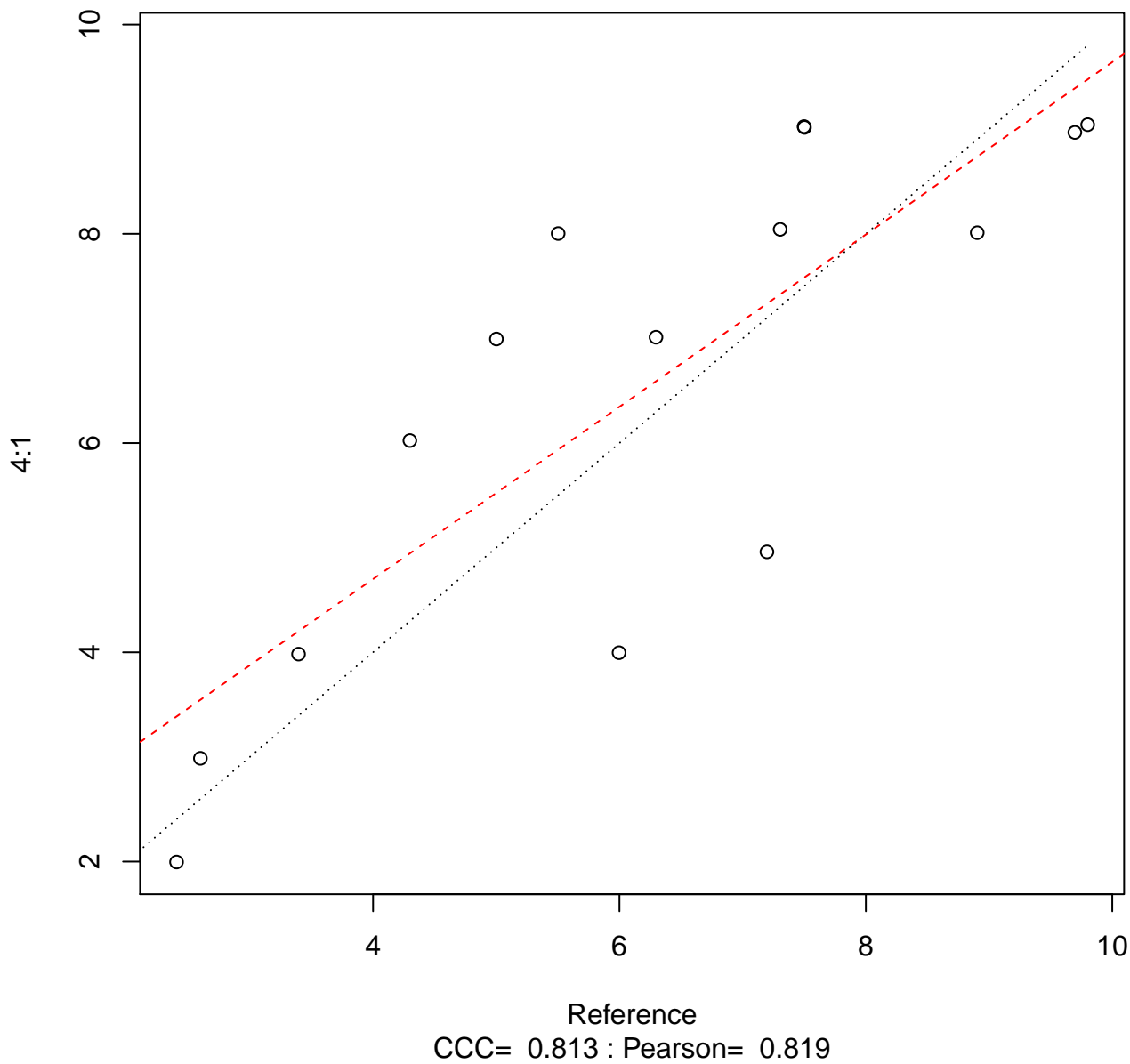
FU:2021:Visibility:Good



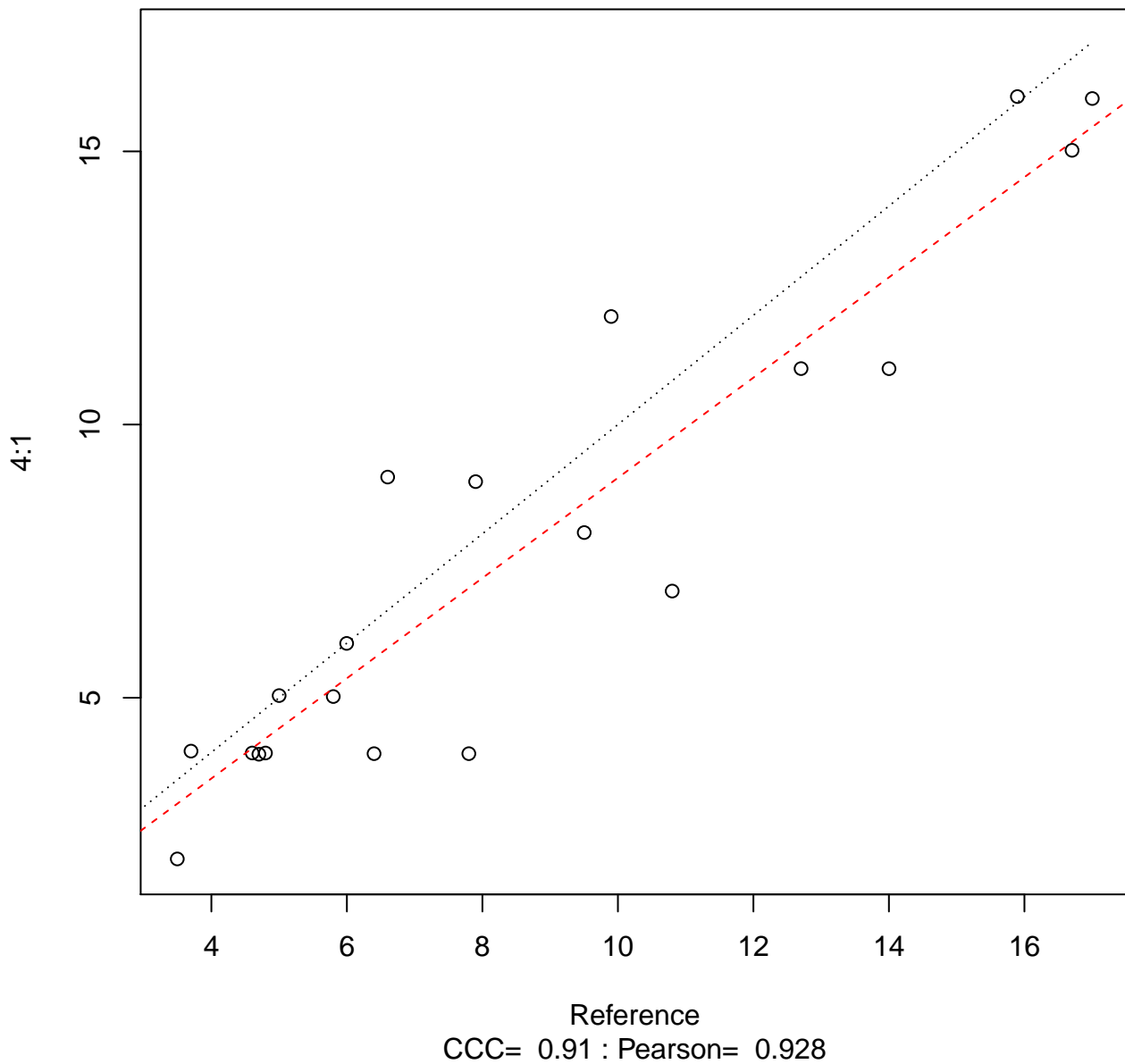
FU:2021:Density:High



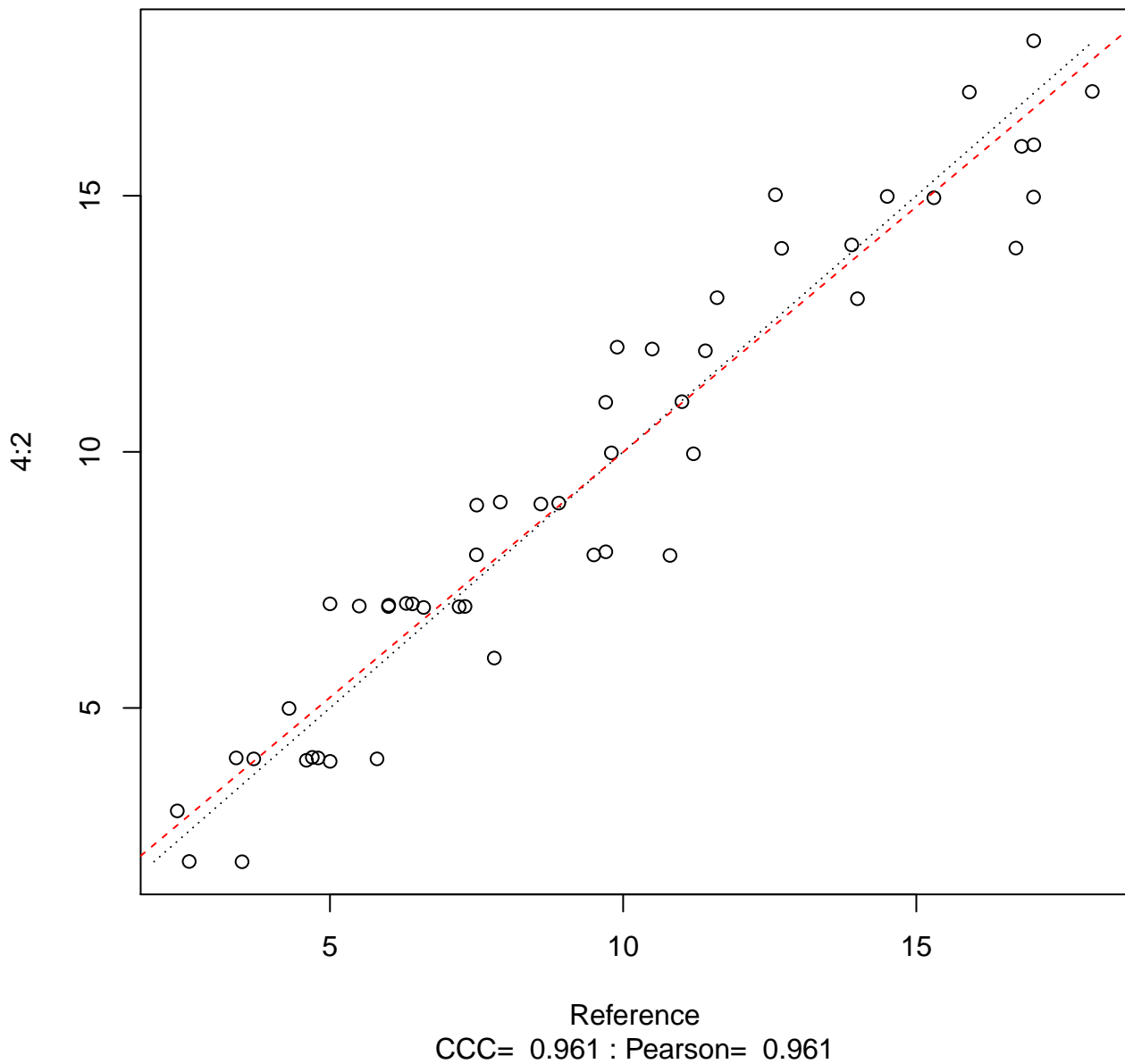
FU:2021:Density:Low



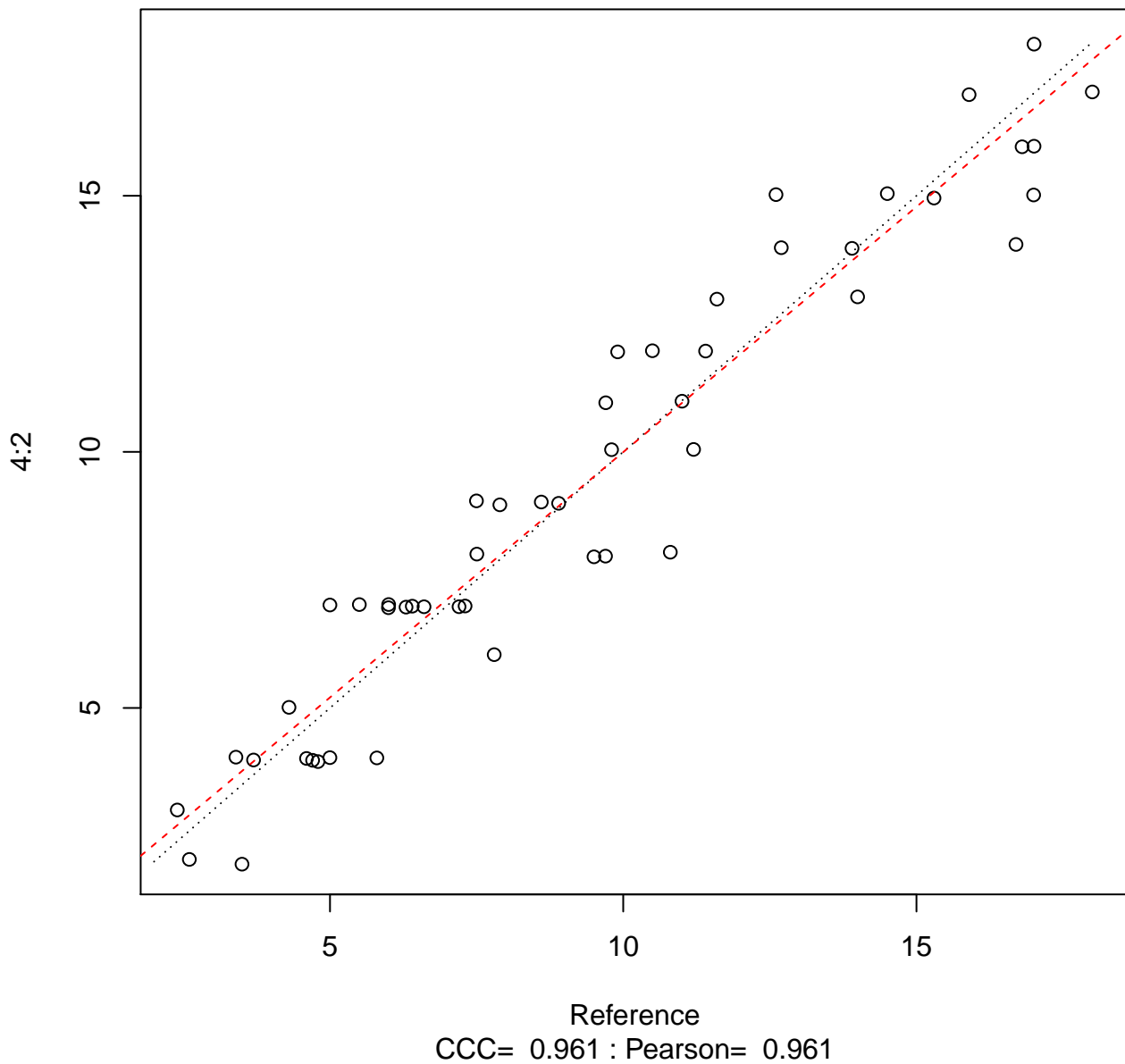
FU:2021:Density:Moderate



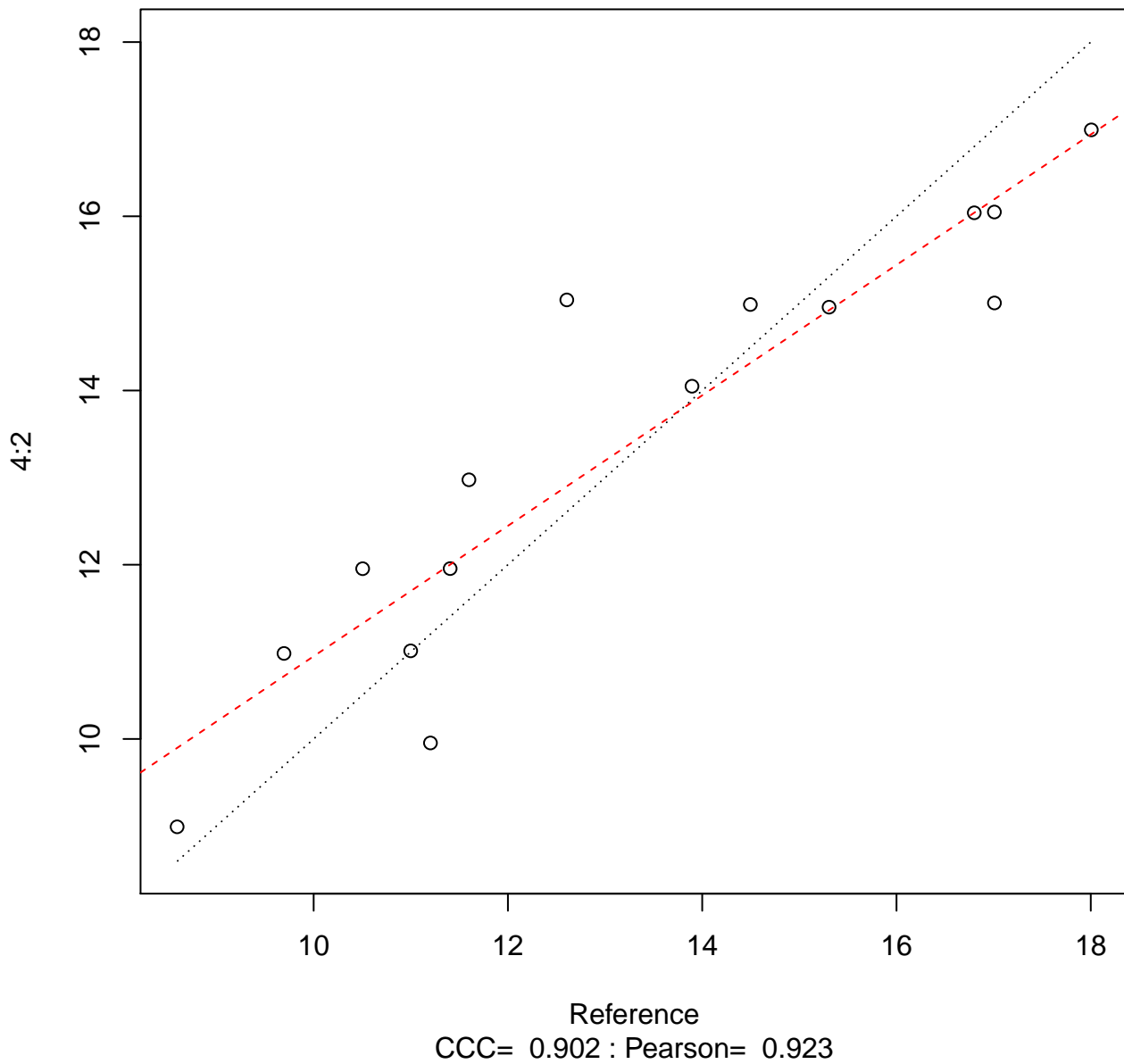
FU 2021 All pooled



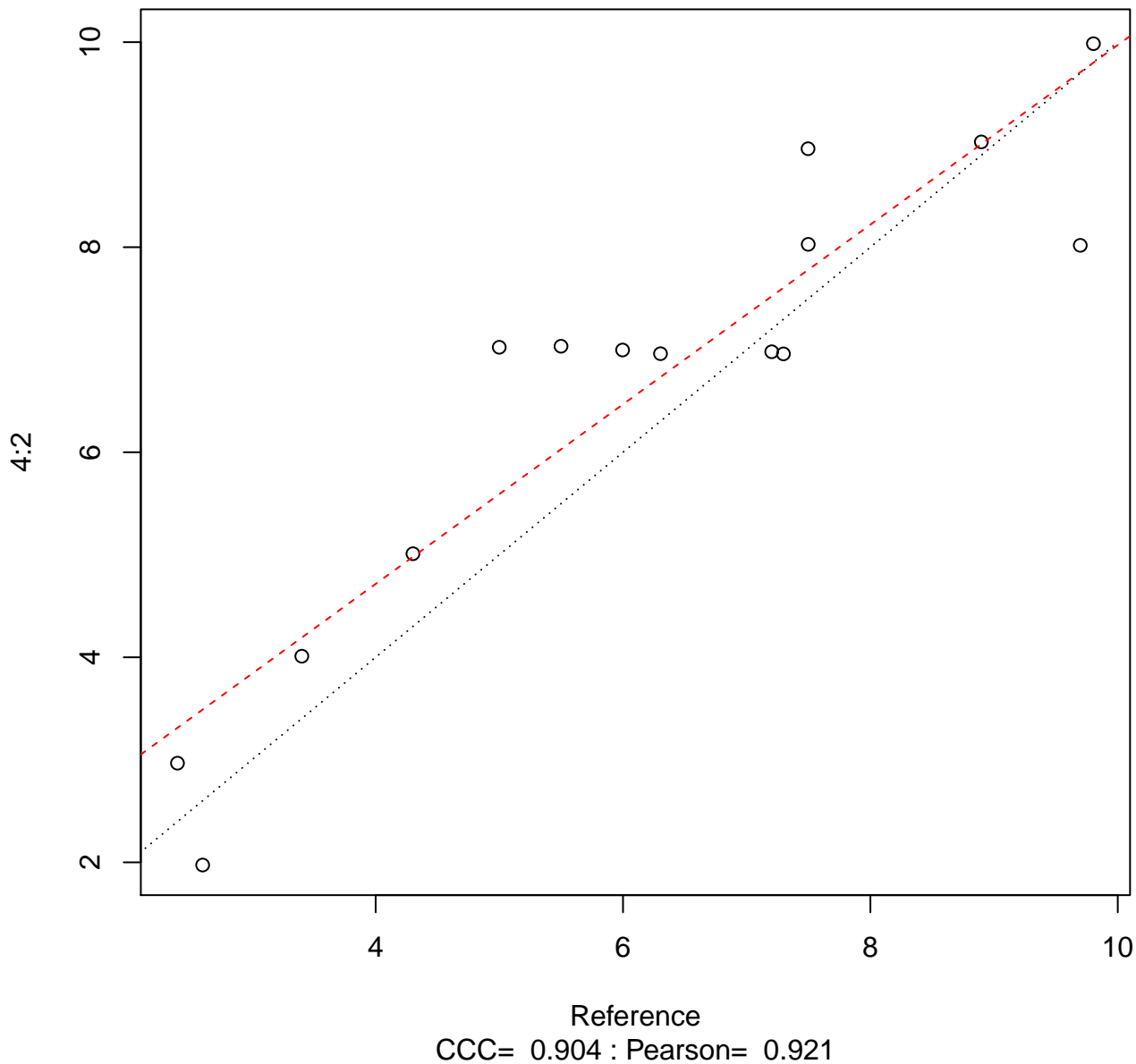
FU:2021:Visibility:Good



FU:2021:Density:High



FU:2021:Density:Low



FU:2021:Density:Moderate

