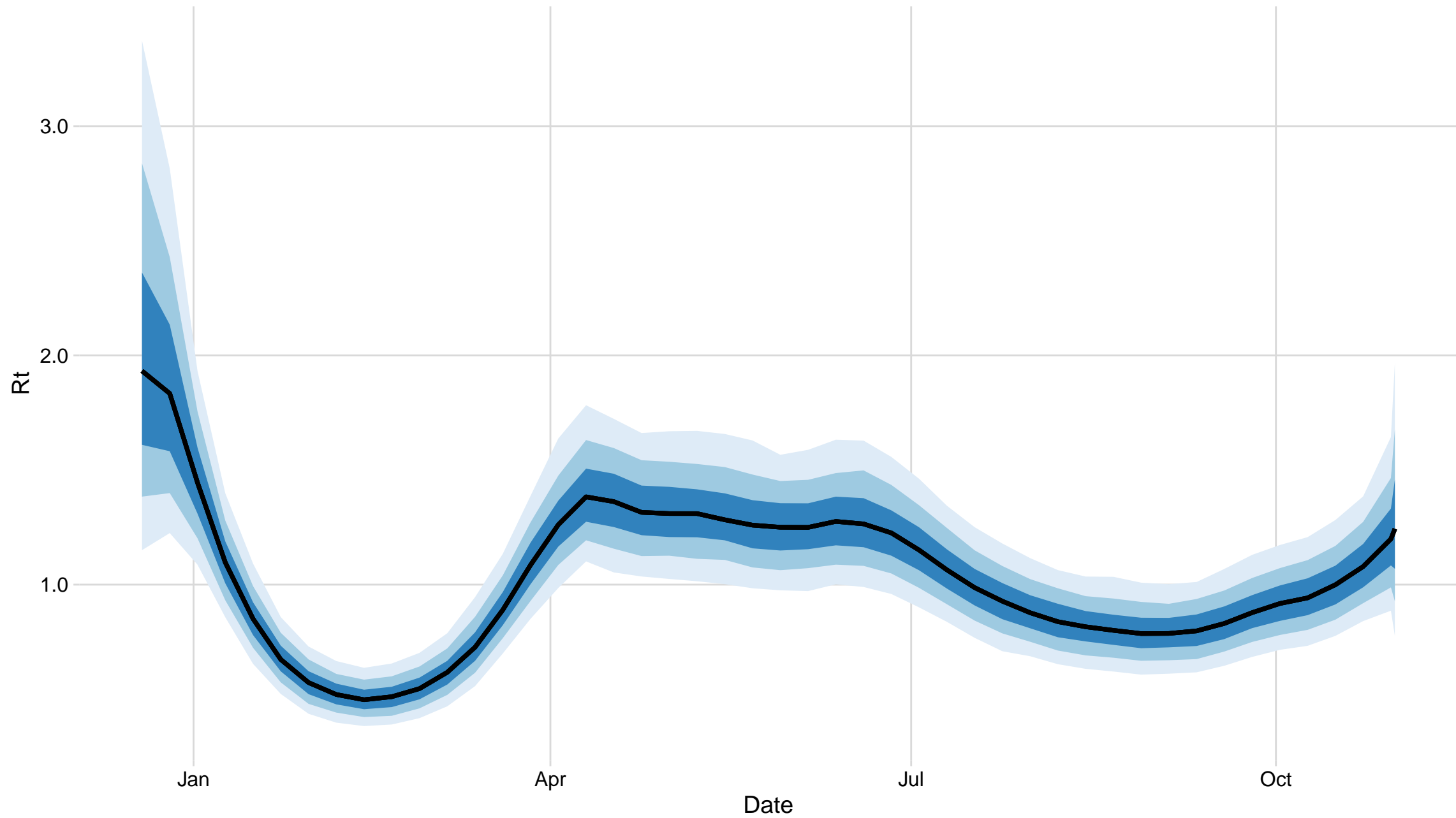


California

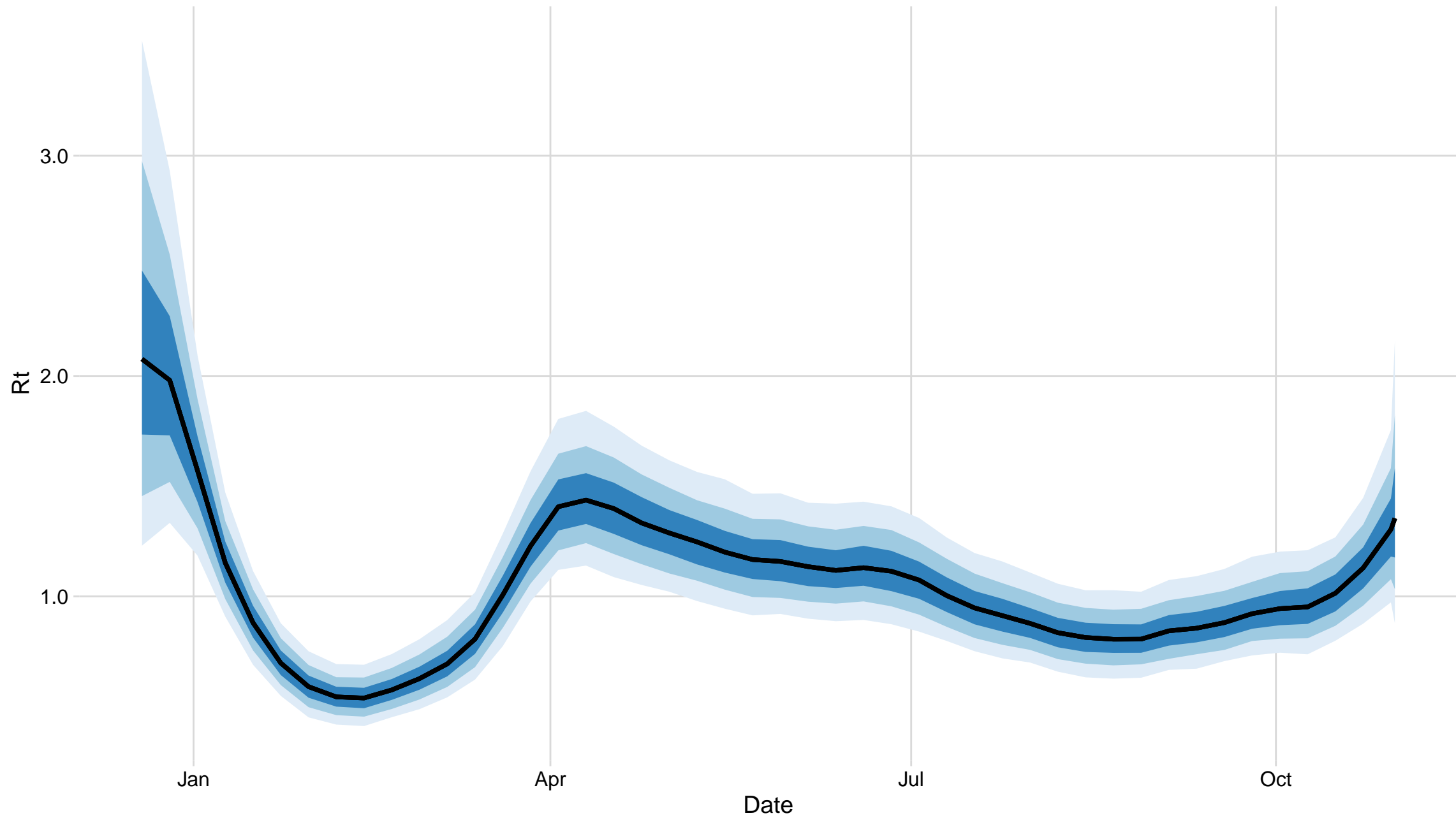
Estimated 2022-10-31



Credible Interval Width 50% 80% 95%

Alameda County

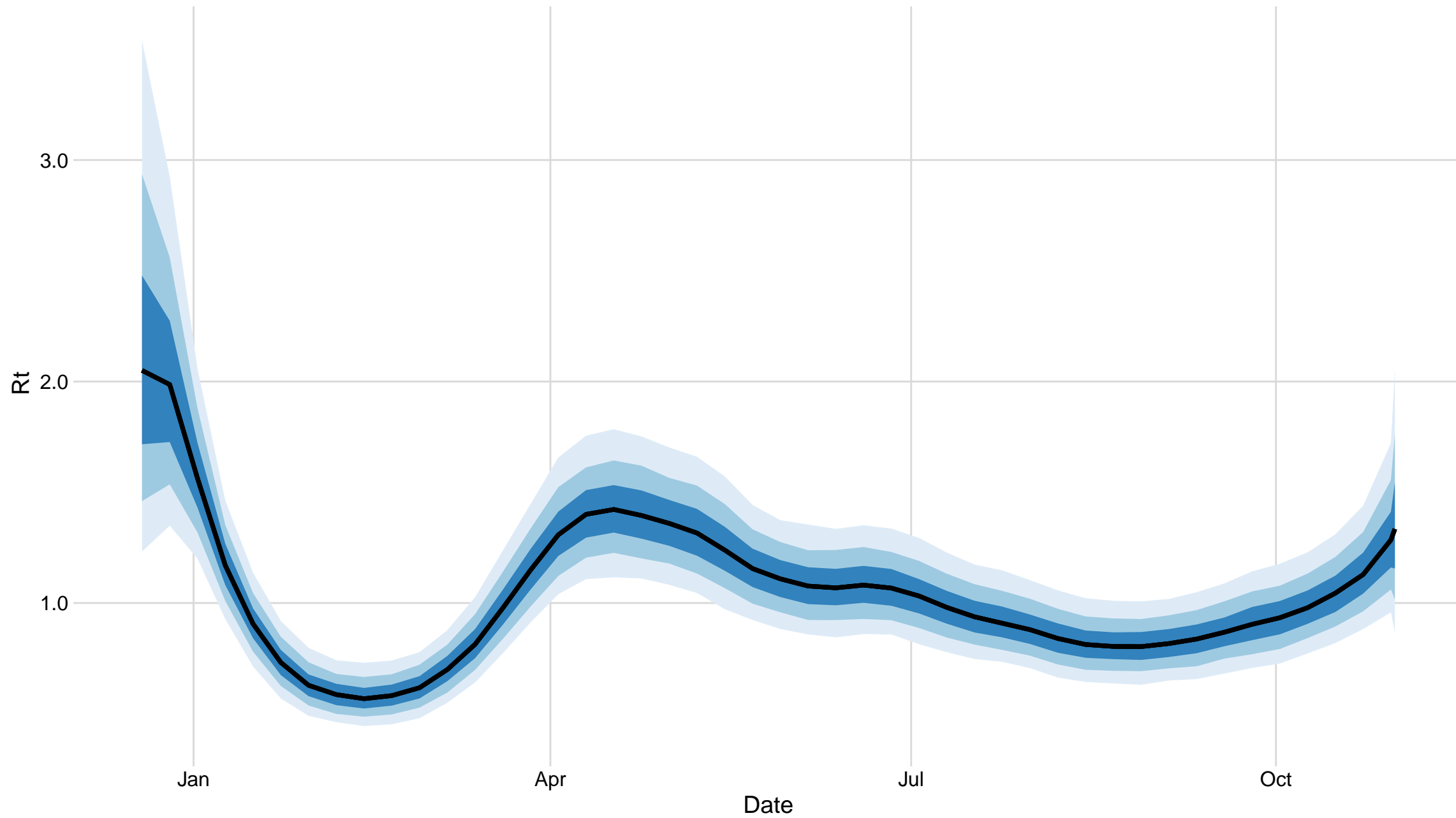
Estimated 2022-10-31



Credible Interval Width 50% 80% 95%

Contra Costa County

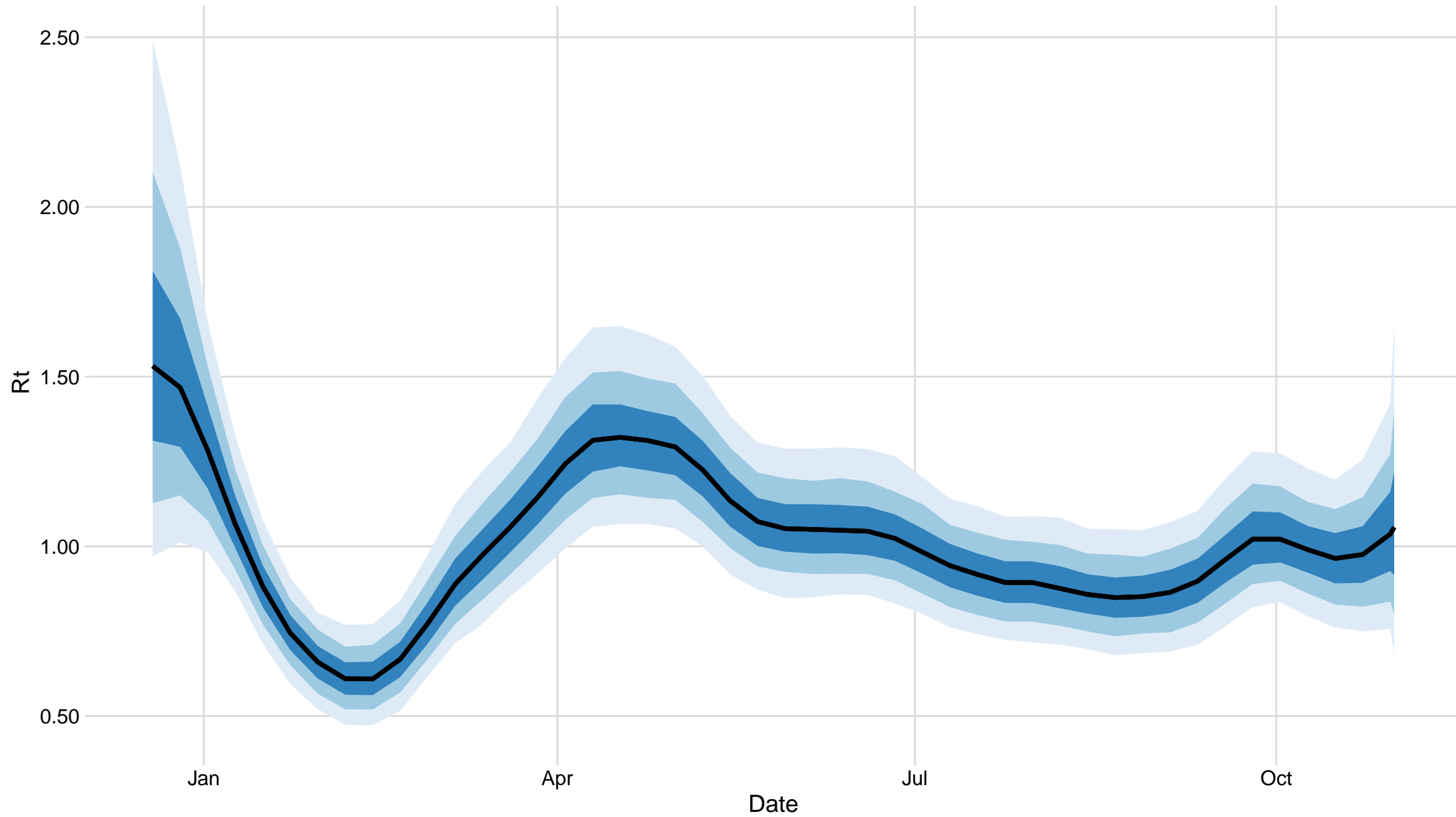
Estimated 2022-10-31



Credible Interval Width 50% 80% 95%

Marin County

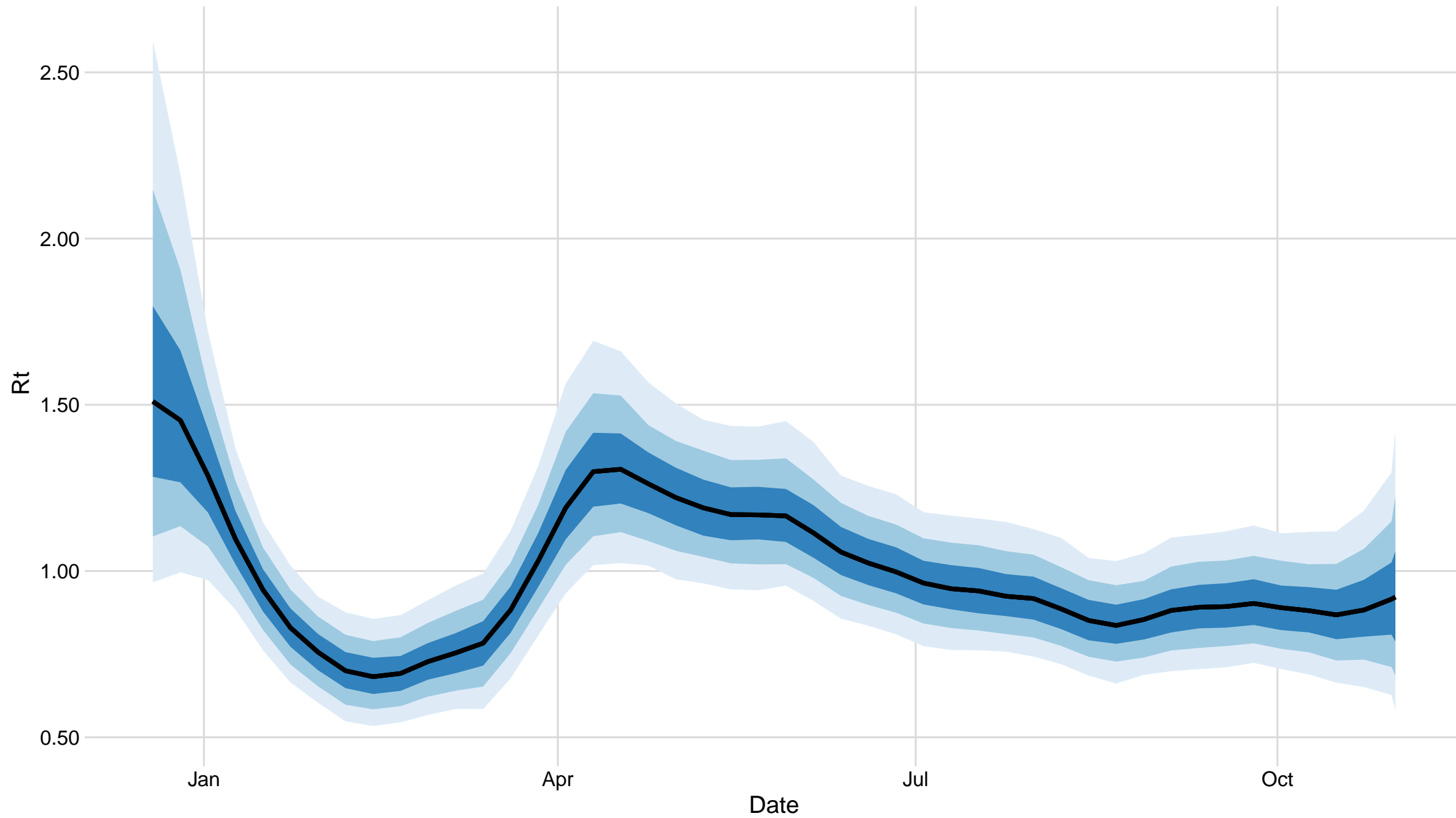
Estimated 2022-10-31



Credible Interval Width 50% 80% 95%

Napa County

Estimated 2022-10-31

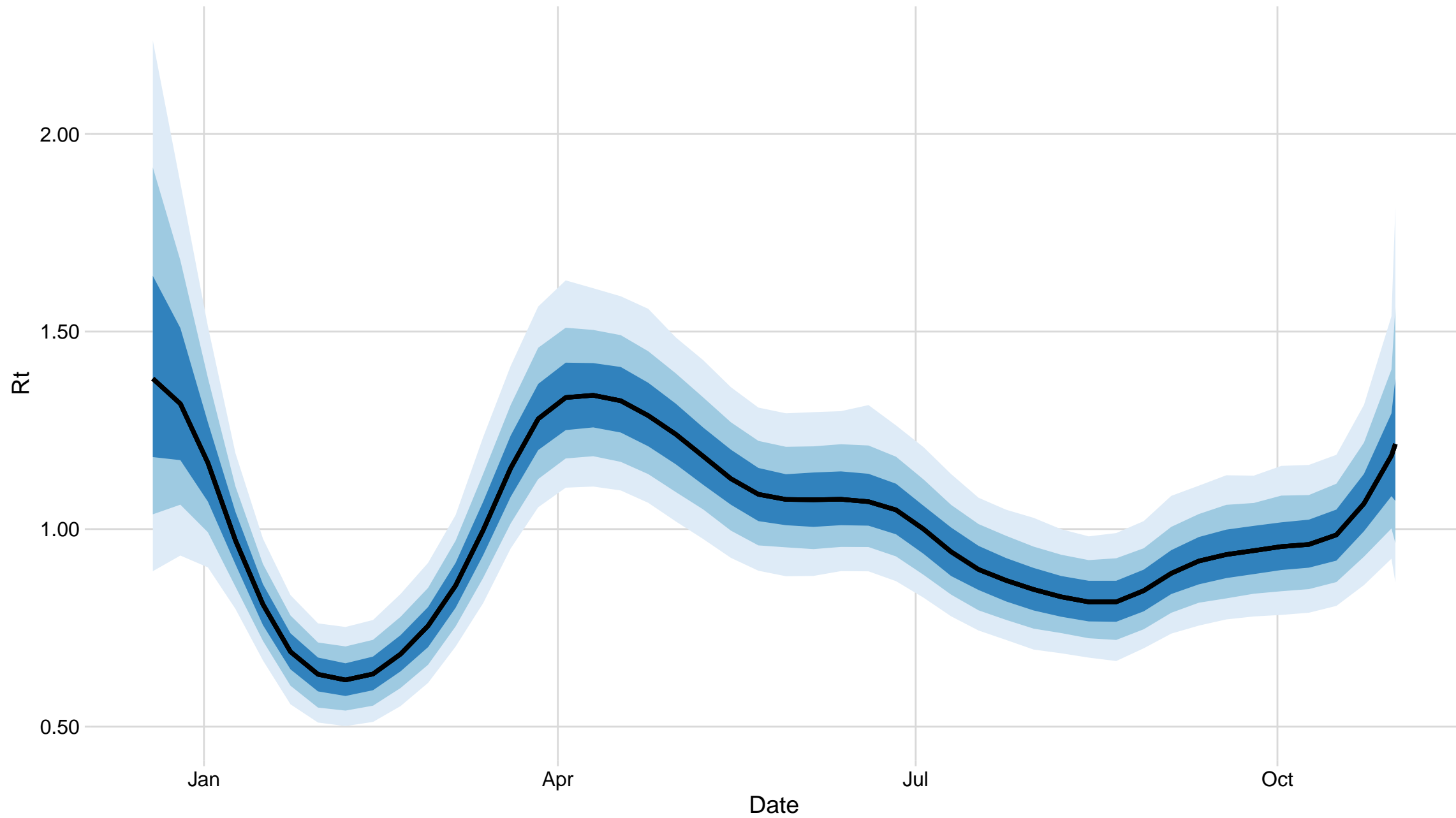


Credible Interval Width

50%	80%	95%
-----	-----	-----

San Francisco County

Estimated 2022-10-31

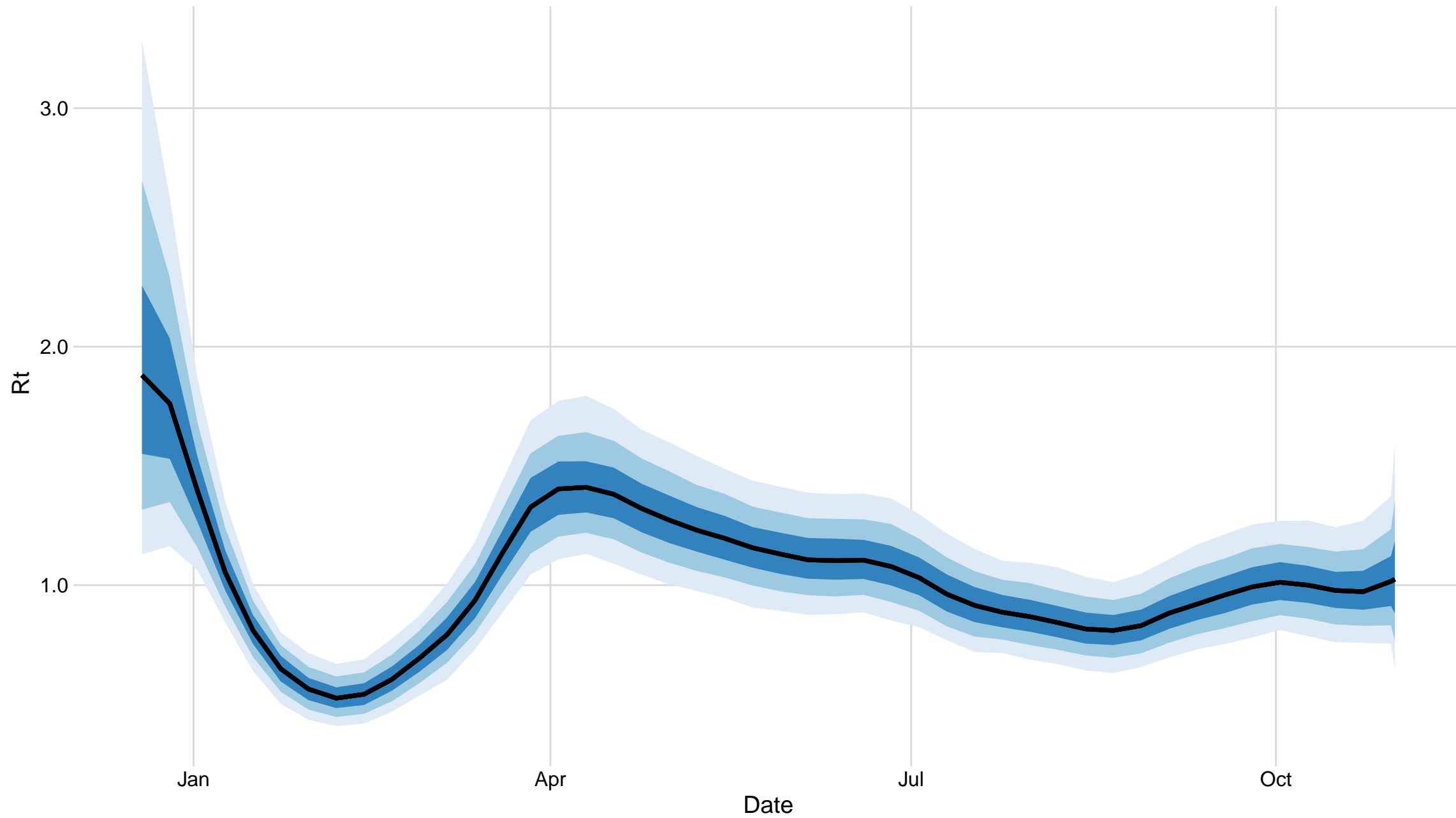


Credible Interval Width

50%	80%	95%
-----	-----	-----

San Mateo County

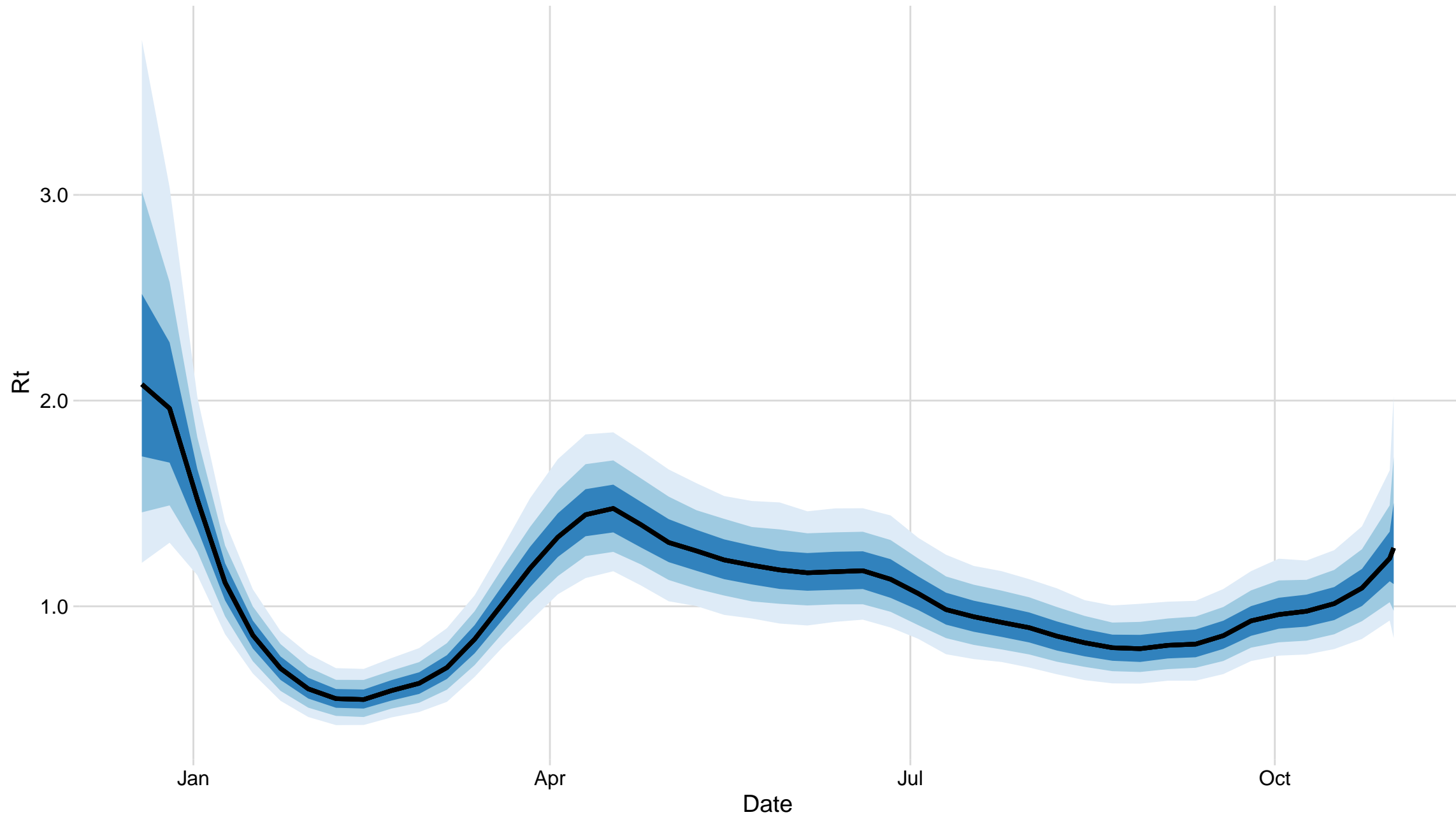
Estimated 2022-10-31



Credible Interval Width 50% 80% 95%

Santa Clara County

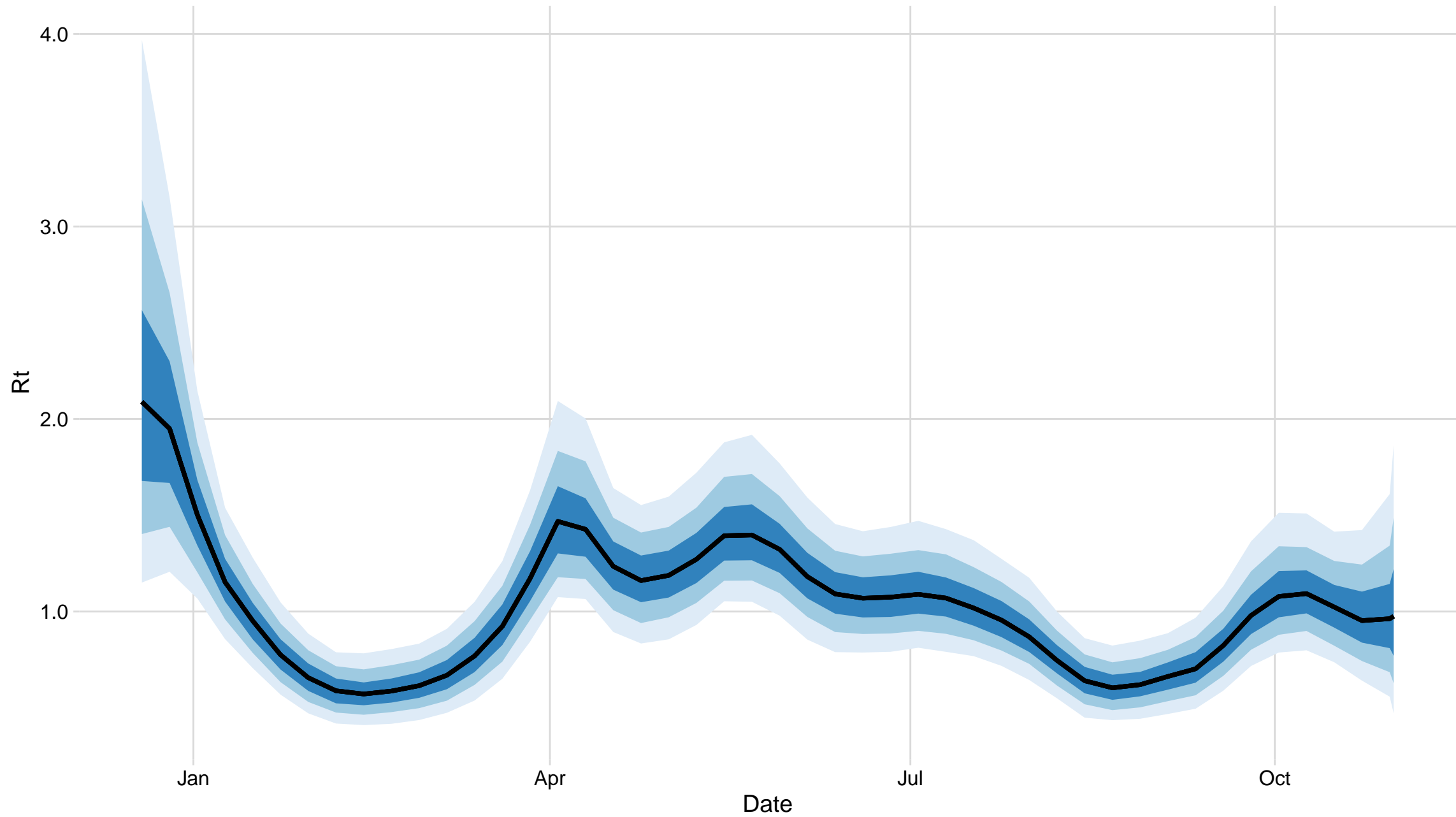
Estimated 2022-10-31



Credible Interval Width 50% 80% 95%

Santa Cruz County

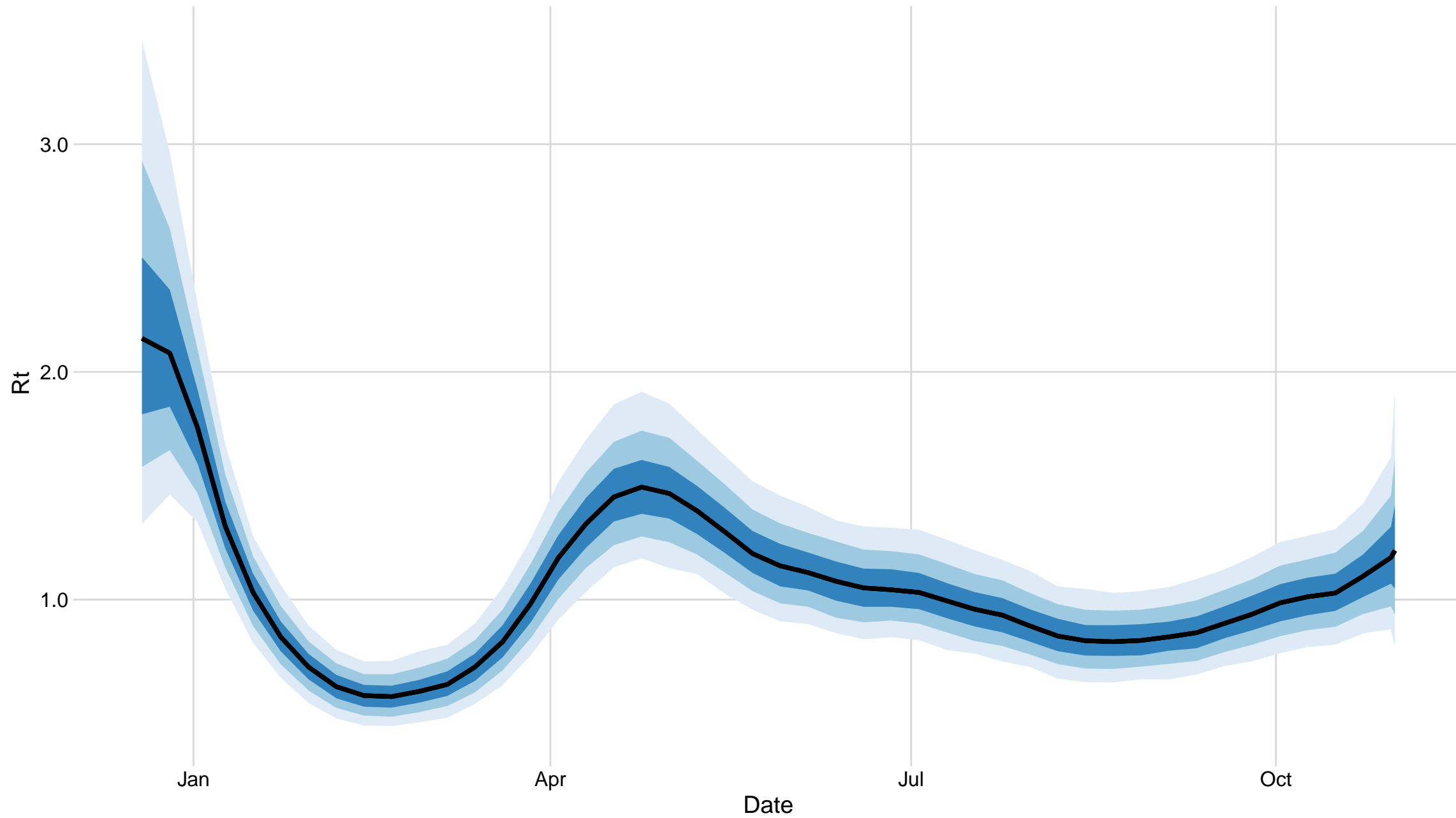
Estimated 2022-10-31



Credible Interval Width 50% 80% 95%

Solano County

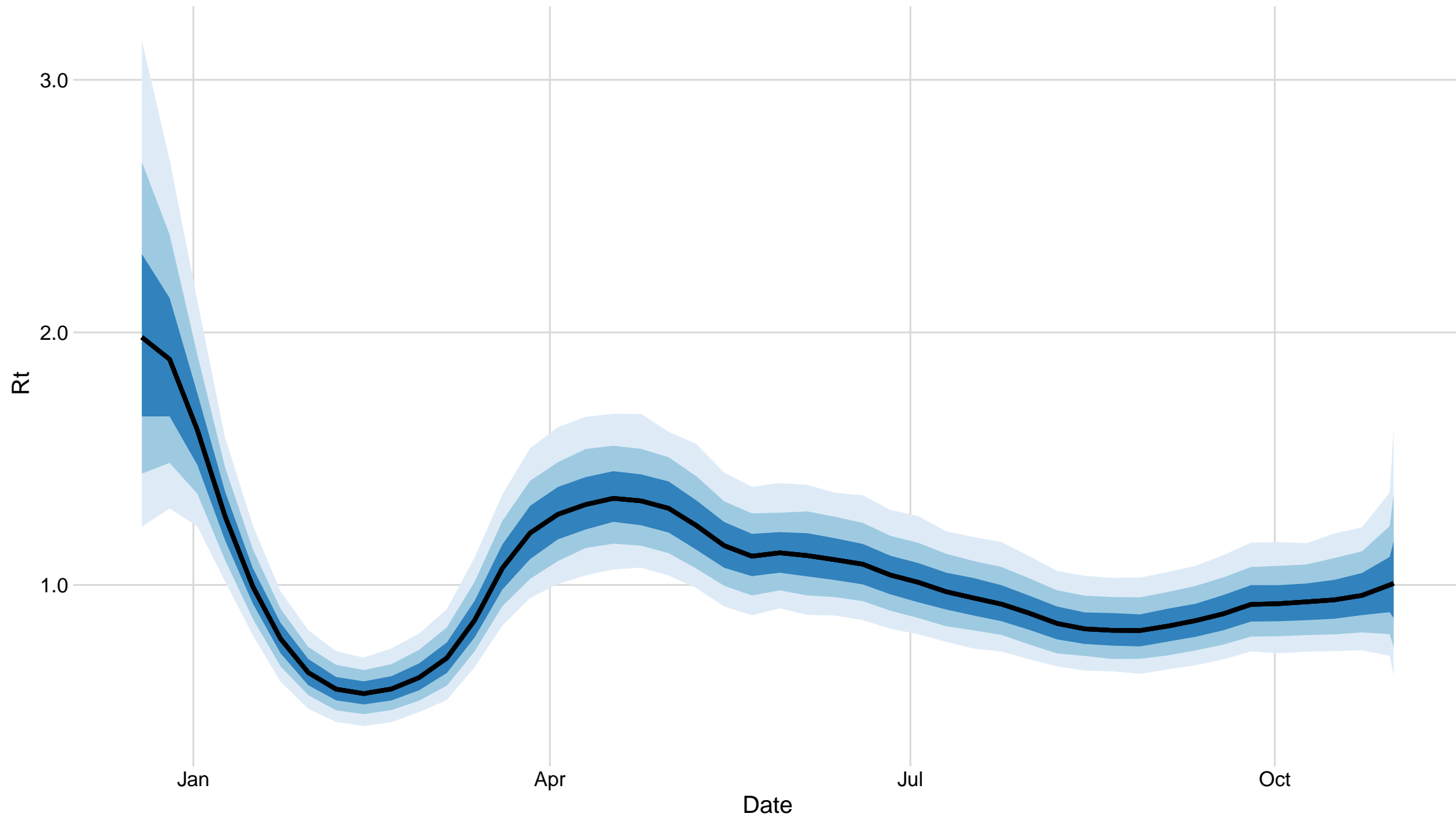
Estimated 2022-10-31



Credible Interval Width 50% 80% 95%

Sonoma County

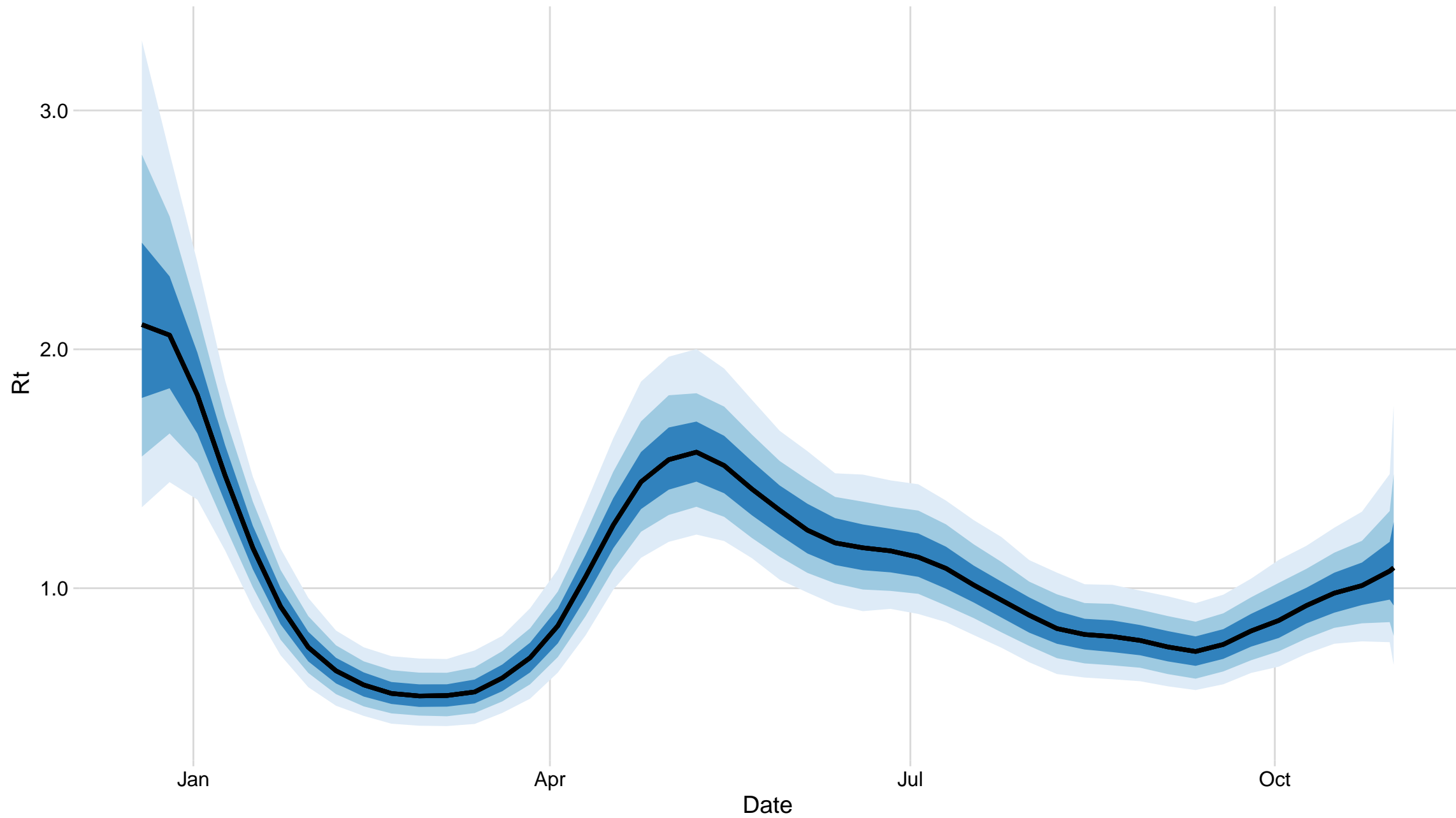
Estimated 2022-10-31



Credible Interval Width 50% 80% 95%

Fresno County

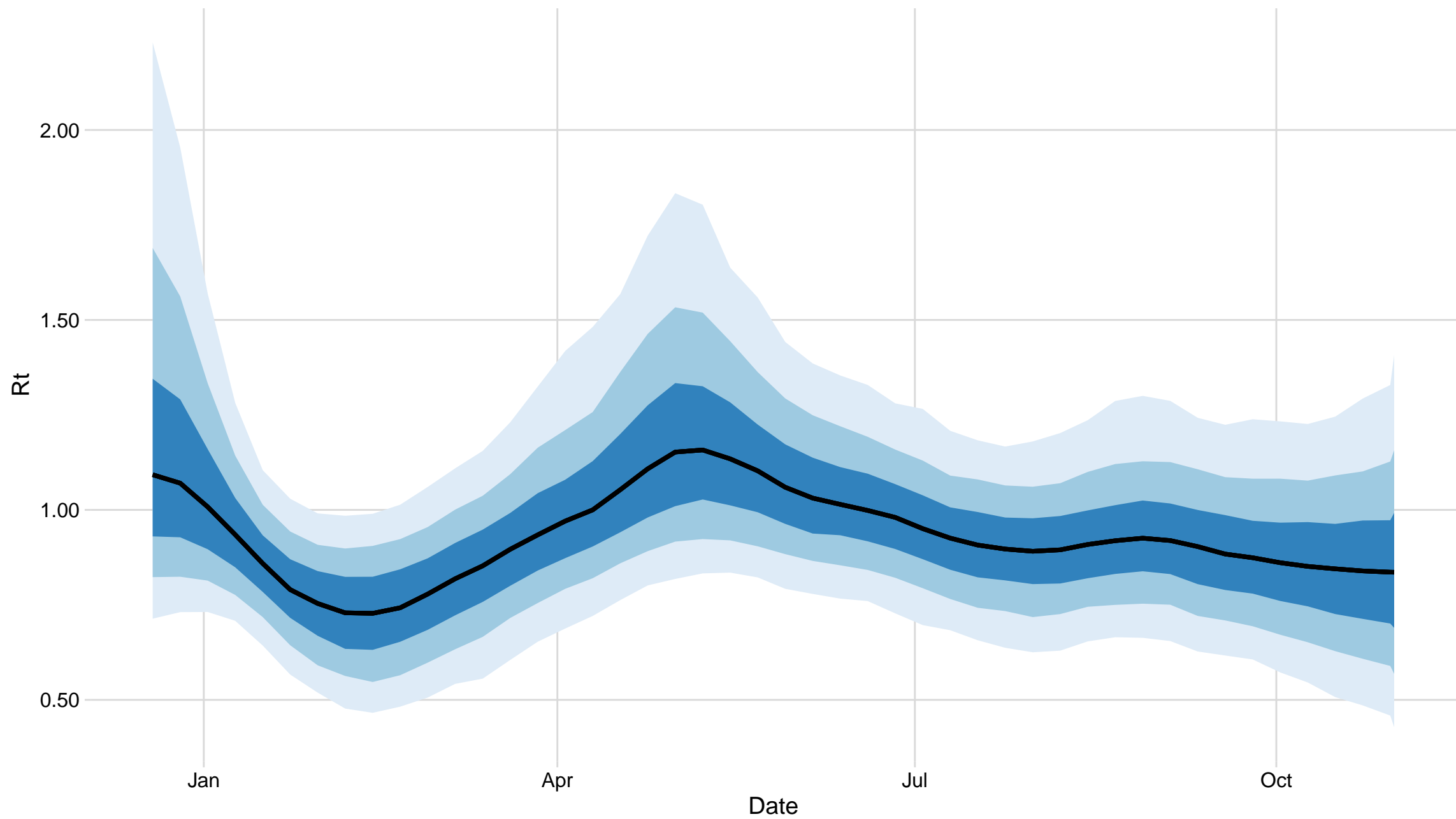
Estimated 2022-10-31



Credible Interval Width 50% 80% 95%

Inyo County

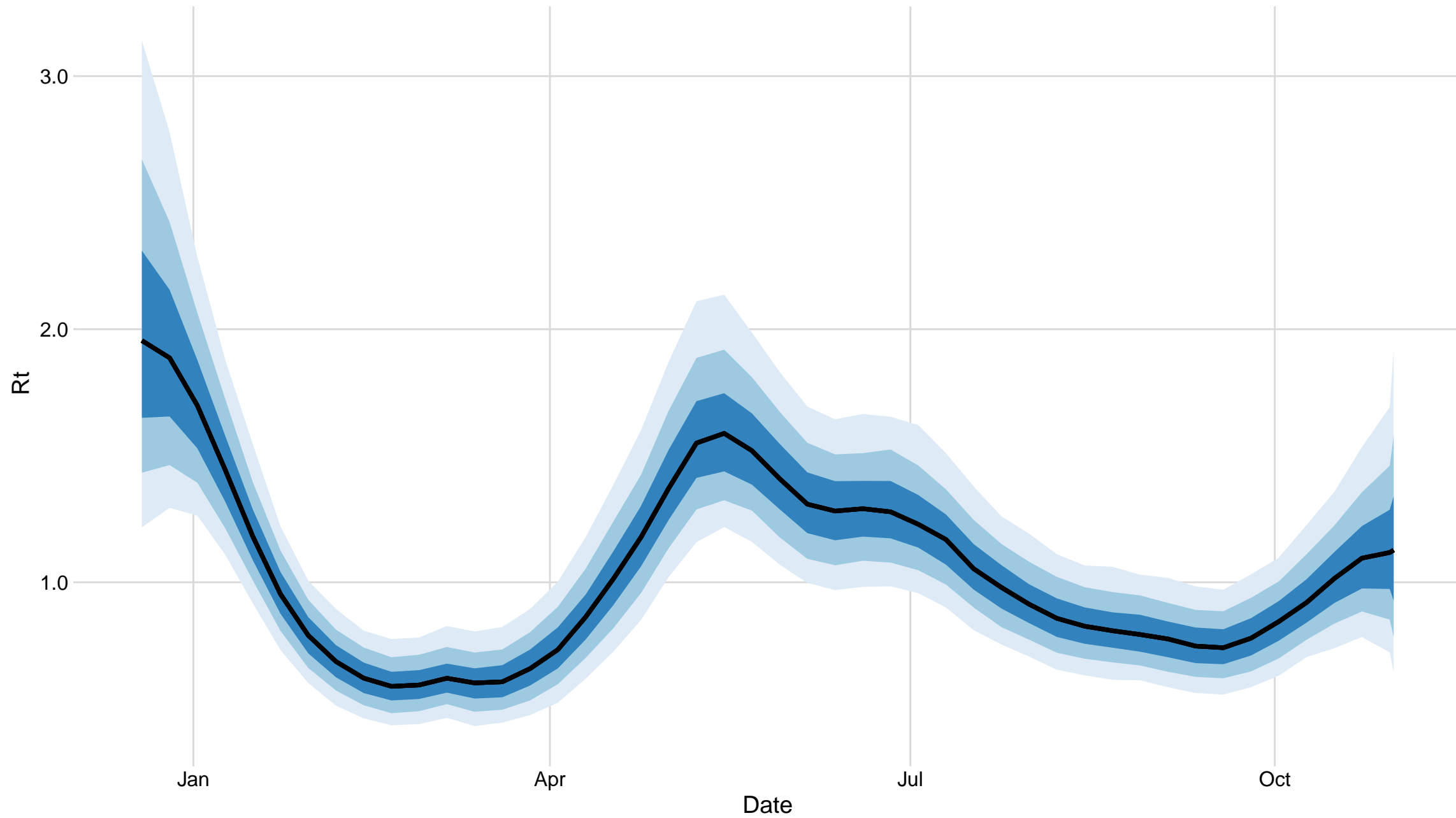
Estimated 2022-10-31



Credible Interval Width 50% 80% 95%

Kings County

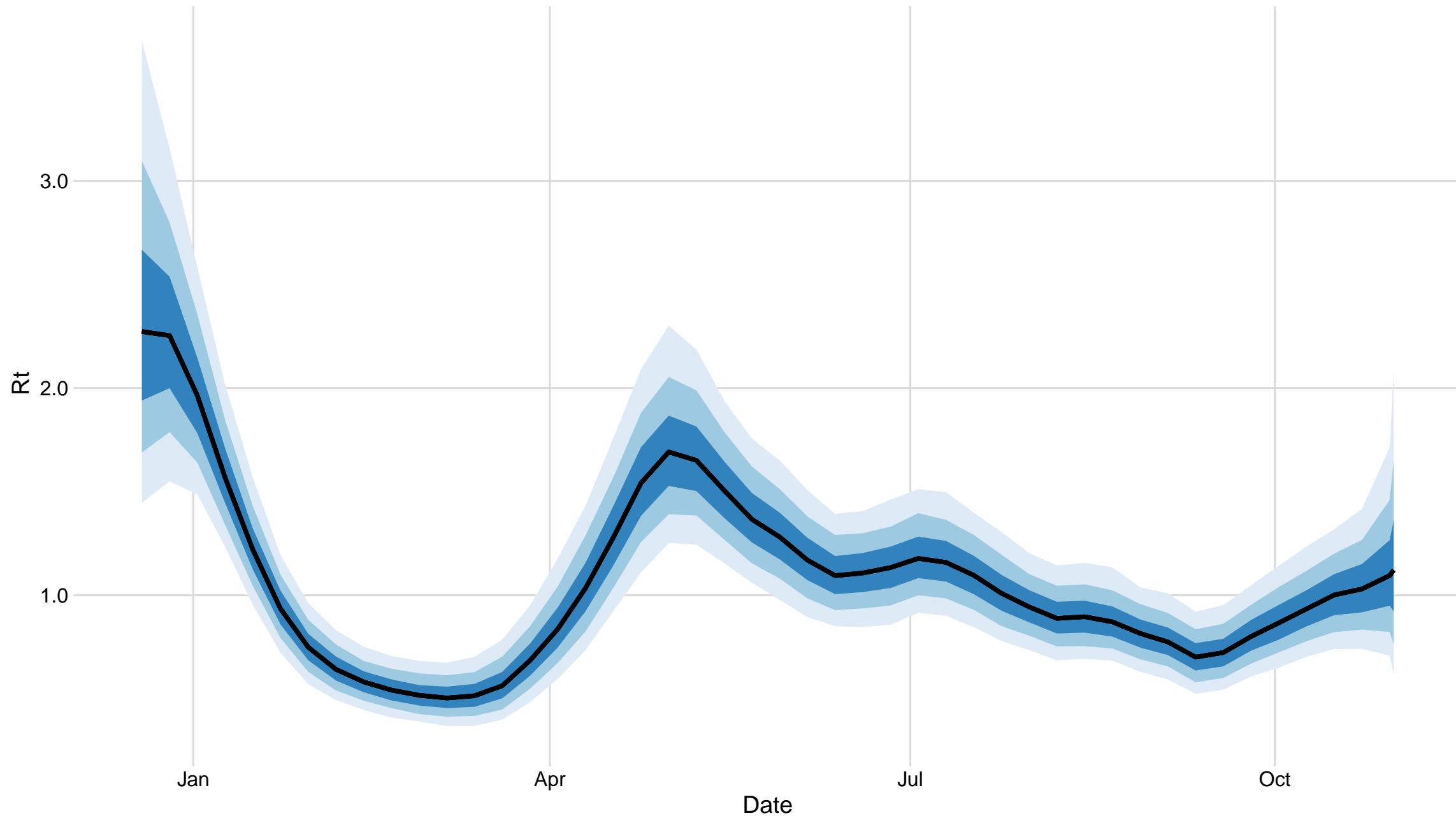
Estimated 2022-10-31



Credible Interval Width 50% 80% 95%

Madera County

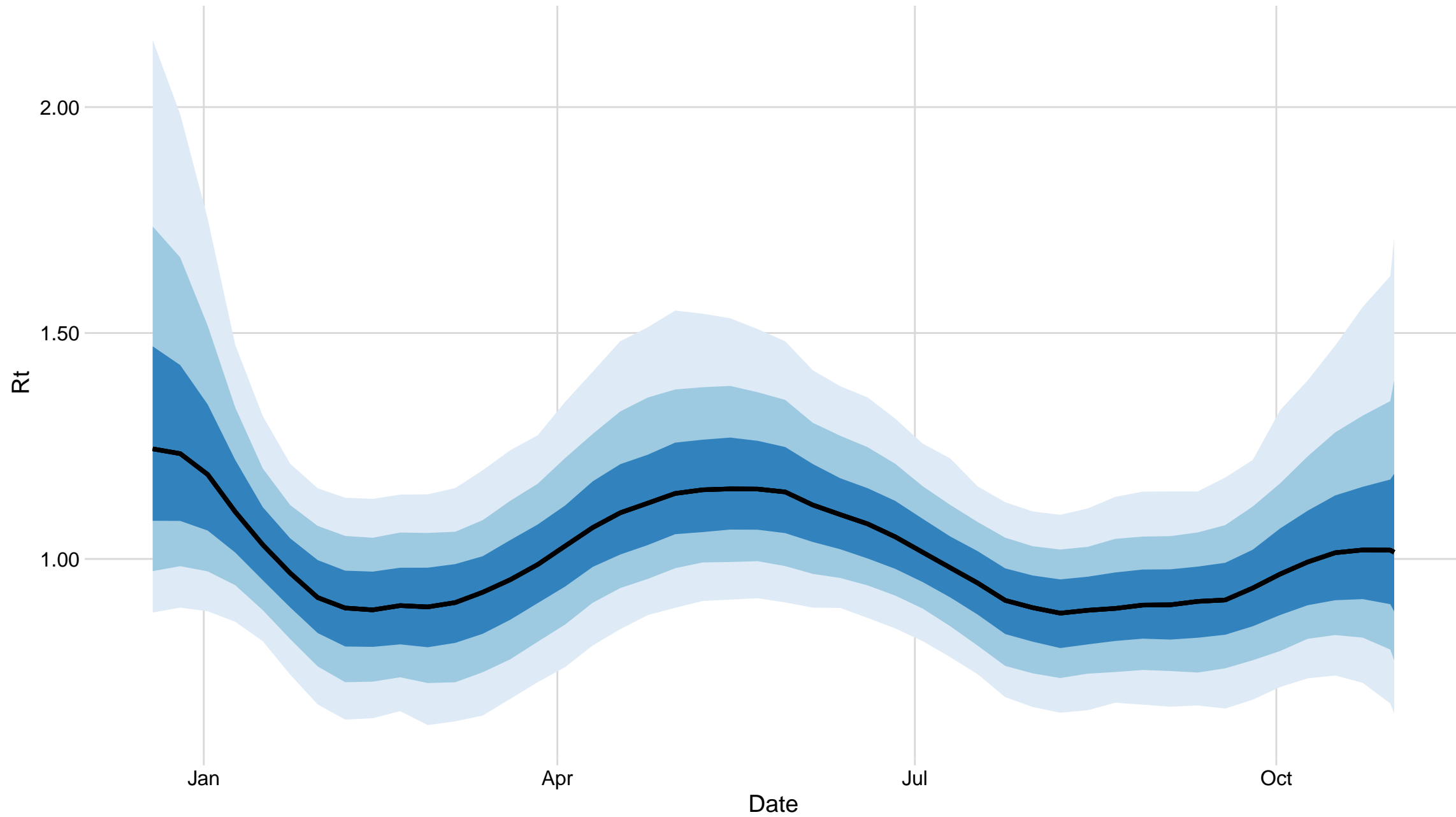
Estimated 2022-10-31



Credible Interval Width 50% 80% 95%

Mariposa County

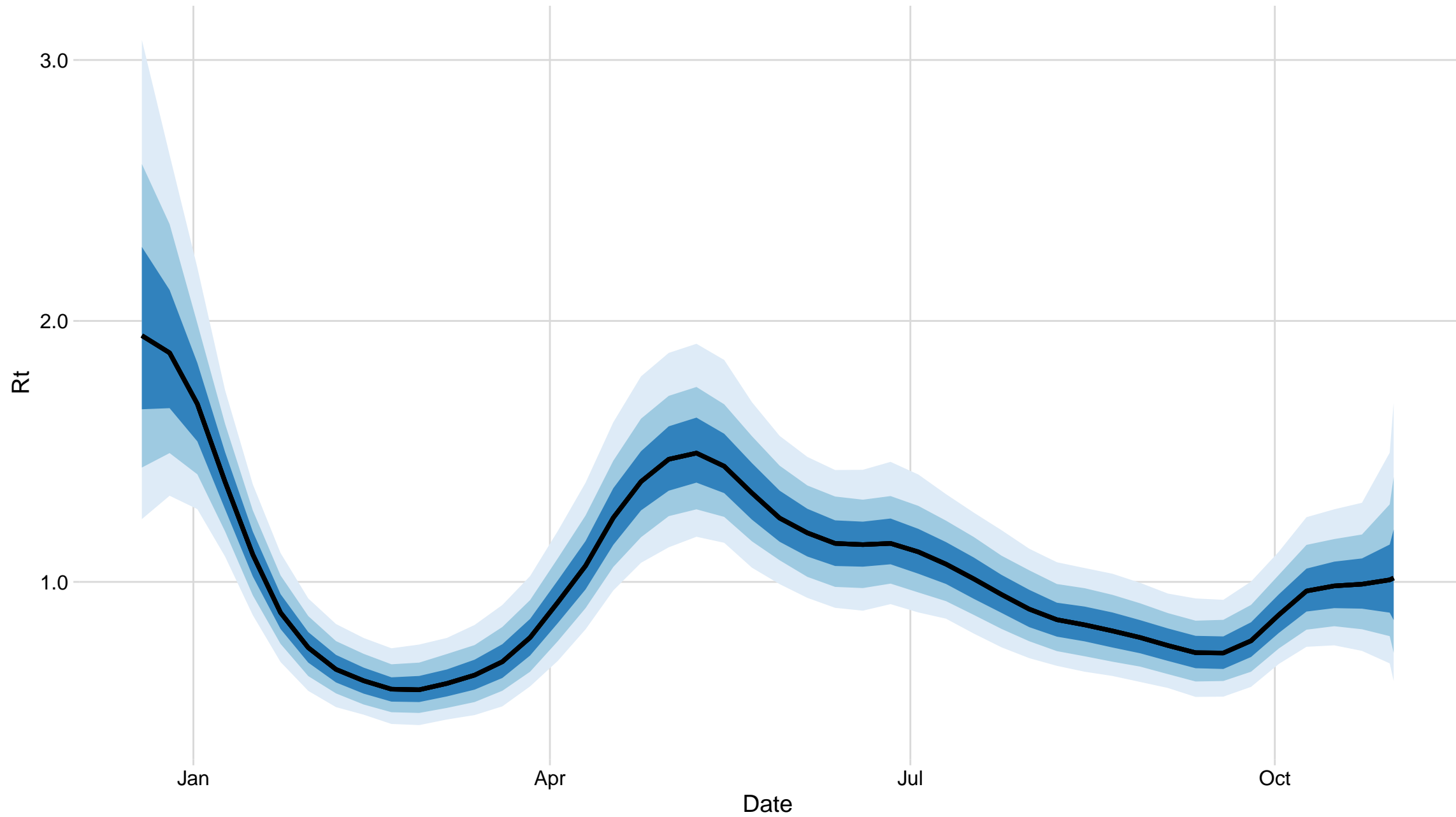
Estimated 2022-10-31



Credible Interval Width 50% 80% 95%

Merced County

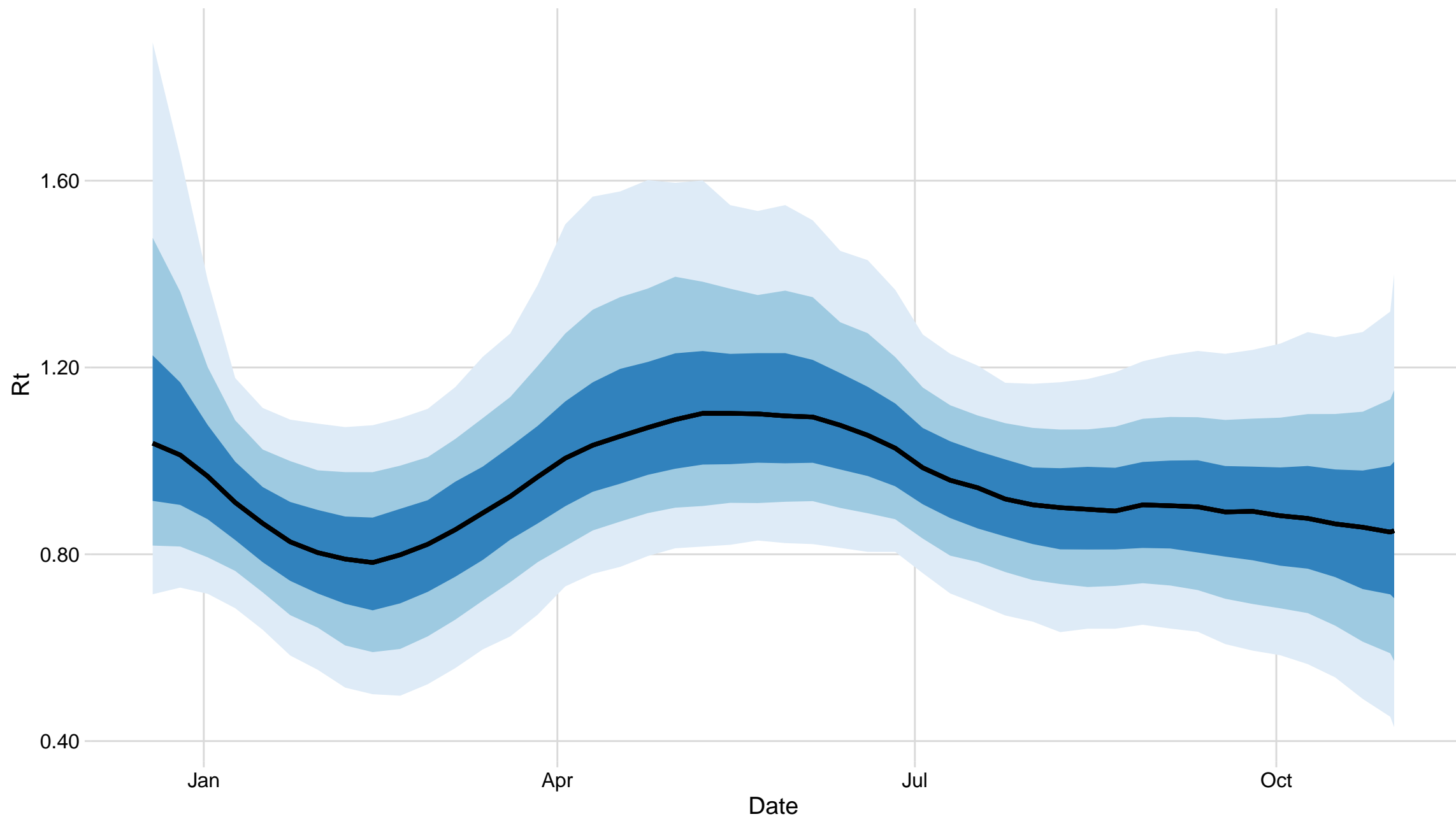
Estimated 2022-10-31



Credible Interval Width 50% 80% 95%

Mono County

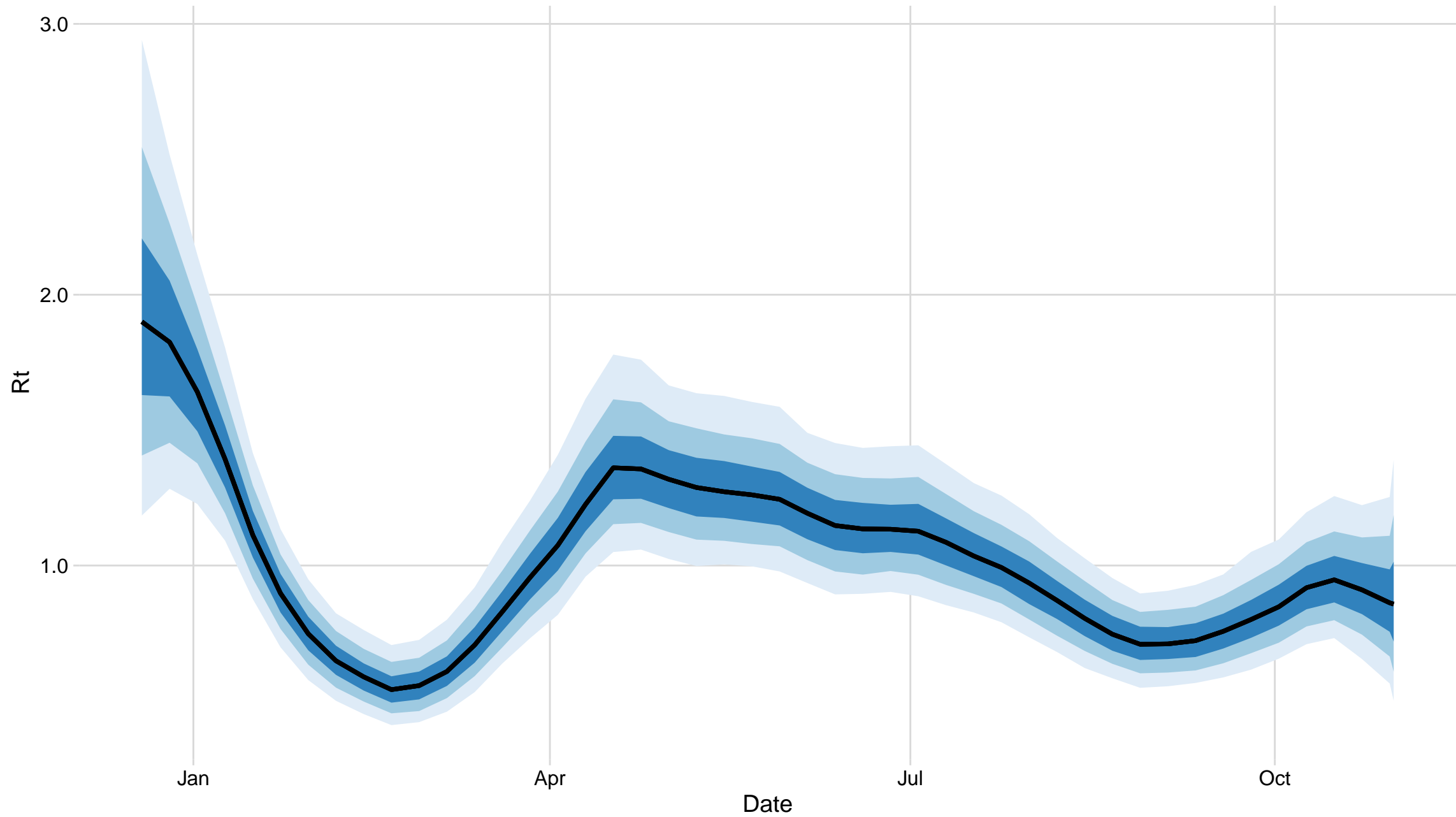
Estimated 2022-10-31



Credible Interval Width 50% 80% 95%

Monterey County

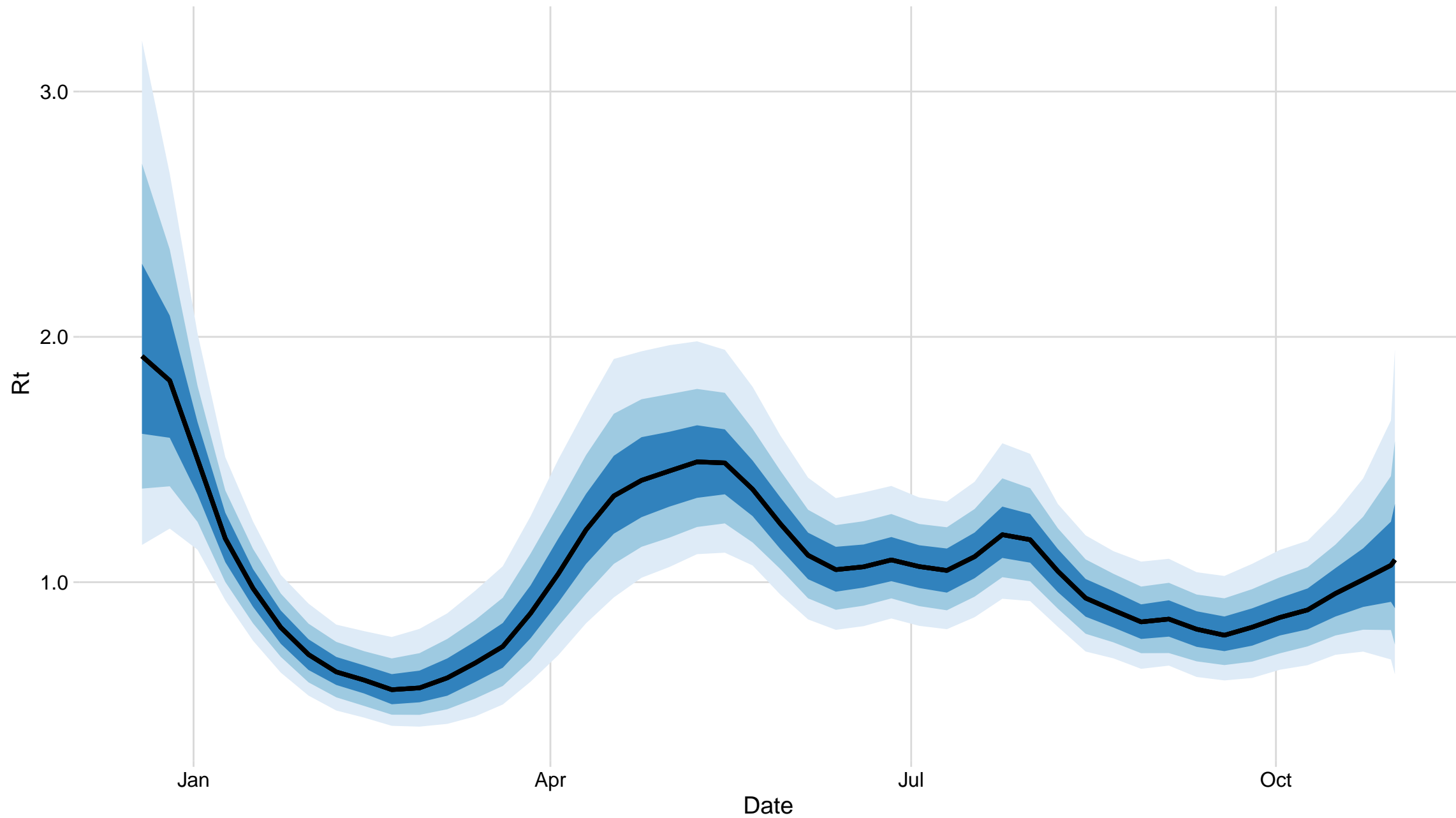
Estimated 2022-10-31



Credible Interval Width 50% 80% 95%

San Benito County

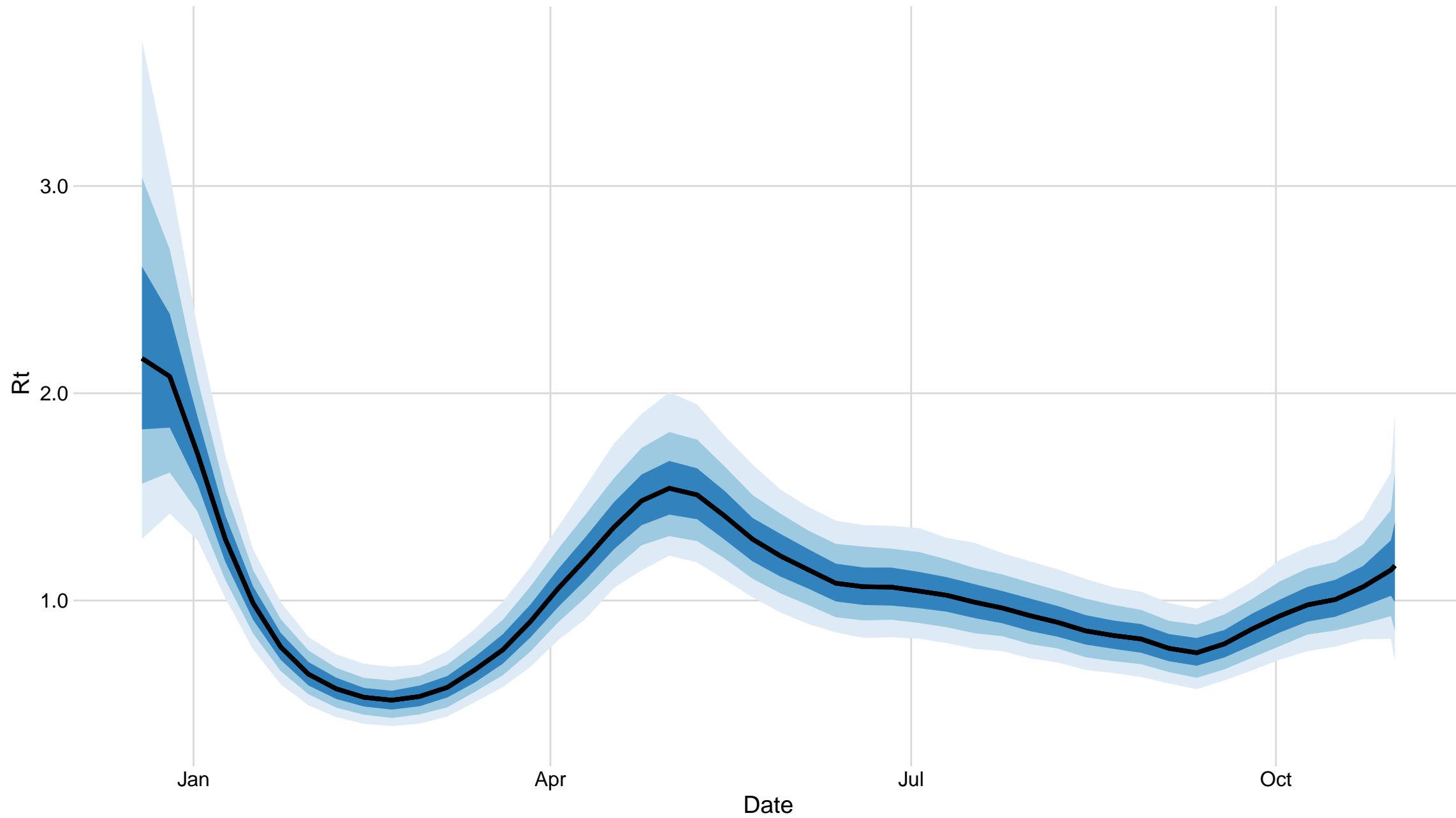
Estimated 2022-10-31



Credible Interval Width 50% 80% 95%

San Joaquin County

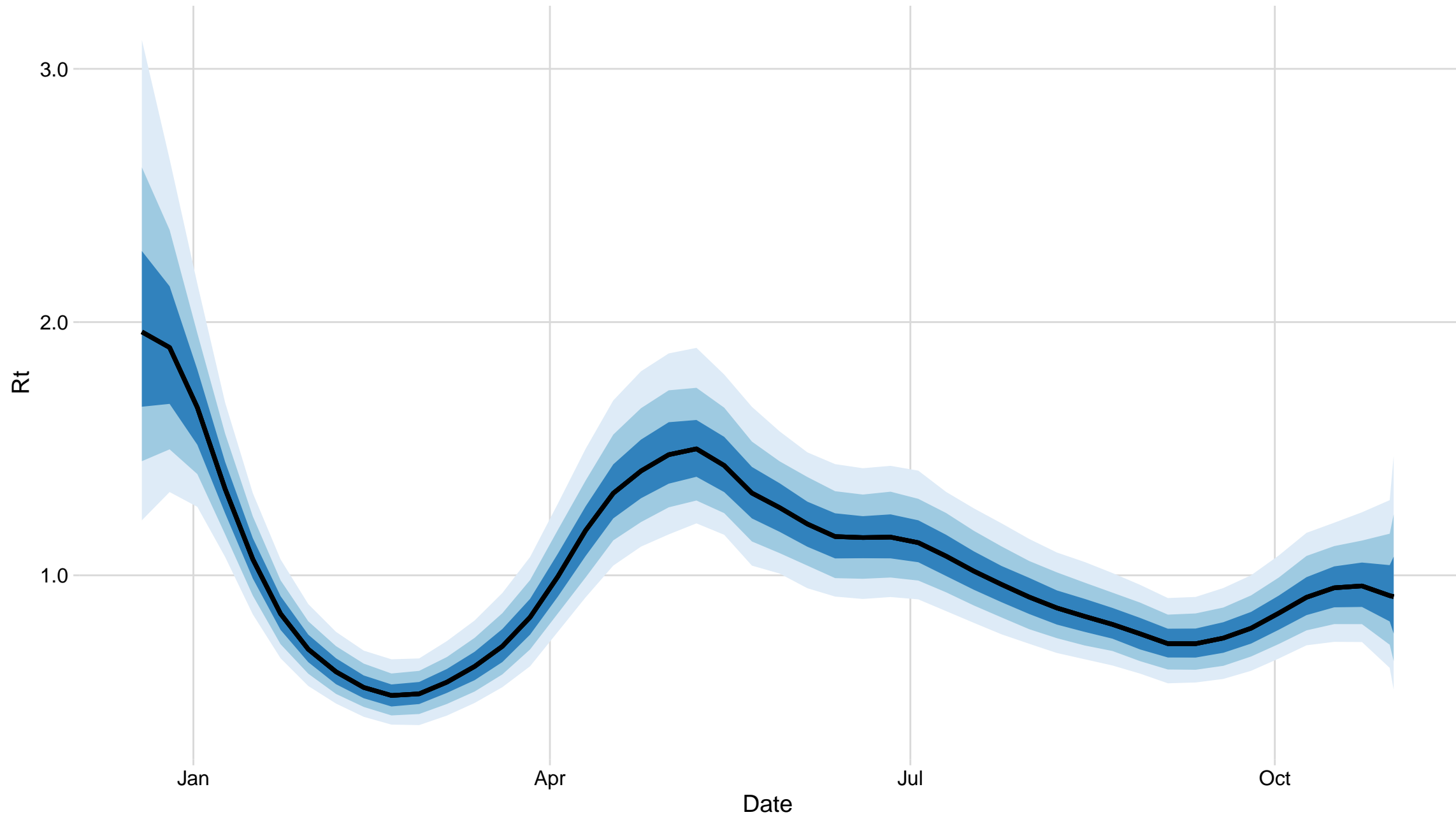
Estimated 2022-10-31



Credible Interval Width 50% 80% 95%

Stanislaus County

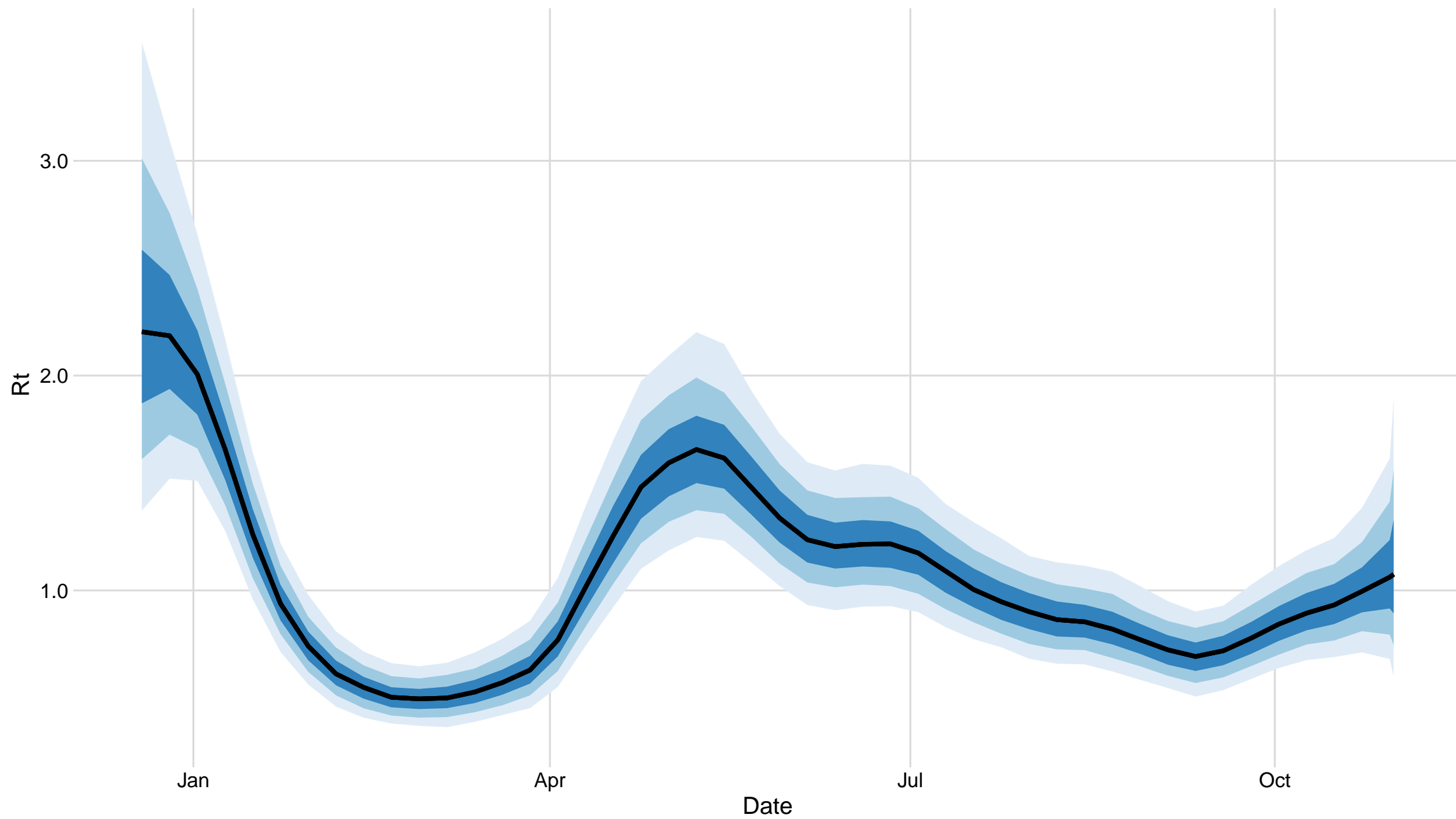
Estimated 2022-10-31



Credible Interval Width 50% 80% 95%

Tulare County

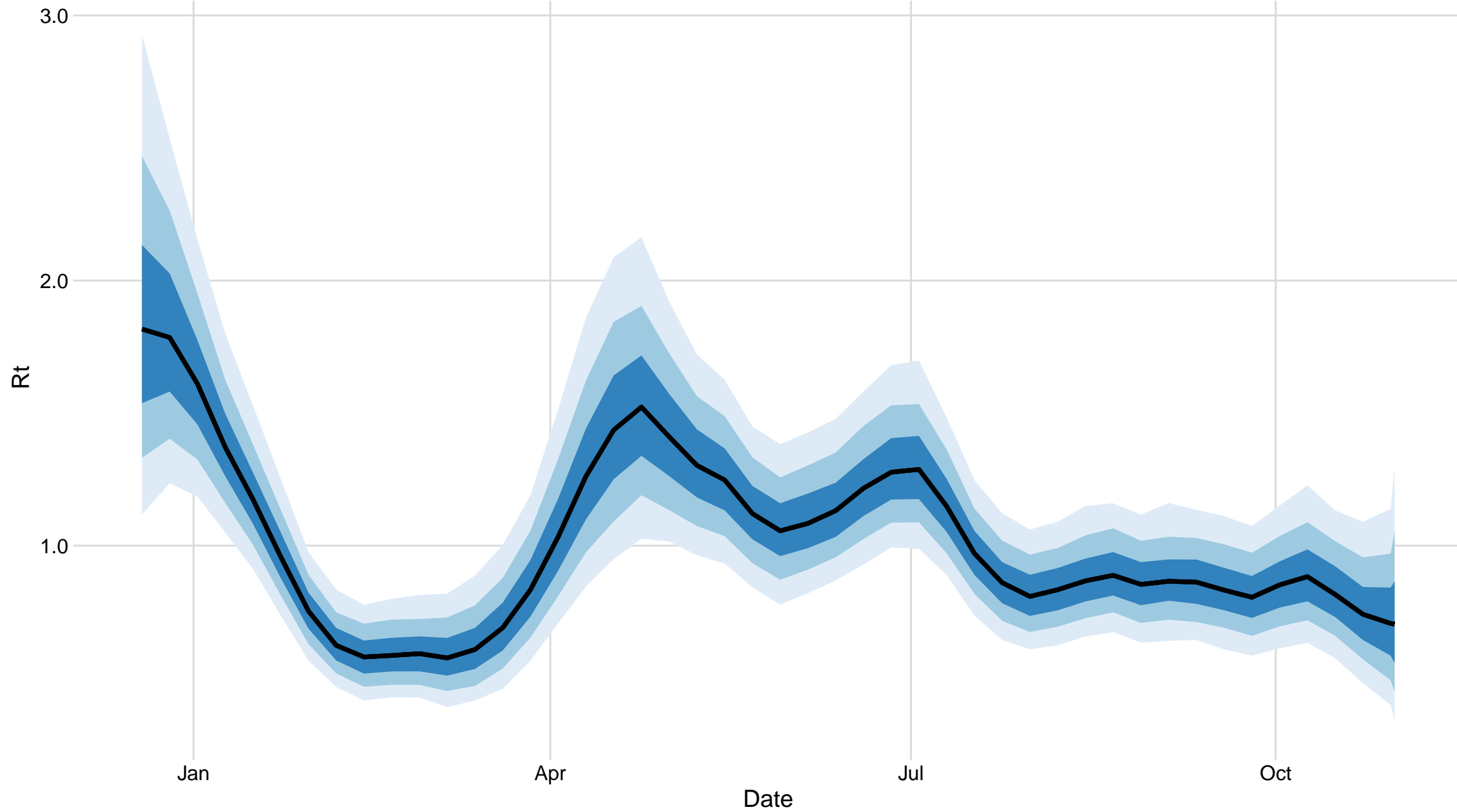
Estimated 2022-10-31



Credible Interval Width 50% 80% 95%

Tuolumne County

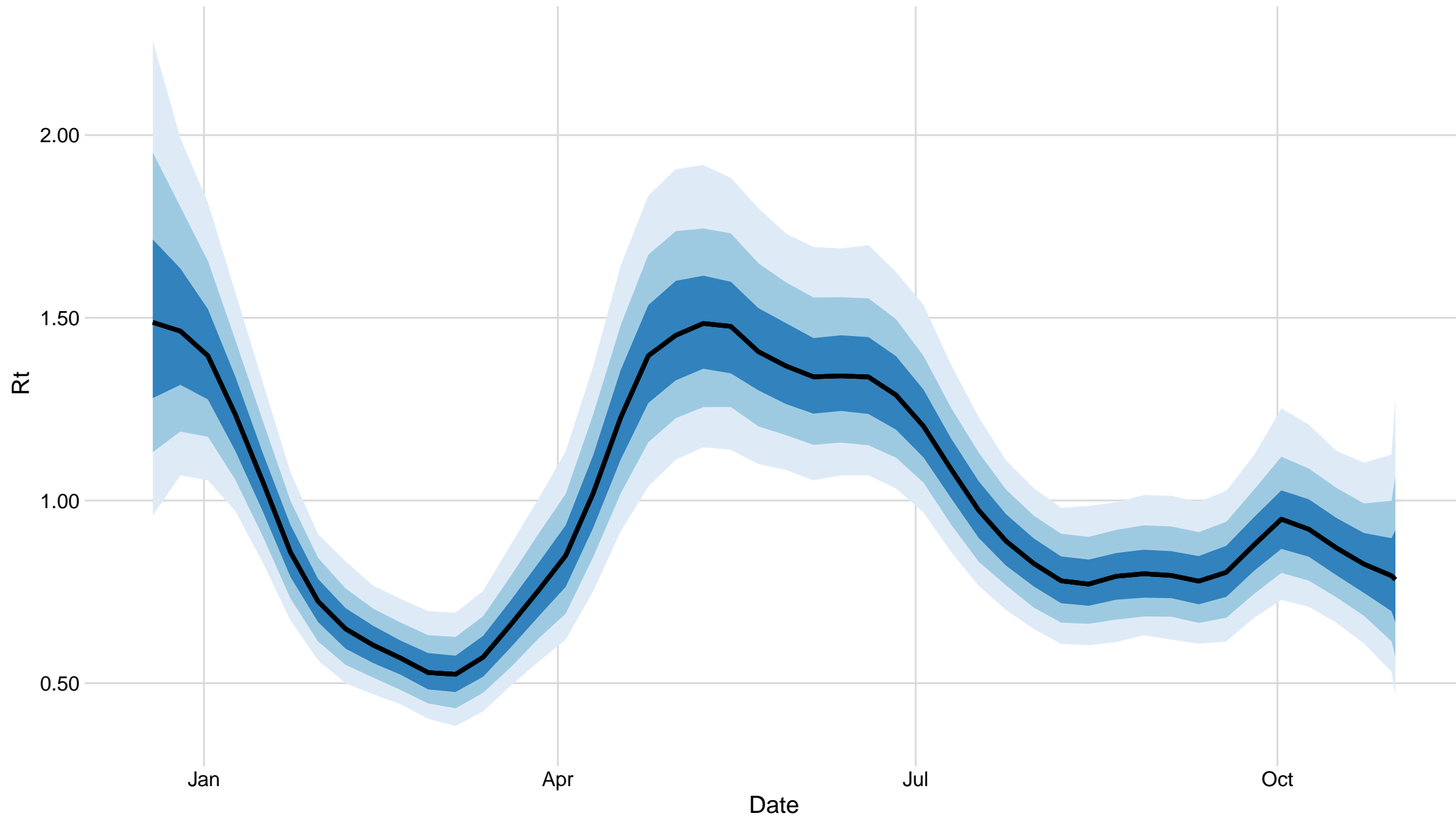
Estimated 2022-10-31



Credible Interval Width 50% 80% 95%

Imperial County

Estimated 2022-10-31



Credible Interval Width

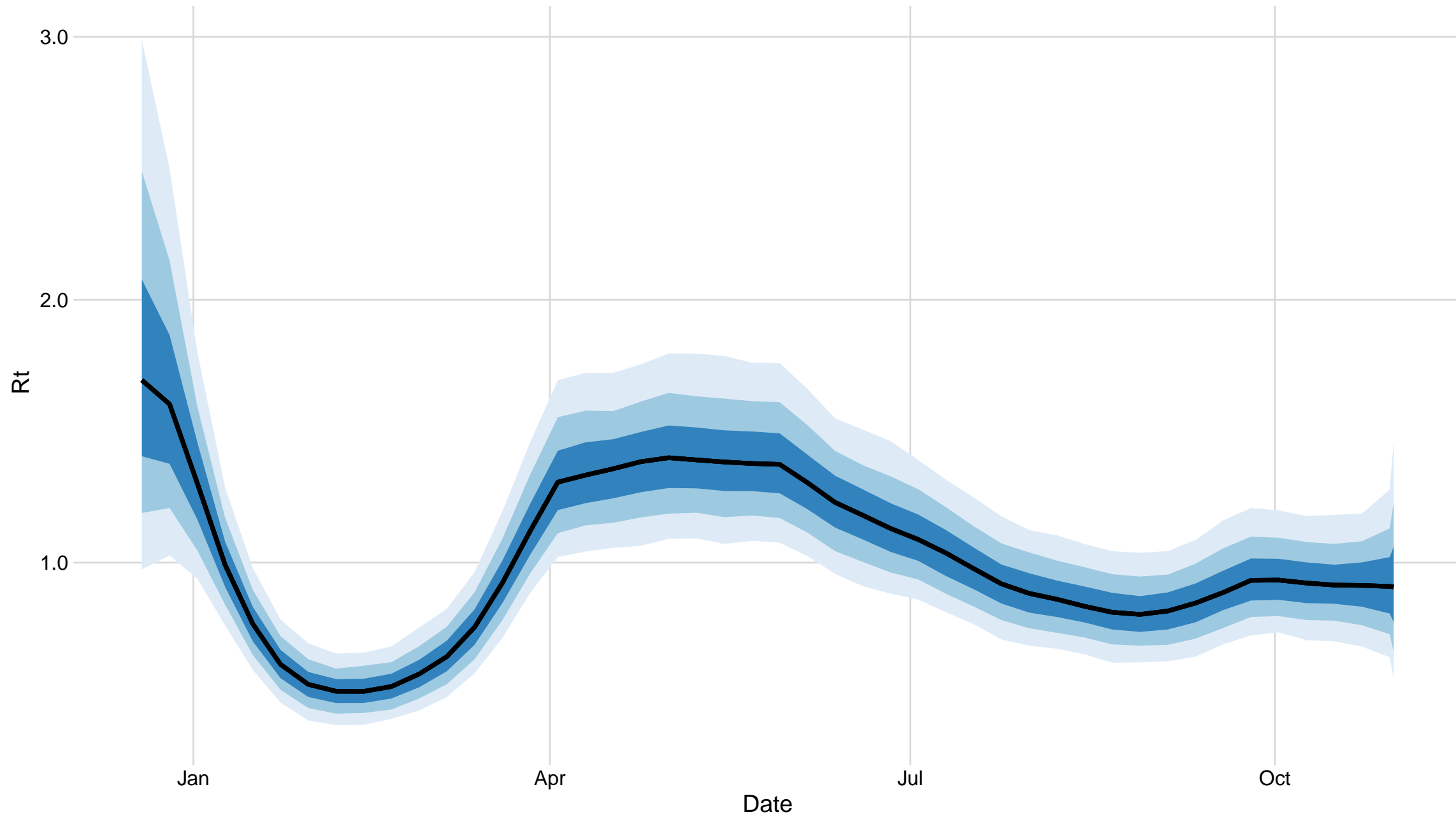
50%

80%

95%

Orange County

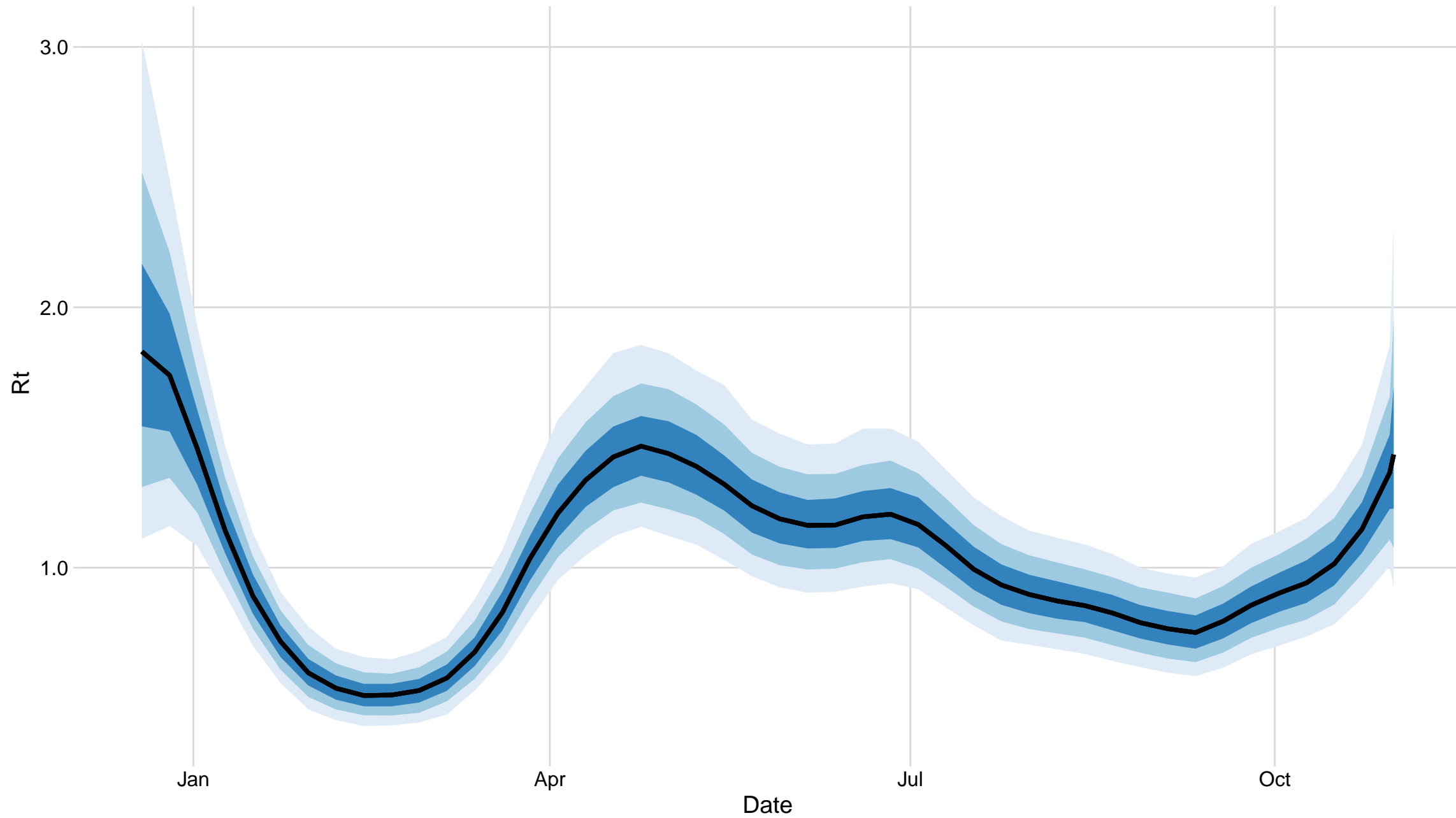
Estimated 2022-10-31



Credible Interval Width 50% 80% 95%

Riverside County

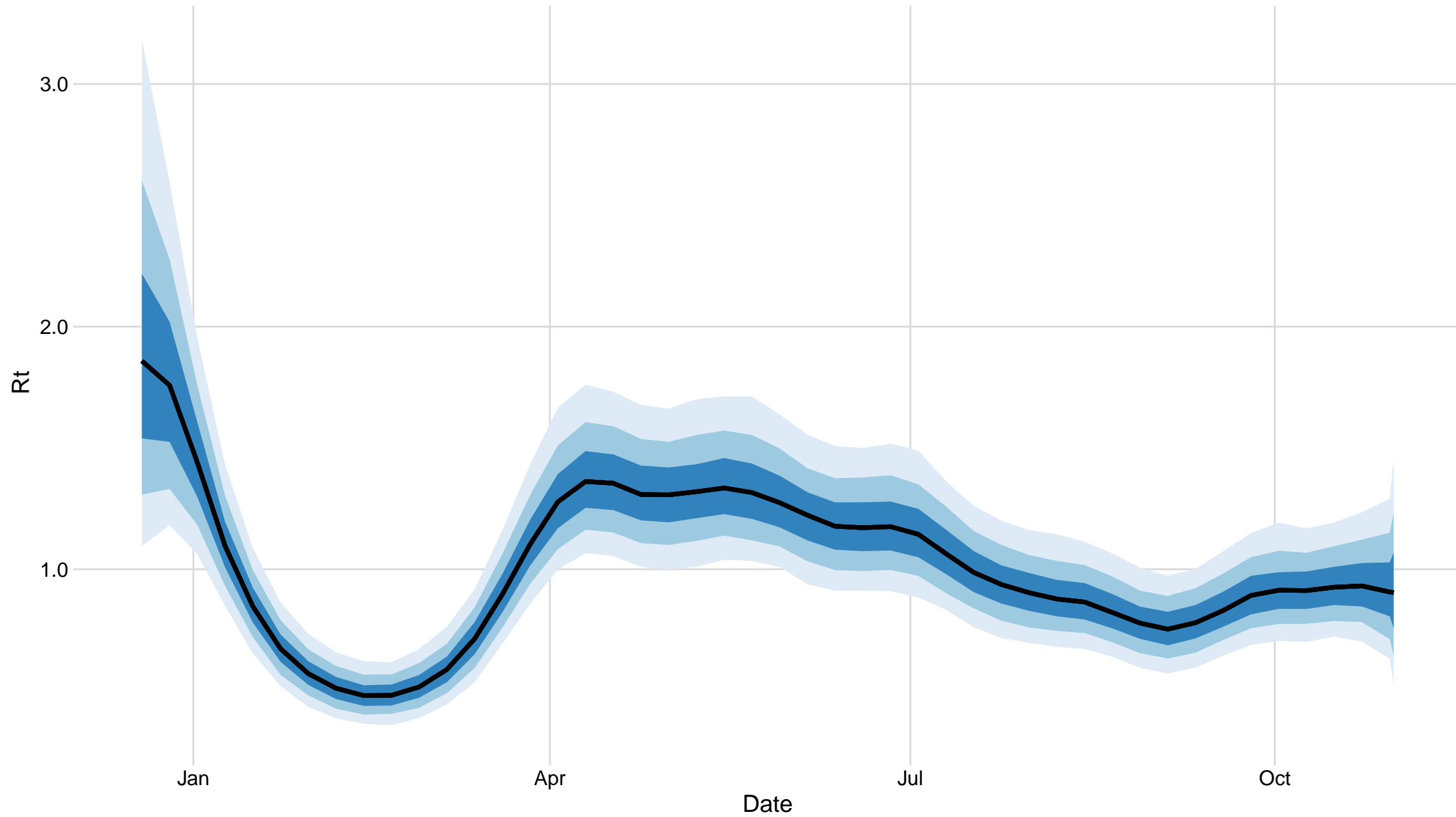
Estimated 2022-10-31



Credible Interval Width 50% 80% 95%

San Bernardino County

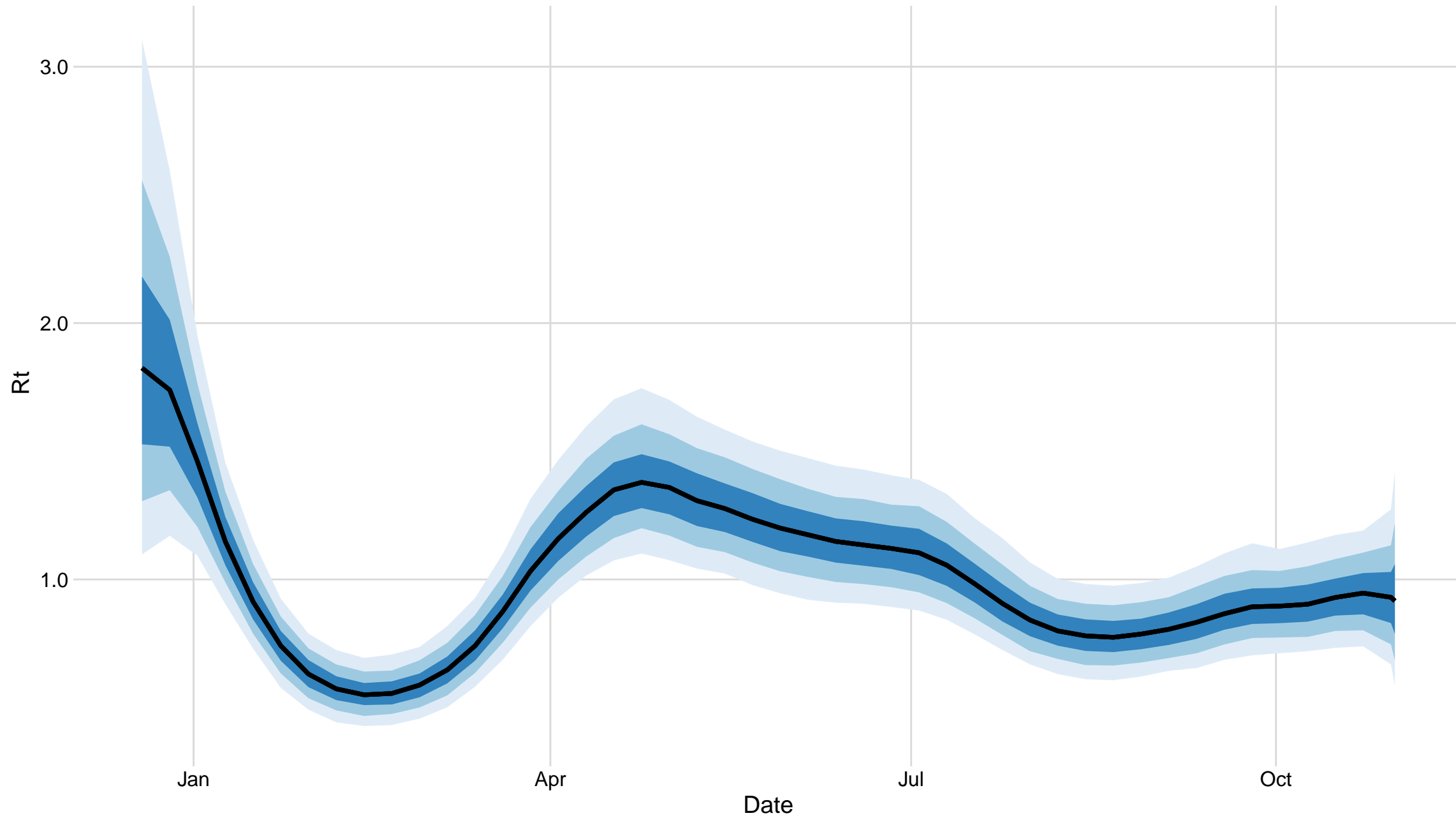
Estimated 2022-10-31



Credible Interval Width 50% 80% 95%

San Diego County

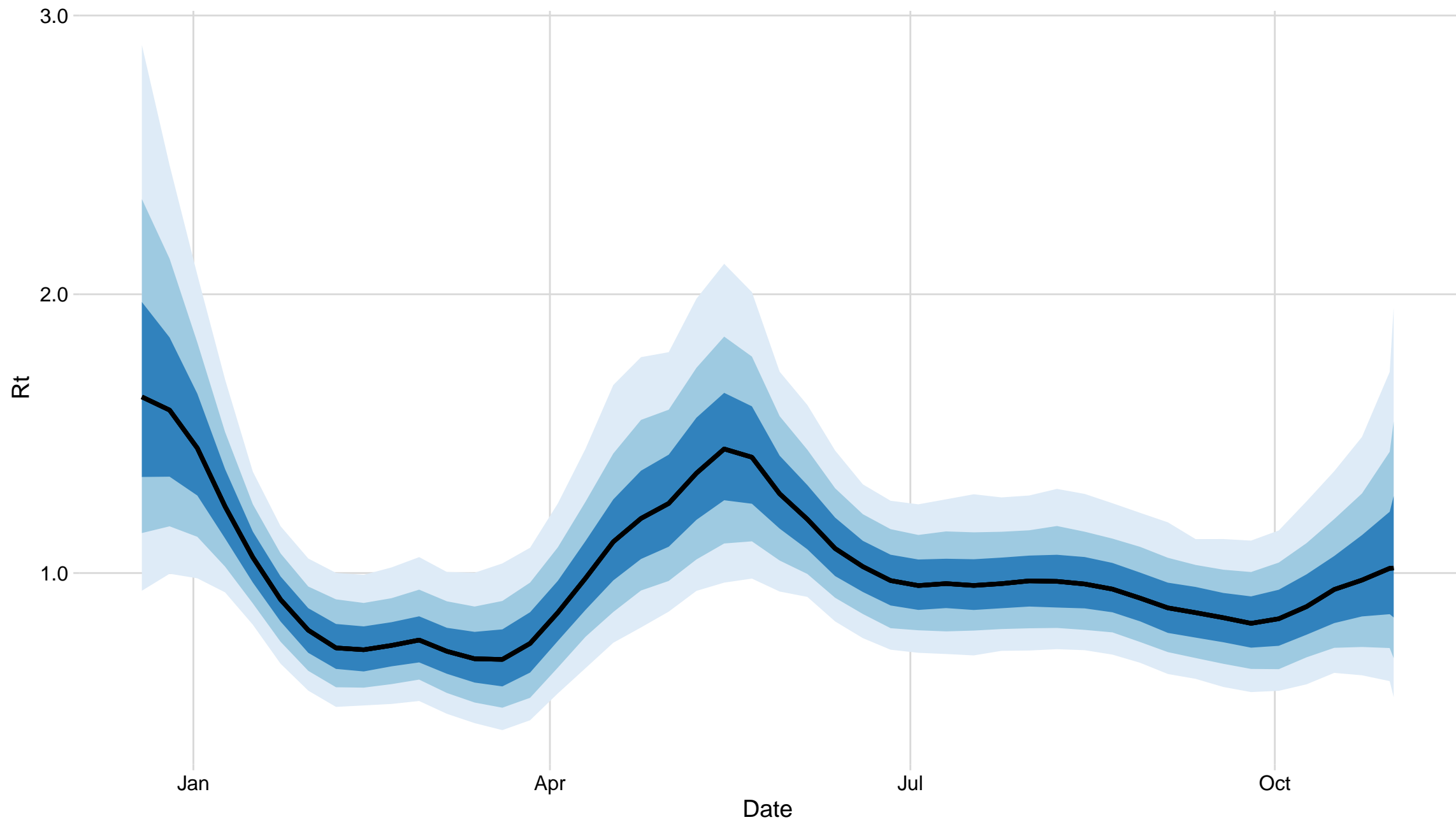
Estimated 2022-10-31



Credible Interval Width 50% 80% 95%

Amador County

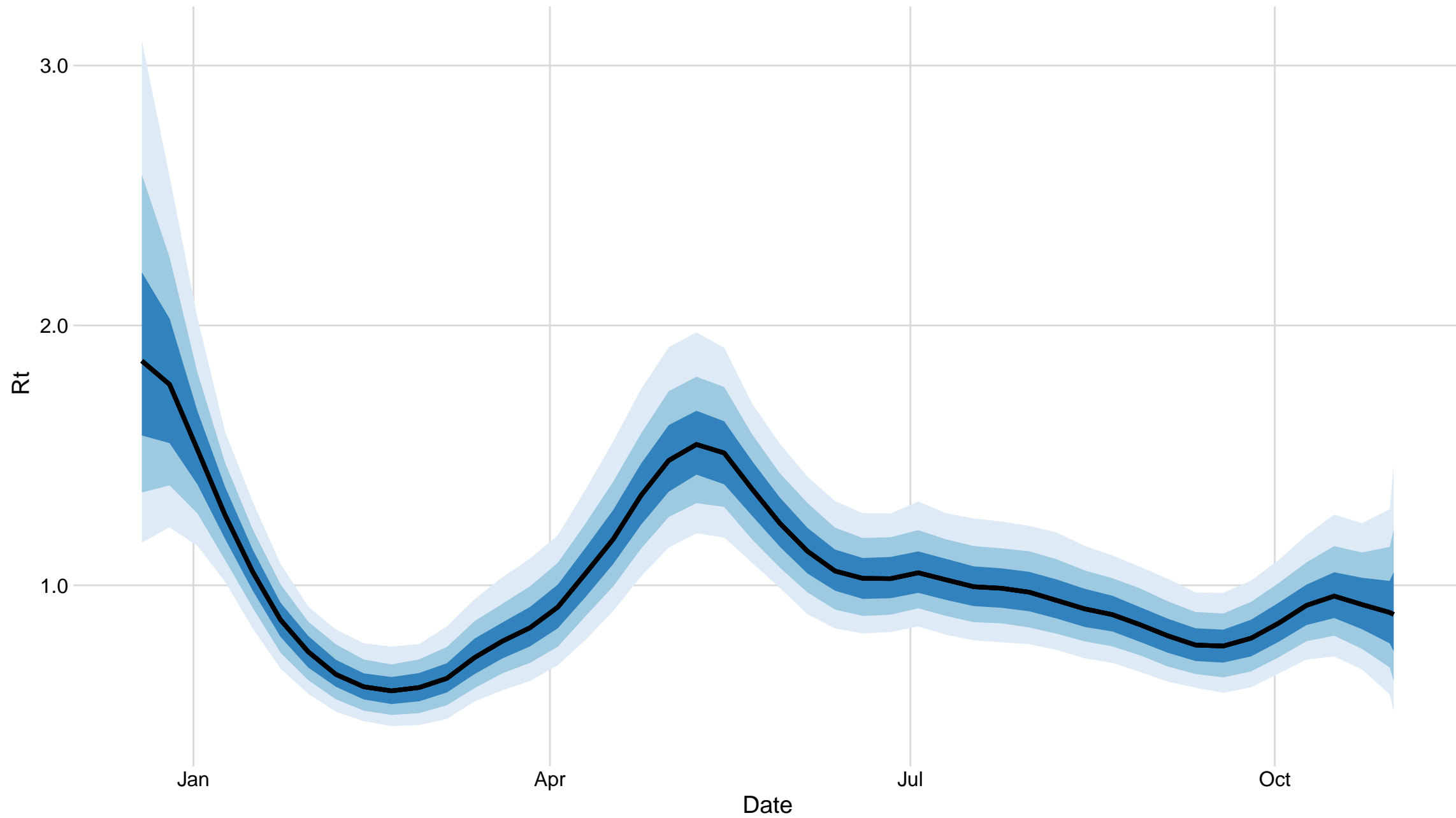
Estimated 2022-10-31



Credible Interval Width 50% 80% 95%

Butte County

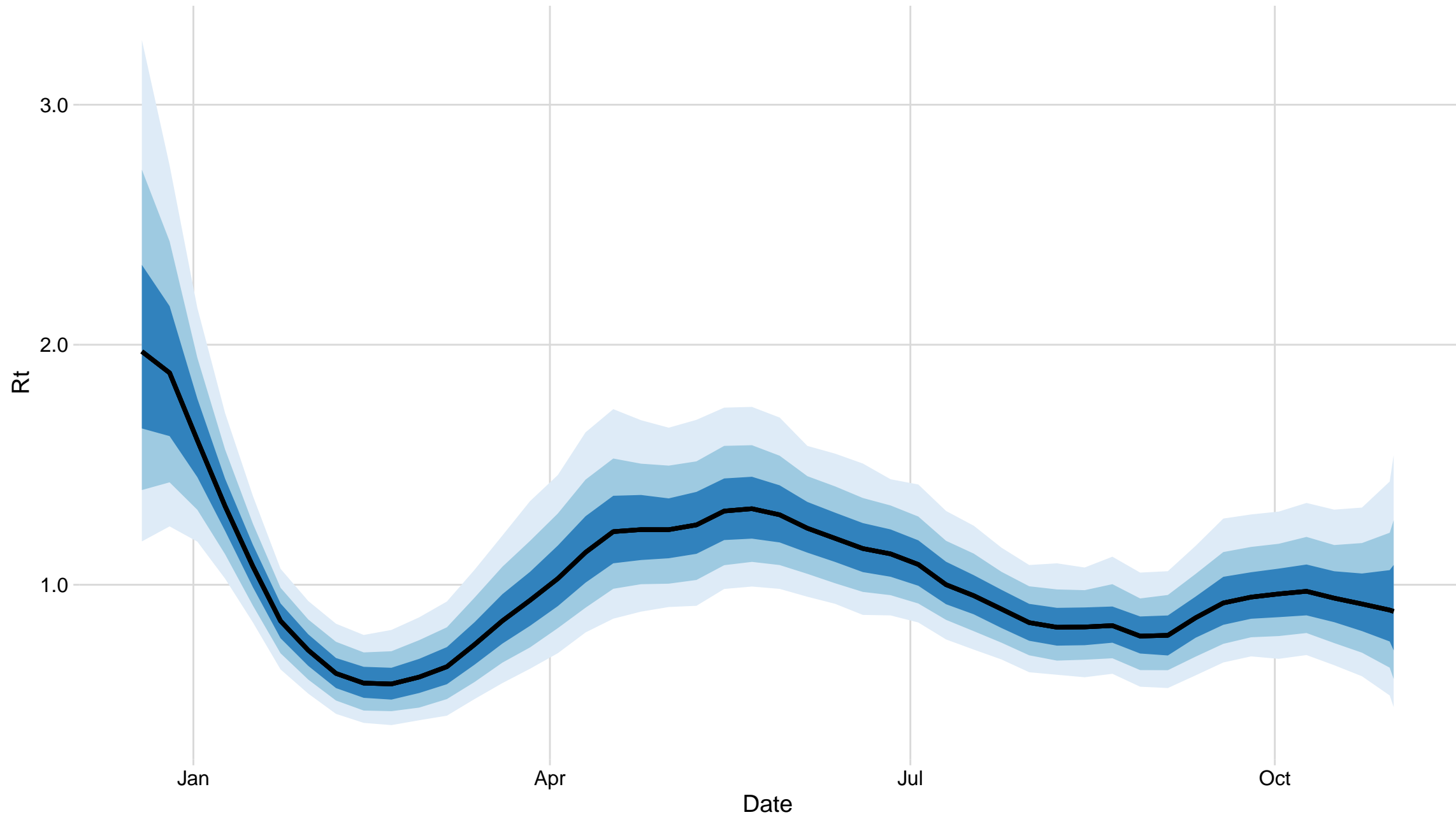
Estimated 2022-10-31



Credible Interval Width 50% 80% 95%

Calaveras County

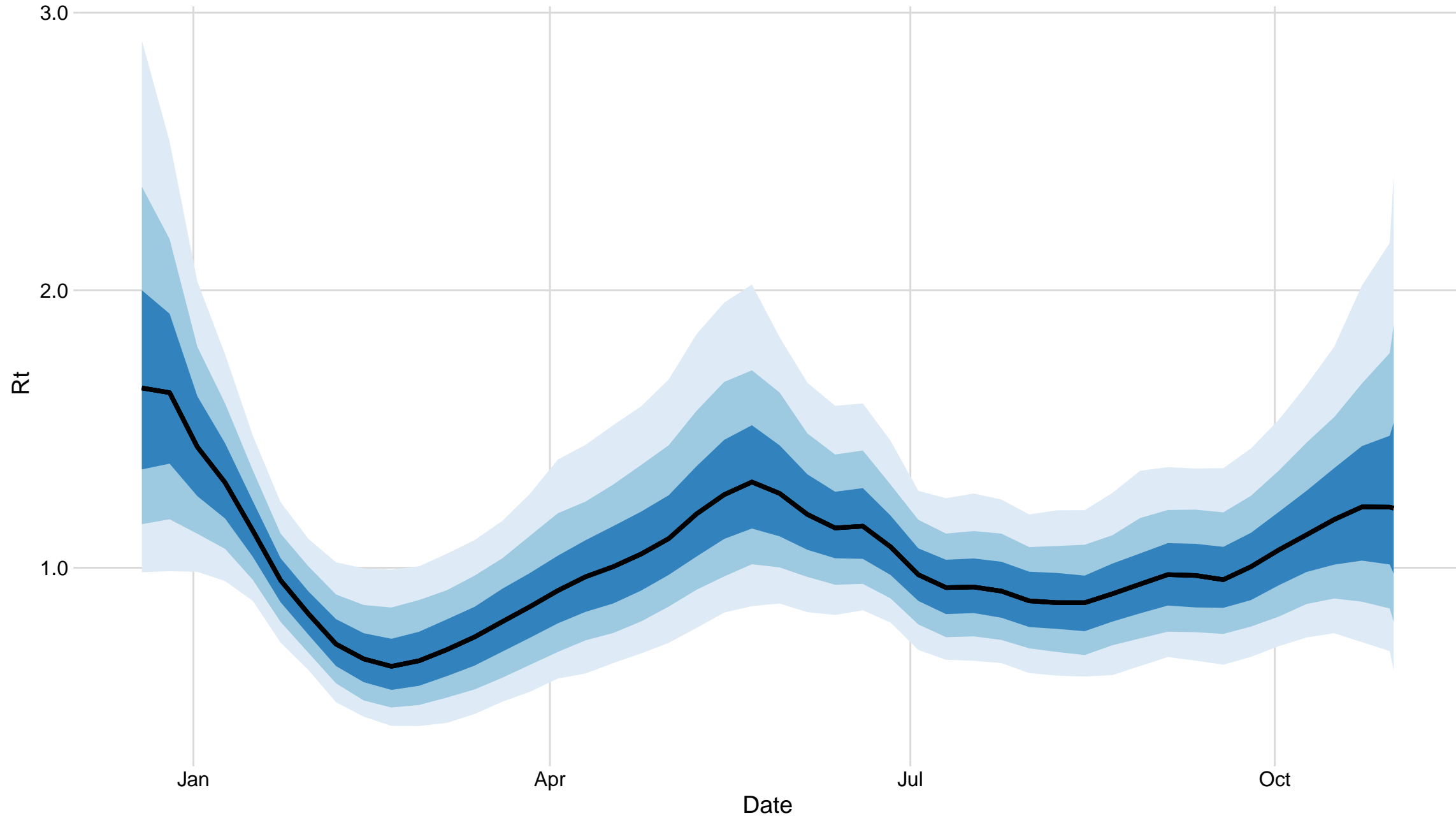
Estimated 2022-10-31



Credible Interval Width 50% 80% 95%

Colusa County

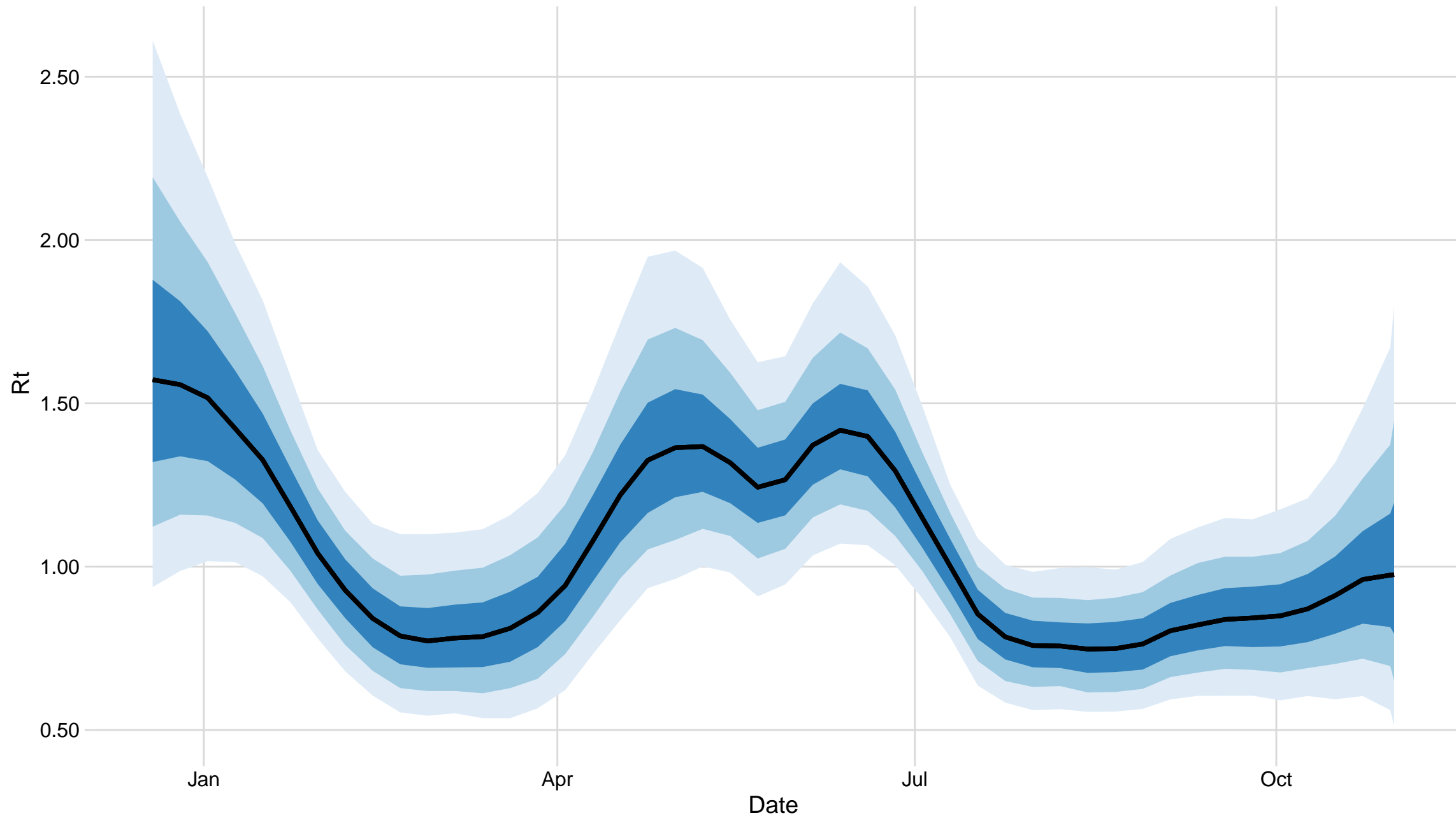
Estimated 2022-10-31



Credible Interval Width 50% 80% 95%

Del Norte County

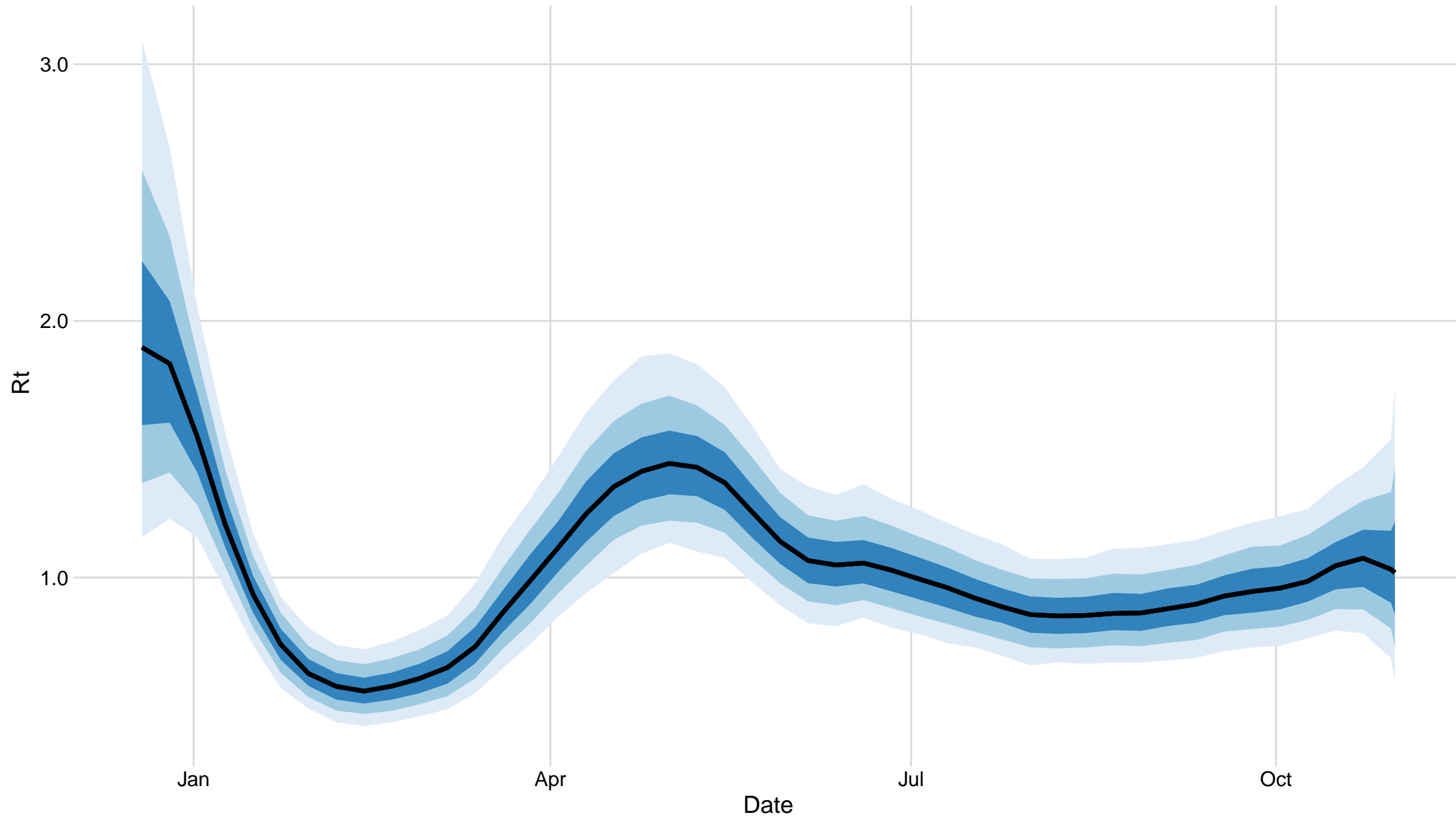
Estimated 2022-10-31



Credible Interval Width 50% 80% 95%

El Dorado County

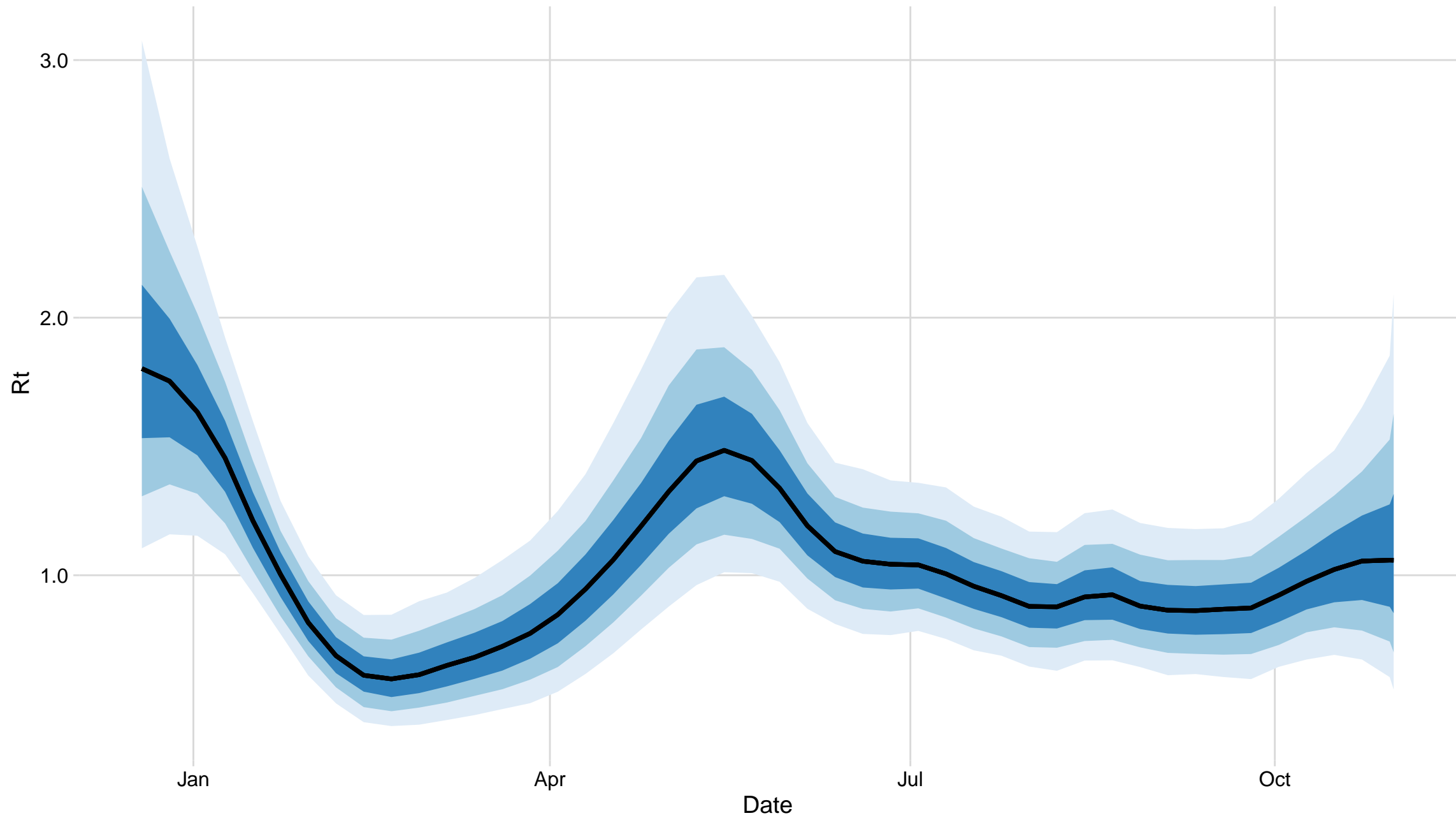
Estimated 2022-10-31



Credible Interval Width 50% 80% 95%

Glenn County

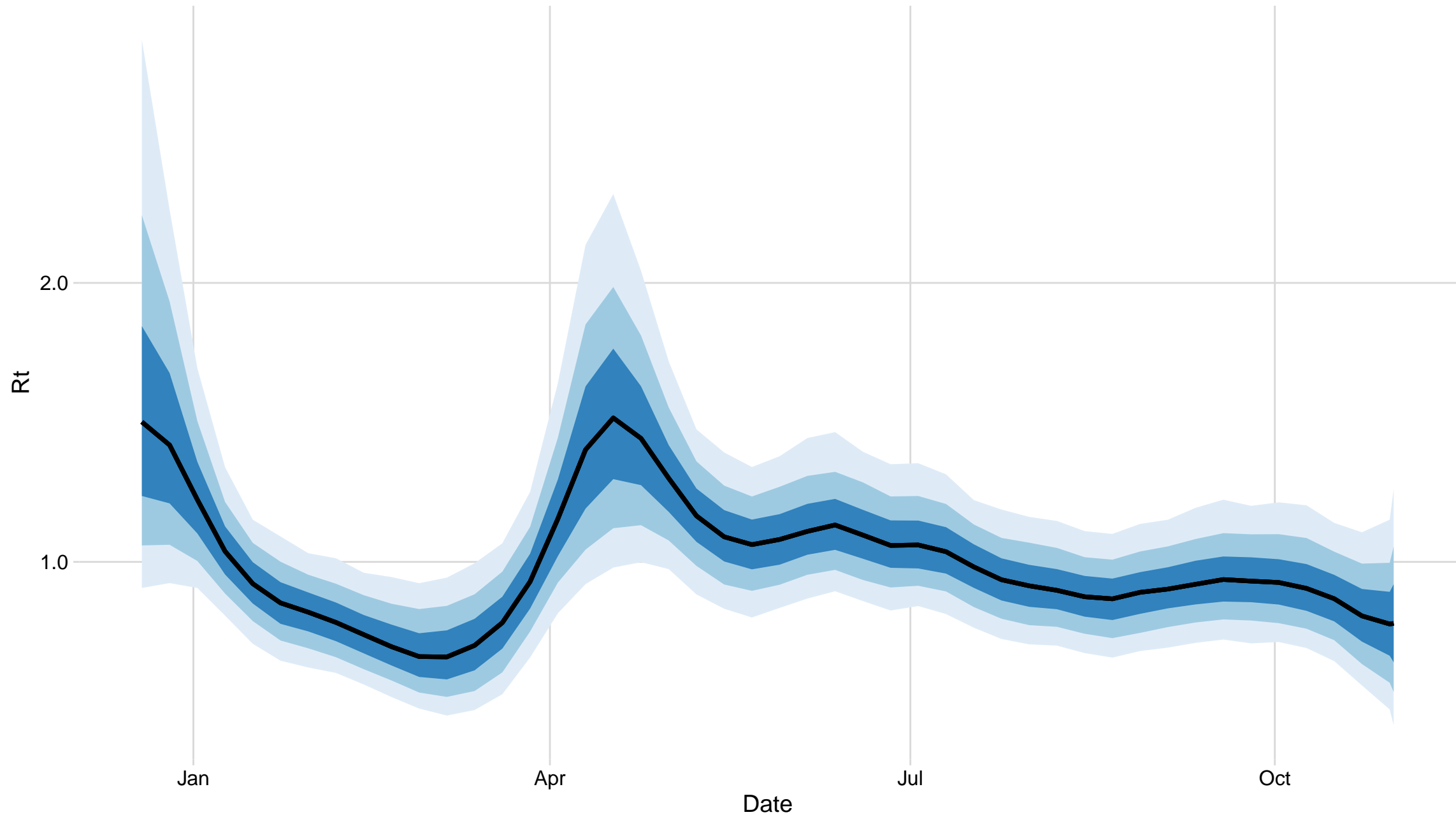
Estimated 2022-10-31



Credible Interval Width 50% 80% 95%

Humboldt County

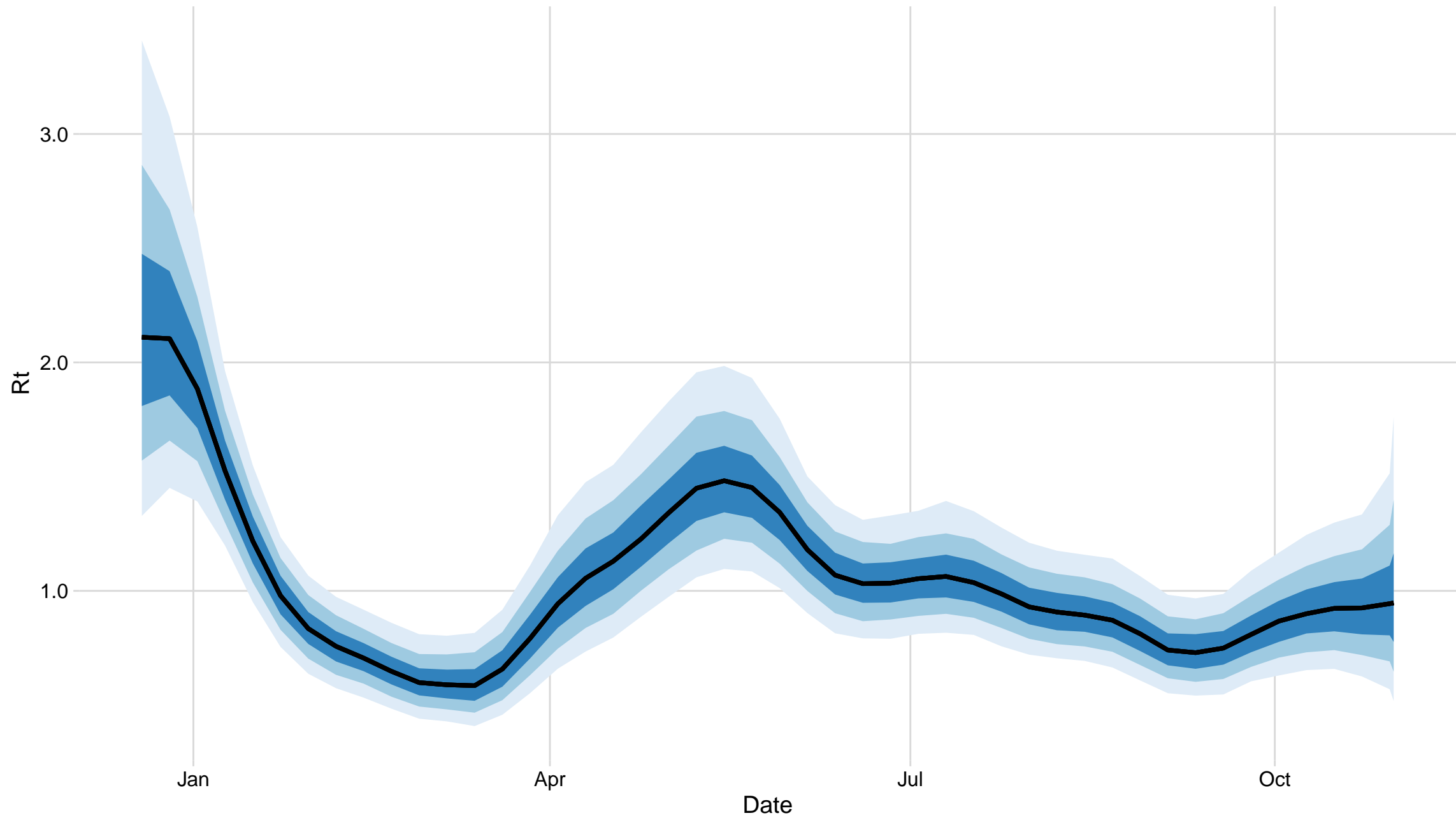
Estimated 2022-10-31



Credible Interval Width 50% 80% 95%

Lake County

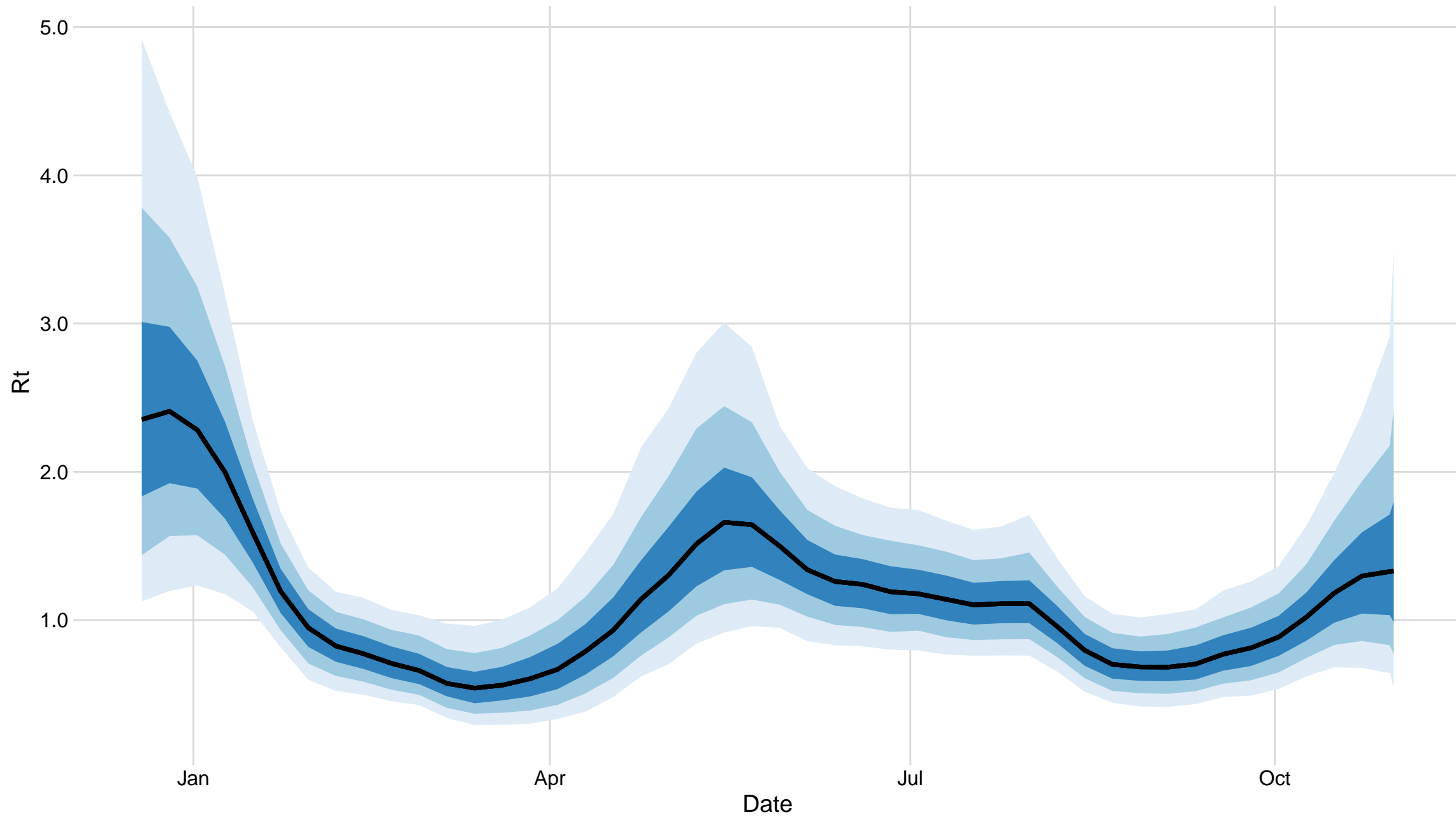
Estimated 2022-10-31



Credible Interval Width 50% 80% 95%

Lassen County

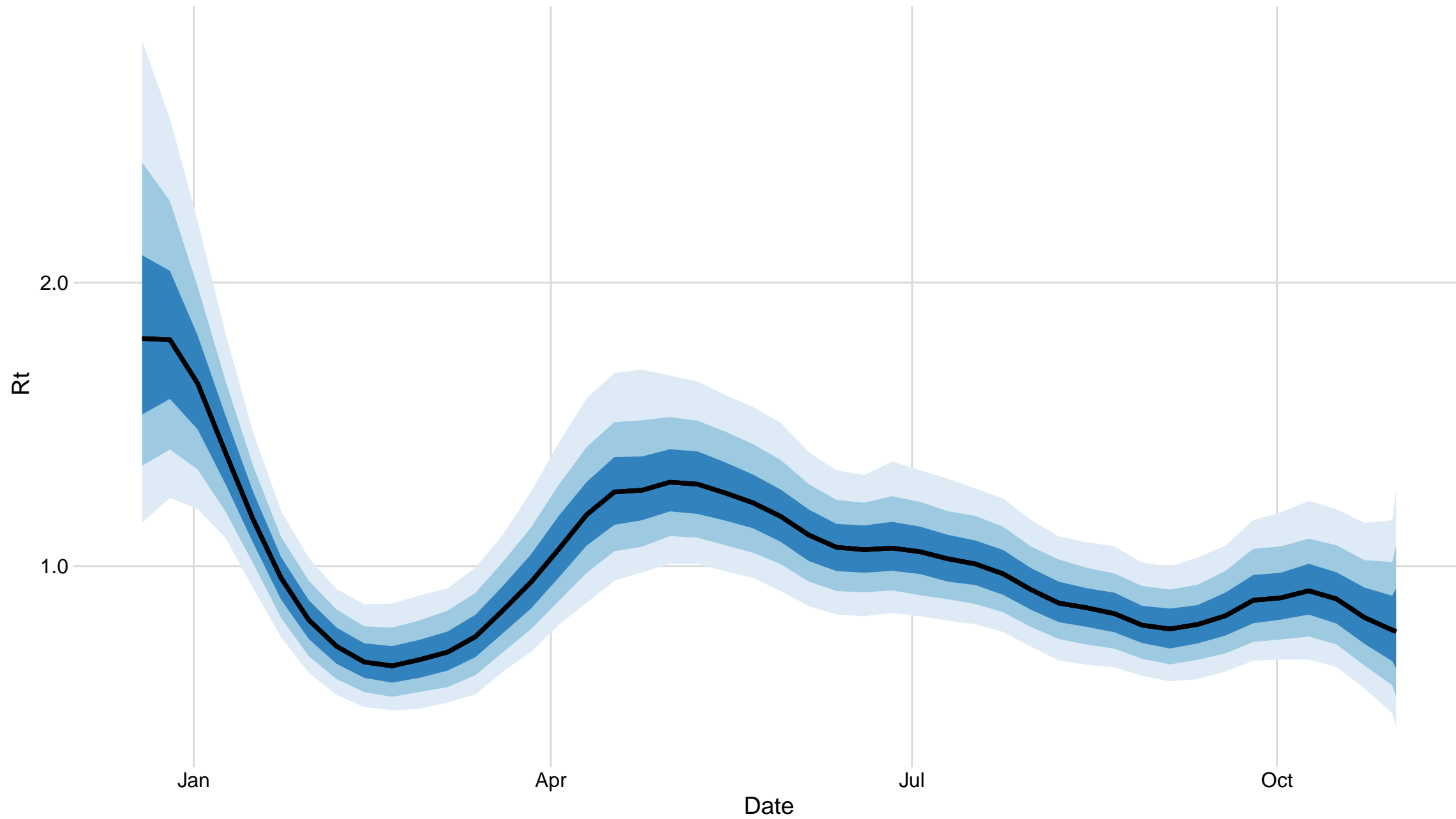
Estimated 2022-10-31



Credible Interval Width 50% 80% 95%

Mendocino County

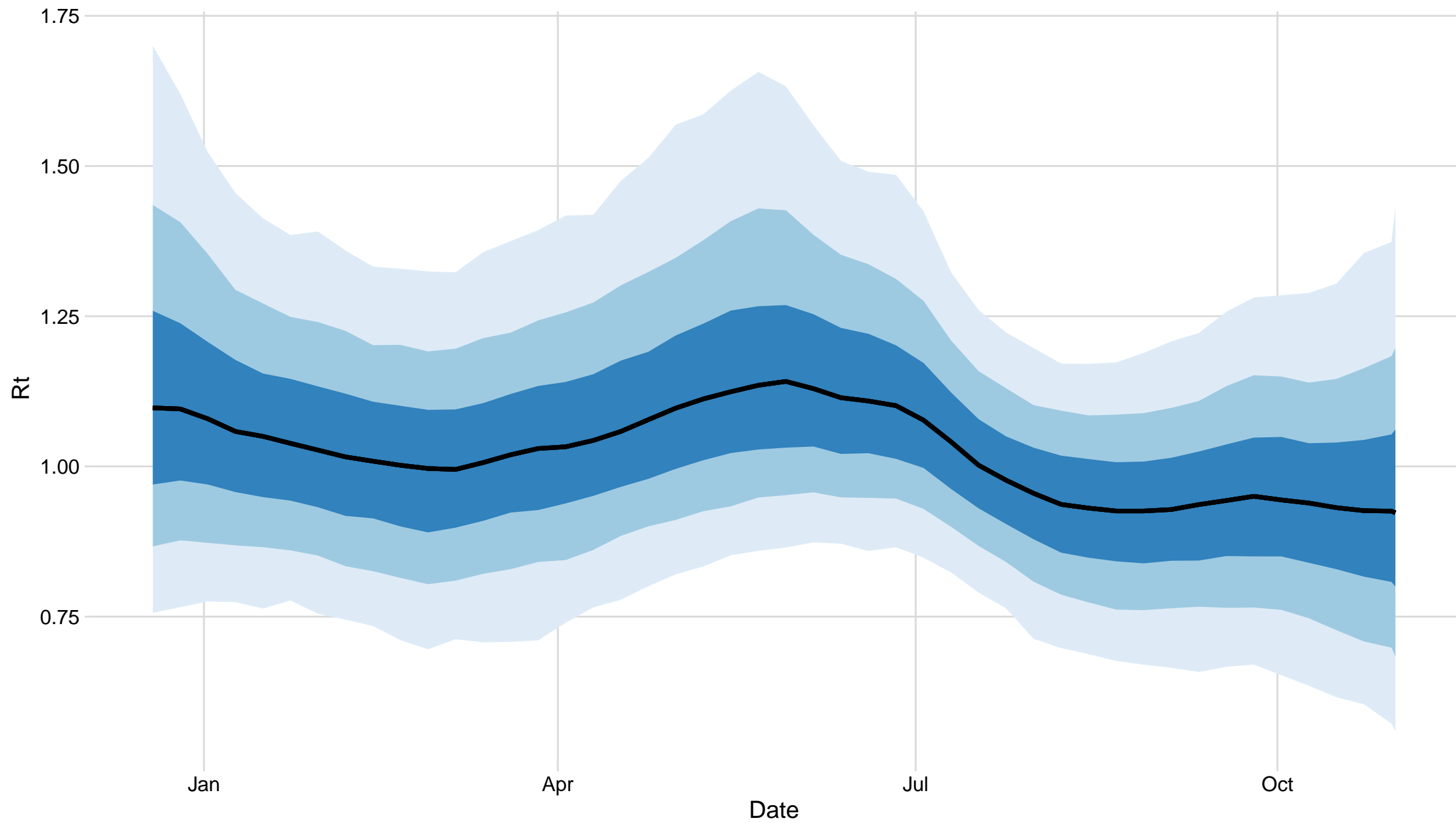
Estimated 2022-10-31



Credible Interval Width 50% 80% 95%

Modoc County

Estimated 2022-10-31



Credible Interval Width

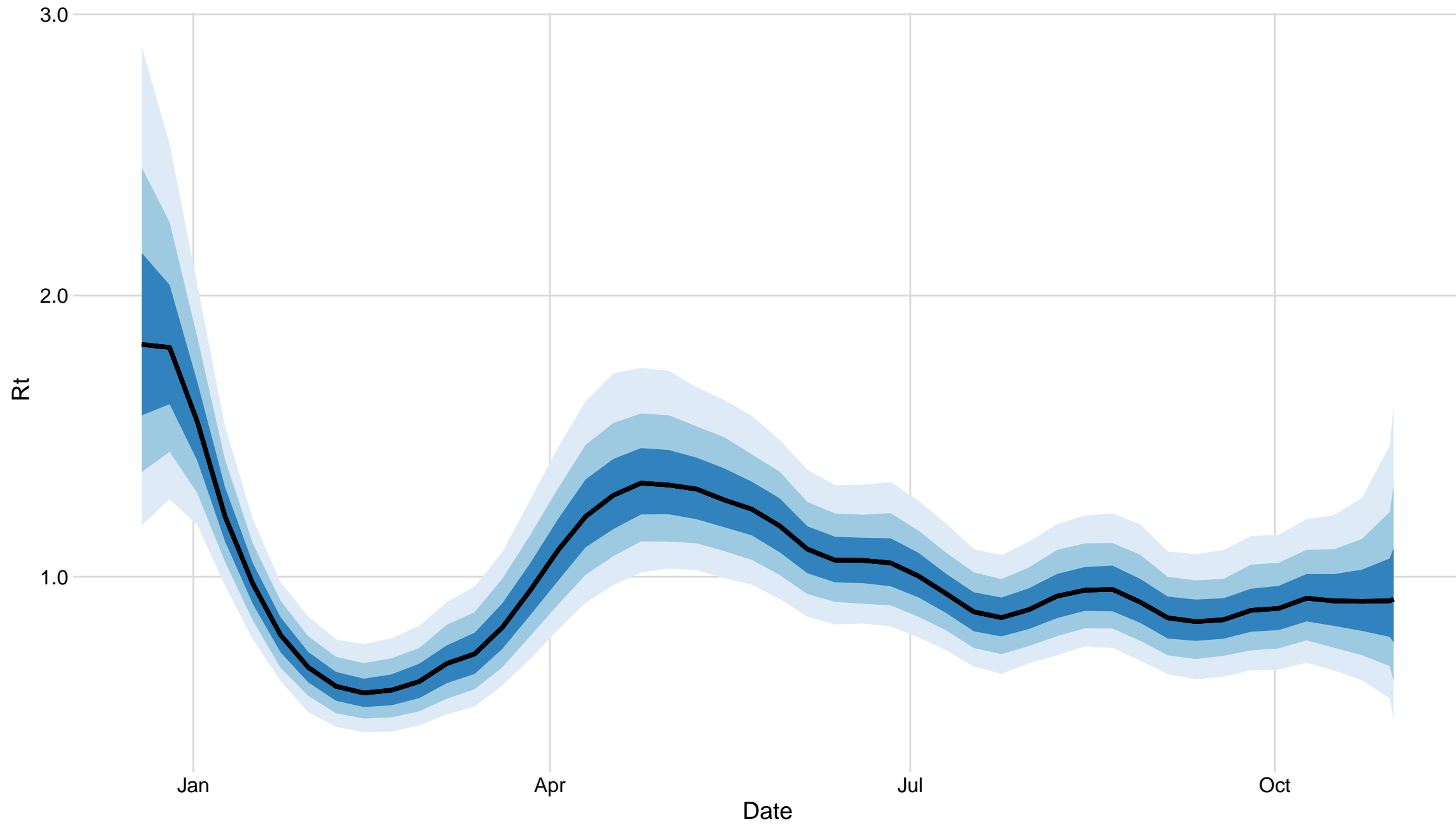
50%

80%

95%

Nevada County

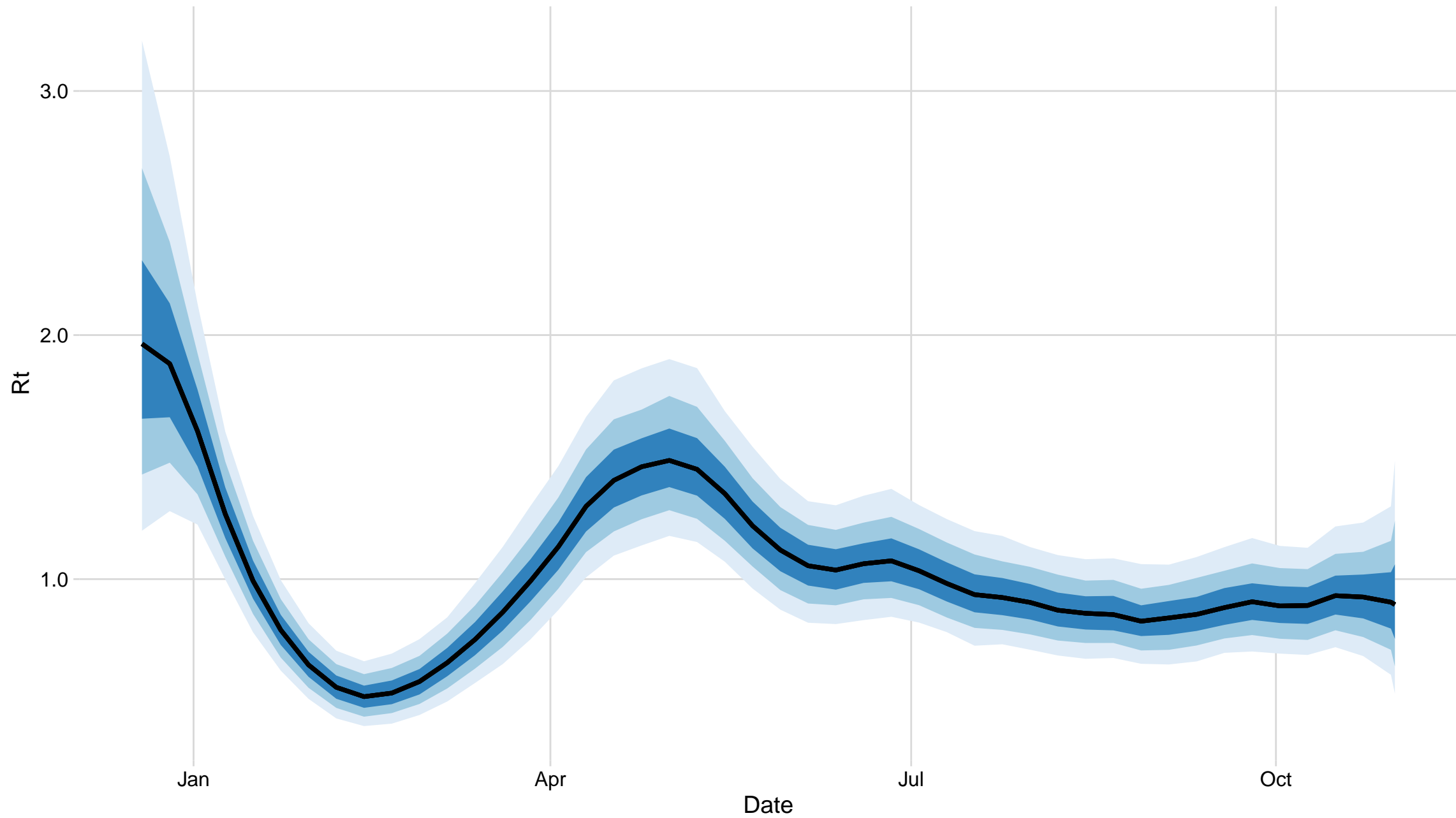
Estimated 2022-10-31



Credible Interval Width 50% 80% 95%

Placer County

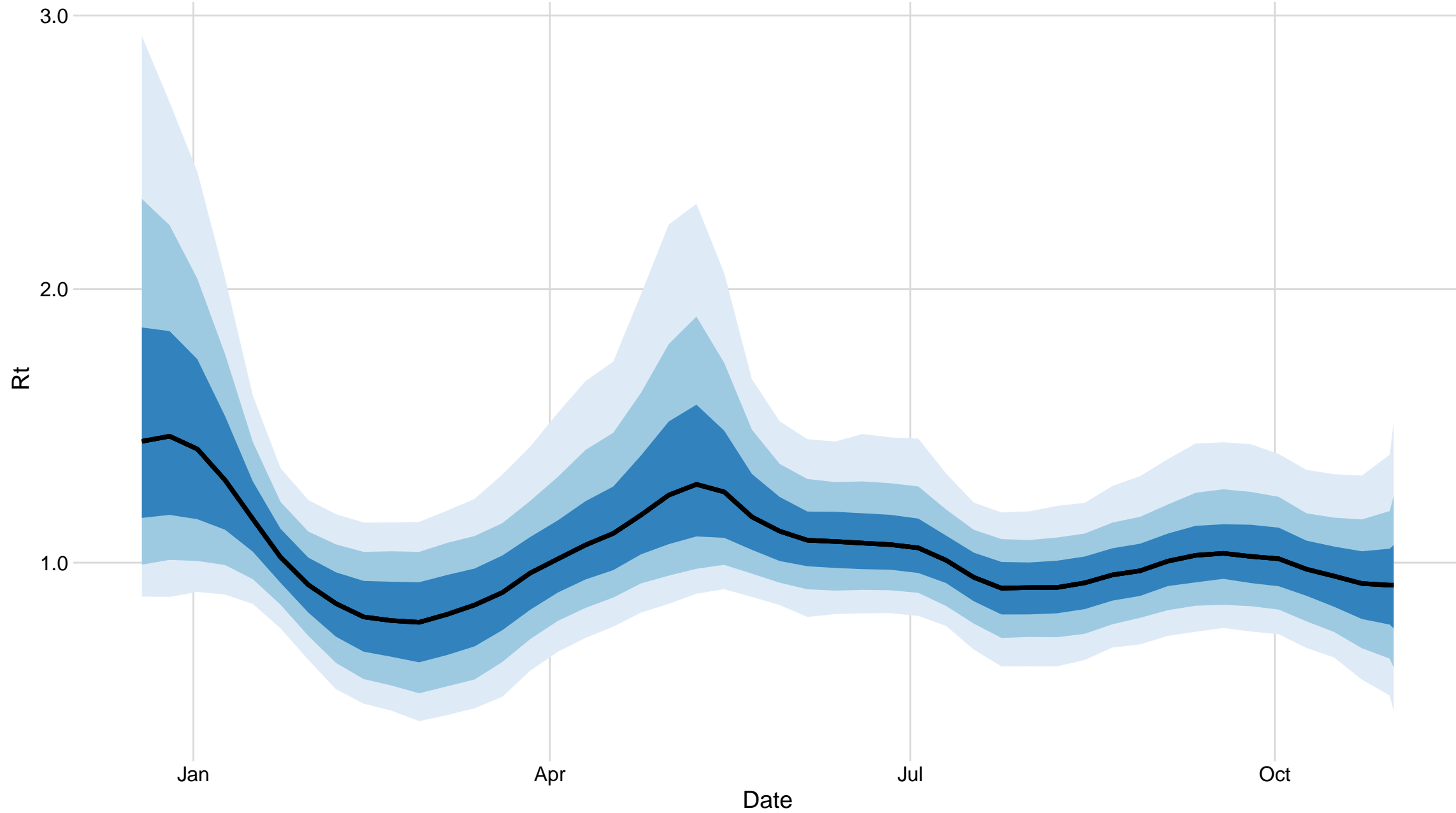
Estimated 2022-10-31



Credible Interval Width 50% 80% 95%

Plumas County

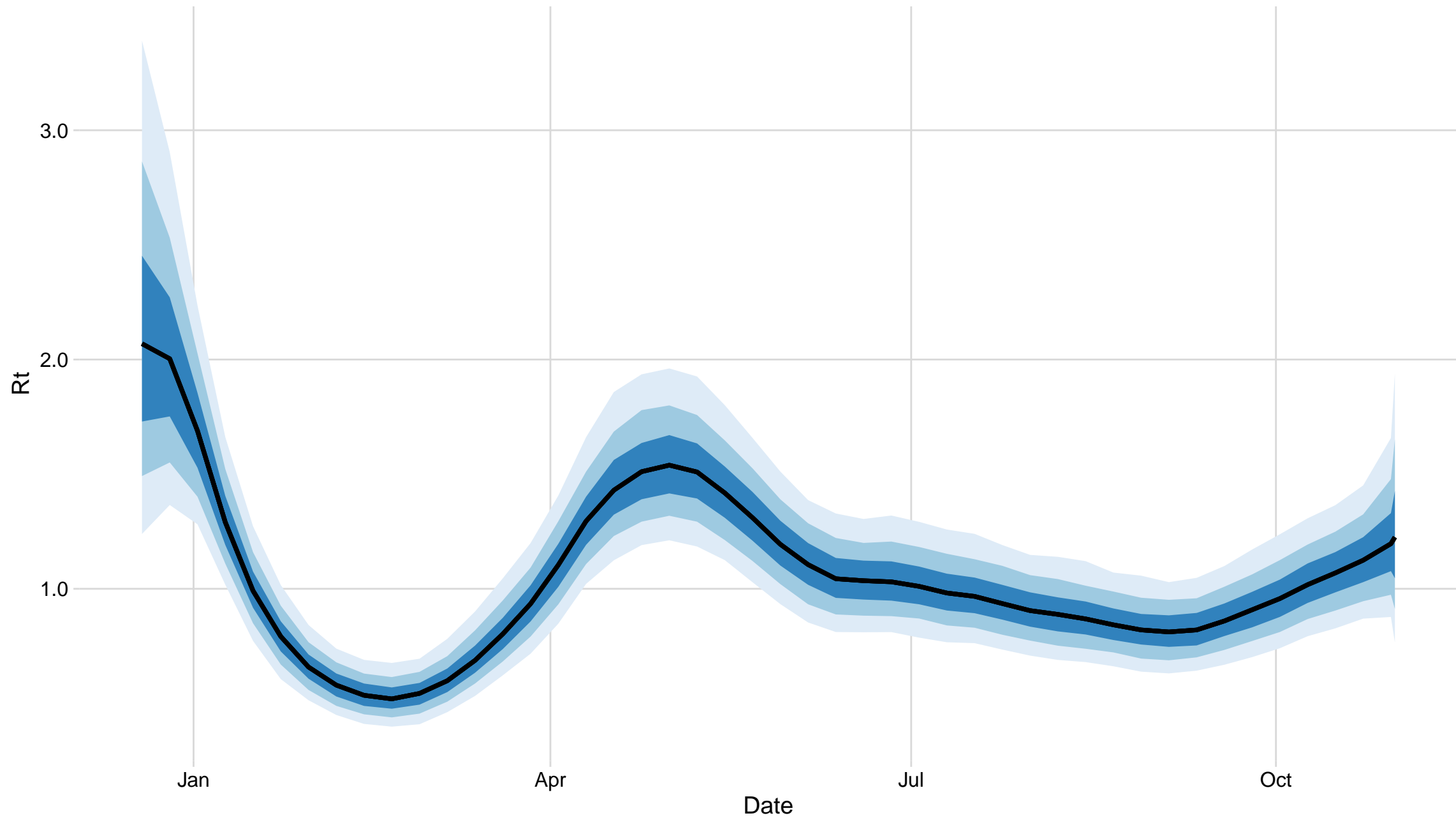
Estimated 2022-10-31



Credible Interval Width 50% 80% 95%

Sacramento County

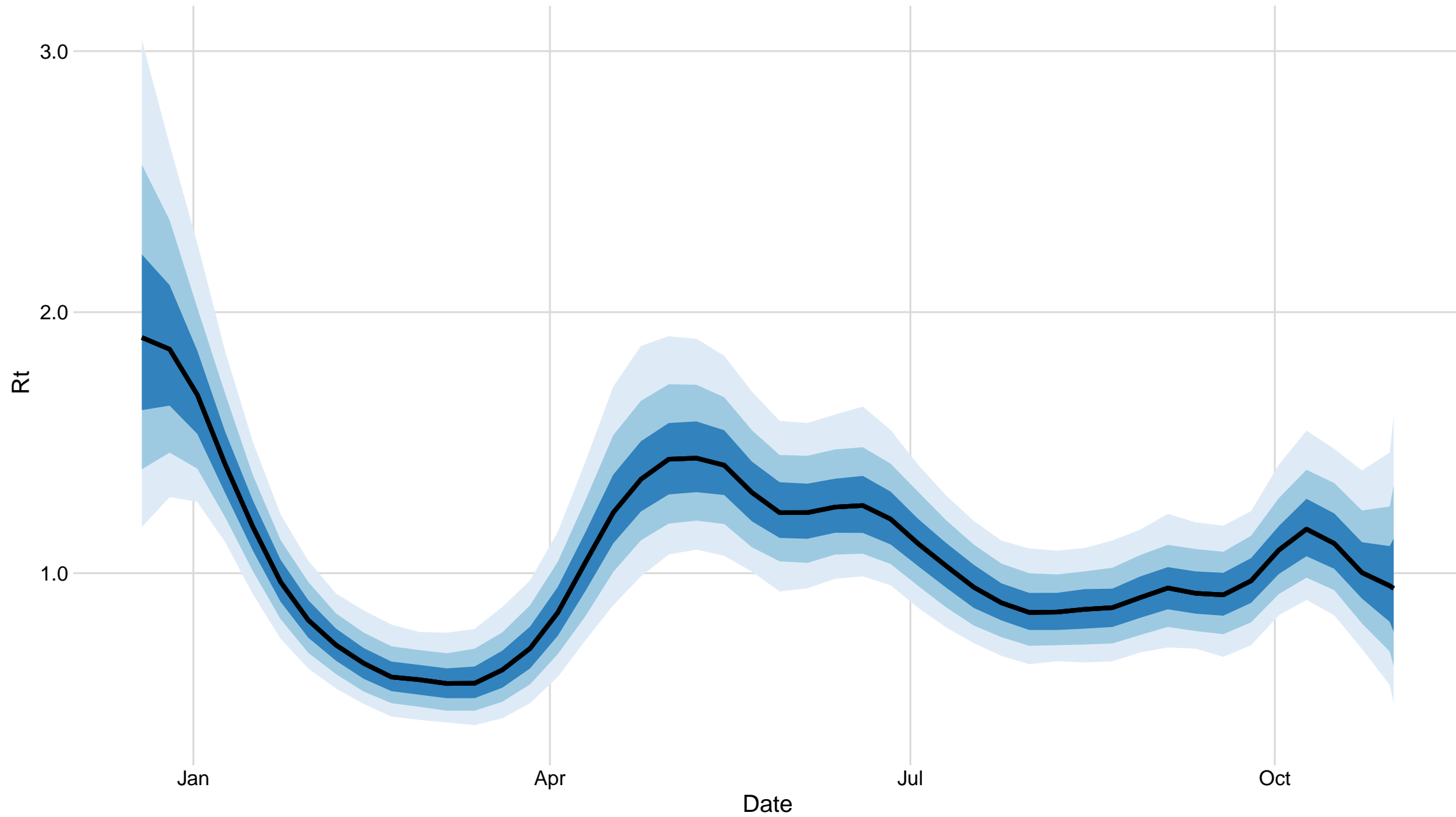
Estimated 2022-10-31



Credible Interval Width 50% 80% 95%

Shasta County

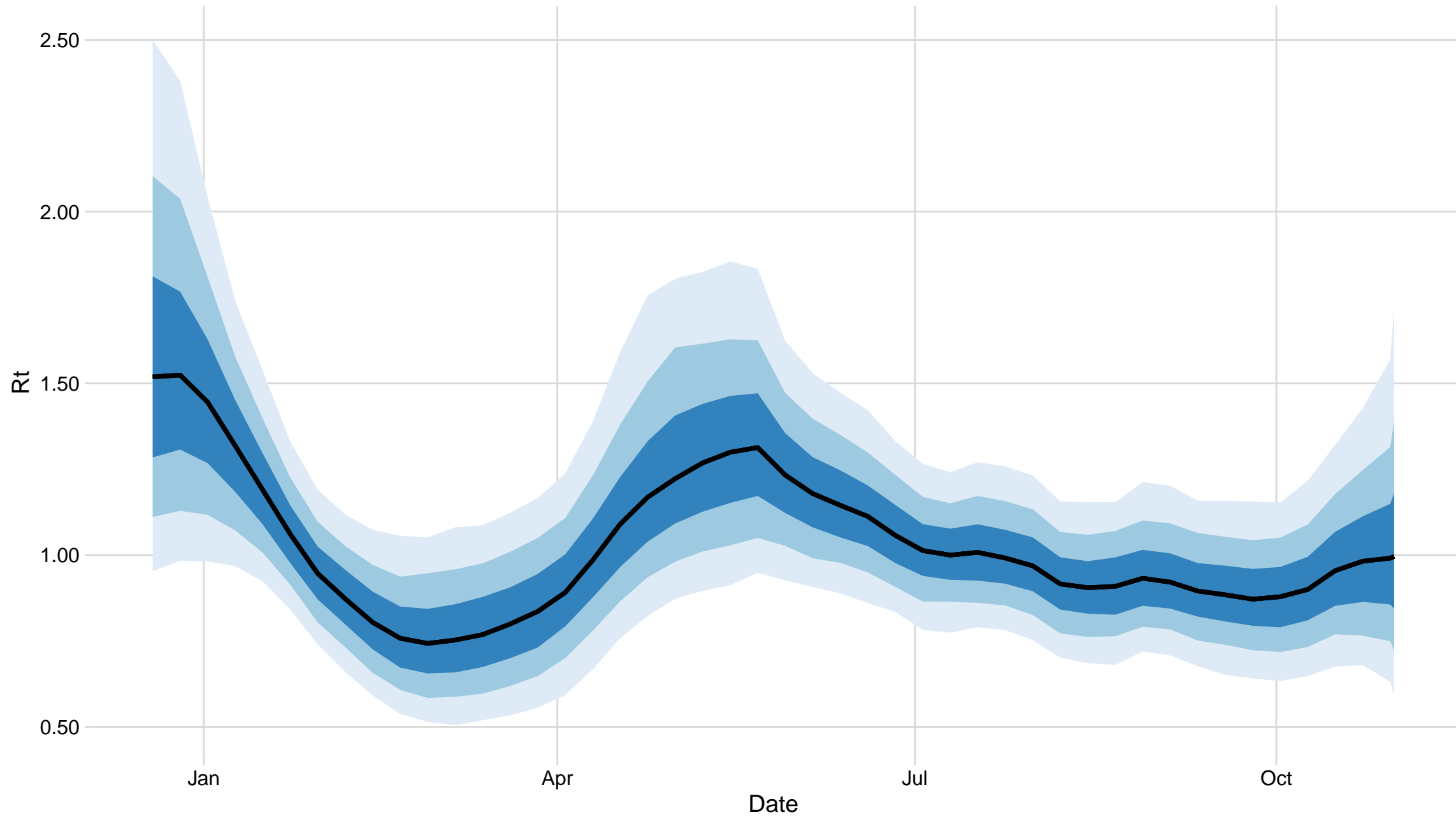
Estimated 2022-10-31



Credible Interval Width 50% 80% 95%

Siskiyou County

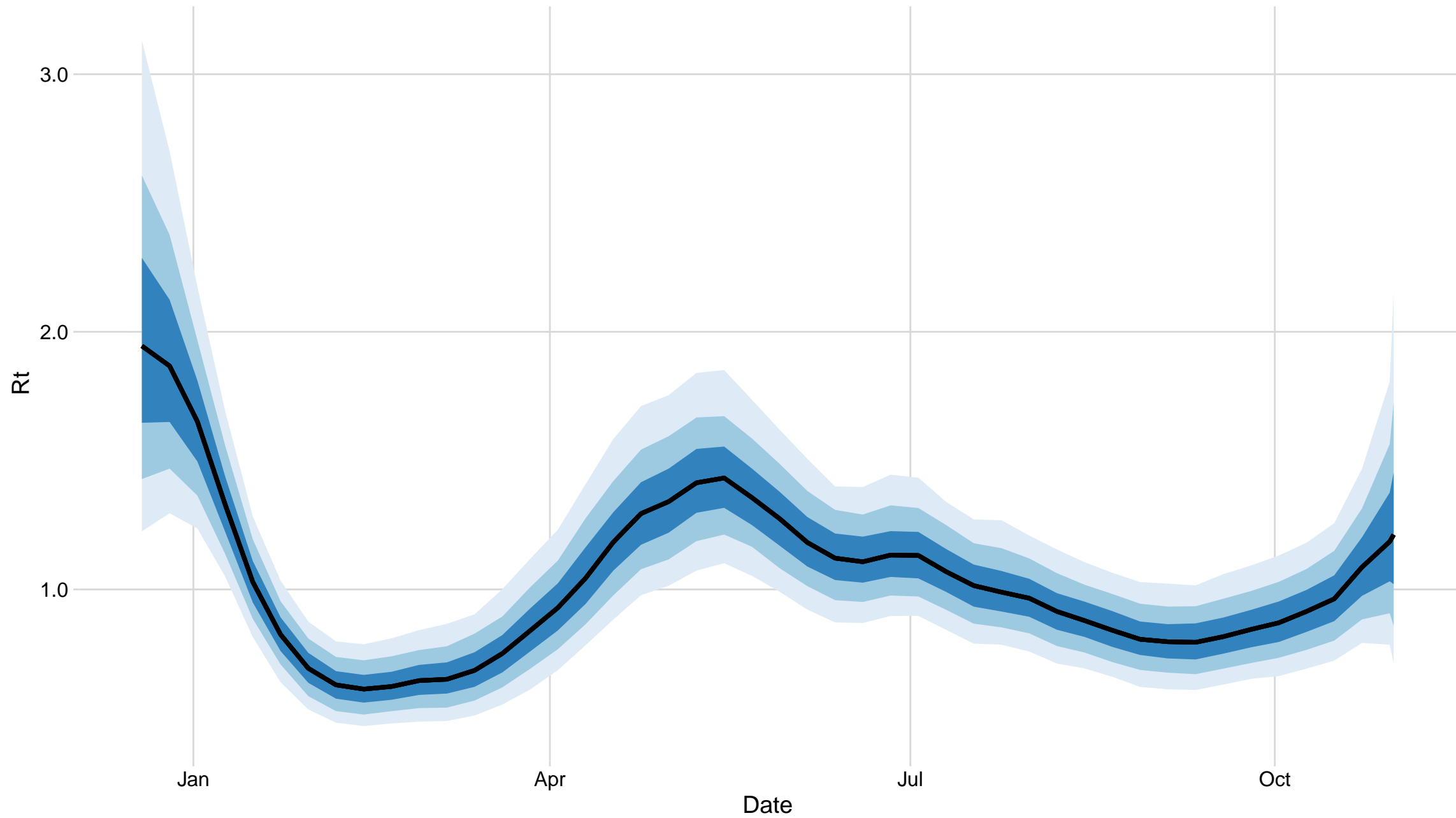
Estimated 2022-10-31



Credible Interval Width 50% 80% 95%

Sutter County

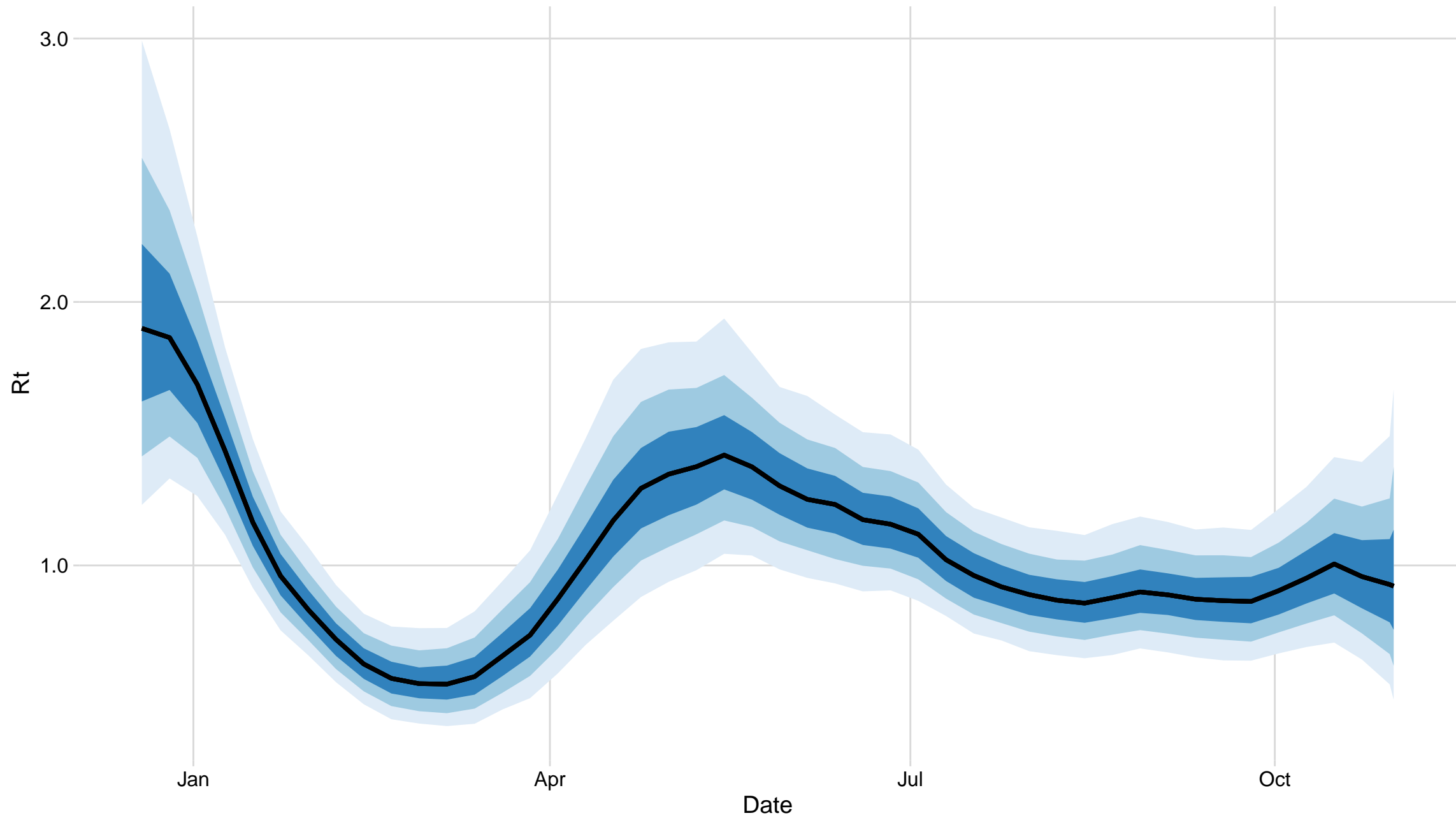
Estimated 2022-10-31



Credible Interval Width 50% 80% 95%

Tehama County

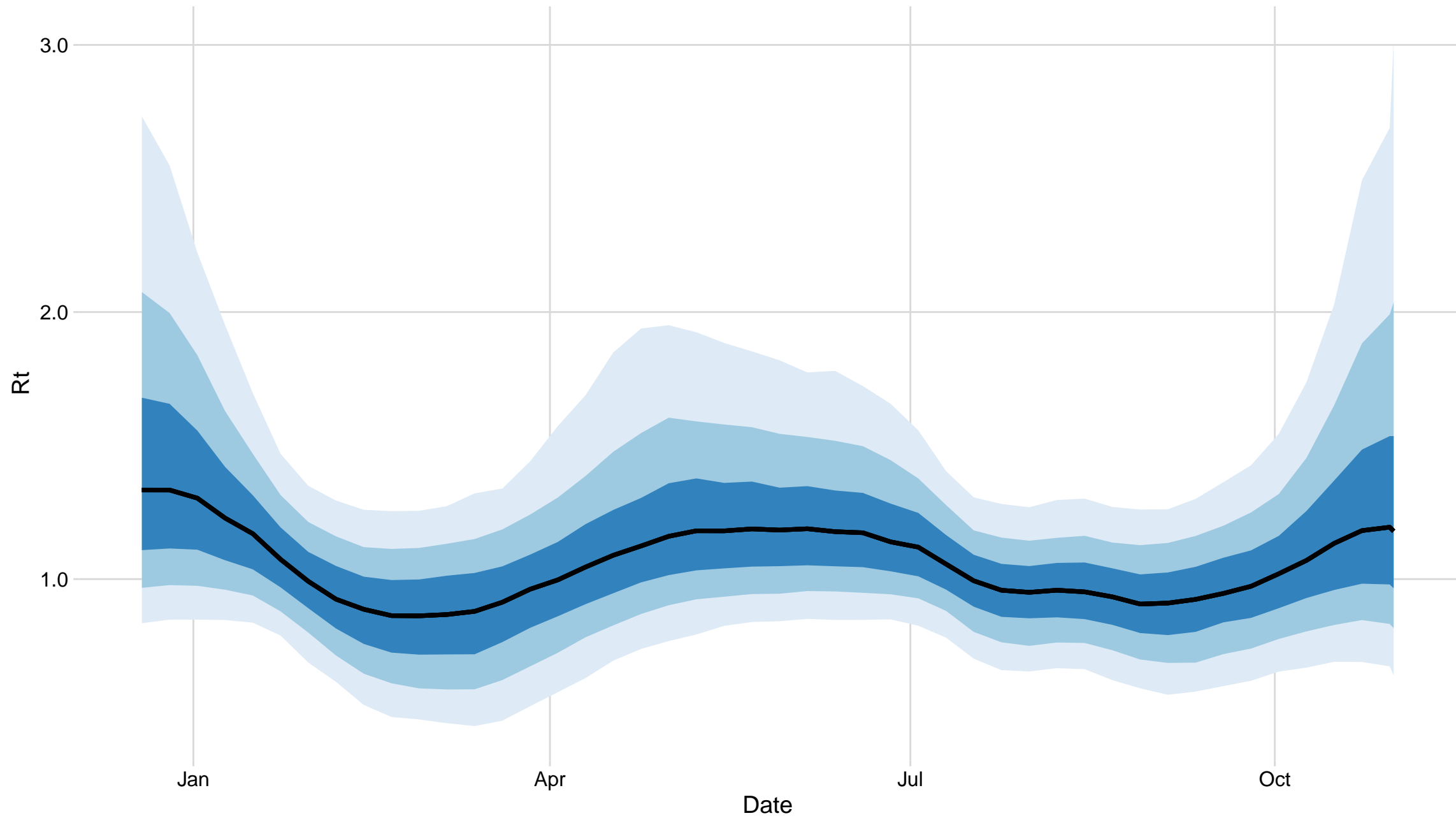
Estimated 2022-10-31



Credible Interval Width 50% 80% 95%

Trinity County

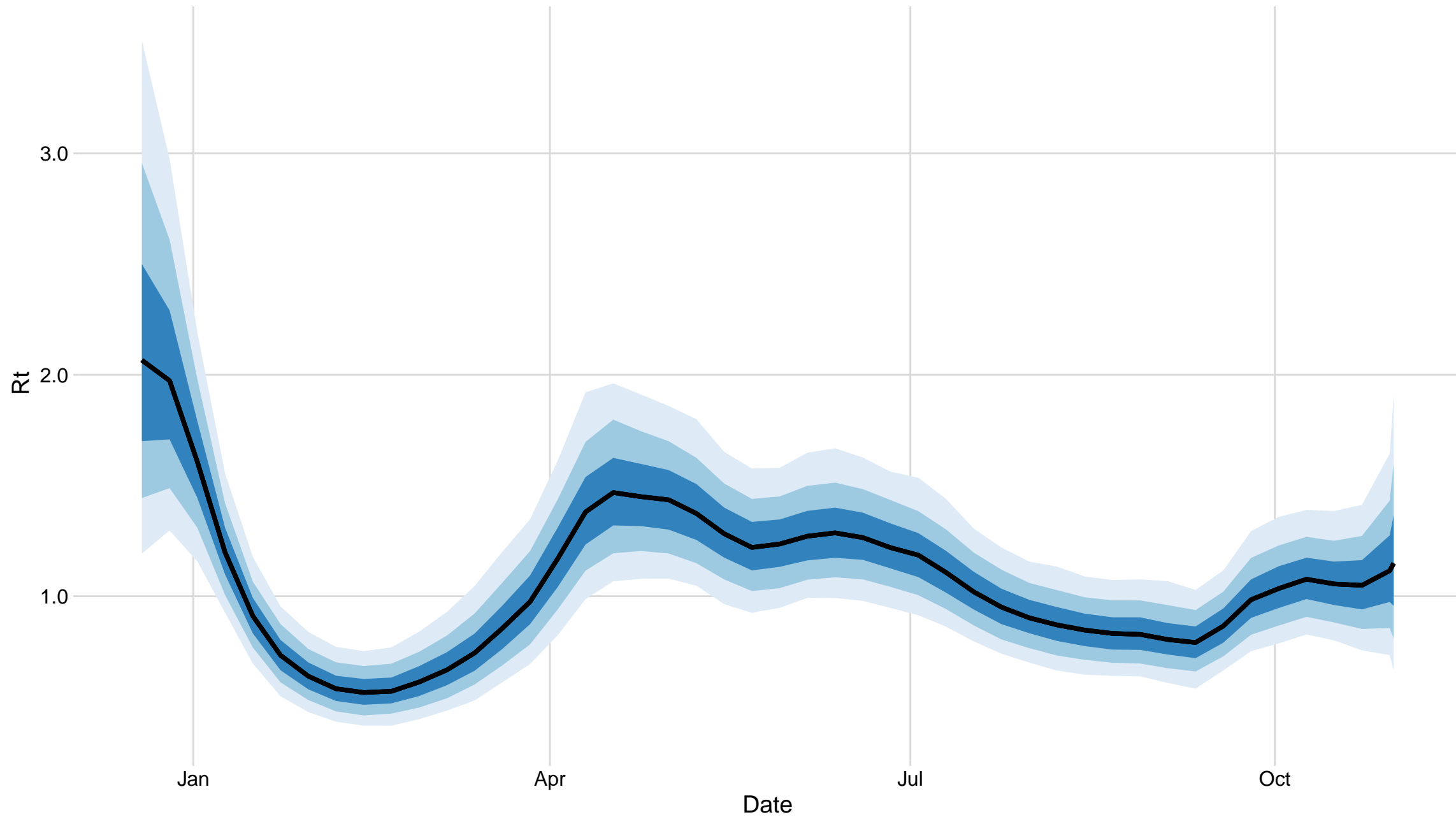
Estimated 2022-10-31



Credible Interval Width 50% 80% 95%

Yolo County

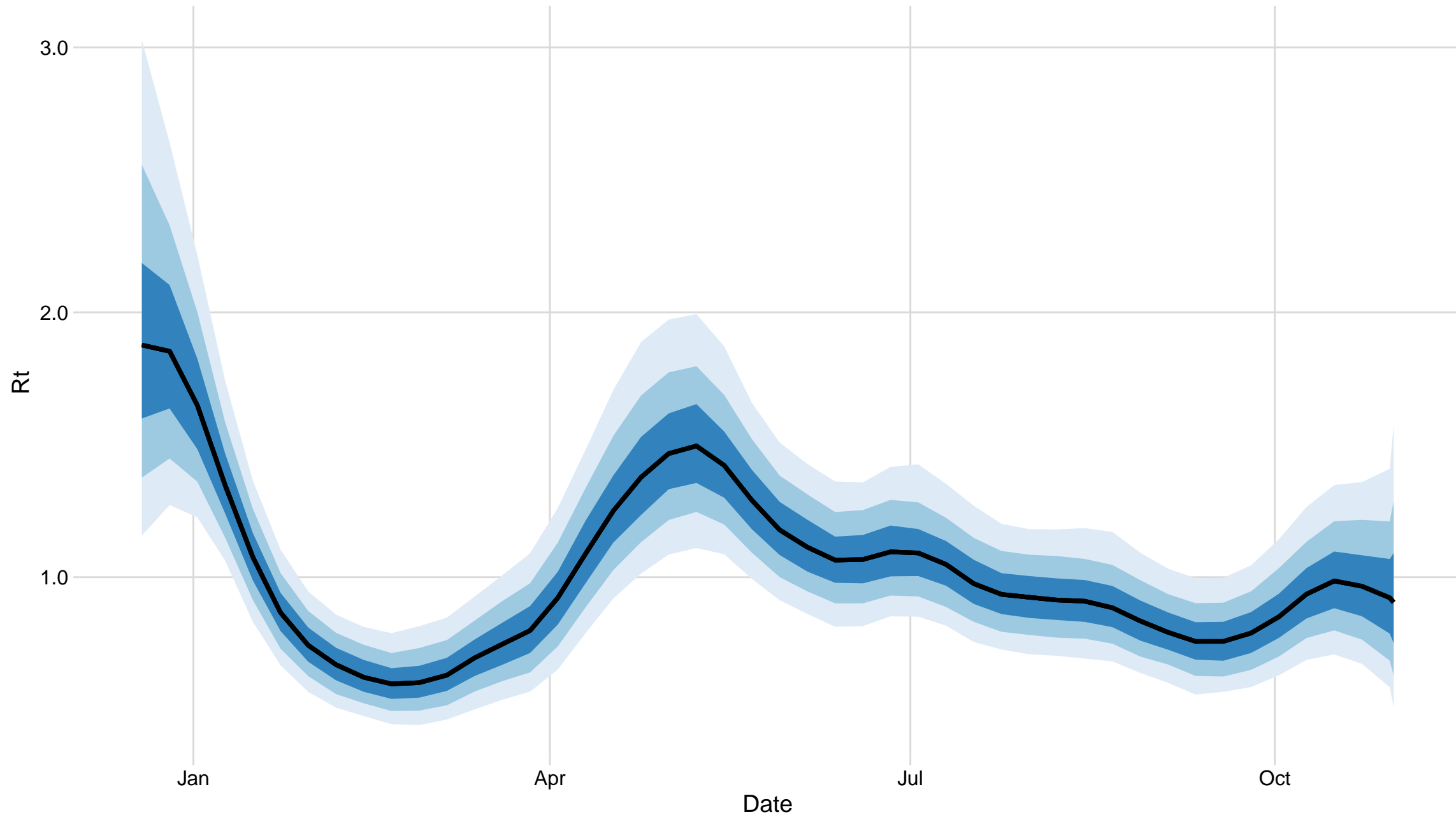
Estimated 2022-10-31



Credible Interval Width 50% 80% 95%

Yuba County

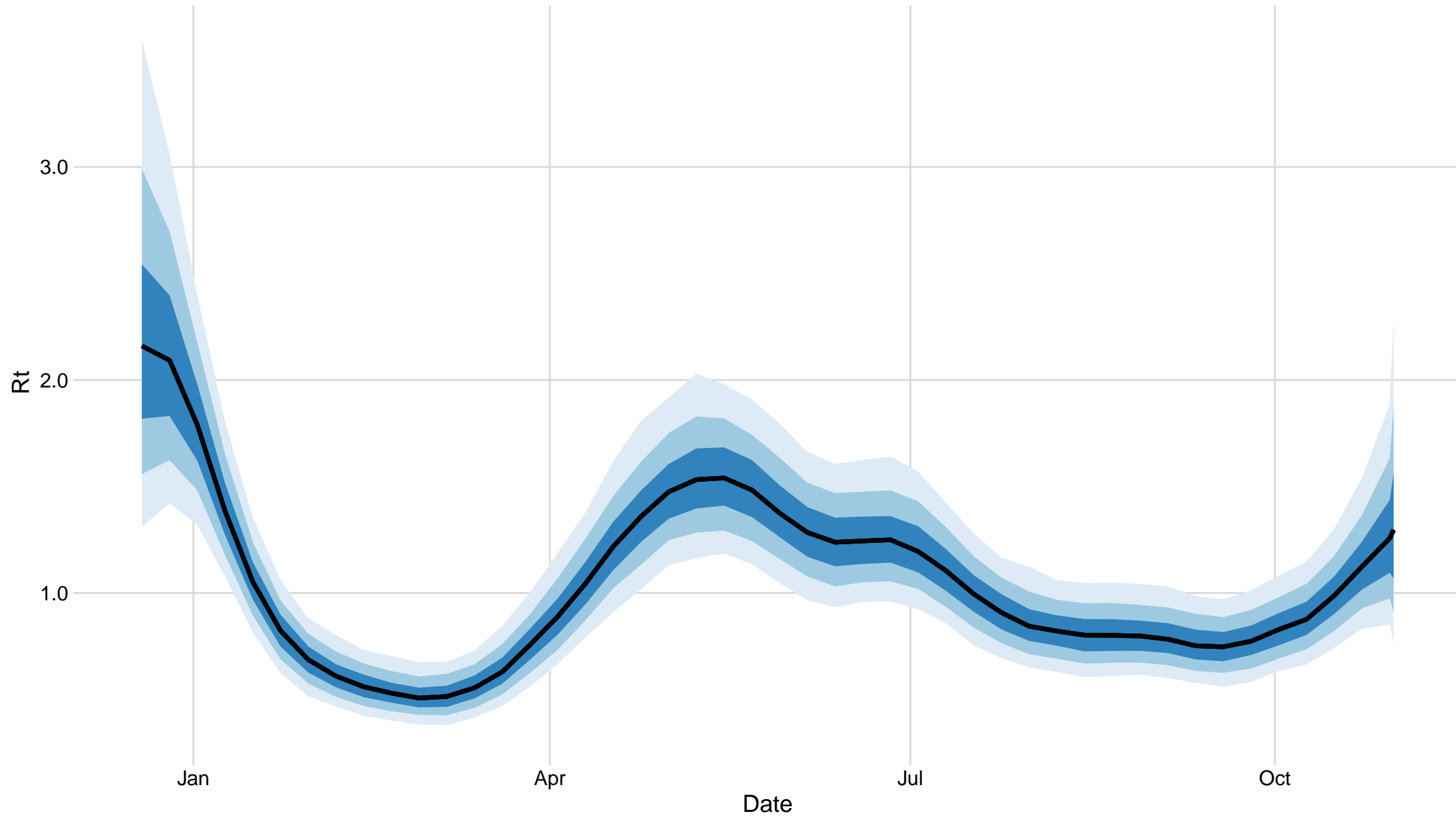
Estimated 2022-10-31



Credible Interval Width 50% 80% 95%

Kern County

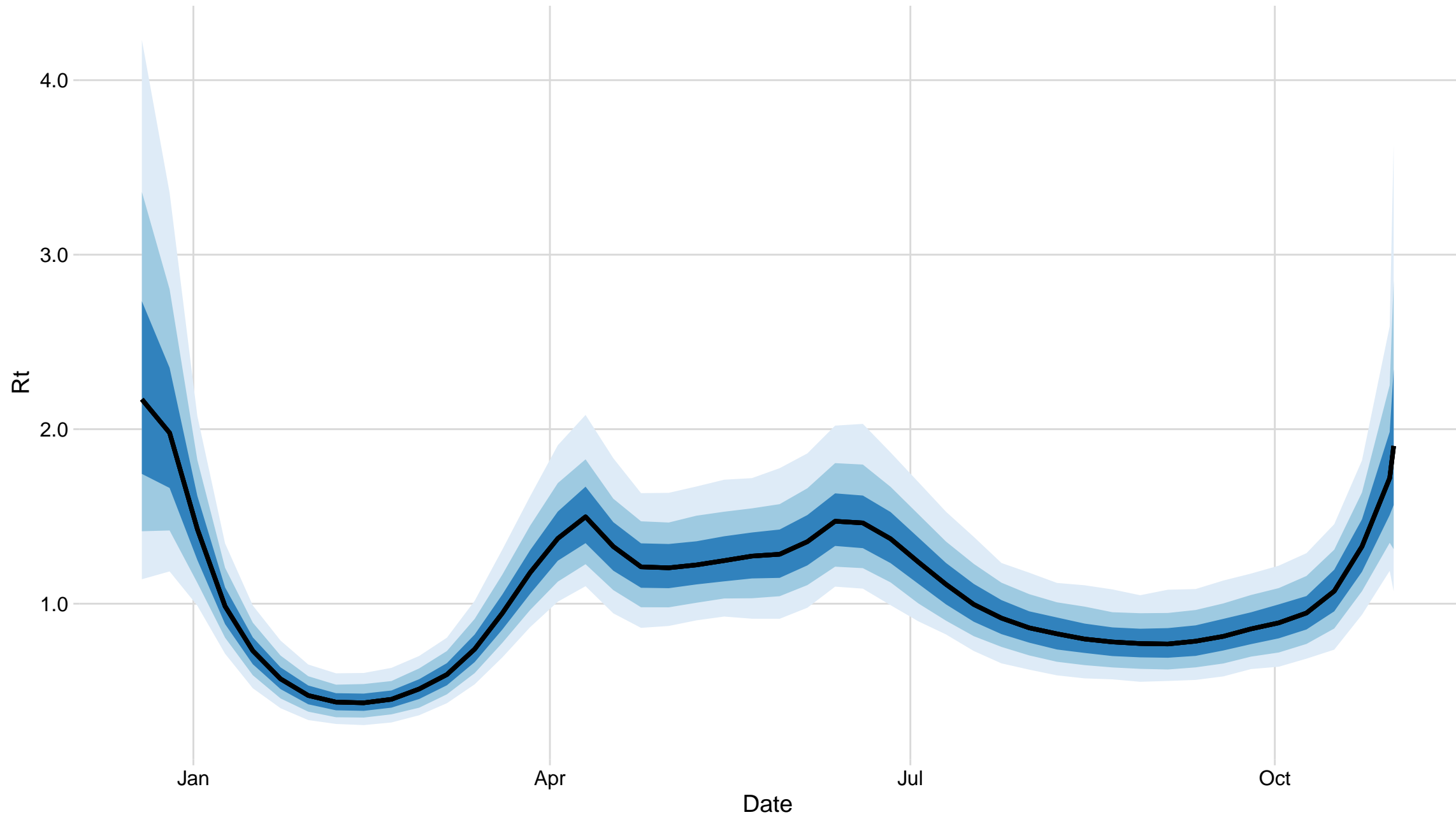
Estimated 2022-10-31



Credible Interval Width 50% 80% 95%

Los Angeles County

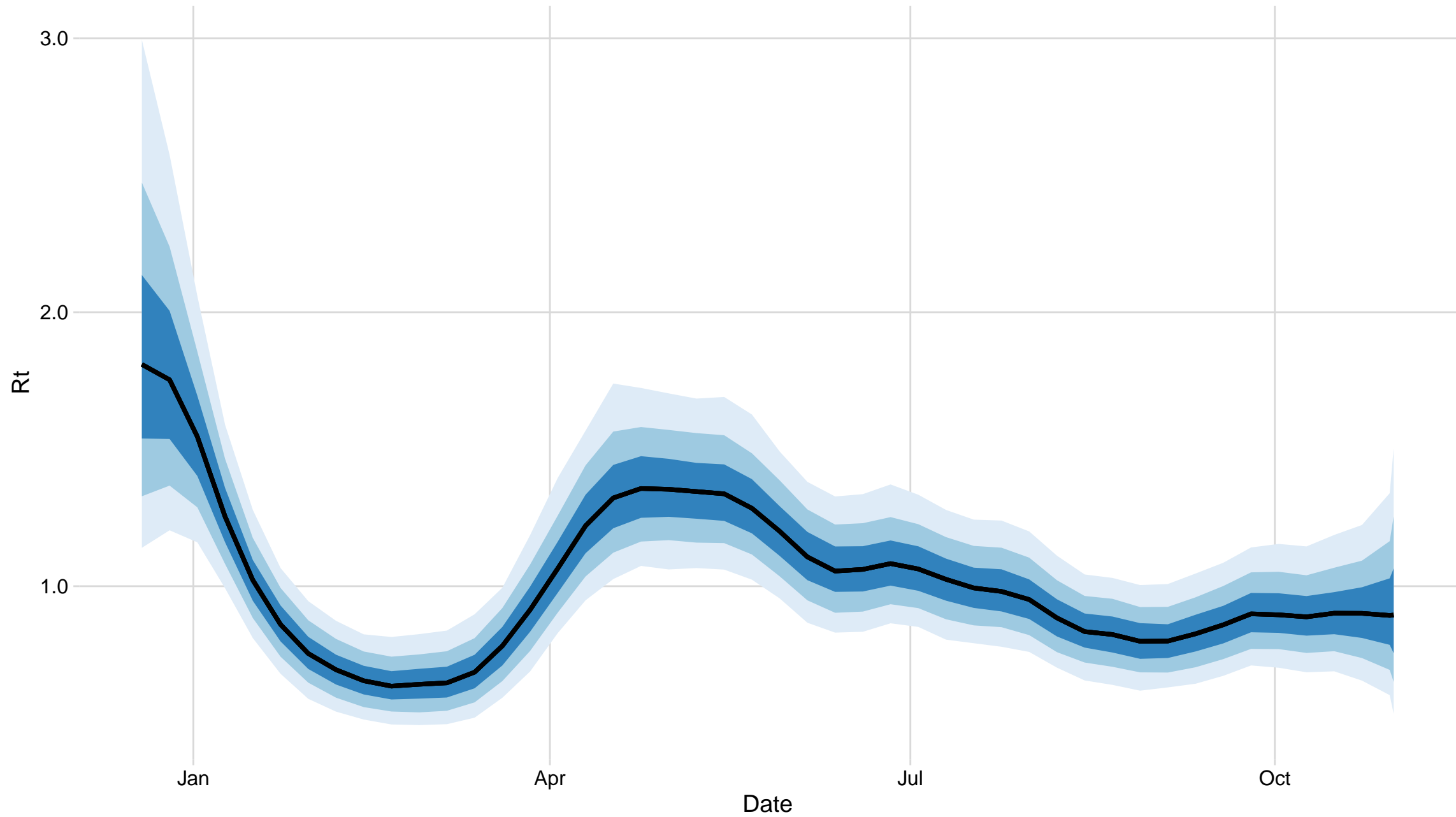
Estimated 2022-10-31



Credible Interval Width 50% 80% 95%

San Luis Obispo County

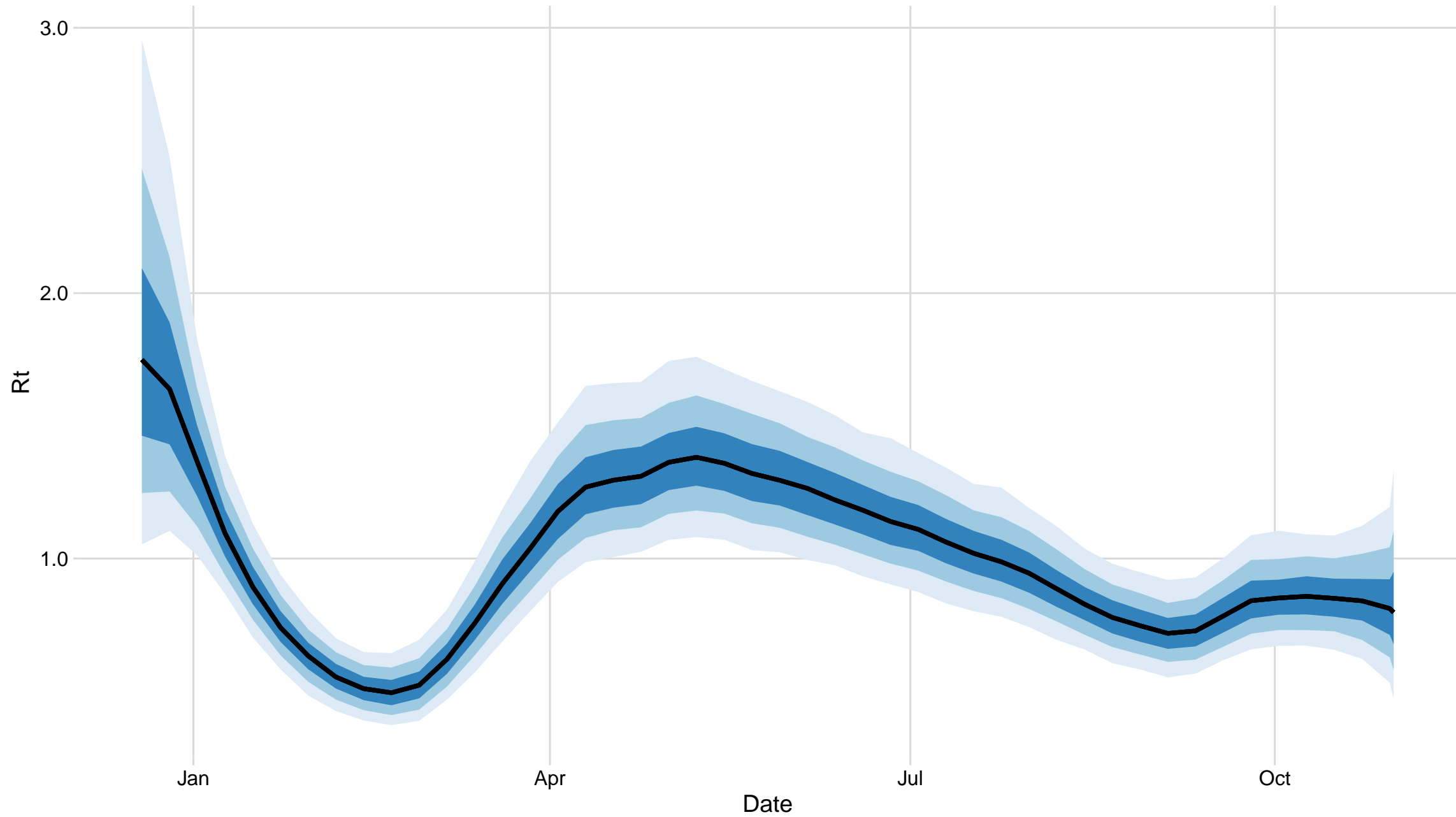
Estimated 2022-10-31



Credible Interval Width 50% 80% 95%

Santa Barbara County

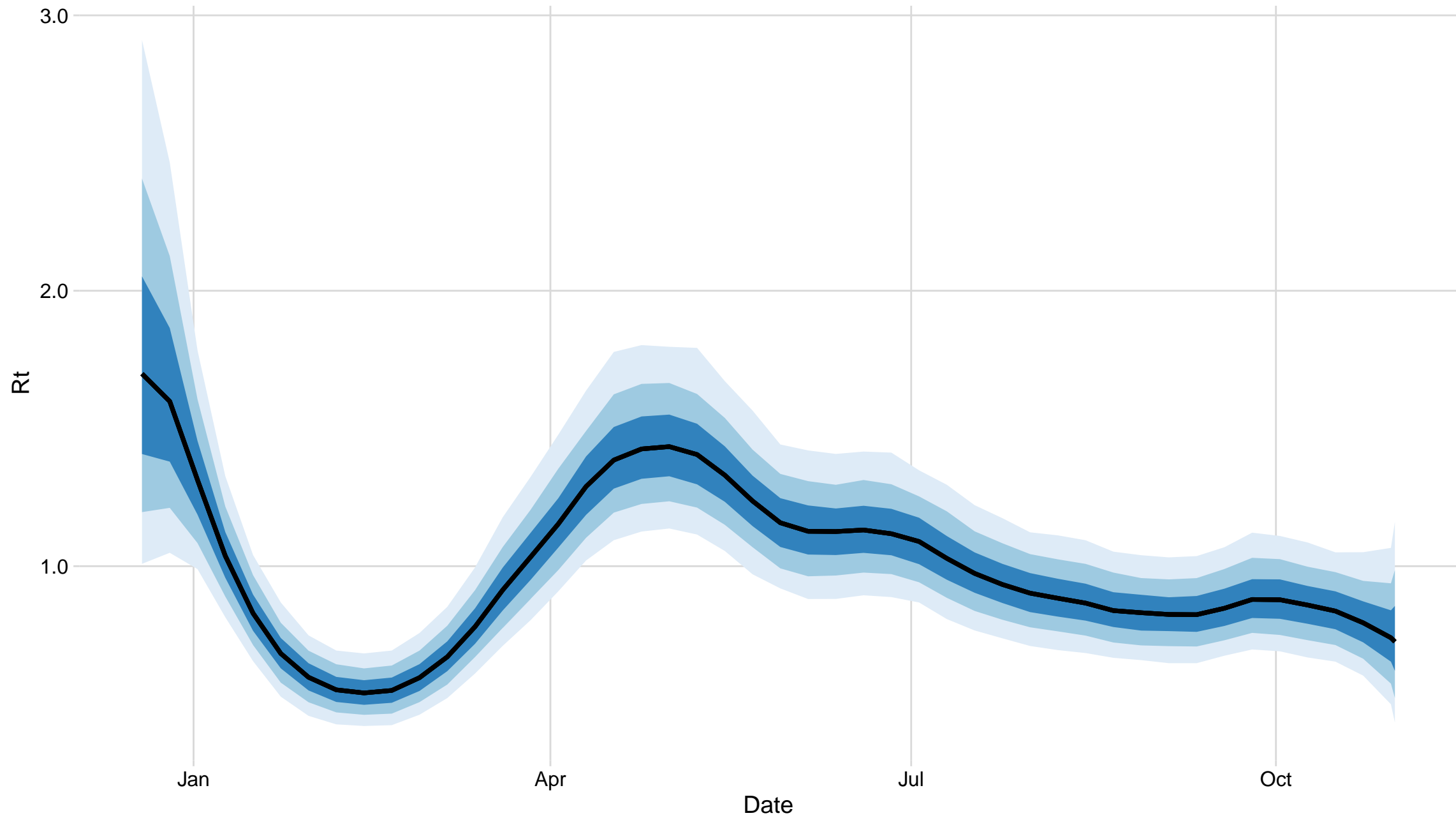
Estimated 2022-10-31



Credible Interval Width 50% 80% 95%

Ventura County

Estimated 2022-10-31



Credible Interval Width 50% 80% 95%