












































Pct	Chris Daly 2004			Mon Oct 2 18:25:37 PDT 2006					Pg 1
100 Block	6TH ST			EVEN					
Num [apt] Street	First Last	Last	Phone	Party	Gen	Age	Bplace	Abs voter_id	History Barcode
172 310 SUP []	MICHAEL SGN []	WHITE VOL []	368-2025	DEM	m	45	CA	N 1038182	[] 
172 307 SUP []	LUPE SGN []	RUIZ VOL []	240-1233	NP-	m	27	CA	N 900150	[] 
172 315 SUP []	LAMONT SGN []	CARTER VOL []	864-6831	DEM	m	28	CA	N 971308	[] 
172 214 SUP []	FELICIA SGN []	WRVGHT VOL []	626-6306	NP-	f	30	CA	N 966749	[] 
172 414 SUP []	MARGARET SGN []	WILLIAMS VOL []	240-1328	DEM	f	32	CA	Y 810725	[] 
172 303 SUP []	BETTY SGN []	TRUJILLO VOL []		DEM	F	42		Y 284582	[V V N N N N] 
172 502 SUP []	PHYLLIS SGN []	THOMPSON VOL []	621-3896	DEM	F	50	AR	Y 835085	[] 
172 513 SUP []	DANIELLE SGN []	WILLIAMS VOL []		NP-	F	34	IL	N 879855	[] 
172 604 SUP []	JOHN SGN []	SCOTT VOL []	724-5591	NP-	M	56	OH	Y 294412	[V V V V V V] 
172 SUP []	EMMETT SGN []	HOULL VOL []	573-9844	DEM	M	37	CA	N 953887	[] 
172 614 SUP []	PHILLIP SGN []	MELTON VOL []	424-8876	NP-	M	50	GU	Y 772310	[N] 
172 407 SUP []	STEPHEN SGN []	MITCHELL VOL []	552-8890	DEM	M	49	CA	N 275052	[N N V V V V] 
172 505 SUP []	CHRISTINE SGN []	JABARIERICKSEN VOL []	650-2901168	NP-	F	42	CO	N 939857	[] 
172 SUP []	INGRID SGN []	AQUINO VOL []	863-3171	DEM	F	65	IL	N 303340	[N N V N N N] 
172 507 SUP []	WILLIE SGN []	LIGGINS VOL []	863-2968	DEM	M	49	NJ	N 961285	[] 
172 SUP []	JAMES SGN []	WHITE VOL []	503-0154	REP	M	44		N 315045	[N N A V V V] 
172 215 SUP []	DEBRA SGN []	JACKSON VOL []	571-1861	DEM	F	55	LA	N 900201	[] 
172 405 SUP []	ELAINE SGN []	WHITE VOL []	863-2550	DEM	F	61	CA	N 900655	[] 
172 503 SUP []	HENRY SGN []	DEWALL VOL []	503-0154	DEM	M	66	SC	N 314999	[N A V V V A] 
172 607 SUP []	EDWIN SGN []	CONTRERAS VOL []	440-6249	REP	M	50	Bolivia	N 2515	[N N N N N N] 
172 304 SUP []	GERALD TIA SGN []	RODGERS VOL []	552-5165	NP-	F	37	WA	N 998768	[] 
172 409 SUP []	SONYA SGN []	RANEY VOL []		DEM	F	40	CA	N 522751	[V V V N] 
172 504 SUP []	ELIGENE SGN []	LUCIUS VOL []	368-7370	DEM	M	20	CA	N 960620	[] 
172 314 SUP []	EMMETT SGN []	HOUSE VOL []	573-9844	NP-	M	37	CA	N 966753	[] 
172 402 SUP []	WILLIAM SGN []	GARRISON VOL []		DEM	M	55	PA	N 730577	[N N N N] 

100 Block Num [apt] Street	First Last	6TH ST Last	Phone	Party	Gen	Age	Bplace	Abs voter_id	History Barcode
172 [415] SUP []	JAY SGN []	WILLIAMS VOL []	572-0175	DEM	M	39	CA	N 330156	[VINININIV] 
172 [415] SUP []	RAVEN SGN []	WINCHELL VOL []	871-3726	DEM	F	35	CA	N 533415	[INININ] 
172 SUP []	JOHNNY SGN []	EVANGELIST VOL []		DEM	M	45	AL	N 762486	[IIVIN] 
172 [507] SUP []	CHARLIE SGN []	JONES VOL []	863-0432	DEM	M	42	TN	N 1016582	[IIII] 
172 [311] SUP []	LARRY SGN []	SANDERS VOL []		DEM	M	57	MO	N 737008	[INININ] 
172 [501] SUP []	DEATRICE SGN []	HUNT VOL []	863-1549	DEM	F	43	CA	N 968158	[IIII] 
172 [212] SUP []	SONJIA SGN []	MILES VOL []		GRN	F	49	CA	N 979634	[IIII] 
172 [501] SUP []	SAM SGN []	DAVIS VOL []	863-1542	NP-	M	44	OH	N 968164	[IIII] 
172 [313] SUP []	MARCUS SGN []	LEWIS VOL []	724-8007	NP-	M	32	CA	N 560588	[IIII] 
172 [611] SUP []	KIRA SGN []	TODD VOL []		NP-	F	38		N 1002648	[IIII] 
172 [306] SUP []	TROY SGN []	NEWMAN VOL []	255-6025	DEM	M	60	CA	N 293658	[VIVIVIVIV] 
172 SUP []	BILLY SGN []	SPRIGGS VOL []		DEM	M	54	CA	N 317175	[NININININ] 
172 [411] SUP []	SAMUEL SGN []	STEWART VOL []	571-7812	DEM	M	64	LA	N 897167	[IIII] 
172 [608] SUP []	BERNADETTE SGN []	WILLIAMS VOL []		DEM	F	45	LA	N 754450	[INININ] 
172 [508] SUP []	DARLENE SGN []	WARD VOL []	255-3130	DEM	F	44	CA	N 579743	[IIII] 
172 [512] SUP []	ANTHONY SGN []	THOMAS VOL []	368-1311	NP-	M	40	CA	Y 283430	[NIVIVIVIN] 
172 [504] SUP []	LOYCE SGN []	FURLOUGH VOL []	621-5274	DEM	F	46	LA	N 420934	[IIII] 
172 [514] SUP []	STEPHEN SGN []	ALLEN VOL []		DEM	M	36	NC	N 833521	[IIII] 
172 [308] SUP []	KAREN SGN []	VAUGHN VOL []		NP-	F	51	LA	N 318378	[NIVIVINIV] 