



























Tanggal	Waktu	Magnitude	Type Magnitude	Latitude	Longitude	Depth	Strike NP1	Dip NP1	Rake NP1	Strike NP2	Dip NP2	Rake NP2	Remark	Beachball
02-Dec-25	12:30:16	4.8	mb	-7.66215	128.25783	129	79	60	64	303	39	127	Banda Sea	
02-Dec-25	13:16:25	4.6	Mw	0.39287	98.61241	49	122	64	62	352	38	133	Northern Sumatra, Indonesia	
03-Dec-25	13:00:50	4.8	mb	-5.68197	130.98083	112	165	89	-18	255	72	-179	Banda Sea	
03-Dec-25	19:19:46	4.4	MLv	-3.6637	138.9696	110	199	48	-64	342	48	-116	West Papua, Indonesia	
04-Dec-25	03:17:25	5.0	mb	1.4983	128.22169	72	352	87	143	84	53	4	Halmahera, Indonesia	
04-Dec-25	04:23:11	5.4	mb	-0.30717	125.70161	36	78	64	41	327	54	147	Southern Molucca Sea	
04-Dec-25	14:42:22	4.9	mb	-4.82654	114.86396	2	334	89	-160	243	70	-1	Java Sea	
05-Dec-25	20:42:23	5.0	Mw	-10.58136	119.3158	41	117	76	16	23	75	166	Sumba Region, Indonesia	
06-Dec-25	00:44:34	4.9	Mw(mB)	1.70781	127.23917	97	305	25	11	205	85	115	Halmahera, Indonesia	
07-Dec-25	04:55:54	5.0	Mw	-6.69213	131.24956	27	166	89	176	256	86	1	Tanimbar Islands Region, Indo	
08-Dec-25	05:19:08	4.0	MLv	-2.95323	130.24309	6	271	88	29	180	61	178	Seram, Indonesia	
09-Dec-25	07:02:54	5.2	Mw	2.53668	95.9072	17	120	68	99	276	23	68	Off West Coast of Northern Su	
12-Dec-25	04:29:21	4.9	MLv	0.34975	122.09731	169	295	72	173	28	83	19	Minahassa Peninsula, Sulawesi	
13-Dec-25	20:09:42	4.5	MLv	0.28846	121.91908	183	244	60	120	15	42	49	Minahassa Peninsula, Sulawesi	
14-Dec-25	11:55:42	4.0	Mw(mB)	-7.30314	125.72791	500	290	83	156	23	66	8	Banda Sea	
14-Dec-25	12:03:29	5.2	mb	1.95719	126.50317	49	342	65	152	85	65	27	Northern Molucca Sea	
14-Dec-25	00:58:14	4.9	Mw	-3.35123	101.26392	46	136	69	80	342	23	115	Southern Sumatra, Indonesia	
20-Dec-25	10:33:26	5.2	mb	0.51731	121.94628	113	39	19	47	263	76	103	Minahassa Peninsula, Sulawesi	

21-Dec-25	04:02:10	5.2	Mw(mB)	-6.77558	131.3846	75	171	75	102	311	19	51	Tanimbar Islands Region, Indo	
21-Dec-25	12:21:47	5.7	Mw(mB)	1.46422	126.33683	29	186	50	101	349	41	77	Northern Molucca Sea	
24-Dec-25	05:30:33	4.4	Mw	-4.47326	102.60518	29	77	50	36	322	63	134	Southern Sumatra, Indonesia	
26-Dec-25	07:47:56	4.6	MLv	4.14604	97.49641	1	299	87	8	209	82	177	Northern Sumatra, Indonesia	
27-Dec-25	00:22:33	5.4	Mw	-5.57069	102.21902	39	122	58	88	306	32	93	Southern Sumatra, Indonesia	
27-Dec-25	01:10:15	5.5	mb	-5.56358	102.22753	42	125	71	91	303	19	88	Southern Sumatra, Indonesia	
27-Dec-25	03:00:19	4.8	MLv	-5.56685	102.28101	23	144	76	83	349	16	115	Southern Sumatra, Indonesia	
28-Dec-25	02:11:37	4.7	MLv	-0.18177	100.09206	10	134	89	-160	44	70	-1	Southern Sumatra, Indonesia	
30-Dec-25	20:55:10	4.4	Mw	1.27931	123.2171	23	3	60	-161	264	74	-31	Minahassa Peninsula, Sulawesi	