

DATA VISUALIZATION SELF EXPLORATION!




Here begins my journey on data
analytics and visualization in
Kabinet KM ITB



Indra Febrio Nugroho

Informatics ITB

 indrafnugroho

ABOUT ME



DATA SOURCE

Internet users data,
Internet speed data,
& Gross national income data

DATA ANALYSIS

Python



DATA VISUALIZATION

Matplotlib
(Python library)


SOURCE CODE

It's all on my Github page



01

DATA SOURCE



<https://www.internetworldstats.com/>

<https://www.speedtest.net/global-index>

[https://en.m.wikipedia.org/wiki/List_of_countries_by_GNI_\(nominal\)_per_capita](https://en.m.wikipedia.org/wiki/List_of_countries_by_GNI_(nominal)_per_capita)

DATA SOURCE



INTERNET
USERS

INTERNET
SPEED

GNI



02

DATA ANALYSIS

DATA ANALYSIS

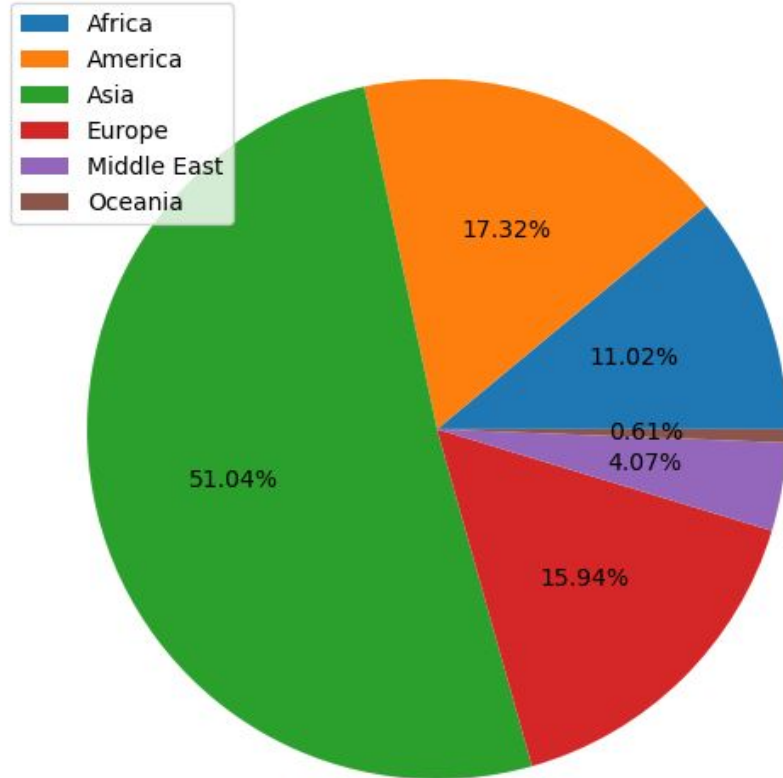
A FEW STEPS TO GET INSIGHT OF YOUR DATA

- Set up Python environment in your computer
- Install a few Python libraries needed (bs4, requests, pandas, matplotlib)
- Do data scraping and store your data in a json/excel format
- Get insight of your data by doing statistical operations(?)



03 DATA VISUALIZATION



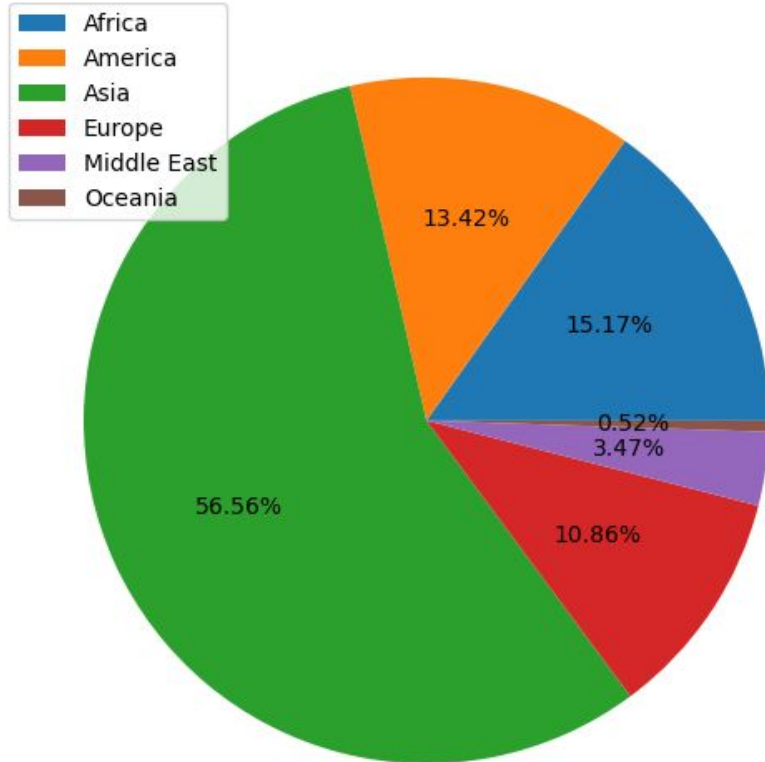


WORLD'S INTERNET USERS PERCENTAGE

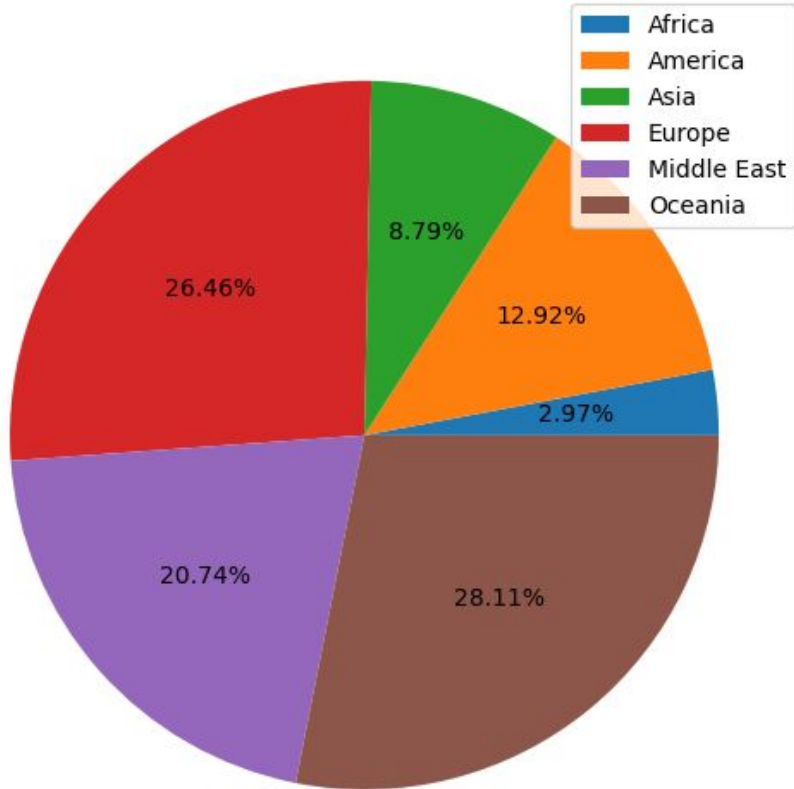
	STANDARD DEVIATION
AFRICA	2.205947e+07
AMERICA	5.965042e+07
ASIA	1.804333e+08
EUROPE	2.609839e+07
MIDDLE EAST	1.767973e+07
OCEANIA	1.003459e+07



WORLD'S POPULATION PERCENTAGE



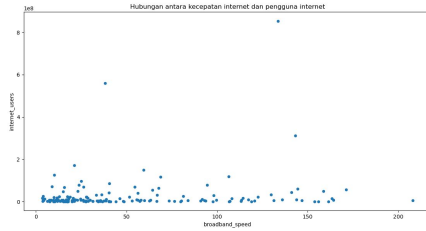
	STANDARD DEVIATION
AFRICA	3.874403e+07
AMERICA	6.778379e+07
ASIA	3.511945e+08
EUROPE	3.004090e+07
MIDDLE EAST	2.256618e+07
OCEANIA	1.063263e+07



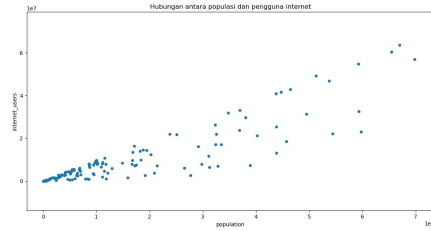
WORLD'S GNI PERCENTAGE

	STANDARD DEVIATION
AFRICA	3.523167e+03
AMERICA	1.308612e+04
ASIA	1.349253e+04
EUROPE	1.847819e+04
MIDDLE EAST	1.959057e+04
OCEANIA	2.618672e+04

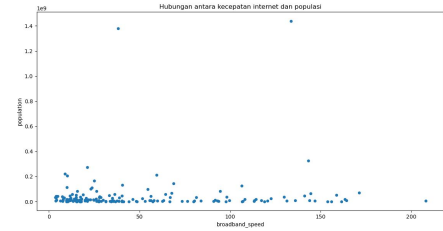
SCATTER PLOT(S)



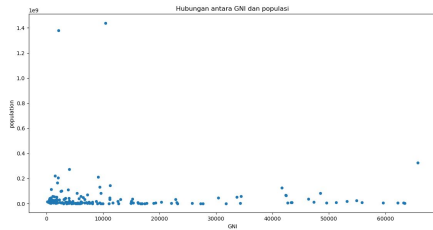
Correlation of
internet speed and
internet users



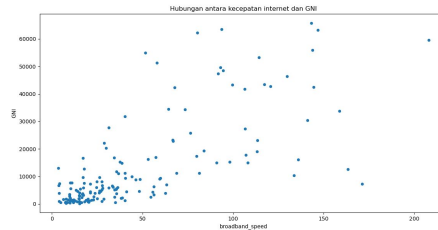
Correlation of
population and
internet users



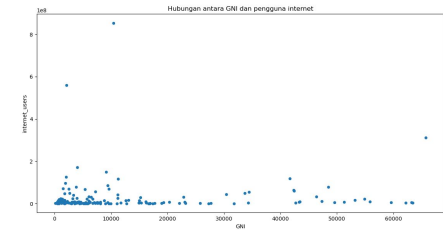
Correlation of
internet speed and
population



Correlation of GNI and
population

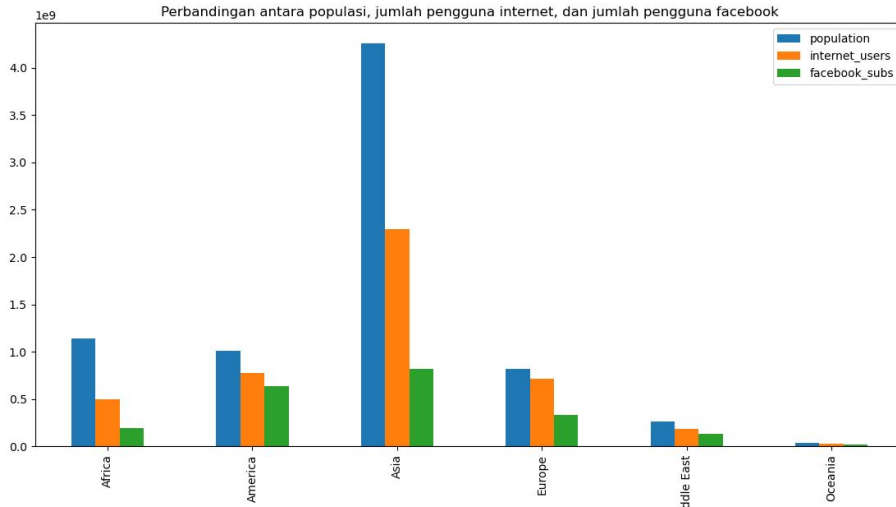


Correlation of
internet speed and GNI

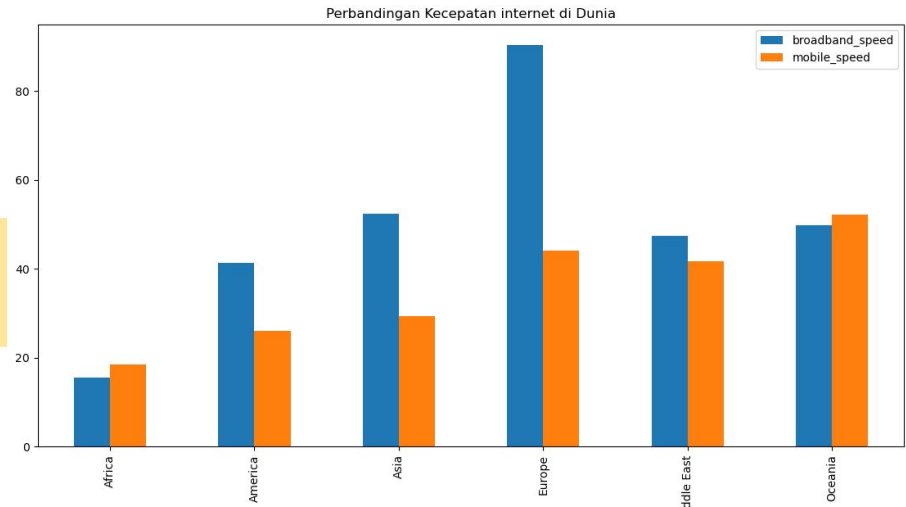


Correlation of GNI and
internet users

BAR CHART(S)



Comparison of population,
internet users, and
facebook users

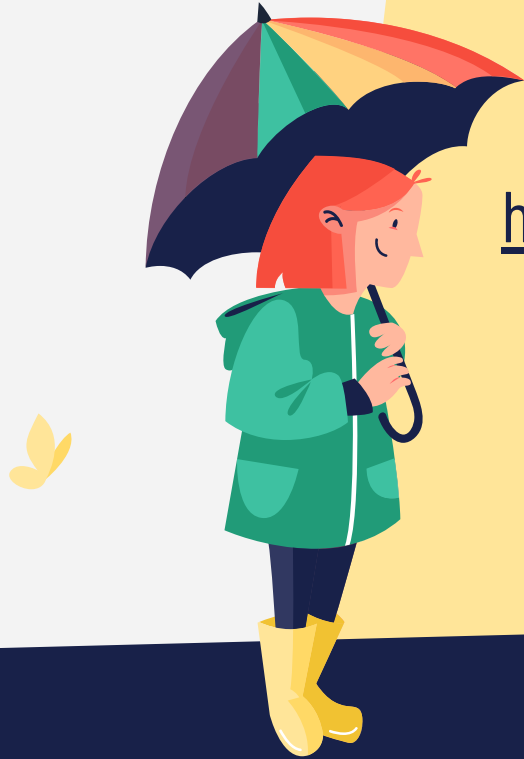


Comparison of worlds'
broadband internet speed
and mobile internet speed



04

SOURCE CODE



[https://github.com/indrafnugroho/
Data-Visualization-Exploration](https://github.com/indrafnugroho/Data-Visualization-Exploration)



THANKS!



Do you have any questions?

`youremail@freepik.com`

`+91 620 421 838`

`yourcompany.com`

CREDITS: This presentation template was created by **Slidesgo**, including icons by **Flaticon**, and infographics & images by **Freepik**.

Please keep this slide for
attribution.

