

Map of Floristic Ignorance (MFI)

Longitude

2300000

2200000

4300000

4350000

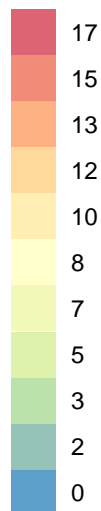
4400000

4450000

4500000

Latitude

IFI



Traditional richness map (without uncertainties)

Longitude

2300000

2200000

4300000

4350000

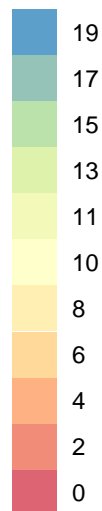
4400000

4450000

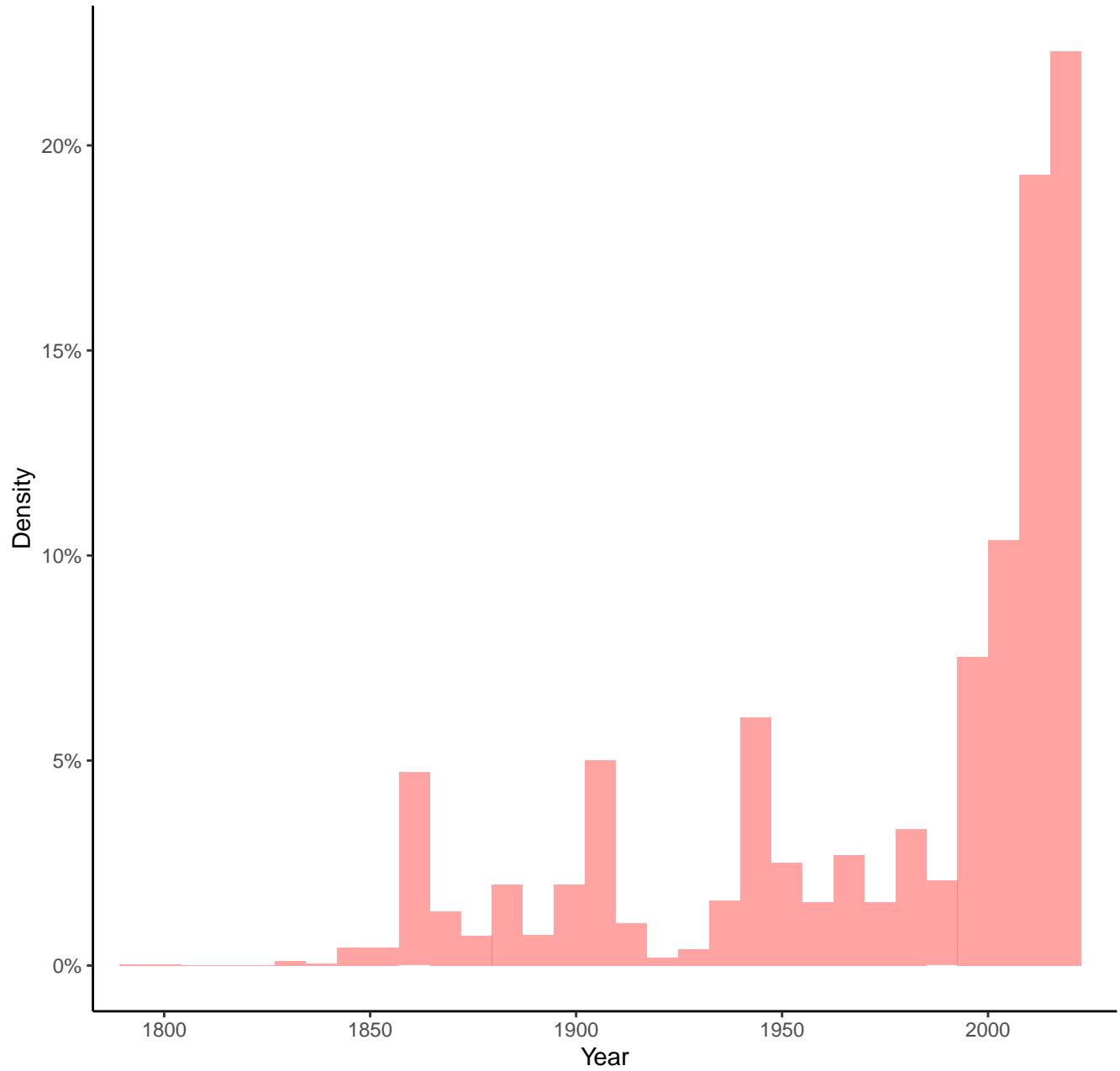
4500000

Latitude

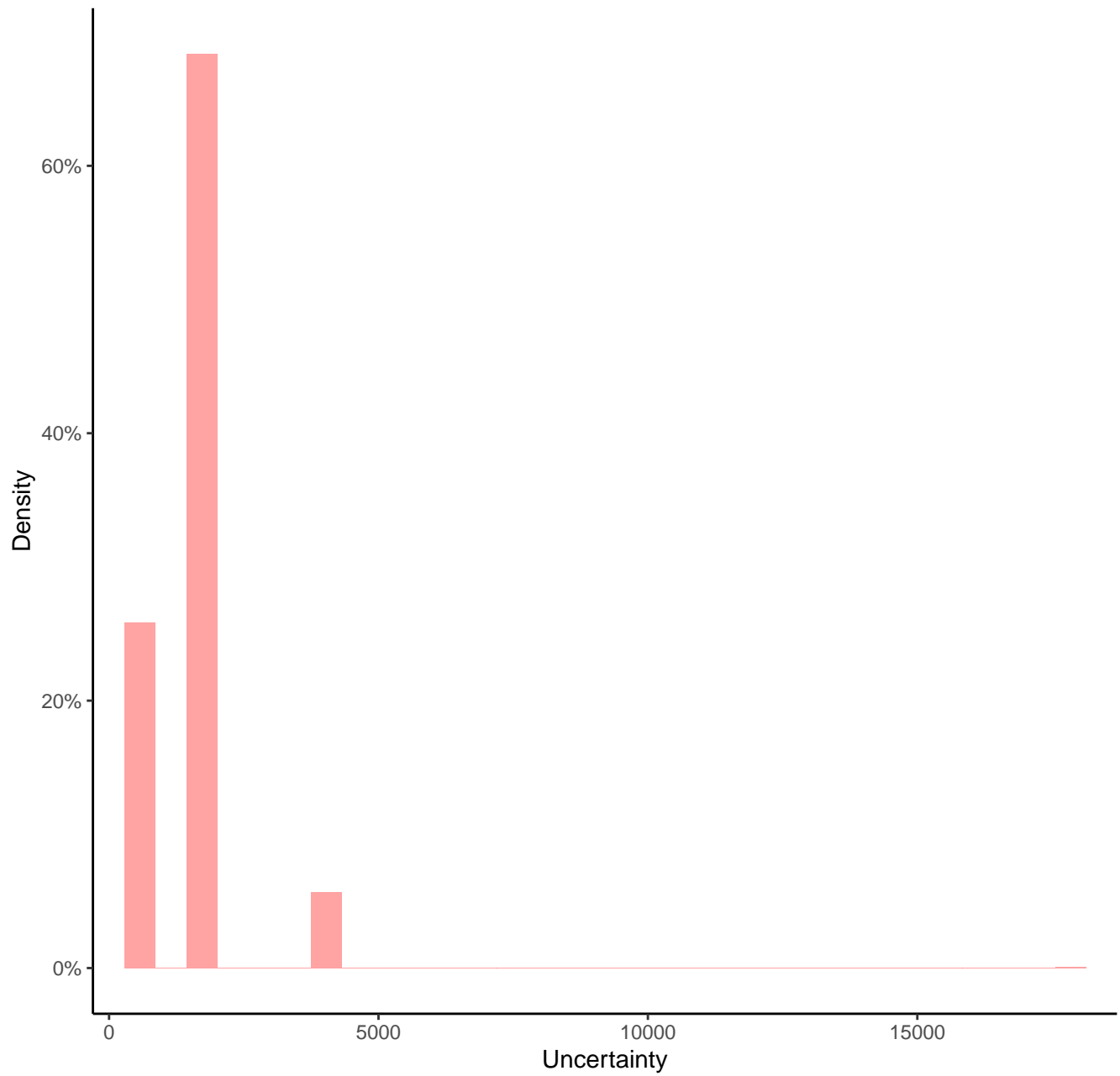
value



Occurrence dates distribution



Occurrence uncertainties distribution



	names	values
1	Started	2020-09-14 11:04:12
2	Finished	2020-09-14 11:16:58
3	Elapsed time	12.7535307010015
4	CRS	+init=epsg:3035
5	Cell size (Km)	5
6	100 years % loss ratio (tau)	20
7	Occurrence within	3438
8	Total occurrence computed	3481
9	Occurrence uncertanties (metres; median value)	1784
10	Occurrence dates (year; median value)	2003