

FRONT END advance task

Weather radar

Description of the task

- Implement a weather radar application that shows the locations of the Etteplan offices listed below weather data for the current day.
- The application displays the following weather information every three hours: Temperature, Wind speed, Humidity (in percent) and Precipitation (in millimeters).
- The locations of the offices involved are Tampere, Jyväskylä, Kuopio and Espoo.
- Weather data is retrieved from the OpenWeatherMap service.
- Documentation of the interfaces used for the task can be found at <https://openweathermap.org/current> and <https://openweathermap.org/forecast5>
- To use the API, you must create IDs in the OpenWeatherMap service. Registration for the service is free.
- The registration form can be found at https://home.openweathermap.org/users/sign_up

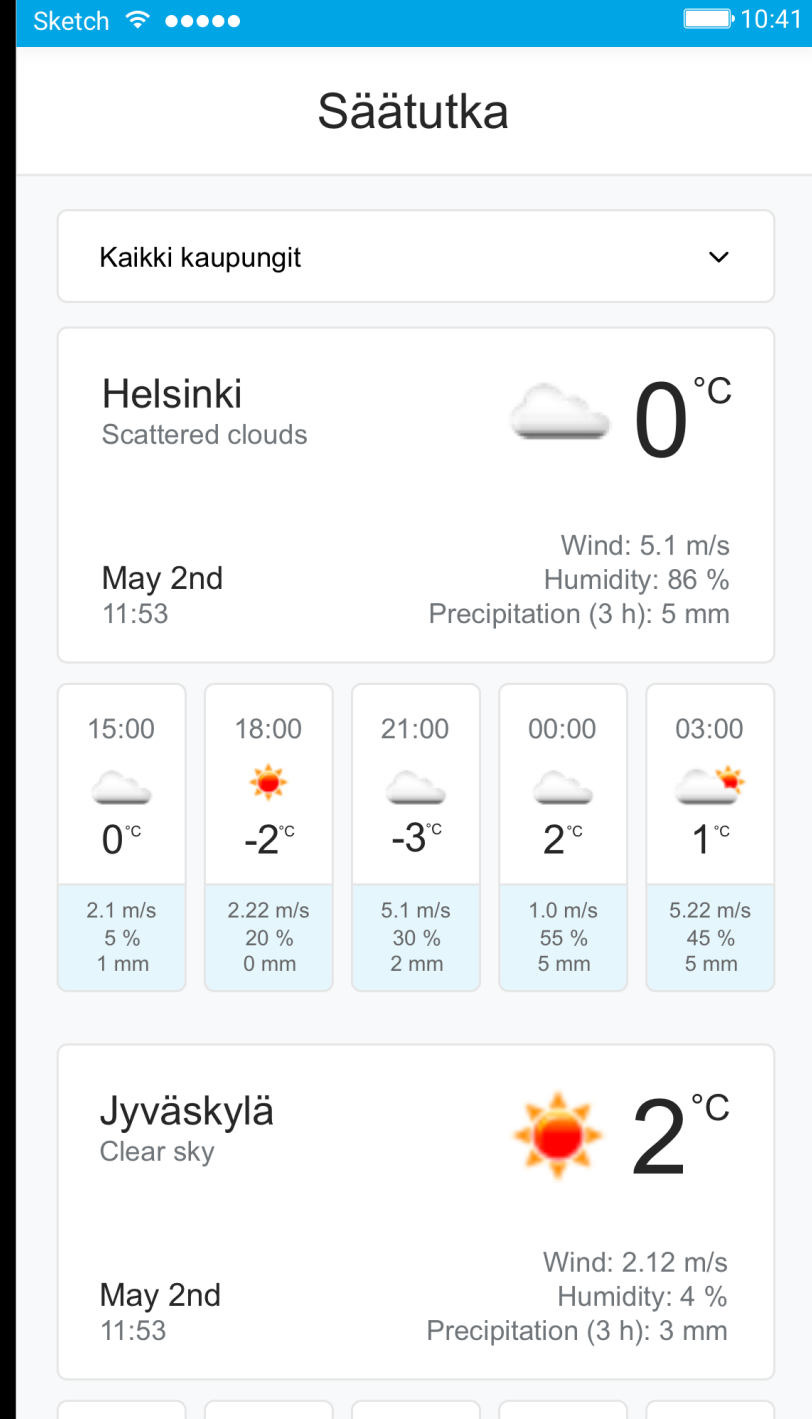
Considerations for implementation

We recommend implementing the application using the **React**, **Angular**, or **Vue.js**.

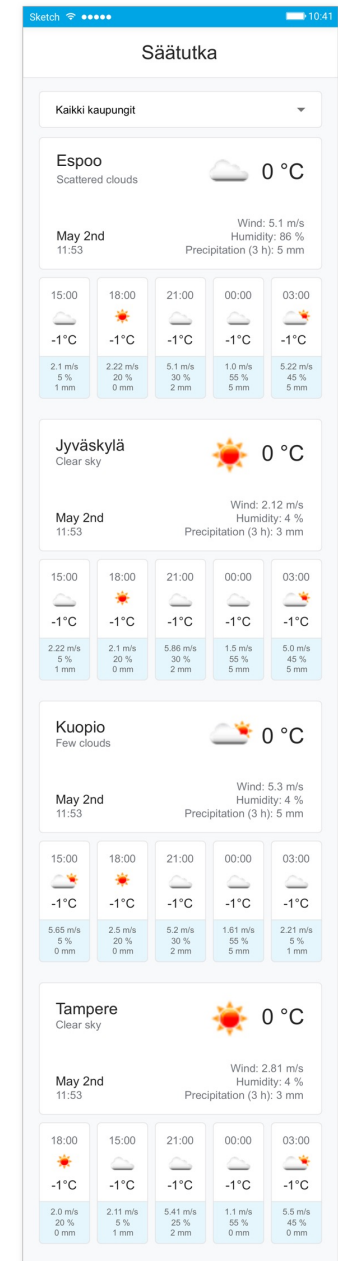
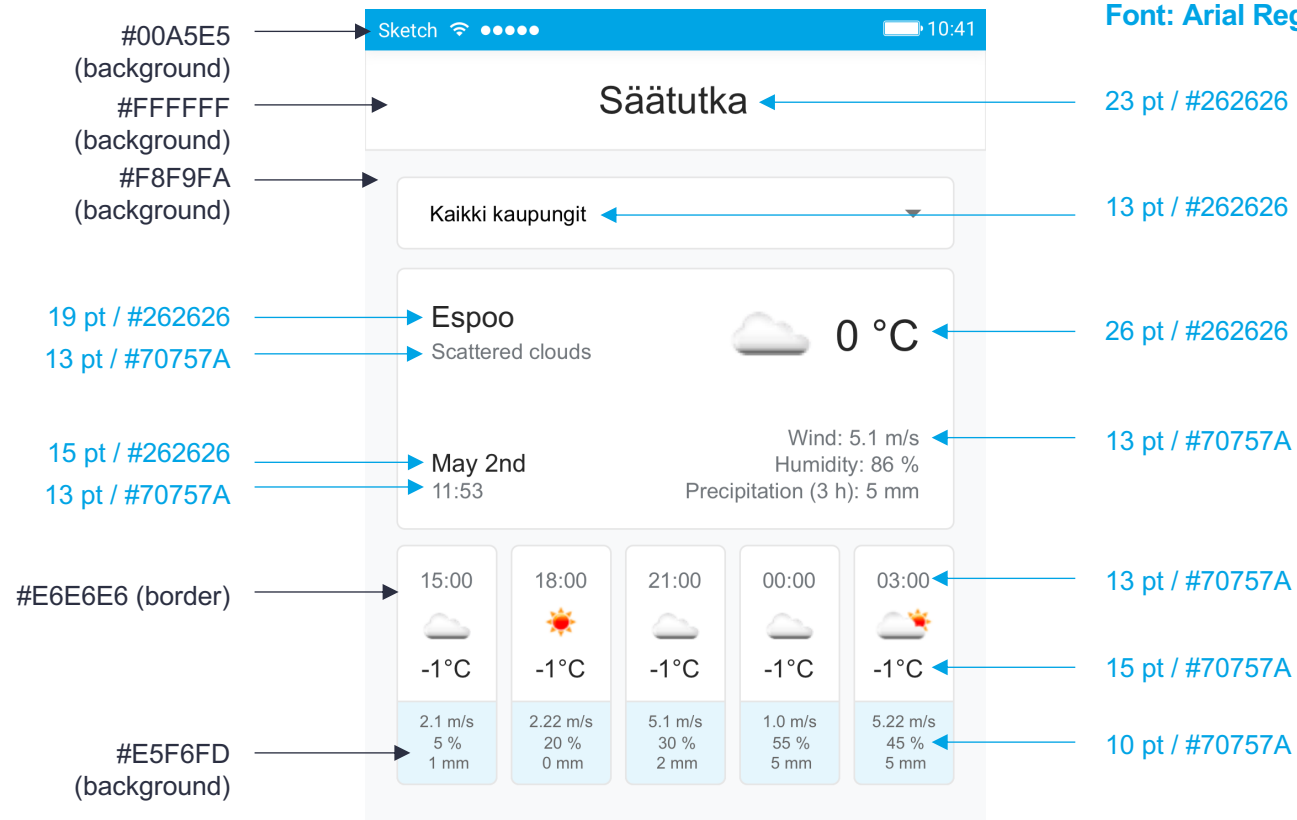
- The free ID can be used to make a maximum of 60 OpenWeatherMap APIs call in a minute.
- Add a readme file to your application to provides instructions for running the application.
- Do not share your OpenWeatherMap API key with the task code. In the readme file, specify where the API key should be assigned.
- Use these city latitudes and longitudes in the interface.
 - Tampere: lat 61.4991, lon 23.7871
 - Jyväskylä: lat 62.2415, lon 25.7209
 - Kuopio: lat 62.8924, lon 27.677
 - Espoo: lat 60.25, lon 24.6667
- Return of a pre-assignment
 - We recommend that you store the task using your own GitHub account.
 - You can also share the codes through something else.

Application Layout

- Attached is a picture of the user interface we hope to complete the application will look like.
- Develop the application for mobile use. Make sure that the app can also be used in tablet and desktop sizes.
- The response message of the OpenWeatherMap interface also includes the weather icons needed in the user interface.
- The drop-down menu at the top of the interface is used to Select specific city
- weather information. The layout of the drop-down menu must follow standard browser styles.
- The image of the user interface is sent by e-mail attachment



Colors and fonts



Good luck with the task!

