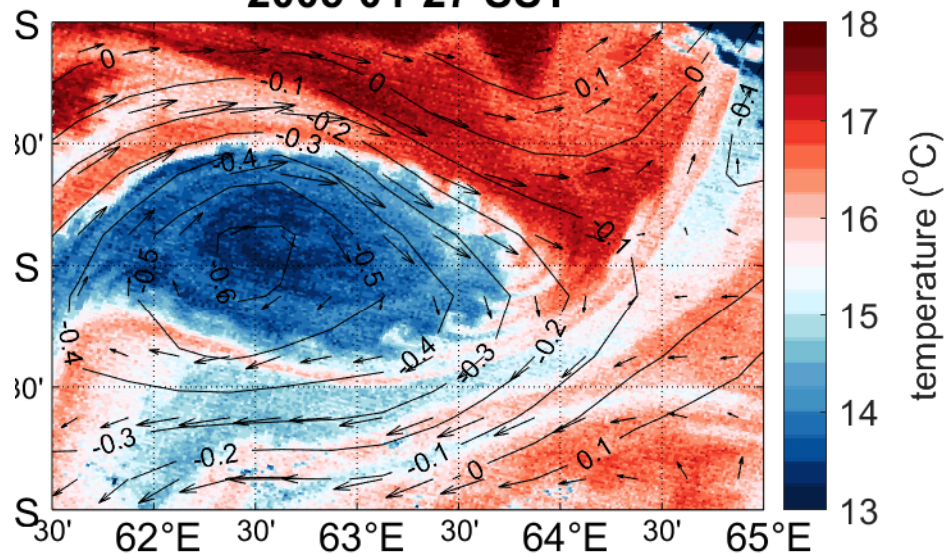
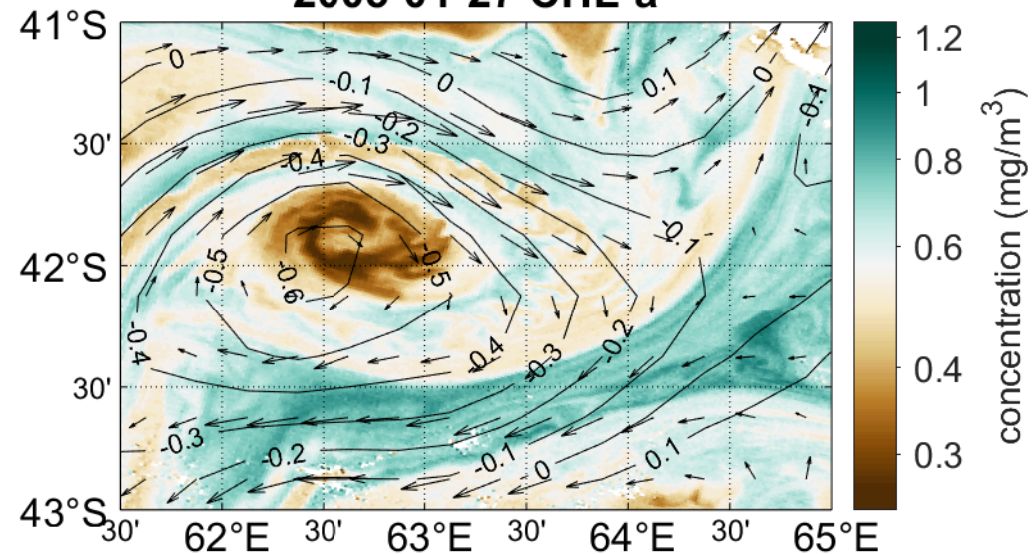


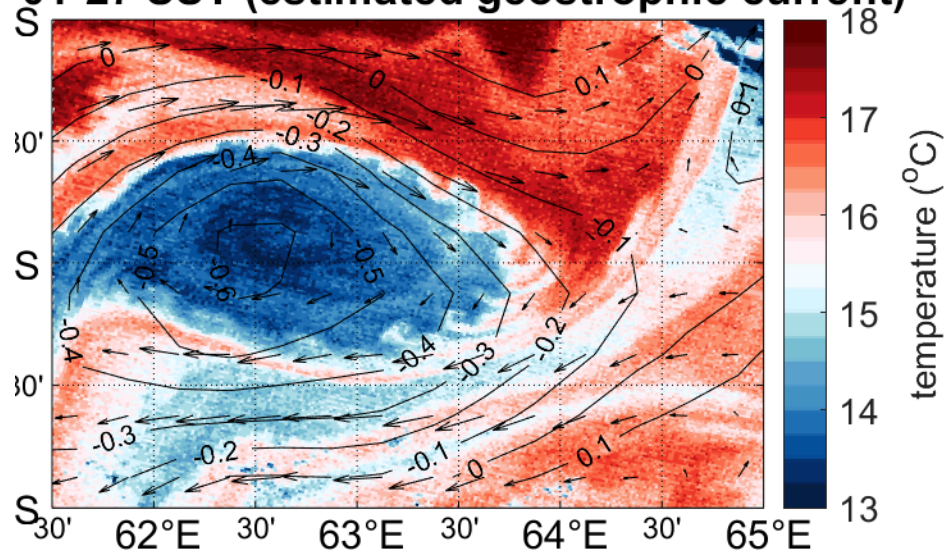
**2005-01-27 SST**



**2005-01-27 CHL-a**



**2005-01-27 SST (estimated geostrophic current)**



**2005-01-27 CHL-a (estimated geostrophic current)**

