

# GeoDataSource Product Catalog



## WHY CHOOSE GEODATASOURCE?

- **Accurate and Update Monthly.**  
Complete and accurate database source. We update the data source every month to make sure your system keep up-to-date.
- **Compatible with Major Database Systems.**  
The database is available in ASCII text format and supported by SQL Server, Oracle, Access, MySQL and any database systems in use today.
- **Immediate Download**  
Download account available immediately through email upon order has been processed.
- **Free Support**  
GeoDataSource.com provides free and unlimited email support for all subscribers.


# GeoDataSource™ World Cities Database

Database of worldwide cities in text format suitable for any applications requiring a comprehensive list of cities and related information such as regions.

GeoDataSource™ Cities Database is available in Free, Basic, Premium and Gold Edition.



## GeoDataSource™ World Cities Database Basic Edition




### Product Summary

GeoDataSource Cities Database Basic Edition contains 2,097,839 entries with city names in original language and English, feature type classifications, country names in FIPS and ISO, regions and sub-regions.

**Price:**  
\$449.95

[Order Now ▶](#)

## GeoDataSource™ World Cities Database Premium Edition




### Product Summary

GeoDataSource Cities Database Premium Edition contains 2,497,150 entries with city names in original language and English, feature type classifications, country names in FIPS and ISO, regions, sub-regions, state or First-Order Administrative Division and county or Second-Order Administrative Division.

**Price:**  
\$749.95

[Order Now ▶](#)

## GeoDataSource™ World Cities Database Gold Edition



### Product Summary

GeoDataSource Cities Database Gold Edition contains 2,854,683 entries with city names in original language and English, feature type classifications, country names in FIPS and ISO, regions, sub-regions, state or First-Order Administrative Division, county or Second-Order Administrative Division, longitude and latitude in degree and decimal, Universal Transverse Mercator coordinate grid and Joint Operations Graphic reference.

**Price:**  
\$1049.95

[Order Now ▶](#)


# GeoDataSource™ World Structural Features Database

Database of worldwide man-made structural features in text format suitable for any applications requiring a comprehensive list of structures and related information such as regions.

GeoDataSource™ World Structural Features Database is available in Basic, Premium and Gold Edition.



## GeoDataSource™ World Structural Features Database Basic Edition




### Product Summary

GeoDataSource World Structural Features Database Basic Edition contains 1,160,417 entries with structural features names in original language and English, feature type classifications, country names in FIPS and ISO, regions, sub-regions, state or First-Order Administrative Division, county or Second-Order Administrative Division, longitude and latitude in degree and decimal, Universal Transverse Mercator coordinate grid and Joint Operations Graphic reference.

**Price:**  
\$1999.95

[Order Now ▶](#)

## GeoDataSource™ World Structural Features Database Premium Edition




### Product Summary

GeoDataSource World Structural Features Database Premium Edition contains 1,160,417 entries with structural features names in original language and English, feature type classifications, country names in FIPS and ISO, regions, sub-regions, state or First-Order Administrative Division, county or Second-Order Administrative Division, longitude and latitude in degree and decimal, Universal Transverse Mercator coordinate grid and Joint Operations Graphic reference.

**Price:**  
\$2599.95

[Order Now ▶](#)

## GeoDataSource™ World Structural Features Database Gold Edition



### Product Summary

GeoDataSource World Structural Features Database Gold Edition contains 1,160,417 entries with structural features names in original language and English, feature type classifications, country names in FIPS and ISO, regions, sub-regions, state or First-Order Administrative Division, county or Second-Order Administrative Division, longitude and latitude in degree and decimal, Universal Transverse Mercator coordinate grid and Joint Operations Graphic reference.

**Price:**  
\$3299.95

[Order Now ▶](#)




# GeoDataSource™ World Water Features Database

Database of worldwide man-made structural features in text format suitable for any applications requiring a comprehensive list of structures and related information such as regions. It is a subset of the GeoDataSource World Water Features Database Premium and Gold Editions.

GeoDataSource™ World Water Features Database is available in Basic, Premium and Gold Edition.



## GeoDataSource™ World Water Features Database Basic Edition



### Product Summary

GeoDataSource World Water Features Database Basic Edition contains 1,598,791 entries with structural features names in original language and English, feature type classifications, country names in FIPS and ISO, regions, sub-regions, state or First-Order Administrative Division, county or Second-Order Administrative Division, longitude and latitude in degree and decimal, Universal Transverse Mercator coordinate grid and Joint Operations Graphic reference.

**Price:**  
\$699.95

[Order Now ►](#)

## GeoDataSource™ World Water Features Database Premium Edition



### Product Summary

GeoDataSource World Water Features Database Premium Edition contains 1,598,791 entries with structural features names in original language and English, feature type classifications, country names in FIPS and ISO, regions, sub-regions, state or First-Order Administrative Division, county or Second-Order Administrative Division, longitude and latitude in degree and decimal, Universal Transverse Mercator coordinate grid and Joint Operations Graphic reference.

**Price:**  
\$899.95

[Order Now ►](#)

## GeoDataSource™ World Water Features Database Gold Edition



### Product Summary

GeoDataSource World Water Features Database Gold Edition contains 1,598,791 entries with structural features names in original language and English, feature type classifications, country names in FIPS and ISO, regions, sub-regions, state or First-Order Administrative Division, county or Second-Order Administrative Division, longitude and latitude in degree and decimal, Universal Transverse Mercator coordinate grid and Joint Operations Graphic reference.

**Price:**  
\$1199.95

[Order Now ►](#)

# GeoDataSource™ World Land Features Database

Database of worldwide man-made structural features in text format suitable for any applications requiring a comprehensive list of structures and related information such as regions.

GeoDataSource™ World Land Features Database is available in Basic, Premium and Gold Edition.



## GeoDataSource™ World Land Features Database Basic Edition



### Product Summary

GeoDataSource World Land Features Database Basic Edition contains 1,270,842 entries with structural features names in original language and English, feature type classifications, country names in FIPS and ISO, regions, sub-regions, state or First-Order Administrative Division, county or Second-Order Administrative Division, longitude and latitude in degree and decimal, Universal Transverse Mercator coordinate grid and Joint Operations Graphic reference.

**Price:**  
\$849.95

[Order Now ►](#)

## GeoDataSource™ World Land Features Database Premium Edition



### Product Summary

GeoDataSource World Land Features Database Premium Edition contains 1,270,842 entries with structural features names in original language and English, feature type classifications, country names in FIPS and ISO, regions, sub-regions, state or First-Order Administrative Division, county or Second-Order Administrative Division, longitude and latitude in degree and decimal, Universal Transverse Mercator coordinate grid and Joint Operations Graphic reference.

**Price:**  
\$1149.95

[Order Now ►](#)

## GeoDataSource™ World Land Features Database Gold Edition



### Product Summary

GeoDataSource World Land Features Database Gold Edition contains 1,270,842 entries with structural features names in original language and English, feature type classifications, country names in FIPS and ISO, regions, sub-regions, state or First-Order Administrative Division, county or Second-Order Administrative Division, longitude and latitude in degree and decimal, Universal Transverse Mercator coordinate grid and Joint Operations Graphic reference.

**Price:**  
\$1449.95

[Order Now ►](#)

# CONTACT US

To learn more about our product and service offerings, please contact us through email [sales@geodatasource.com](mailto:sales@geodatasource.com). This is the easiest and most direct way to contact us via the Internet. We have multiple regional offices to serve our customers better.

## **Corporate Office - Asia Pacific Regional Sales Office**

GeoDataSource.com  
1-2-15 Kompleks Mayang Mall,  
Jalan Mayang Pasir 1,  
11950 Bayan Baru,  
Penang, Malaysia.

Tel: +(6) 04 640-2380  
Fax: +(6) 04 640-2381

## **America and Europe Regional Sales Office**

GeoDataSource.com  
1901 60th PL, L1020  
Bradenton, FL 34203,  
United States.

Tel: +1 (866) 614-6288  
Fax: +1 (941) 240-2105