

Imágenes Referentes al JSON obtenido de Waze PartnerHub

Estas imágenes corresponden a datos tomados de waze partnerhub
el día Agosto 20 a las 11:59

Map Tool

Impact

Toolbox

Community

Resources

Settings

Alerts

Traffic view

Av. Carrera 68 > Sur

Road closed

Type

Road closed

Start date

07/10/2025, 12:18

End date

09/30/2025, 23:59

Description

Reporter

Calopez78

Affected driving direction

A→B

ID

73719f40-31b9-44b5-b662-cecf41839423

0 comments

17 thumbs up

Waze Partner Hub

Ministerio de Transporte Colombia

Alerts

Traffic view

Av. Carrera 68 > Sur

Road closed

Type

Road closed

Start date

07/10/2025, 12:18

End date

09/30/2025, 23:59

Description

Reporter

Calopez78

Affected driving direction

A→B

ID

73719f40-31b9-44b5-b662-cecf41839423

0 comments

17 thumbs up

Waze Partner Hub

Ministerio de Transporte Colombia

Alerts

Traffic view

Av. Carrera 68 > Sur

Road closed

Type

Road closed

Start date

07/10/2025, 12:18

End date

09/30/2025, 23:59

Description

Reporter

Calopez78

Affected driving direction

A→B

ID

73719f40-31b9-44b5-b662-cecf41839423

0 comments

17 thumbs up

Waze Partner Hub

Ministerio de Transporte Colombia

Alerts

Traffic view

Av. Carrera 68 > Sur

Road closed

Type

Road closed

Start date

07/10/2025, 12:18

End date

09/30/2025, 23:59

Description

Reporter

Calopez78

Affected driving direction

A→B

ID

73719f40-31b9-44b5-b662-cecf41839423

0 comments

17 thumbs up

Waze Partner Hub

Ministerio de Transporte Colombia

Alerts

Traffic view

Av. Carrera 68 > Sur

Road closed

Type

Road closed

Start date

07/10/2025, 12:18

End date

09/30/2025, 23:59

Description

Reporter

Calopez78

Affected driving direction

A→B

ID

73719f40-31b9-44b5-b662-cecf41839423

0 comments

17 thumbs up

Waze Partner Hub

Ministerio de Transporte Colombia

Alerts

Traffic view

Av. Carrera 68 > Sur

Road closed

Type

Road closed

Start date

07/10/2025, 12:18

End date

09/30/2025, 23:59

Description

Reporter

Calopez78

Affected driving direction

A→B


ID


73719f40-31b9-44b5-b662-cecf41839423


0 comments


17 thumbs up


Coordenadas 4.6296514482244255, -74.12241281349147


 Map Tool


 Impact


 Toolbox


 Community

 Resources

 Settings

 Alerts

 Traffic view

 Av. Caracas > Norte
Road closed

Type Road closed

Start date 04/10/2025, 07:56


End date 03/29/2026, 23:59


Description

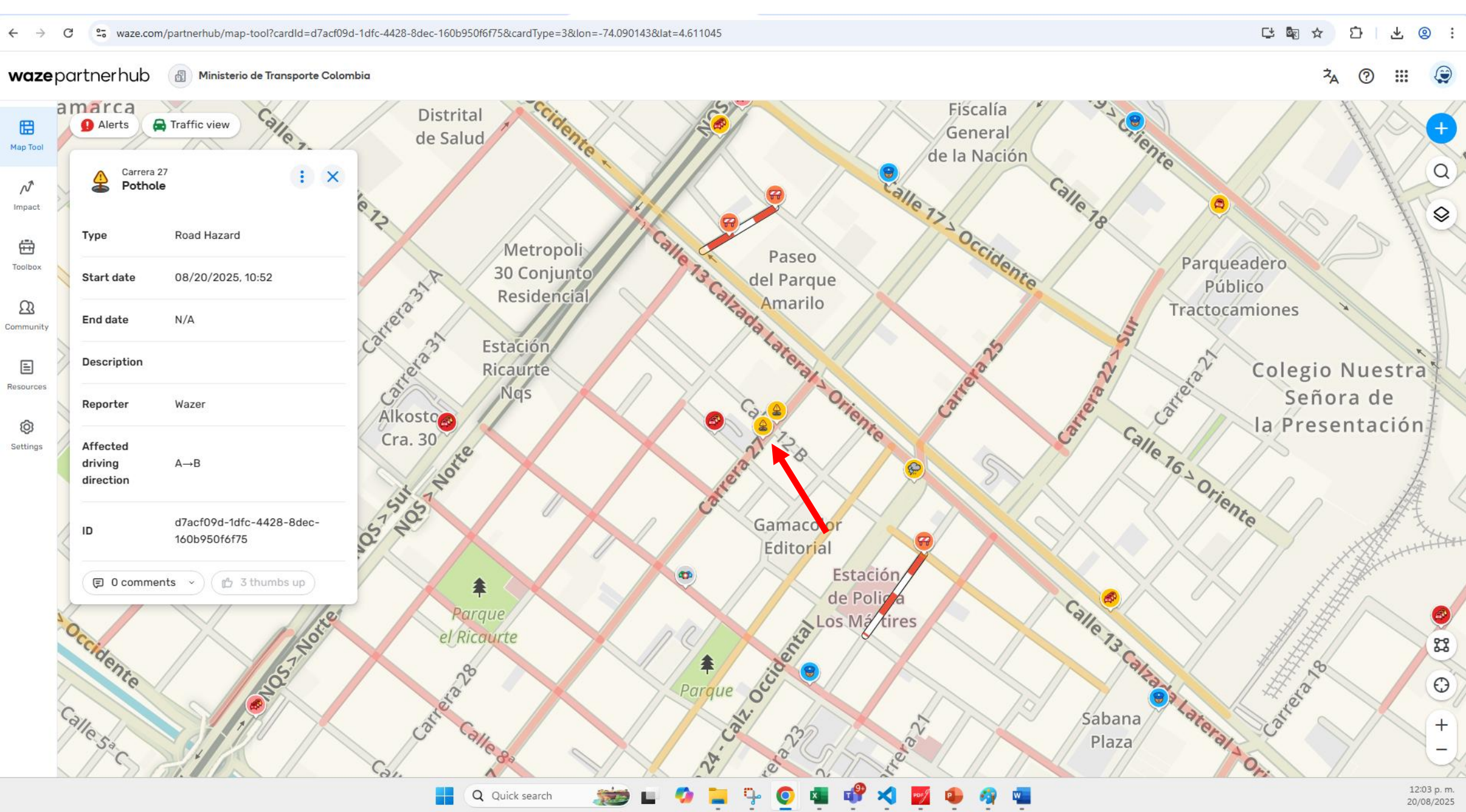
Reporter crotalo

Affected driving direction A→B

ID 8435c85e-b154-47c8-a9da-283f81dc058f

 0 comments

 0 thumbs up



Coordenadas 4.611253535135919, -74.09014299999967

← → ↺ waze.com/partnerhub/map-tool?cardId=f49282b0-ca0e-4dd0-ba21-fa0fff92463c&cardType=3&lon=-74.078515&lat=4.616475

wazepartnerhub Ministerio de Transporte Colombia

Alerts Traffic view

Map Tool

Diagonal 23 Bis
Pothole

Type Road Hazard

Start date 08/20/2025, 11:14

End date N/A

Description

Reporter Wazer

Affected driving direction B→A

ID f49282b0-ca0e-4dd0-ba21-fa0fff92463c

0 comments 19 thumbs up

Map showing a street network with labels: Carrera 19 B, Carrera 19, Av. Carrera 19, Calle 22 C, Av. El Dorado, Calle, Unidad Pediátrica - Hospital Centro Oriente, Cementerio Británico, Canchas Polideportivo Paloquemao, San Fason, Brío, Parque, CAI Samper Mendoza, Saferbo, Colegio George William ACJ-YMCA.

Windows taskbar: Quick search, icons for various applications, system clock: 12:15 p.m., 20/08/2025

Coordenadas 4.616624716394653, -74.07852036441751

wazepartnerhub

Ministerio de Transporte Colombia

Alerts

Traffic view

Map Tool

Impact

Toolbox

Community

Resources

Settings

NQS > Sur

Police

Type

Police

Start date

08/20/2025, 11:50

End date

N/A

Description

Reporter

world_bnn5cv1b

Affected driving direction

A→B

ID

59fedf0b-087b-4b55-8db0-6f36285a0197

0 comments

7 thumbs up

Usatama - Manzana A

Usatama - Manzana L

Usatama - Manzana K

Usatama - Manzana H

Plaza de Mercado Samper Mendoza

Carrera 32

Calle 19

Calle 22

Carrera 27

Transversal 28

NQS > Sur

NQS > Norte

12:19 p. m.

20/08/2025

Coordenadas 4.620832709450647, -74.08657423082795

← → ↺ waze.com/partnerhub/map-tool?cardId=4f2d893b-27b1-43ea-bb46-8d67b1b11d04&cardType=3&lon=-74.063075&lat=4.639061

wazepartnerhub Ministerio de Transporte Colombia

Alerts Traffic view

Map Tool

Impact

Toolbox

Community

Resources

Settings

Carrera 7ª > Sur
Car Accident

Type Car Accident

Start date 08/20/2025, 12:13

End date N/A

Description

Reporter Wazer

Affected driving direction A→B

ID 4f2d893b-27b1-43ea-bb46-8d67b1b11d04

0 comments 2 thumbs up

Map showing an accident location on Carrera 7ª > Sur, near Chapinero, Bogotá. The map includes labels for Carrera 13, Carrera 15, Carrera 7ª > Sur, Carrera 7ª > Norte, Carrera 4ª, Carrera 3ª, Transversal 3ª, Calle 53 > Occidente, Calle 54 A, Calle 53, Calle 62, Av. Circunvalar > Sur, Sierras del Este Conjunto Residencial, Centro Cultural Hontanar, Arbos Conjunto Residencial, Reserva Forestal, Hospital Militar, Universidad Católica de Colombia, and Calle 45 D. A red arrow points to the accident location on Carrera 7ª > Sur.

Windows taskbar: Quick search, File Explorer, Google Chrome, Microsoft Word, Microsoft Excel, Microsoft PowerPoint, Microsoft Teams, Microsoft Edge, Microsoft OneDrive, Microsoft Outlook, Microsoft Word, Microsoft Excel, Microsoft PowerPoint, Microsoft Teams, Microsoft Edge, Microsoft OneDrive, Microsoft Outlook.

12:21 p. m.
20/08/2025

Coordenadas 4.639269526886937, -74.06305354232852