

UK Road Accident Overview

2022

Current Year

All

Select Accident Severity

Total Accidents
144,419
▼ 12% vs PY



Total Casualties
195,737
▼ 12% vs PY



Fatal Accidents
2,855
▼ 26% vs PY



Serious Accidents
27,045
▼ 16% vs PY



Minor Accidents
165,837
▼ 11% vs PY



All Accidents by Vehicle Type



114,606
▼ 12% vs PY



11,800
▼ 11% vs PY



11,659
▼ 11% vs PY



4,932
▲ 8% vs PY



299
▼ 34% vs PY



1,123
▼ 23% vs PY

All Accidents by Weather Conditions

117,021
▼ 10% vs PY



16,335
▼ 26% vs PY



11,063
▲ 2% vs PY



Fine

Rainy

Snowy

All Accidents by Light Conditions

Daytime

107,768
▼ 10% vs PY



Nighttime
Lights Lit

27,544
▼ 15% vs PY

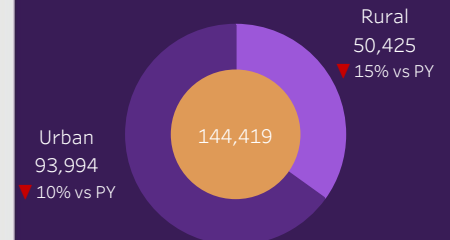


Nighttime
Lights Unlit

9,107
▼ 21% vs PY



All Accidents by Area



All Accidents By Road Surface Conditions

98,684
▼ 11% vs PY



35,973
▼ 22% vs PY



9,762
▲ 38% vs PY



Dry

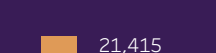
Wet

Snow

All Accidents by Road Type

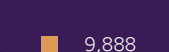
Single
carriageway

108,039
▼ 12% vs PY



Dual
carriageway

21,415
▼ 11% vs PY



Roundabout

9,888
▼ 10% vs PY

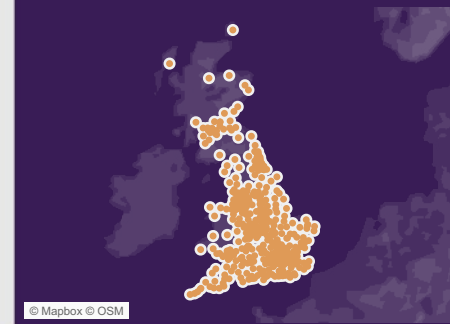


One way street

3,541
▼ 15% vs PY



All Accidents By Location



UK Casualty Overview

Current Year
2022

Select Accident Severity
All

Total Accidents
144,419
▼ 12% vs PY



Total Casualties
195,737
▼ 12% vs PY



Fatal Accidents
2,855
▼ 26% vs PY



Serious Accidents
27,045
▼ 16% vs PY



Minor Accidents
165,837
▼ 11% vs PY



All Casualties by Vehicle Type

Car
155,804
▼ 12% vs PY

Van
15,905
▼ 9% vs PY

Motorcycle
15,579
▼ 14% vs PY

Bus
6,573
▲ 6% vs PY

Tractor
399
▼ 37% vs PY


Other
1,477
▼ 24% vs PY

All Casualties by Weather Conditions

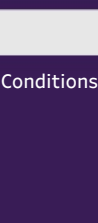
Fine
157,987
▼ 11% vs PY



Rainy
22,961
▼ 26% vs PY



Snowy
14,789
▲ 3% vs PY



All Casualties By Road Surface Conditions

Dry
131,976
▼ 11% vs PY



Wet
50,543
▼ 22% vs PY

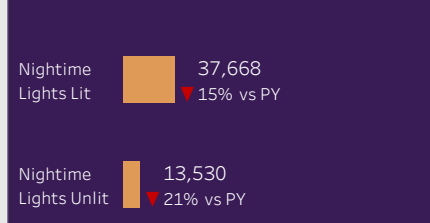


Snow
13,218
▲ 38% vs PY

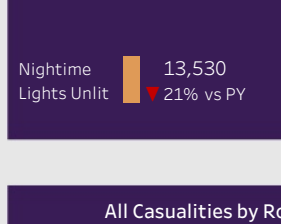


All Casualties by Light Conditions

Daytime
144,539
▼ 10% vs PY



Nighttime
Lights Lit
37,668
▼ 15% vs PY

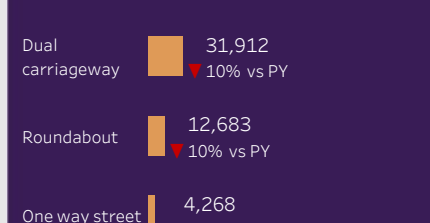


Nighttime
Lights Unlit
13,530
▼ 21% vs PY

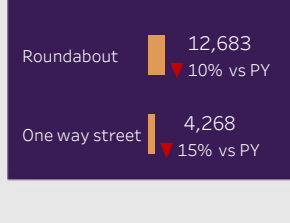


All Casualties by Road Type

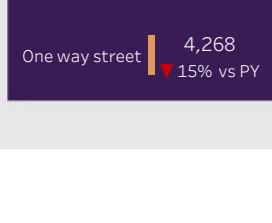
Single
carriageway
144,653
▼ 12% vs PY



Dual
carriageway
31,912
▼ 10% vs PY



Roundabout
12,683
▼ 10% vs PY



One way street
4,268
▼ 15% vs PY



All Casualties by Area

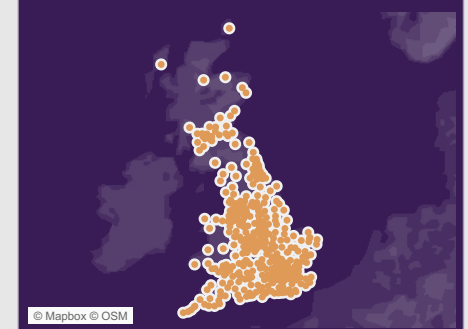
Urban
121,251
▼ 10% vs PY



Rural
74,486
▼ 15% vs PY



All Casualties By Location



© Mapbox © OSM