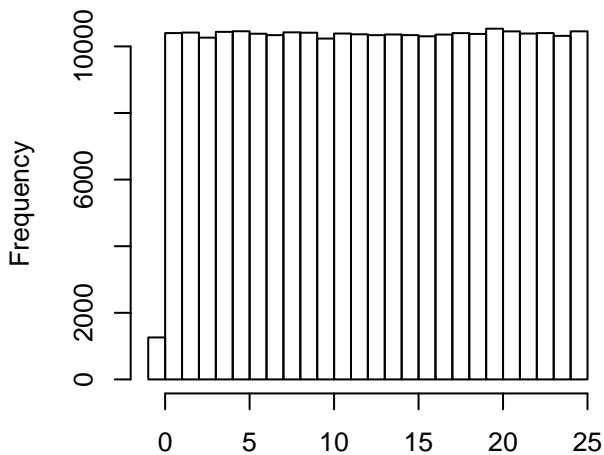
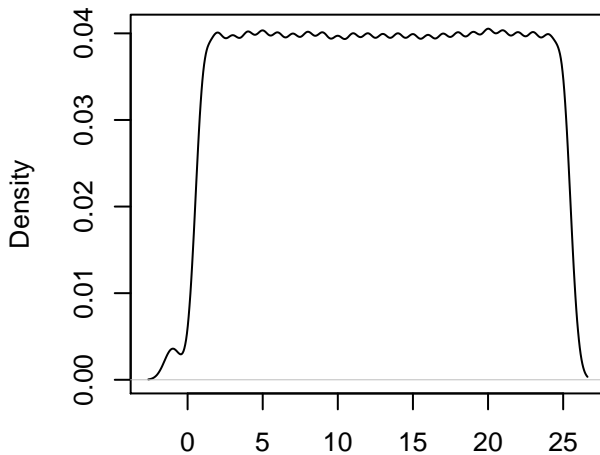


**GeographicField2B**



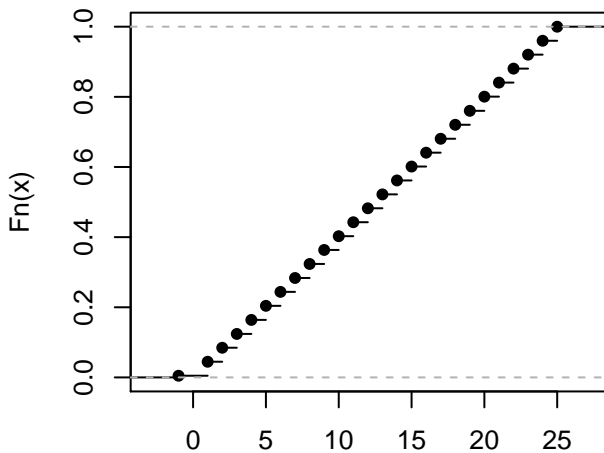
dataset[[i]]  
Histogram

**Density for GeographicField2B**



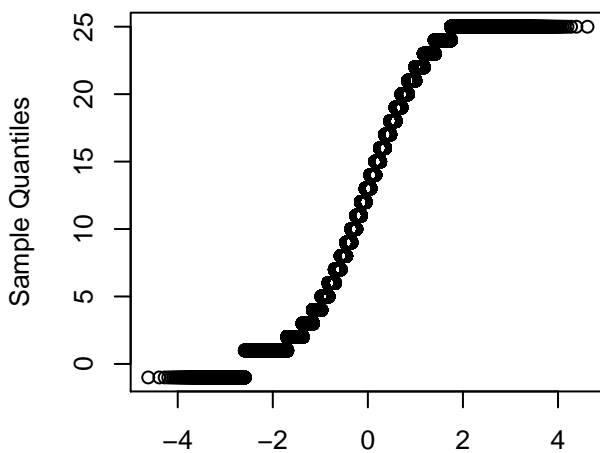
N = 260753    Bandwidth = 0.5397

**ECDF for GeographicField2B**



x

**QQnorm for GeographicField2B**



Theoretical Quantiles