



# 2022 Assessment Roll for 2023 Taxation

Assessment Year: 2022  
Tax Year: 2023

Roll	Legal Address					Land	Impr.	Other	Total
100	2298DR 1 1 NE-8-20-2-5 15,300 Sq. Feet 106 3RD ST. S.W.				I Individual				
	R LAND & IMPROVEMENTS	T	2	Residential	Taxable Total:	150,300	196,400	0	346,700
200	2298DR 1 2 SE-17-20-2-5 15,300 Sq. Feet 317 CENTRE AVE. W.				I Individual				
	R LAND & IMPROVEMENTS	T	2	Residential		146,880	158,100	0	304,980
	NR	T	3	Commercial		25,920	26,800	0	52,720
					Taxable Total:	172,800	184,900	0	357,700
300	2298DR 1 3 NE-8-20-2-5 15,300 Sq. Feet 307 CENTRE AVENUE WEST				I Individual				
	R LAND & IMPROVEMENTS	T	6	Residential Multi Family	Taxable Total:	150,300	225,900	0	376,200
400	2298DR 1 4 NE-8-20-2-5 1.01 Acres 301 CENTRE AVENUE WEST				TOWN OF BLACK DIAMOND OFFICE/LIBRARY M Municipal				
	NR LAND & IMPROVEMENTS	E	28	Municipal Reserve	Exempt Total:	164,300	905,600	0	1,069,900
450	2298DR 1 4A NE-8-20-2-5 301A Centre Avenue WEST				SUPERNET BUILDING WEST OF TOWN OFFICE C Corporation				
	NR IMPROVEMENTS	T	3	Commercial	Taxable Total:	0	46,300	0	46,300
500	0313541 1 12 NE-8-20-2-5 5,546 Sq. Feet 302 1ST AVE. S.W.				I Individual				
	R LAND & IMPROVEMENTS	T	2	Residential	Taxable Total:	95,000	76,700	0	171,700
550	0313541 1 11 NE-8-20-2-5 9,706 Sq. Feet 105 2ND STREET S.W.				New Res. South of Town Office I Individual				
	R LAND & IMPROVEMENTS	T	2	Residential	Taxable Total:	157,300	318,800	0	476,100
600	2298DR 1 6 NE-8-20-2-5 16,200 Sq. Feet 310 1ST AVE. S.W.				I Individual				
	R LAND & IMPROVEMENTS	T	2	Residential	Taxable Total:	158,500	125,200	0	283,700
700	7811507 1 E35' 7 NE-8-20-2-5 5,950 Sq. Feet 314 1ST AVE. S.W.				I Individual				
	R LAND & IMPROVEMENTS	T	2	Residential	Taxable Total:	101,100	160,000	0	261,100
800	7811507 1 W35' 7 NE-8-20-2-5 5,950 Sq. Feet 316 1ST AVE. S.W.				I Individual				
	R LAND & IMPROVEMENTS	T	2	Residential	Taxable Total:	101,100	160,000	0	261,100



# 2022 Assessment Roll for 2023 Taxation

Assessment Year: 2022  
Tax Year: 2023

Roll	Legal Address					Land	Impr.	Other	Total
900	7811507 1 8 NE-8-20-2-5 6,050 Sq. Feet 108 3RD ST. S.W.				I Individual				
	R LAND & IMPROVEMENTS	T	2	Residential	Taxable Total:	102,800	207,300	0	310,100
1000	7811507 1 9 NE-8-20-2-5 6,050 Sq. Feet 112 3RD ST. S.W.				I Individual				
	R LAND & IMPROVEMENTS	T	2	Residential	Taxable Total:	102,800	217,700	0	320,500
1100	7811507 1 10 NE-8-20-2-5 6,600 Sq. Feet 116 3RD ST. S.W.				I Individual				
	R LAND & IMPROVEMENTS	T	2	Residential	Taxable Total:	111,800	195,800	0	307,600
1200	2298DR 2 1 NE-8-20-2-5 301 CENTRE AVE. W.				Cable Shed Behind Town Office C Corporation				
	NR IMPROVEMENTS	T	3	Commercial	Taxable Total:	0	4,600	0	4,600
1300	2298DR 2 2 NE-8-20-2-5 15,300 Sq. Feet 221 CENTRE AVENUE WEST				M Municipal				
	NR LAND	E	28	Municipal Reserve	Exempt Total:	135,300	0	0	135,300
1400	2298DR 2 3 NE-8-20-2-5 15,300 Sq. Feet 213 Centre Avenue West				C Corporation				
	NR LAND & IMPROVEMENTS	T	3	Commercial	Taxable Total:	0	0	615,100	615,100
1500	2298DR 2 N50' 4 NE-8-20-2-5 4,500 Sq. Feet 101 1ST STREET S.W.				BUNGALOW ON CENTRE AVENUE WEST/1ST ST. I Individual				
	R LAND & IMPROVEMENTS	T	2	Residential	Taxable Total:	79,800	156,000	0	235,800
1600	2298DR 2 N42' 4 NE-8-20-2-5 3,780 Sq. Feet 105 1ST ST. S.W.				I Individual				
	R LAND & IMPROVEMENTS	T	2	Residential	Taxable Total:	69,400	96,600	0	166,000
1700	2298DR 2 S78' 4 NE-8-20-2-5 7,020 Sq. Feet 109 1ST ST. S.W.				South 88' of lot 4 north of laneway C Corporation				
	R LAND	T	1	Residential Vacant	Taxable Total:	178,000	0	0	178,000
1800	2298DR 2 N1/2 5 NE-8-20-2-5 7,650 Sq. Feet 113 1ST ST. S.W.				M Municipal				
	NR LAND	E	28	Municipal Reserve	Exempt Total:	157,200	0	0	157,200
1900	2298DR 2 S1/2 5 NE-8-20-2-5 8,100 Sq. Feet 117 1ST STREET S.W.				I Individual				
	R LAND & IMPROVEMENTS	T	2	Residential	Taxable Total:	130,800	122,100	0	252,900



# 2022 Assessment Roll for 2023 Taxation

Assessment Year: 2022  
Tax Year: 2023


Roll	Legal Address					Land	Impr.	Other	Total
2000	2298DR 2 E40' 6 NE-8-20-2-5 6,800 Sq. Feet 210 1ST AVE. S.W.				Food Service I Individual				
	NR LAND & IMPROVEMENTS	T	3	Commercial		73,450	71,400	0	144,850
	R	T	6	Residential Multi Family		73,450	71,400	0	144,850
					Taxable Total:	146,900	142,800	0	289,700
2200	2298DR 2 W50' 6 NE-8-20-2-5 8,500 Sq. Feet 212 1ST AVE S.W.				I Individual				
	R LAND & IMPROVEMENTS	T	6	Residential Multi Family	Taxable Total:	135,300	230,900	0	366,200
2300	2298DR 2 E1/2 7 NE-8-20-2-5 7,650 Sq. Feet 214 1ST AVE. S.W.				C Corporation				
	R LAND & IMPROVEMENTS	T	2	Residential	Taxable Total:	125,800	92,200	0	218,000
2400	2298DR 2 7,8 NE-8-20-2-5 11,783 Sq. Feet 218 1ST AVE. S.W.				I Individual				
	R LAND & IMPROVEMENTS	T	2	Residential	Taxable Total:	137,000	128,500	0	265,500
2500	2298DR 2 W45' 8 NE-8-20-2-5 4,050 Sq. Feet 224 1ST AVE. S.W.				I Individual				
	R LAND	T	1	Residential Vacant	Taxable Total:	73,300	0	0	73,300
2600	2298DR 2 N80' 8 NE-8-20-2-5 7,200 Sq. Feet 220 1ST AVE. S.W.				I Individual				
	R LAND & IMPROVEMENTS	T	2	Residential	Taxable Total:	120,700	98,500	0	219,200
2700	2298DR 3 W60' 1 NE-8-20-2-5 6,000 Sq. Feet 127 CENTRE AVENUE WEST				SANDUL'S PHARMACY & DRUG STORE C Corporation				
	NR LAND & IMPROVEMENTS	T	3	Commercial	Taxable Total:	0	0	559,700	559,700
2800	2298DR 3 W60" 1 NE-8-20-2-5 4,200 Sq. Feet 110 1ST ST. S.W.				ONE ON ONE HAIR STUDIO C Corporation				
	NR LAND & IMPROVEMENTS	T	3	Commercial	Taxable Total:	0	0	191,900	191,900
2900	2298DR 3 W35' 1 NE-8-20-2-5 5,950 Sq. Feet 121 CENTRE AVENUE WEST				SODA SHOP & DIAMOND TREASURES C Corporation				
	NR LAND & IMPROVEMENTS	T	3	Commercial	Taxable Total:	0	0	328,500	328,500
3000	2298DR 3 E33' 1 NE-8-20-2-5 5,610 Sq. Feet 119 CENTRE AVENUE WEST				BLACK DIAMOND BAKERY AND COFFEE SHOP C Corporation				
	NR LAND & IMPROVEMENTS	T	3	Commercial	Taxable Total:	0	0	338,000	338,000



# 2022 Assessment Roll for 2023 Taxation

Assessment Year: 2022  
Tax Year: 2023

Roll	Legal Address	Land	Impr.	Other	Total
3100	2298DR 3 W26' 1 NE-8-20-2-5 4,420 Sq. Feet 117 CENTRE AVENUE WEST				
	NR LAND & IMPROVEMENTS T 3 Commercial				
	Taxable Total:	0	0	119,600	119,600
3200	2298DR 3 E26' 1 NE-8-20-2-5 4,420 Sq. Feet 115 CENTRE AVENUE WEST				
	NR LAND & IMPROVEMENTS T 3 Commercial				
	Taxable Total:	0	0	108,300	108,300
3300	2298DR 3 W1/2 2 NE-8-20-2-5 5,950 Sq. Feet 111 CENTRE AVENUE WEST				
	NR LAND & IMPROVEMENTS T 3 Commercial				
	Taxable Total:	0	0	124,000	124,000
3400	2298DR 3 W1/2 2 NE-8-20-2-5 5,100 Sq. Feet 109 CENTRE AVENUE WEST				
	NR LAND & IMPROVEMENTS T 3 Commercial				
	Taxable Total:	0	0	125,200	125,200
3500	2298DR 3 E115'2 NE-8-20-2-5 19,550 Sq. Feet 105 CENTRE AVENUE WEST				
	NR LAND & IMPROVEMENTS T 3 Commercial				
	Taxable Total:	0	0	1,337,700	1,337,700
3600	2298DR 3 3 NE-8-20-2-5 13,920 Sq. Feet 123 GOVERNMENT RD. S.				
	NR LAND & IMPROVEMENTS T 3 Commercial				
	Taxable Total:	0	0	249,600	249,600
3700	2298DR 3 E110'4 NE-8-20-2-5 9,900 Sq. Feet 115 GOVERNMENT RD. S.				
	NR LAND & IMPROVEMENTS T 3 Commercial				
	Taxable Total:	0	0	263,500	263,500
3800	2298DR 3 W50' 4 NE-8-20-2-5 4,500 Sq. Feet 108 1ST AVE. S.W.				
	NR LAND T 3 Commercial				
	Taxable Total:	114,400	0	0	114,400
3900	2298DR 3 5 NE-8-20-2-5 15,300 Sq. Feet 112 1ST AVENUE S.W.				
	NR LAND & IMPROVEMENTS T 3 Commercial				
	Taxable Total:	144,200	43,100	0	187,300
4100	2298DR 3 S95' 6 NE-8-20-2-5 3,825 Sq. Feet 120 1ST AVE. S.W.				
	R LAND & IMPROVEMENTS T 2 Residential				
	Taxable Total:	70,000	89,500	0	159,500
4200	2298DR 3 S95' 6 NE-8-20-2-5 4,730 Sq. Feet 118 1ST ST. S.W.				
	R LAND & IMPROVEMENTS T 2 Residential				
	Taxable Total:	83,200	97,500	0	180,700



# 2022 Assessment Roll for 2023 Taxation

Assessment Year: 2022  
Tax Year: 2023

Roll	Legal Address	Land	Impr.	Other	Total
4300	2298DR 3 N75' 6 NE-8-20-2-5 6,750 Sq. Feet 114 1ST ST. S.W.				
	NR LAND & IMPROVEMENTS T 3 Commercial				
	Taxable Total:	0	0	1,020,500	1,020,500
4400	2298DR 4 N1/2 1 NE-8-20-2-5 7,650 Sq. Feet 202 1ST ST. S.W.				
	I Individual				
	R LAND & IMPROVEMENTS T 2 Residential				
	Taxable Total:	125,800	155,600	0	281,400
4500	2298DR 4 S1/2 1 NE-8-20-2-5 7,650 Sq. Feet 210 1ST ST. S.W.				
	I Individual				
	R LAND & IMPROVEMENTS T 2 Residential				
	Taxable Total:	125,800	111,200	0	237,000
4600	2298DR 4 2 NE-8-20-2-5 15,300 Sq. Feet 113 1ST AVE. S.W.				
	I Individual				
	R LAND & IMPROVEMENTS T 2 Residential				
	Taxable Total:	150,300	95,600	0	245,900
4700	2298DR 4 3 NE-8-20-2-5 8,000 Sq. Feet 201 GOVERNMENT RD. S.				
	SUBWAY STORE C Corporation				
	NR LAND & IMPROVEMENTS T 3 Commercial				
	Taxable Total:	0	0	266,100	266,100
4750	2298DR 4 3 NE-8-20-2-5 6,400 Sq. Feet 201A Government Road South				
	South of Subway Parking Lot C Corporation				
	NR LAND T 3 Commercial				
	Taxable Total:	80,900	0	0	80,900
4800	2298DR 4 4 NE-8-20-2-5 14,400 Sq. Feet 207 GOVERNMENT RD. S.				
	I Individual				
	R LAND & IMPROVEMENTS T 2 Residential				
	Taxable Total:	149,600	147,200	0	296,800
4900	2298DR 4 5 NE-8-20-2-5 14,400 Sq. Feet 213 GOVERNMENT RD. S.				
	Route 22 Motor Company C Corporation				
	NR LAND & IMPROVEMENTS T 3 Commercial				
	Taxable Total:	0	0	407,500	407,500
5000	8311534 4 9 NE-8-20-2-5 3,960 Sq. Feet 100 2ND AVENUE S.W.				
	CHINOOK TRUCK & AUTO USED SALES C Corporation				
	NR LAND & IMPROVEMENTS T 3 Commercial				
	Taxable Total:	85,100	10,800	0	95,900
5100	8311534 4 10 NE-8-20-2-5 3,960 Sq. Feet 110 2ND AVENUE S.W.				
	C Corporation				
	NR LAND T 3 Commercial				
	Taxable Total:	85,100	0	0	85,100
5200	8311534 4 11 NE-8-20-2-5 6,480 Sq. Feet 114 2ND AVE. S.W.				
	I Individual				
	R LAND & IMPROVEMENTS T 2 Residential				
	Taxable Total:	109,900	108,200	0	218,100



# 2022 Assessment Roll for 2023 Taxation

Assessment Year: 2022  
Tax Year: 2023

Roll	Legal Address					Land	Impr.	Other	Total
5300	2298DR 4 7 NE-8-20-2-5 15,300 Sq. Feet 116 2ND AVE. S.W.				I Individual				
	R LAND & IMPROVEMENTS	T	2	Residential	Taxable Total:	150,300	170,400	0	320,700
5400	2298DR 4 E1/2 8 NE-8-20-2-5 7,627 Sq. Feet 120 2ND AVE. S.W.				I Individual				
	R LAND & IMPROVEMENTS	T	2	Residential	Taxable Total:	125,500	85,000	0	210,500
5500	2298DR 4 W1/2 8 NE-8-20-2-5 7,650 Sq. Feet 122 2ND AVE. S.W.				I Individual				
	R LAND & IMPROVEMENTS	T	2	Residential	Taxable Total:	125,800	126,800	0	252,600
5600	2298DR 5 1 NE-8-20-2-5 15,300 Sq. Feet 202 2ND ST. S.W.				I Individual				
	R LAND & IMPROVEMENTS	T	2	Residential	Taxable Total:	150,300	165,400	0	315,700
5700	2298DR 5 W1/2 2 NE-8-20-2-5 7,650 Sq. Feet 219 1ST AVE. S.W.				I Individual				
	R LAND & IMPROVEMENTS	T	2	Residential	Taxable Total:	125,800	145,900	0	271,700
5800	2298DR 5 E1/2 2 NE-8-20-2-5 7,650 Sq. Feet 215 1ST AVE. S.W.				I Individual				
	R LAND & IMPROVEMENTS	T	2	Residential	Taxable Total:	125,800	68,900	0	194,700
5900	2298DR 5 W45' 4 NE-8-20-2-5 7,650 Sq. Feet 211 1ST AVE. S.W.				I Individual				
	R LAND & IMPROVEMENTS	T	2	Residential	Taxable Total:	125,800	169,100	0	294,900
6000	2298DR 5 E45' 3 NE-8-20-2-5 7,650 Sq. Feet 209 1ST AVE. S.W.				I Individual				
	R LAND & IMPROVEMENTS	T	2	Residential	Taxable Total:	125,800	195,000	0	320,800
6100	2298DR 5 W1/2 4 NE-8-20-2-5 7,650 Sq. Feet 205 1ST AVE. S.W.				I Individual				
	R LAND & IMPROVEMENTS	T	2	Residential	Taxable Total:	125,800	100,000	0	225,800
6200	2298DR 5 E1/2 4 NE-8-20-2-5 7,650 Sq. Feet 201 1ST AVE. S.W.				I Individual				
	R LAND & IMPROVEMENTS	T	2	Residential		46,120	72,400	0	118,520
	NR	T	3	Commercial		69,180	118,900	0	188,080
					Taxable Total:	115,300	191,300	0	306,600



# 2022 Assessment Roll for 2023 Taxation

Assessment Year: 2022  
Tax Year: 2023

Roll	Legal Address					Land	Impr.	Other	Total
6400	2298DR 5 5 NE-8-20-2-5 15,300 Sq. Feet 215 1ST ST. S.W.				I Individual				
	R LAND & IMPROVEMENTS	T	2	Residential	Taxable Total:	150,300	206,400	0	356,700
6500	2298DR 5 N50' 6 NE-8-20-2-5 4,500 Sq. Feet 212 2ND AVE. S.W.				I Individual				
	R LAND & IMPROVEMENTS	T	2	Residential	Taxable Total:	79,800	33,900	0	113,700
6600	2298DR 5 S120'6 NE-8-20-2-5 10,800 Sq. Feet 210 2ND AVE. S.W.				I Individual				
	R LAND & IMPROVEMENTS	T	2	Residential	Taxable Total:	147,000	107,500	0	254,500
6700	2298DR 5 E65' 7 NE-8-20-2-5 11,050 Sq. Feet 214 2ND AVE. S.W.				I Individual				
	R LAND & IMPROVEMENTS	T	2	Residential	Taxable Total:	147,100	211,400	0	358,500
6800	7810981 5 8 NE-8-20-2-5 6,330 Sq. Feet 218 2ND AVE. S.W.				I Individual				
	R LAND & IMPROVEMENTS	T	2	Residential	Taxable Total:	107,400	210,100	0	317,500
6900	7810981 5 9 NE-8-20-2-5 6,900 Sq. Feet 220 2ND AVE. S.W.				I Individual				
	R LAND & IMPROVEMENTS	T	2	Residential	Taxable Total:	116,800	229,500	0	346,300
7000	7810981 5 10 NE-8-20-2-5 6,325 Sq. Feet 222 2ND ST. S.W.				I Individual				
	R LAND & IMPROVEMENTS	T	2	Residential	Taxable Total:	107,300	205,000	0	312,300
7100	2298DR 6 1 NE-8-20-2-5 15,300 Sq. Feet 325 1ST AVE. S.W.				I Individual				
	R LAND & IMPROVEMENTS	T	2	Residential	Taxable Total:	150,300	130,500	0	280,800
7200	2298DR 6 W1/2 2 NE-8-20-2-5 7,650 Sq. Feet 321 1ST AVE. S.W.				I Individual				
	R LAND & IMPROVEMENTS	T	2	Residential	Taxable Total:	125,800	117,800	0	243,600
7300	2298DR 6 E1/2 2 NE-8-20-2-5 7,650 Sq. Feet 317 1ST AVE. S.W.				I Individual				
	R LAND & IMPROVEMENTS	T	2	Residential	Taxable Total:	125,800	256,900	0	382,700
7400	2298DR 6 W48' 3 NE-8-20-2-5 8,160 Sq. Feet 313 1ST AVE. S.W.				I Individual				
	R LAND & IMPROVEMENTS	T	2	Residential	Taxable Total:	131,500	127,200	0	258,700



## 2022 Assessment Roll for 2023 Taxation

Assessment Year: 2022  
Tax Year: 2023

Roll	Legal Address					Land	Impr.	Other	Total
7500	2298DR 6 E42' 3 NE-8-20-2-5 7,140 Sq. Feet 309 1ST AVE. S.W.				I Individual				
	R LAND & IMPROVEMENTS	T	2	Residential	Taxable Total:	120,000	134,900	0	254,900
7600	2298DR 6 W1/2 4 NE-8-20-2-5 7,650 Sq. Feet 305 1ST AVE. S.W.				I Individual				
	R LAND & IMPROVEMENTS	T	2	Residential	Taxable Total:	125,800	101,100	0	226,900
7700	2298DR 6 E1/2 4 NE-8-20-2-5 7,650 Sq. Feet 301 1ST AVE. S.W.				I Individual				
	R LAND & IMPROVEMENTS	T	2	Residential	Taxable Total:	125,800	214,500	0	340,300
7800	9913109 6 10 NE-8-20-2-5 9,017 Sq. Feet 302 2ND AVE. S.W.				I Individual				
	R LAND & IMPROVEMENTS	T	2	Residential	Taxable Total:	138,600	75,300	0	213,900
7850	9913109 6 9 NE-8-20-2-5 6,142 Sq. Feet 211 2ND STREET S.W.				I Individual				
	R LAND & IMPROVEMENTS	T	2	Residential	Taxable Total:	109,500	232,400	0	341,900
7900	2298DR 6 6 NE-8-20-2-5 15,300 Sq. Feet 308 2ND AVE. S.W.				I Individual				
	R LAND & IMPROVEMENTS	T	2	Residential	Taxable Total:	150,300	166,600	0	316,900
8000	2298DR 6 E1/2 7 NE-8-20-2-5 7,650 Sq. Feet 314 2ND AVE. S.W.				I Individual				
	R LAND & IMPROVEMENTS	T	2	Residential	Taxable Total:	125,800	113,200	0	239,000
8100	2298DR 6 W1/2 7 NE-8-20-2-5 7,650 Sq. Feet 318 2ND AVE. S.W.				I Individual				
	R LAND & IMPROVEMENTS	T	2	Residential	Taxable Total:	125,800	163,100	0	288,900
8200	2298DR 6 8 NE-8-20-2-5 15,300 Sq. Feet 322 2ND AVE. S.W.				I Individual				
	R LAND & IMPROVEMENTS	T	2	Residential	Taxable Total:	150,300	190,400	0	340,700
8300	7910680 7B 1 NE-8-20-2-5 6,050 Sq. Feet 310 3RD STREET S.W.				I Individual				
	R LAND & IMPROVEMENTS	T	2	Residential	Taxable Total:	102,800	290,000	0	392,800
8400	7910680 7B 2 NE-8-20-2-5 5,500 Sq. Feet 308 3RD ST. S.W.				I Individual				
	R LAND & IMPROVEMENTS	T	2	Residential	Taxable Total:	99,100	229,200	0	328,300





# 2022 Assessment Roll for 2023 Taxation

Assessment Year: 2022  
Tax Year: 2023

Roll	Legal Address	Land	Impr.	Other	Total
8500	7910680 7B 3 NE-8-20-2-5 6,500 Sq. Feet 306 3RD ST. S.W.				
	R LAND & IMPROVEMENTS T 2 Residential				
	Taxable Total:	110,200	207,300	0	317,500
8600	7910680 7B 4 NE-8-20-2-5 6,500 Sq. Feet 304 3RD ST. S.W.				
	R LAND & IMPROVEMENTS T 2 Residential				
	Taxable Total:	110,200	165,200	0	275,400
8700	7910680 7B 5 NE-8-20-2-5 5,500 Sq. Feet 302 3RD ST. S.W.				
	R LAND & IMPROVEMENTS T 2 Residential				
	Taxable Total:	94,400	203,700	0	298,100
8800	7910680 7B 6 NE-8-20-2-5 6,000 Sq. Feet 321 2ND AVE. S.W.				
	R LAND & IMPROVEMENTS T 2 Residential				
	Taxable Total:	102,000	144,100	0	246,100
8900	7910680 7B 7 NE-8-20-2-5 10,200 Sq. Feet 311 2ND AVE. S.W.				
	R LAND & IMPROVEMENTS T 2 Residential				
	Taxable Total:	146,100	115,700	0	261,800
9000	7910680 7B 8 NE-8-20-2-5 10,200 Sq. Feet 310 3RD AVE. S.W.				
	R LAND & IMPROVEMENTS T 2 Residential				
	Taxable Total:	146,100	211,400	0	357,500
9100	2298DR 7 2 NE-8-20-2-5 15,300 Sq. Feet 307 2ND AVE. S.W.				
	R LAND & IMPROVEMENTS T 2 Residential				
	Taxable Total:	150,300	139,900	0	290,200
9200	2298DR 7 3 NE-8-20-2-5 15,300 Sq. Feet 303 2ND AVE. S.W.				
	R LAND & IMPROVEMENTS T 2 Residential				
	Taxable Total:	150,300	243,500	0	393,800
9300	7611343 7A 1 NE-8-20-2-5 9,350 Sq. Feet 302 3RD AVE. S.W.				
	R LAND & IMPROVEMENTS T 2 Residential				
	Taxable Total:	140,700	125,700	0	266,400
9400	7611343 7A 2 NE-8-20-2-5 9,350 Sq. Feet 305 2ND ST. S.W.				
	R LAND & IMPROVEMENTS T 2 Residential				
	Taxable Total:	140,700	193,600	0	334,300
9500	7611343 7A 3 NE-8-20-2-5 11,900 Sq. Feet 308 3RD AVE. S.W.				
	R LAND & IMPROVEMENTS T 2 Residential				
	Taxable Total:	147,800	161,700	0	309,500



## 2022 Assessment Roll for 2023 Taxation

Assessment Year: 2022  
Tax Year: 2023

Roll	Legal Address					Land	Impr.	Other	Total
9600	2298DR 8 1 NE-8-20-2-5 15,300 Sq. Feet 219 2ND AVE. S.W.				I Individual				
	R LAND & IMPROVEMENTS	T	2	Residential	Taxable Total:	150,300	199,300	0	349,600
9700	2298DR 8 2 NE-8-20-2-5 15,300 Sq. Feet 215 2ND AVE. S.W.				I Individual				
	R LAND & IMPROVEMENTS	T	2	Residential	Taxable Total:	150,300	145,900	0	296,200
9800	2298DR 8 W1/2 3 NE-8-20-2-5 7,650 Sq. Feet 209 2ND AVE. S.W.				I Individual				
	R LAND & IMPROVEMENTS	T	2	Residential	Taxable Total:	125,800	123,800	0	249,600
9900	2298DR 8 E1/2 3 NE-8-20-2-5 7,650 Sq. Feet 207 2ND AVE. S.W.				Easterly 45' of Lot 3 I Individual				
	R LAND & IMPROVEMENTS	T	2	Residential	Taxable Total:	125,800	154,600	0	280,400
10000	2298DR 8 W1/2 4 NE-8-20-2-5 7,650 Sq. Feet 205 2ND AVE. S.W.				I Individual				
	R LAND & IMPROVEMENTS	T	2	Residential	Taxable Total:	125,800	98,800	0	224,600
10100	2298DR 8 E1/2 4 NE-8-20-2-5 7,650 Sq. Feet 201 2ND AVE. S.W.				I Individual				
	R LAND & IMPROVEMENTS	T	2	Residential	Taxable Total:	125,800	128,100	0	253,900
10200	2298DR 8 S85' 5 NE-8-20-2-5 7,650 Sq. Feet 206 3RD AVE. S.W.				I Individual				
	R LAND & IMPROVEMENTS	T	2	Residential	Taxable Total:	125,800	116,300	0	242,100
10300	2298DR 8 N85' 5 NE-8-20-2-5 7,650 Sq. Feet 311 1ST ST. S.W.				I Individual				
	R LAND & IMPROVEMENTS	T	2	Residential	Taxable Total:	125,800	178,000	0	303,800
10400	2298DR 8 6 NE-8-20-2-5 15,300 Sq. Feet 210 3RD AVE. S.W.				I Individual				
	R LAND & IMPROVEMENTS	T	2	Residential	Taxable Total:	150,300	107,600	0	257,900
10500	2298DR 8 E1/2 7 NE-8-20-2-5 7,650 Sq. Feet 214 3RD AVE. S.W.				I Individual				
	R LAND & IMPROVEMENTS	T	2	Residential	Taxable Total:	125,800	143,800	0	269,600
10600	2298DR 8 W1/2 7 NE-8-20-2-5 7,650 Sq. Feet 218 3RD AVE. S.W.				I Individual				
	R LAND & IMPROVEMENTS	T	2	Residential	Taxable Total:	125,800	119,600	0	245,400



## 2022 Assessment Roll for 2023 Taxation

Assessment Year: 2022  
Tax Year: 2023

Roll	Legal Address					Land	Impr.	Other	Total
10700	9811437 8 10 NE-8-20-2-5 7,133 Sq. Feet 222 3RD AVE. S.W.				F Federal				
	R LAND & IMPROVEMENTS	T	2	Residential	Taxable Total:	119,900	115,200	0	235,100
10750	9811437 8 9 NE-8-20-2-5 8,178 Sq. Feet 306 2ND STREET S.W.				Lot with a panhandle for entry I Individual				
	R LAND & IMPROVEMENTS	T	2	Residential	Taxable Total:	131,700	157,300	0	289,000
10800	2298DR 9 N85' 1 NE-8-20-2-5 7,650 Sq. Feet 121 2ND AVE. S.W.				I Individual				
	R LAND & IMPROVEMENTS	T	2	Residential	Taxable Total:	125,800	123,700	0	249,500
10900	2298DR 9 S85' 1 NE-8-20-2-5 7,650 Sq. Feet 308 1ST ST. S.W.				I Individual				
	R LAND & IMPROVEMENTS	T	2	Residential	Taxable Total:	125,800	225,500	0	351,300
11000	2298DR 9 2 NE-8-20-2-5 15,300 Sq. Feet 113 2ND AVE. S.W.				I Individual				
	R LAND & IMPROVEMENTS	T	2	Residential	Taxable Total:	150,300	230,400	0	380,700
11100	2298DR 9 3 NE-8-20-2-5 14,400 Sq. Feet 301 GOVERNMENT RD. S.				I Individual				
	R LAND & IMPROVEMENTS	T	2	Residential		71,150	156,650	0	227,800
	NR	T	3	Commercial		71,150	156,650	0	227,800
					Taxable Total:	142,300	313,300	0	455,600
11300	2298DR 9 4,5 NE-8-20-2-5 28,800 Sq. Feet 309 GOVERNMENT RD. S.				Koops Auto Service & Parts C Corporation				
	NR LAND	T	3	Commercial	Taxable Total:	189,300	0	0	189,300
11400	0110674 9 11 NE-8-20-2-5 7,200 Sq. Feet 106 3RD AVENUE S.W.				I Individual				
	R LAND & IMPROVEMENTS	T	2	Residential	Taxable Total:	127,100	92,800	0	219,900
11410	0110674 9 10 NE-8-20-2-5 7,200 Sq. Feet 102 3RD AVENUE S.W.				I Individual				
	R LAND & IMPROVEMENTS	T	2	Residential	Taxable Total:	120,700	230,100	0	350,800
11500	2298DR 9 W45' 7 NE-8-20-2-5 7,650 Sq. Feet 118 3RD AVE. S.W.				I Individual				
	R LAND & IMPROVEMENTS	T	6	Residential Multi Family	Taxable Total:	125,800	132,800	0	258,600



# 2022 Assessment Roll for 2023 Taxation

Assessment Year: 2022  
Tax Year: 2023

Roll	Legal Address					Land	Impr.	Other	Total
11600	2298DR 9 E45' 7 NE-8-20-2-5 7,650 Sq. Feet 116 3RD AVE. S.W.				I Individual				
	R LAND & IMPROVEMENTS	T	6	Residential Multi Family	Taxable Total:	125,800	136,100	0	261,900
11700	7410864 9 8 NE-8-20-2-5 7,650 Sq. Feet 324 1ST ST. S.W.				I Individual				
	R LAND & IMPROVEMENTS	T	2	Residential	Taxable Total:	125,800	187,500	0	313,300
11800	7410864 9 9 NE-8-20-2-5 7,650 Sq. Feet 122 3RD AVE. S.W.				I Individual				
	R LAND & IMPROVEMENTS	T	2	Residential	Taxable Total:	125,800	177,100	0	302,900
11900	4061EC 10 1 NE-8-20-2-5 10,200 Sq. Feet 402 1ST ST. S.W.				I Individual				
	R LAND & IMPROVEMENTS	T	2	Residential	Taxable Total:	146,100	221,200	0	367,300
12000	4061EC 10 2 NE-8-20-2-5 10,200 Sq. Feet 406 1ST ST. S.W.				I Individual				
	R LAND & IMPROVEMENTS	T	2	Residential	Taxable Total:	146,100	145,200	0	291,300
12100	4061EC 10 3 NE-8-20-2-5 10,200 Sq. Feet 410 1ST ST. S.W.				I Individual				
	R LAND & IMPROVEMENTS	T	2	Residential	Taxable Total:	146,100	149,600	0	295,700
12200	4061EC 10 4 E -8-20-2-5 10,200 Sq. Feet 414 1ST ST. S.W.				I Individual				
	R LAND & IMPROVEMENTS	T	2	Residential	Taxable Total:	146,100	217,100	0	363,200
12300	4061EC 10 5 NE-8-20-2-5 10,200 Sq. Feet 418 1ST ST. S.W.				I Individual				
	R LAND & IMPROVEMENTS	T	2	Residential	Taxable Total:	146,100	484,800	0	630,900
12400	4061EC 10 6 NE-8-20-2-5 10,200 Sq. Feet 417 GOVERNMENT RD. S.				I Individual				
	R LAND & IMPROVEMENTS	T	2	Residential	Taxable Total:	146,100	245,300	0	391,400
12500	4061EC 10 7 NE-8-20-2-5 10,200 Sq. Feet 413 GOVERNMENT RD. S.				I Individual				
	R LAND & IMPROVEMENTS	T	2	Residential	Taxable Total:	146,100	121,600	0	267,700
12600	4061EC 10 8 NE-8-20-2-5 10,200 Sq. Feet 409 GOVERNMENT RD. S.				I Individual				
	R LAND & IMPROVEMENTS	T	2	Residential	Taxable Total:	146,100	175,600	0	321,700



## 2022 Assessment Roll for 2023 Taxation

Assessment Year: 2022  
Tax Year: 2023

Roll	Legal Address	Land	Impr.	Other	Total
12700	4061EC 10 9 E -8-20-2-5 10,200 Sq. Feet 405 GOVERNMENT RD. S.				
		I Individual			
	R LAND & IMPROVEMENTS T 2 Residential	Taxable Total:	146,100	70,000	0
12800	4061EC 10 10 NE-8-20-2-5 10,200 Sq. Feet 401 GOVERNMENT RD. S.				216,100
		EASTERN SLOPES VETERINARY SERVICES C Corporation			
	NR LAND & IMPROVEMENTS T 3 Commercial	Taxable Total:	146,100	145,500	0
12900	4061EC 11 1 NE-8-20-2-5 10,200 Sq. Feet 502 1ST ST. S.W.				291,600
		I Individual			
	R LAND & IMPROVEMENTS T 2 Residential	Taxable Total:	146,100	178,200	0
13000	4061EC 11 2 NE-8-20-2-5 10,200 Sq. Feet 506 1ST ST. S.W.				324,300
		I Individual			
	R LAND & IMPROVEMENTS T 2 Residential	Taxable Total:	146,100	126,000	0
13100	4061EC 11 3 NE-8-20-2-5 10,200 Sq. Feet 510 1ST ST. S.W.				272,100
		I Individual			
	R LAND & IMPROVEMENTS T 2 Residential	Taxable Total:	146,100	169,700	0
13200	4061EC 11 4 E -8-20-2-5 10,200 Sq. Feet 514 1ST ST. S.W.				315,800
		I Individual			
	R LAND & IMPROVEMENTS T 2 Residential	Taxable Total:	146,100	120,000	0
13300	4061EC 11 5 NE-8-20-2-5 10,200 Sq. Feet 513 GOVERNMENT RD. S.				266,100
		I Individual			
	R LAND & IMPROVEMENTS T 2 Residential	Taxable Total:	146,100	180,500	0
13400	4061EC 11 6 NE-8-20-2-5 10,200 Sq. Feet 509 GOVERNMENT RD. S.				326,600
		I Individual			
	R LAND & IMPROVEMENTS T 2 Residential	Taxable Total:	146,100	94,100	0
13500	4061EC 11 7 NE-8-20-2-5 10,200 Sq. Feet 505 GOVERNMENT RD. S.				240,200
		I Individual			
	R LAND & IMPROVEMENTS T 2 Residential	Taxable Total:	146,100	179,000	0
13600	4061EC 11 8 NE-8-20-2-5 10,200 Sq. Feet 501 GOVERNMENT RD. S.				325,100
		I Individual			
	R LAND & IMPROVEMENTS T 2 Residential	Taxable Total:	146,100	147,700	0
13700	4061EC 12 1 NE-8-20-2-5 10,200 Sq. Feet 502 2ND ST. S.W.				293,800
		I Individual			
	R LAND & IMPROVEMENTS T 2 Residential	Taxable Total:	146,100	110,800	0
					256,900



# 2022 Assessment Roll for 2023 Taxation

Assessment Year: 2022  
Tax Year: 2023

Roll	Legal Address	Land	Impr.	Other	Total
13800	4061EC 12 2 NE-8-20-2-5 10,200 Sq. Feet 506 2ND ST. S.W.				
		I Individual			
	R LAND & IMPROVEMENTS T 2 Residential	Taxable Total:	146,100	187,800	0
13900	4061EC 12 3 NE-8-20-2-5 10,200 Sq. Feet 510 2ND ST. S.W.				333,900
		I Individual			
	R LAND & IMPROVEMENTS T 2 Residential	Taxable Total:	146,100	142,700	0
14000	4061EC 12 4 NE-8-20-2-5 10,200 Sq. Feet 514 2ND ST. S.W.				288,800
		I Individual			
	R LAND & IMPROVEMENTS T 2 Residential	Taxable Total:	146,100	111,900	0
14100	4061EC 12 5 NE-8-20-2-5 10,200 Sq. Feet 513 1ST ST. S.W.				258,000
		I Individual			
	R LAND & IMPROVEMENTS T 2 Residential	Taxable Total:	146,100	155,400	0
14200	4061EC 12 6 NE-8-20-2-5 10,200 Sq. Feet 509 1ST ST. S.W.				301,500
		I Individual			
	R LAND & IMPROVEMENTS T 2 Residential	Taxable Total:	146,100	111,900	0
14300	4061EC 12 7 NE-8-20-2-5 10,200 Sq. Feet 505 1ST ST. S.W.				258,000
		I Individual			
	R LAND & IMPROVEMENTS T 2 Residential	Taxable Total:	146,100	139,600	0
14400	4061EC 12 8 NE-8-20-2-5 10,200 Sq. Feet 501 1ST ST. S.W.				285,700
		I Individual			
	R LAND & IMPROVEMENTS T 2 Residential	Taxable Total:	146,100	135,500	0
14500	4061EC 13 1 NE-8-20-2-5 10,200 Sq. Feet 402 2ND ST. S.W.				281,600
		I Individual			
	R LAND & IMPROVEMENTS T 2 Residential	Taxable Total:	146,100	267,000	0
14600	4061EC 13 2 NE-8-20-2-5 10,200 Sq. Feet 406 2ND ST. S.W.				413,100
		I Individual			
	R LAND & IMPROVEMENTS T 2 Residential	Taxable Total:	146,100	119,800	0
14700	4061EC 13 3 NE-8-20-2-5 10,200 Sq. Feet 410 2ND ST. S.W.				265,900
		I Individual			
	R LAND & IMPROVEMENTS T 2 Residential	Taxable Total:	146,100	179,200	0
14800	4061EC 13 4 NE-8-20-2-5 10,200 Sq. Feet 412 2ND STREET S.W.				325,300
		I Individual			
	R LAND & IMPROVEMENTS T 2 Residential	Taxable Total:	146,100	171,900	0
					318,000



## 2022 Assessment Roll for 2023 Taxation

Assessment Year: 2022  
Tax Year: 2023

Roll	Legal Address	Land	Impr.	Other	Total
14900	4061EC 13 5 NE-8-20-2-5 10,200 Sq. Feet 418 2ND ST. S.W.				
	R LAND & IMPROVEMENTS T 2 Residential				
	Taxable Total:	146,100	289,700	0	435,800
15000	4061EC 13 6 NE-8-20-2-5 10,200 Sq. Feet 417 1ST ST. S.W.				
	R LAND & IMPROVEMENTS T 2 Residential				
	Taxable Total:	146,100	122,800	0	268,900
15100	4061EC 13 7 NE-8-20-2-5 10,200 Sq. Feet 413 1ST ST. S.W.				
	R LAND & IMPROVEMENTS T 2 Residential				
	Taxable Total:	146,100	145,100	0	291,200
15200	4061EC 13 8 NE-8-20-2-5 10,200 Sq. Feet 409 1ST ST. S.W.				
	R LAND & IMPROVEMENTS T 2 Residential				
	Taxable Total:	146,100	104,100	0	250,200
15300	4061EC 13 9 NE-8-20-2-5 10,200 Sq. Feet 405 1ST ST. S.W.				
	R LAND & IMPROVEMENTS T 2 Residential				
	Taxable Total:	146,100	128,500	0	274,600
15400	4061EC 13 10 NE-8-20-2-5 10,200 Sq. Feet 401 1ST ST. S.W.				
	R LAND & IMPROVEMENTS T 2 Residential				
	Taxable Total:	146,100	197,700	0	343,800
15500	9310060 14A NE-8-20-2-5 4.35 Acres 409 2ND ST. S.W.				
	NR LAND & IMPROVEMENTS E 25 School				
	Exempt Total:	521,400	4,574,800	0	5,096,200
15700	9310060 16A NE-8-20-2-5 2.64 Acres 511 3RD ST. S.W.				
	NR LAND & IMPROVEMENTS E 25 School				
	Exempt Total:	398,400	8,651,200	0	9,049,600
15900	4061EC 17 5 - 6 NE-8-20-2-5 9,240 Sq. Feet 412 3RD ST. S.W.				
	NR LAND E 25 School				
	Exempt Total:	140,000	0	0	140,000
16000	4061EC 18 PTN1,2 NE-8-20-2-5 9,350 Sq. Feet 409 2ND AVE. S.W.				
	R LAND & IMPROVEMENTS T 2 Residential				
	Taxable Total:	140,700	170,100	0	310,800
16100	4061EC 18 PTN. 1 NE-8-20-2-5 9,350 Sq. Feet 413 2ND AVE. S.W.				
	R LAND & IMPROVEMENTS T 2 Residential				
	Taxable Total:	140,700	247,300	0	388,000




## 2022 Assessment Roll for 2023 Taxation

Assessment Year: 2022  
Tax Year: 2023

Roll	Legal Address					Land	Impr.	Other	Total
16200	4061EC 18 3 NE-8-20-2-5 11,220 Sq. Feet 405 2ND AVE. S.W.				I Individual				
	R LAND & IMPROVEMENTS	T	2	Residential	Taxable Total:	147,300	85,300	0	232,600
16300	4061EC 18 4 NE-8-20-2-5 11,220 Sq. Feet 401 2ND AVE. S.W.				I Individual				
	R LAND & IMPROVEMENTS	T	2	Residential	Taxable Total:	147,300	190,200	0	337,500
16400	4061EC 18 5 NE-8-20-2-5 11,220 Sq. Feet 402 3RD AVE. S.W.				I Individual				
	R LAND & IMPROVEMENTS	T	6	Residential Multi Family	Taxable Total:	184,100	388,000	0	572,100
16500	4061EC 18 6 NE-8-20-2-5 11,220 Sq. Feet 404 3RD AVE. S.W.				I Individual				
	R LAND & IMPROVEMENTS	T	6	Residential Multi Family	Taxable Total:	184,100	388,000	0	572,100
16600	4061EC 18 7 NE-8-20-2-5 11,220 Sq. Feet 406 3RD AVE. S.W.				I Individual				
	R LAND & IMPROVEMENTS	T	6	Residential Multi Family	Taxable Total:	184,100	359,800	0	543,900
16700	4061EC 18 8 NE-8-20-2-5 11,570 Sq. Feet 408 3RD AVE. S.W.				I Individual				
	R LAND & IMPROVEMENTS	T	2	Residential	Taxable Total:	147,500	224,900	0	372,400
16800	4061EC 19 1 NE-8-20-2-5 11,560 Sq. Feet 413 1ST AVE. S.W.				I Individual				
	R LAND & IMPROVEMENTS	T	2	Residential	Taxable Total:	147,500	197,500	0	345,000
16900	4061EC 19 2 NE-8-20-2-5 11,220 Sq. Feet 409 1ST AVE. S.W.				I Individual				
	R LAND & IMPROVEMENTS	T	2	Residential	Taxable Total:	147,300	214,400	0	361,700
17000	4061EC 19 3 NE-8-20-2-5 11,220 Sq. Feet 405 1ST AVE. S.W.				I Individual				
	R LAND & IMPROVEMENTS	T	2	Residential	Taxable Total:	147,300	169,000	0	316,300
17100	4061EC 19 4 NE-8-20-2-5 11,220 Sq. Feet 401 1ST AVE. S.W.				I Individual				
	R LAND & IMPROVEMENTS	T	6	Residential Multi Family	Taxable Total:	147,300	220,000	0	367,300
17200	4061EC 19 5 NE-8-20-2-5 11,220 Sq. Feet 402 2ND AVE. S.W.				I Individual				
	R LAND & IMPROVEMENTS	T	2	Residential	Taxable Total:	147,300	192,500	0	339,800





# 2022 Assessment Roll for 2023 Taxation

Assessment Year: 2022  
Tax Year: 2023

Roll	Legal Address					Land	Impr.	Other	Total
17300	4061EC 19 6 NE-8-20-2-5 11,220 Sq. Feet 406 2ND AVE. S.W.				I Individual				
	R LAND & IMPROVEMENTS	T	2	Residential	Taxable Total:	147,300	186,700	0	334,000
17400	4061EC 19 PTN7,8 NE-8-20-2-5 11,390 Sq. Feet 218 4TH ST. S.W.				I Individual				
	R LAND & IMPROVEMENTS	T	2	Residential	Taxable Total:	147,400	255,500	0	402,900
17500	4061EC 19 7,8 NE-8-20-2-5 11,305 Sq. Feet 214 4TH ST. S.W.				I Individual				
	R LAND & IMPROVEMENTS	T	2	Residential	Taxable Total:	147,300	237,200	0	384,500
17600	2110284 20 16 NE-8-20-2-5 22,610 Sq. Feet 101 4th St. SW				Dairy Queen C Corporation				
	NR LAND & IMPROVEMENTS	T	3	Commercial	Taxable Total:	0	0	615,500	615,500
17900	8010853 20 12 NE-8-20-2-5 7,790 Sq. Feet 101 3RD ST. S.W.				I Individual				
	R LAND & IMPROVEMENTS	T	2	Residential	Taxable Total:	127,300	111,500	0	238,800
18000	8010853 20 13 NE-8-20-2-5 7,260 Sq. Feet 105 3RD. ST. S.W.				I Individual				
	R LAND & IMPROVEMENTS	T	2	Residential	Taxable Total:	121,400	152,300	0	273,700
18100	8010853 20 14 NE-8-20-2-5 7,260 Sq. Feet 107 3RD ST. S.W.				I Individual				
	R LAND & IMPROVEMENTS	T	2	Residential	Taxable Total:	121,400	220,100	0	341,500
18200	4061EC 20 PTN5&6 NE-8-20-2-5 11,850 Sq. Feet 109 3RD ST. S.W.				I Individual				
	R LAND & IMPROVEMENTS	T	2	Residential	Taxable Total:	147,700	165,000	0	312,700
18300	4061EC 20 PTN5&6 NE-8-20-2-5 10,560 Sq. Feet 117 3RD ST. S.W.				I Individual				
	R LAND & IMPROVEMENTS	T	2	Residential	Taxable Total:	146,800	116,500	0	263,300
18400	4061EC 20 S 97.8' 7 NE-8-20-2-5 6,435 Sq. Feet 412 1ST AVE. S.W.				I Individual				
	R LAND & IMPROVEMENTS	T	2	Residential	Taxable Total:	109,100	129,700	0	238,800
18500	4061EC 20 S 80' 8 NE-8-20-2-5 5,408 Sq. Feet 111 4TH ST. S.W.				I Individual				
	R LAND & IMPROVEMENTS	T	2	Residential	Taxable Total:	93,000	129,200	0	222,200



## 2022 Assessment Roll for 2023 Taxation

Assessment Year: 2022  
Tax Year: 2023

Roll	Legal Address					Land	Impr.	Other	Total
18600	1912036 20 15 NE-8-20-2-5 10,810 Sq. Feet 109 4TH ST. S.W.				I Individual				
	R LAND & IMPROVEMENTS	T	2	Residential	Taxable Total:	147,000	174,800	0	321,800
18700	1106EH 21 NE-8-20-2-5 3.32 Acres 307 5TH ST. S.W.				BLACK DIAMOND CAMPGROUND South 1/2 M Municipal				
	NR LAND & IMPROVEMENTS	E	28	Municipal Reserve	Exempt Total:	447,300	39,800	0	487,100
18800	2010946 21 3 NE-8-20-2-5 5.29 Acres 121 5TH STREET SOUTH WEST				Fire Hall & North 1/2 of Campground M Municipal				
	NR LAND & IMPROVEMENTS	E	28	Municipal Reserve	Exempt Total:	589,100	827,100	0	1,416,200
18900	3306HW 1 NE-8-20-2-5 10,966 Sq. Feet 203 5TH ST. S.W.				I Individual				
	R LAND & IMPROVEMENTS	T	2	Residential	Taxable Total:	147,100	159,800	0	306,900
19000	3306HW N1/2 2 NE-8-20-2-5 5,500 Sq. Feet 210 5TH ST. S.W.				I Individual				
	R LAND & IMPROVEMENTS	T	6	Residential Multi Family	Taxable Total:	94,400	179,900	0	274,300
19100	1106EH 22 1 NE-8-20-2-5 8,850 Sq. Feet 411 1A AVE. S.W.				I Individual				
	R LAND & IMPROVEMENTS	T	2	Residential	Taxable Total:	144,800	200,600	0	345,400
19200	1106EH 22 2 NE-8-20-2-5 7,500 Sq. Feet 308 5TH ST. S.W.				I Individual				
	R LAND & IMPROVEMENTS	T	2	Residential	Taxable Total:	130,700	103,200	0	233,900
19300	1106EH 22 3 NE-8-20-2-5 9,000 Sq. Feet 312 5TH ST. S.W.				I Individual				
	R LAND & IMPROVEMENTS	T	2	Residential	Taxable Total:	145,800	230,900	0	376,700
19400	1106EH 22 4 NE-8-20-2-5 9,000 Sq. Feet 318 5TH ST. S.W.				I Individual				
	R LAND & IMPROVEMENTS	T	2	Residential	Taxable Total:	145,800	135,900	0	281,700
19500	1106EH 22 5 NE-8-20-2-5 9,000 Sq. Feet 322 5TH ST. S.W.				I Individual				
	R LAND & IMPROVEMENTS	T	2	Residential	Taxable Total:	145,800	131,300	0	277,100
19600	1106EH 22 6 NE-8-20-2-5 9,000 Sq. Feet 326 5TH ST. S.W.				I Individual				
	R LAND & IMPROVEMENTS	T	2	Residential	Taxable Total:	145,800	336,800	0	482,600



## 2022 Assessment Roll for 2023 Taxation

Assessment Year: 2022  
Tax Year: 2023

Roll	Legal Address					Land	Impr.	Other	Total
19700	1106EH 22 7 NE-8-20-2-5 9,000 Sq. Feet 330 5TH ST. S.W.				I Individual				
	R LAND & IMPROVEMENTS	T	2	Residential	Taxable Total:	145,800	197,900	0	343,700
19800	1106EH 22 8 NE-8-20-2-5 9,000 Sq. Feet 332 5TH ST. S.W.				I Individual				
	R LAND & IMPROVEMENTS	T	2	Residential	Taxable Total:	145,800	142,700	0	288,500
19900	1106EH 22 9 NE-8-20-2-5 9,000 Sq. Feet 334 5TH ST. S.W.				I Individual				
	R LAND & IMPROVEMENTS	T	2	Residential	Taxable Total:	145,800	218,800	0	364,600
20000	1106EH 22 S95'10 NE-8-20-2-5 15,300 Sq. Feet 335 4TH ST. S.W.				I Individual				
	R LAND & IMPROVEMENTS	T	2	Residential	Taxable Total:	150,300	145,100	0	295,400
20100	1106EH 22 N55'10 8,855 Sq. Feet 319 4TH ST. S.W.				I Individual				
	R LAND & IMPROVEMENTS	T	2	Residential	Taxable Total:	137,600	257,700	0	395,300
20200	7610492 22 1 8,050 Sq. Feet 313 4TH ST. S.W.				I Individual				
	R LAND & IMPROVEMENTS	T	2	Residential	Taxable Total:	130,300	190,500	0	320,800
20300	7610492 22 2 8,050 Sq. Feet 315 4TH ST. S.W.				I Individual				
	R LAND & IMPROVEMENTS	T	2	Residential	Taxable Total:	130,300	165,900	0	296,200
20400	7610492 22 3 8,050 Sq. Feet 317 4TH ST. S.W.				I Individual				
	R LAND & IMPROVEMENTS	T	2	Residential	Taxable Total:	130,300	326,500	0	456,800
20500	1106EH 22 11 NE-8-20-2-5 9,660 Sq. Feet 311 4TH ST. S.W.				I Individual				
	R LAND & IMPROVEMENTS	T	2	Residential	Taxable Total:	142,700	92,000	0	234,700
20600	1106EH 22 12 9,660 Sq. Feet 309 4TH ST. S.W.				I Individual				
	R LAND & IMPROVEMENTS	T	2	Residential	Taxable Total:	142,700	111,600	0	254,300
20700	1106EH 22 P13&14 NE-8-20-2-5 9,920 Sq. Feet 401 1A AVE. S.W.				I Individual				
	R LAND & IMPROVEMENTS	T	2	Residential	Taxable Total:	144,300	168,300	0	312,600



# 2022 Assessment Roll for 2023 Taxation

Assessment Year: 2022  
Tax Year: 2023

Roll	Legal Address					Land	Impr.	Other	Total
20800	1106EH 22 P13&14 NE-8-20-2-5 7,600 Sq. Feet 407 1A AVE. S.W.				I Individual				
	R LAND & IMPROVEMENTS	T	2	Residential	Taxable Total:	125,200	68,900	0	194,100
20900	1106EH 23 2 NE-8-20-2-5 8,051 Sq. Feet 406 5TH Street S.W.				I Individual				
	R LAND & IMPROVEMENTS	T	2	Residential	Taxable Total:	137,200	308,600	0	445,800
20950	1106EH 23 1 NE-8-20-2-5 9,235 Sq. Feet 402 5th Street S.W.				I Individual				
	R LAND & IMPROVEMENTS	T	2	Residential	Taxable Total:	147,300	353,900	0	501,200
21000	1106EH 23 3 8,388 Sq. Feet 410 5TH ST. S.W.				I Individual				
	R LAND & IMPROVEMENTS	T	2	Residential	Taxable Total:	141,200	198,900	0	340,100
21100	1106EH 23 4 8,070 Sq. Feet 412 5TH ST. S.W.				I Individual				
	R LAND & IMPROVEMENTS	T	2	Residential	Taxable Total:	137,400	194,000	0	331,400
21200	1106EH 23 5 8,930 Sq. Feet 420 5TH ST. S.W.				I Individual				
	R LAND & IMPROVEMENTS	T	2	Residential	Taxable Total:	145,300	187,400	0	332,700
21300	1106EH 23 6 8,070 Sq. Feet 422 5TH ST. S.W.				I Individual				
	R LAND & IMPROVEMENTS	T	2	Residential	Taxable Total:	137,400	215,000	0	352,400
21400	1106EH 23 7 8,500 Sq. Feet 426 5TH ST. S.W.				I Individual				
	R LAND & IMPROVEMENTS	T	2	Residential	Taxable Total:	142,500	195,300	0	337,800
21500	1106EH 23 8 7,530 Sq. Feet 430 5TH ST. S.W.				I Individual				
	R LAND & IMPROVEMENTS	T	2	Residential	Taxable Total:	131,000	237,600	0	368,600
21600	1106EH 23 9 7,320 Sq. Feet 434 5TH ST. S.W.				I Individual				
	R LAND & IMPROVEMENTS	T	2	Residential	Taxable Total:	128,500	194,100	0	322,600
21700	1106EH 23 10 6,681 Sq. Feet 438 5TH ST. S.W.				I Individual				
	R LAND & IMPROVEMENTS	T	2	Residential	Taxable Total:	119,200	201,000	0	320,200



## 2022 Assessment Roll for 2023 Taxation

Assessment Year: 2022  
Tax Year: 2023

Roll	Legal Address					Land	Impr.	Other	Total
21800	1106EH 23 11 5,490 Sq. Feet 442 5TH ST. S.W.				I Individual				
	R LAND & IMPROVEMENTS	T	2	Residential	Taxable Total:	99,200	215,300	0	314,500
21900	1106EH 23 12 5,810 Sq. Feet 444 5TH. ST. S.W.				I Individual				
	R LAND & IMPROVEMENTS	T	2	Residential	Taxable Total:	104,100	267,200	0	371,300
22000	1106EH 23 13-24 2.30 Acres				C Corporation				
	NR LAND	E	25	School	Exempt Total:	373,900	0	0	373,900
22300	9310060 25A NE-8-20-2-5 1.36 Acres 611 3RD ST. S.W.				C Corporation				
	NR LAND & IMPROVEMENTS	E	25	School	Exempt Total:	306,300	1,128,900	0	1,435,200
22600	1106EH 25 11 6,765 Sq. Feet 637 3RD ST. S.W.				I Individual				
	R LAND & IMPROVEMENTS	T	2	Residential	Taxable Total:	114,600	224,000	0	338,600
22700	1106EH 25 12 7,070 Sq. Feet 633 3RD ST. S.W.				I Individual				
	R LAND & IMPROVEMENTS	T	2	Residential	Taxable Total:	119,200	176,200	0	295,400
22800	1106EH 25 13 6,770 Sq. Feet 629 3RD ST. S.W.				I Individual				
	R LAND & IMPROVEMENTS	T	2	Residential	Taxable Total:	114,600	113,900	0	228,500
22900	1106EH 25 14 7,380 Sq. Feet 625 3RD ST. S.W.				I Individual				
	R LAND & IMPROVEMENTS	T	2	Residential	Taxable Total:	122,700	163,800	0	286,500
23000	9310060 24A NE-8-20-2-5 4.32 Acres 621 3RD ST. S.W.				M Municipal				
	NR LAND	E	28	Municipal Reserve	Exempt Total:	249,200	0	0	249,200
23200	1106EH 26 1 10,200 Sq. Feet 602 3RD ST. S.W.				I Individual				
	R LAND & IMPROVEMENTS	T	2	Residential	Taxable Total:	146,100	131,400	0	277,500
23300	1106EH 26 2 10,200 Sq. Feet 606 3RD ST. S.W.				I Individual				
	R LAND & IMPROVEMENTS	T	2	Residential	Taxable Total:	146,100	86,000	0	232,100



# 2022 Assessment Roll for 2023 Taxation

Assessment Year: 2022  
Tax Year: 2023


Roll	Legal Address					Land	Impr.	Other	Total
23400	1106EH 26 3 10,200 Sq. Feet 610 3RD ST. S.W.				I Individual				
	R LAND & IMPROVEMENTS	T	2	Residential	Taxable Total:	146,100	116,200	0	262,300
23500	1106EH 26 4 10,200 Sq. Feet 614 3RD ST. S.W.				I Individual				
	R LAND & IMPROVEMENTS	T	2	Residential	Taxable Total:	146,100	161,000	0	307,100
23600	1106EH 26 5 10,200 Sq. Feet 618 3RD ST. S.W.				I Individual				
	R LAND & IMPROVEMENTS	T	2	Residential	Taxable Total:	146,100	181,900	0	328,000
23700	1106EH 26 6 10,200 Sq. Feet 622 3RD ST. S.W.				I Individual				
	R LAND & IMPROVEMENTS	T	2	Residential	Taxable Total:	146,100	154,500	0	300,600
23800	1106EH 26 7 10,200 Sq. Feet 626 3RD ST. S.W.				I Individual				
	R LAND & IMPROVEMENTS	T	2	Residential	Taxable Total:	146,100	138,400	0	284,500
23900	1106EH 26 8 9,350 Sq. Feet 630 3RD ST. S.W.				I Individual				
	R LAND & IMPROVEMENTS	T	2	Residential	Taxable Total:	140,700	125,800	0	266,500
24000	1106EH 26 9 9,760 Sq. Feet 634 3RD ST. S.W.				I Individual				
	R LAND & IMPROVEMENTS	T	2	Residential	Taxable Total:	143,300	153,100	0	296,400
24100	1106EH 26 10 9,350 Sq. Feet 638 3RD ST. S.W.				I Individual				
	R LAND & IMPROVEMENTS	T	2	Residential	Taxable Total:	140,700	79,800	0	220,500
24200	1106EH 26 11 9,350 Sq. Feet 637 2ND ST. S.W.				I Individual				
	R LAND & IMPROVEMENTS	T	2	Residential	Taxable Total:	140,700	200,500	0	341,200
24300	1106EH 26 12 9,690 Sq. Feet 633 2ND ST. S.W.				I Individual				
	R LAND & IMPROVEMENTS	T	2	Residential	Taxable Total:	142,900	78,800	0	221,700
24400	1106EH 26 13 NE-8-20-2-5 9,350 Sq. Feet 629 2ND ST. S.W.				I Individual				
	R LAND & IMPROVEMENTS	T	2	Residential	Taxable Total:	140,700	115,100	0	255,800



## 2022 Assessment Roll for 2023 Taxation

Assessment Year: 2022  
Tax Year: 2023

Roll	Legal Address	Land	Impr.	Other	Total
24500	1106EH 26 14 NE-8-20-2-5 10,200 Sq. Feet 625 2ND ST. S.W.				
	R LAND & IMPROVEMENTS T 2 Residential				
	Taxable Total:	146,100	215,500	0	361,600
24600	1106EH 26 15 NE-8-20-2-5 10,200 Sq. Feet 621 2ND ST. S.W.				
	R LAND & IMPROVEMENTS T 2 Residential				
	Taxable Total:	146,100	132,300	0	278,400
24700	1106EH 26 16 NE-8-20-2-5 10,200 Sq. Feet 617 2ND ST. S.W.				
	R LAND & IMPROVEMENTS T 2 Residential				
	Taxable Total:	146,100	180,600	0	326,700
24800	1106EH 26 17 NE-8-20-2-5 10,200 Sq. Feet 613 2ND ST. S.W.				
	R LAND & IMPROVEMENTS T 2 Residential				
	Taxable Total:	146,100	372,000	0	518,100
24900	1106EH 26 18 NE-8-20-2-5 10,200 Sq. Feet 609 2ND ST. S.W.				
	R LAND & IMPROVEMENTS T 2 Residential				
	Taxable Total:	146,100	131,100	0	277,200
25000	1106EH 26 19 NE-8-20-2-5 10,200 Sq. Feet 605 2ND ST. S.W.				
	R LAND & IMPROVEMENTS T 2 Residential				
	Taxable Total:	146,100	217,800	0	363,900
25100	1810243 26 21, 22 NE-8-20-2-5 8,335 Sq. Feet 601 2nd Street S.W.				
	R LAND & IMPROVEMENTS T 2 Residential				
	Taxable Total:	133,500	116,600	0	250,100
25200	1106EH 27 1 NE-8-20-2-5 10,200 Sq. Feet 602 2ND ST. S.W.				
	R LAND & IMPROVEMENTS T 2 Residential				
	Taxable Total:	146,100	77,500	0	223,600
25300	1106EH 27 2 NE-8-20-2-5 10,200 Sq. Feet 606 2ND STREET S.W.				
	R LAND & IMPROVEMENTS T 2 Residential				
	Taxable Total:	146,100	78,100	0	224,200
25400	1106EH 27 3 NE-8-20-2-5 10,200 Sq. Feet 610 2ND ST. S.W.				
	R LAND & IMPROVEMENTS T 2 Residential				
	Taxable Total:	146,100	205,300	0	351,400
25500	1106EH 27 4,PTN5 NE-8-20-2-5 11,050 Sq. Feet 614 2ND ST. S.W.				
	R LAND & IMPROVEMENTS T 2 Residential				
	Taxable Total:	147,100	141,400	0	288,500



# 2022 Assessment Roll for 2023 Taxation

Assessment Year: 2022  
Tax Year: 2023

Roll	Legal Address					Land	Impr.	Other	Total
25600	1106EH 27 S55' 5 NE-8-20-2-5 9,350 Sq. Feet 618 2ND ST. S.W.				I Individual				
	R LAND & IMPROVEMENTS	T	2	Residential	Taxable Total:	140,700	157,200	0	297,900
25700	1106EH 27 6 NE-8-20-2-5 10,200 Sq. Feet 622 2ND ST. S.W.				I Individual				
	R LAND & IMPROVEMENTS	T	2	Residential	Taxable Total:	146,100	141,500	0	287,600
25800	1106EH 27 7 NE-8-20-2-5 10,200 Sq. Feet 626 2ND ST. S.W.				I Individual				
	R LAND & IMPROVEMENTS	T	2	Residential	Taxable Total:	146,100	155,000	0	301,100
25900	1106EH 27 8 NE-8-20-2-5 9,350 Sq. Feet 630 2ND ST. S.W.				I Individual				
	R LAND & IMPROVEMENTS	T	2	Residential	Taxable Total:	140,700	139,800	0	280,500
26000	1106EH 27 9 NE-8-20-2-5 9,690 Sq. Feet 634 2ND ST. S.W.				I Individual				
	R LAND & IMPROVEMENTS	T	2	Residential	Taxable Total:	142,900	59,300	0	202,200
26100	1106EH 27 10 NE-8-20-2-5 9,350 Sq. Feet 636 2ND ST. S.W.				I Individual				
	R LAND & IMPROVEMENTS	T	2	Residential	Taxable Total:	140,700	231,900	0	372,600
26200	1106EH 27 11,P12 13,077 Sq. Feet 633 1ST ST. S.W.				I Individual				
	R LAND & IMPROVEMENTS	T	2	Residential	Taxable Total:	148,600	117,800	0	266,400
26300	1106EH 27 12,13 14,153 Sq. Feet 629 1ST ST. S.W.				I Individual				
	R LAND & IMPROVEMENTS	T	2	Residential	Taxable Total:	149,400	127,400	0	276,800
26400	1106EH 27 14 10,200 Sq. Feet 623 1ST ST. S.W.				I Individual				
	R LAND & IMPROVEMENTS	T	2	Residential	Taxable Total:	146,100	153,500	0	299,600
26500	1106EH 27 15 10,200 Sq. Feet 621 1ST ST. S.W.				I Individual				
	R LAND & IMPROVEMENTS	T	2	Residential	Taxable Total:	146,100	99,600	0	245,700
26600	1106EH 27 16 10,200 Sq. Feet 617 1ST ST. S.W.				I Individual				
	R LAND & IMPROVEMENTS	T	2	Residential	Taxable Total:	146,100	138,700	0	284,800





## 2022 Assessment Roll for 2023 Taxation

Assessment Year: 2022  
Tax Year: 2023

Roll	Legal Address					Land	Impr.	Other	Total
26700	1106EH 27 17 10,200 Sq. Feet 613 1ST ST. S.W.				I Individual				
	R LAND & IMPROVEMENTS	T	2	Residential	Taxable Total:	146,100	122,100	0	268,200
26800	1106EH 27 18 NE-8-20-2-5 10,200 Sq. Feet 609 1ST ST. S.W.				I Individual				
	R LAND & IMPROVEMENTS	T	2	Residential	Taxable Total:	146,100	168,600	0	314,700
26900	1106EH 27 19 NE-8-20-2-5 10,200 Sq. Feet 605 1ST ST. S.W.				I Individual				
	R LAND & IMPROVEMENTS	T	2	Residential	Taxable Total:	146,100	101,000	0	247,100
27000	1106EH 27 20 NE-8-20-2-5 10,200 Sq. Feet 601 1ST ST. S.W.				I Individual				
	R LAND & IMPROVEMENTS	T	2	Residential	Taxable Total:	146,100	24,700	0	170,800
27100	1106EH 28 S76' 2 NE-8-20-2-5 9,120 Sq. Feet 634 1ST ST. S.W.				I Individual				
	R LAND & IMPROVEMENTS	T	2	Residential	Taxable Total:	153,200	234,000	0	387,200
27200	1106EH 28 N70' 2 NE-8-20-2-5 11,200 Sq. Feet 630 1ST ST. S.W.				I Individual				
	R LAND & IMPROVEMENTS	T	6	Residential Multi Family	Taxable Total:	198,800	432,300	0	631,100
27300	1106EH 28 4 23,522 Sq. Feet 633 GOVERNMENT RD. S.				I Individual				
	R LAND & IMPROVEMENTS	T	2	Residential	Taxable Total:	165,700	25,200	0	190,900
27400	8811636 28 7 9,350 Sq. Feet 625 GOVERNMENT RD. S.				I Individual				
	R LAND & IMPROVEMENTS	T	2	Residential	Taxable Total:	148,100	58,900	0	207,000
27500	1106EH 28 PTN. 5 25,700 Sq. Feet 605 GOVERNMENT RD. S.				I Individual				
	R LAND & IMPROVEMENTS	T	2	Residential	Taxable Total:	168,600	282,700	0	451,300
27600	1106EH 28 PTN. 5 8,500 Sq. Feet 601 GOVERNMENT RD. S.				I Individual				
	R LAND & IMPROVEMENTS	T	2	Residential	Taxable Total:	135,300	215,000	0	350,300
27700	1106EH 28 PTN. 5 NE-8-20-2-5 8,500 Sq. Feet 105 5TH AVE. S.W.				I Individual				
	R LAND & IMPROVEMENTS	T	2	Residential	Taxable Total:	135,300	218,800	0	354,100



# 2022 Assessment Roll for 2023 Taxation

Assessment Year: 2022  
Tax Year: 2023

Roll	Legal Address					Land	Impr.	Other	Total
27800	2779FA 28 1 10,200 Sq. Feet 602 1ST ST. S.W.				I Individual				
	R LAND & IMPROVEMENTS	T	2	Residential	Taxable Total:	146,100	87,900	0	234,000
27900	2779FA 28 2 10,200 Sq. Feet 606 1ST ST. S.W.				I Individual				
	R LAND & IMPROVEMENTS	T	2	Residential	Taxable Total:	146,100	237,300	0	383,400
28200	2779FA 28 3 10,200 Sq. Feet 610 1ST ST. S.W.				I Individual				
	R LAND & IMPROVEMENTS	T	2	Residential	Taxable Total:	146,100	224,700	0	370,800
28300	2779FA 28 4 10,200 Sq. Feet 614 1ST ST. S.W.				I Individual				
	R LAND & IMPROVEMENTS	T	2	Residential	Taxable Total:	146,100	264,800	0	410,900
28400	2779FA 28 5 10,200 Sq. Feet 618 1ST ST. S.W.				I Individual				
	R LAND & IMPROVEMENTS	T	2	Residential	Taxable Total:	146,100	147,200	0	293,300
28500	2779FA 28 6 NE-8-20-2-5 10,200 Sq. Feet 622 1ST ST. S.W.				I Individual				
	R LAND & IMPROVEMENTS	T	2	Residential	Taxable Total:	146,100	243,000	0	389,100
28600	2779FA 28 7 10,200 Sq. Feet 626 1ST ST. S.W.				I Individual				
	R LAND & IMPROVEMENTS	T	2	Residential	Taxable Total:	146,100	180,400	0	326,500
28700	2391EC 1 NE-8-20-2-5 8,190 Sq. Feet 505 CENTRE AVE. WEST				I Individual				
	R LAND & IMPROVEMENTS	T	2	Residential	Taxable Total:	131,900	192,600	0	324,500
28800	2391EC Ptn.2 NE-8-20-2-5 6,250 Sq. Feet 501 CENTRE AVE. West				I Individual				
	R LAND & IMPROVEMENTS	T	2	Residential	Taxable Total:	106,100	173,500	0	279,600
28900	2391EC PTN. 2 NE-8-20-2-5 6,920 Sq. Feet 112 FORD ST. S.W.				I Individual				
	R LAND & IMPROVEMENTS	T	2	Residential	Taxable Total:	117,100	181,700	0	298,800
29000	2391EC PTN. 2 NE-8-20-2-5 6,330 Sq. Feet 114 FORD ST. S.W.				I Individual				
	R LAND & IMPROVEMENTS	T	2	Residential	Taxable Total:	107,400	160,900	0	268,300



## 2022 Assessment Roll for 2023 Taxation

Assessment Year: 2022  
Tax Year: 2023

Roll	Legal Address					Land	Impr.	Other	Total
29100	2391EC PTN. 2 NE-8-20-2-5 6,900 Sq. Feet 116 FORD ST. S.W.				I Individual				
	R LAND & IMPROVEMENTS	T	2	Residential	Taxable Total:	116,800	214,700	0	331,500
29200	2391EC PTN. 2 NE-8-20-2-5 6,920 Sq. Feet 504 1ST AVE. S.W.				I Individual				
	R LAND & IMPROVEMENTS	T	2	Residential	Taxable Total:	117,100	213,500	0	330,600
29300	2391EC 3 NE-8-20-2-5 8,080 Sq. Feet 204 FORD ST. S.W.				I Individual				
	R LAND & IMPROVEMENTS	T	2	Residential	Taxable Total:	130,600	183,000	0	313,600
29400	2391EC 4 NE-8-20-2-5 8,630 Sq. Feet 206 FORD ST. S.W.				I Individual				
	R LAND & IMPROVEMENTS	T	2	Residential	Taxable Total:	136,200	138,000	0	274,200
29500	2391EC 5 NE-8-20-2-5 8,630 Sq. Feet 212 FORD ST. S.W.				I Individual				
	R LAND & IMPROVEMENTS	T	2	Residential	Taxable Total:	136,200	137,700	0	273,900
29600	2391EC S50' 6 NE-8-20-2-5 7,500 Sq. Feet 213 FORD ST. S.W.				I Individual				
	R LAND & IMPROVEMENTS	T	2	Residential	Taxable Total:	124,100	125,400	0	249,500
29700	2391EC PTN. 6 NE-8-20-2-5 7,500 Sq. Feet 211 FORD ST. S.W.				I Individual				
	R LAND & IMPROVEMENTS	T	2	Residential	Taxable Total:	124,100	277,200	0	401,300
29800	2391EC 6 NE-8-20-2-5 7,500 Sq. Feet 209 FORD ST. S.W.				I Individual				
	R LAND & IMPROVEMENTS	T	2	Residential	Taxable Total:	124,100	187,300	0	311,400
29900	2391EC 7 NE-8-20-2-5 10,500 Sq. Feet 201 FORD ST. S.W.				I Individual				
	R LAND & IMPROVEMENTS	T	2	Residential	Taxable Total:	146,700	276,700	0	423,400
30000	2391EC 8 NE-8-20-2-5 15,750 Sq. Feet 119 FORD ST. S.W.				I Individual				
	R LAND & IMPROVEMENTS	T	2	Residential	Taxable Total:	150,600	200,000	0	350,600
30100	2391EC 9 NE-8-20-2-5 19,500 Sq. Feet 115 FORD ST. S.W.				I Individual				
	R LAND & IMPROVEMENTS	T	2	Residential	Taxable Total:	153,400	118,200	0	271,600



# 2022 Assessment Roll for 2023 Taxation

Assessment Year: 2022  
Tax Year: 2023

Roll	Legal Address					Land	Impr.	Other	Total
30200	2391EC 10 NE-8-20-2-5 6,250 Sq. Feet 105 FORD ST. S.W.				I Individual				
	R LAND & IMPROVEMENTS	T	2	Residential	Taxable Total:	106,100	74,300	0	180,400
30310	0110267 1 11 NE-8-20-2-5 3,125 Sq. Feet 104 5TH ST. S.W.				I Individual				
	R LAND & IMPROVEMENTS	T	2	Residential	Taxable Total:	68,800	190,600	0	259,400
30320	0110267 1 12 NE-8-20-2-5 3,125 Sq. Feet 108 5TH ST. S.W.				I Individual				
	R LAND & IMPROVEMENTS	T	2	Residential	Taxable Total:	65,800	201,100	0	266,900
30410	0110267 1 13 NE-8-20-2-5 3,125 Sq. Feet 112 5TH STREET S.W.				I Individual				
	R LAND & IMPROVEMENTS	T	2	Residential	Taxable Total:	59,800	201,000	0	260,800
30420	0110267 1 14 NE-8-20-2-5 3,125 Sq. Feet 116 5TH STREET S.W.				I Individual				
	R LAND & IMPROVEMENTS	T	2	Residential	Taxable Total:	59,800	224,700	0	284,500
30500	5378ED 1 1-4 NW-9-20-2-5 12,600 Sq. Feet 101 CENTRE AVENUE EAST				ESSO GAS AND FOOD STORE C Corporation				
	NR LAND & IMPROVEMENTS	T	3	Commercial	Taxable Total:	0	0	713,600	713,600
30600	5378ED 1 5-7 NW-9-20-2-5 9,000 Sq. Feet 109 CENTRE AVENUE EAST				ART GALLERY AND STUDIO C Corporation				
	NR LAND & IMPROVEMENTS	T	3	Commercial	Taxable Total:	0	0	281,400	281,400
30800	5378ED 1 9,10 NW-9-20-2-5 6,600 Sq. Feet 115 CENTRE AVENUE EAST				EAST OF CENTRE AVENUE STUDIO M Municipal				
	NR LAND	E	28	Municipal Reserve	Exempt Total:	134,600	0	0	134,600
30810	5378ED 1 8 3,000 Sq. Feet 115A Centre Avenue East				Town Parking Lot M Municipal				
	NR LAND	E	28	Municipal Reserve	Exempt Total:	73,800	0	0	73,800
31000	5378ED 1 11,12 NW-9-20-2-5 6,000 Sq. Feet 114 GOVERNMENT RD. S.				C Corporation				
	NR LAND & IMPROVEMENTS	T	3	Commercial		0	0	206,350	206,350
	R	T	6	Residential Multi Family		0	0	206,350	206,350
					Taxable Total:	0	0	412,700	412,700



# 2022 Assessment Roll for 2023 Taxation

Assessment Year: 2022  
Tax Year: 2023

Roll	Legal Address					Land	Impr.	Other	Total
31100	5378ED 1 13 NW-9-20-2-5 3,000 Sq. Feet 116 GOVERNMENT RD. S.				I Individual				
	R LAND & IMPROVEMENTS	T	2	Residential	Taxable Total:	73,800	41,200	0	115,000
31200	5378ED 1 14, 15 NW-9-20-2-5 6,000 Sq. Feet 120 GOVERNMENT RD. S.				I Individual				
	R LAND & IMPROVEMENTS	T	2	Residential	Taxable Total:	102,000	158,600	0	260,600
31300	5378ED 1 16-18 NW-9-20-2-5 9,000 Sq. Feet 122 GOVERNMENT RD. S.				GRIFFITHS MEMORIAL CENTRE M Municipal				
	NR LAND & IMPROVEMENTS	E	29	Non Profit	Exempt Total:	0	0	425,700	425,700
31500	5378ED 1 19 NW-9-20-2-5 3,000 Sq. Feet 128 GOVERNMENT RD. S.				Bakery/Food Service C Corporation				
	NR LAND & IMPROVEMENTS	T	3	Commercial	Taxable Total:	0	0	138,100	138,100
31600	5378ED 1 20 3,000 Sq. Feet 130 GOVERNMENT RD. S.				WONDERS COFFEE SHOP & GIFTS C Corporation				
	NR LAND & IMPROVEMENTS	T	3	Commercial	Taxable Total:	0	0	203,100	203,100
31700	5378ED 1 21 3,000 Sq. Feet 132 GOVERNMENT RD. S.				TUMBLEWEED MERCANTILE GIFTWARE C Corporation				
	R LAND & IMPROVEMENTS	T	2	Residential		0	0	156,000	156,000
	NR	T	3	Commercial		0	0	156,000	156,000
					Taxable Total:	0	0	312,000	312,000
31800	5378ED 1 22, 23 6,000 Sq. Feet 206 GOVERNMENT RD. S.				I Individual				
	NR LAND & IMPROVEMENTS	T	3	Commercial	Taxable Total:	103,800	14,900	0	118,700
31820	5378ED 1 24-29 NW-9-20-2-5 18,000 Sq. Feet 208 GOVERNMENT ROAD SOUTH				I Individual				
	NR LAND & IMPROVEMENTS	T	3	Commercial	Taxable Total:	0	0	234,000	234,000
31900	5378ED 1 30 4,800 Sq. Feet 212 Government Road S.				I Individual				
	NR LAND	T	3	Commercial	Taxable Total:	95,100	0	0	95,100
32000	5378ED 1 31 4,800 Sq. Feet 218 GOVERNMENT RD. S.				I Individual				
	R LAND & IMPROVEMENTS	T	2	Residential	Taxable Total:	84,200	101,100	0	185,300



# 2022 Assessment Roll for 2023 Taxation

Assessment Year: 2022  
Tax Year: 2023

Roll	Legal Address					Land	Impr.	Other	Total
32100	5378ED 1 32 6,000 Sq. Feet 220 GOVERNMENT RD. S.				I Individual				
	R LAND	T	1	Residential Vacant	Taxable Total:	102,000	0	0	102,000
32200	5378ED 1 33 6,540 Sq. Feet 222 GOVERNMENT RD. S.				I Individual				
	R LAND & IMPROVEMENTS	T	2	Residential	Taxable Total:	110,900	99,800	0	210,700
32300	5378ED 1 34 NW-9-20-2-5 6,540 Sq. Feet 225 1ST ST. S.E.				I Individual				
	R LAND & IMPROVEMENTS	T	2	Residential	Taxable Total:	110,900	94,500	0	205,400
32400	5378ED 1 35 NW-9-20-2-5 4,800 Sq. Feet 221 1ST STREET S.E.				I Individual				
	R LAND & IMPROVEMENTS	T	2	Residential		68,470	164,600	0	233,070
	NR	T	3	Commercial		26,630	64,800	0	91,430
					Taxable Total:	95,100	229,400	0	324,500
32500	5378ED 1 36-38 19,800 Sq. Feet 217 1ST STREET S.E.				PROPANE AND SCHOOL BUS STORAGE YARD M Municipal				
	NR LAND & IMPROVEMENTS	E	28	Municipal Reserve	Exempt Total:	153,400	37,900	0	191,300
32700	0712802 1 47 NW-9-20-2-5 8,405 Sq. Feet 209 1ST Street S.E.				Diamond Valley Mini Storage C Corporation				
	NR LAND & IMPROVEMENTS	T	3	Commercial	Taxable Total:	0	0	208,700	208,700
32800	0712802 1 48 NW-9-20-2-5 9,600 Sq. Feet 205 1ST Street S.E.				Fenced Parking Area for Tire Shop I Individual				
	NR LAND & IMPROVEMENTS	T	3	Commercial	Taxable Total:	130,200	11,400	0	141,600
32900	5378ED 1 42 NW-9-20-2-5 6,000 Sq. Feet 127 1ST ST. S.E.				OK TIRE & AUTO SERVICE I Individual				
	NR LAND & IMPROVEMENTS	T	3	Commercial	Taxable Total:	0	0	285,500	285,500
33000	5378ED 1 43 6,000 Sq. Feet 119 1ST ST. S.E.				I Individual				
	R LAND & IMPROVEMENTS	T	2	Residential	Taxable Total:	102,000	92,000	0	194,000
33100	5378ED 1 44 6,000 Sq. Feet 115 1ST street S.E.				I Individual				
	NR LAND & IMPROVEMENTS	T	3	Commercial	Taxable Total:	103,800	36,200	0	140,000



# 2022 Assessment Roll for 2023 Taxation

Assessment Year: 2022  
Tax Year: 2023

Roll	Legal Address					Land	Impr.	Other	Total
33200	5378ED 1 45 6,000 Sq. Feet 113 1ST STREET S.E.				I Individual				
	NR LAND & IMPROVEMENTS	T	3	Commercial	Taxable Total:	103,800	32,200	0	136,000
33300	5378ED 1 46 6,000 Sq. Feet 111 1ST ST. S.E.				C Corporation				
	NR LAND & IMPROVEMENTS	T	3	Commercial	Taxable Total:	102,000	43,000	0	145,000
33400	7588JK B 31,799 Sq. Feet 226 1ST ST. S.E.				TOWN SHOP & YARD M Municipal				
	NR LAND & IMPROVEMENTS	E	28	Municipal Reserve	Exempt Total:	168,000	404,500	0	572,500
33500	7588JK A 1970 6.70 Acres 122 1ST ST. S.E.				MOBILE HOME PARK PHASE 1&GARAGE/SERVICES I Individual				
	R LAND & IMPROVEMENTS	T	2	Residential	Taxable Total:	690,500	293,900	0	984,400
33800	5378ED 3 5 6,000 Sq. Feet				M Municipal				
	NR LAND	E	28	Municipal Reserve	Exempt Total:	96,900	0	0	96,900
33810	5378ED 3 6 6,000 Sq. Feet				M Municipal				
	NR LAND	E	28	Municipal Reserve	Exempt Total:	96,900	0	0	96,900
33820	5378ED 3 8 6,000 Sq. Feet				M Municipal				
	NR LAND	E	28	Municipal Reserve	Exempt Total:	96,900	0	0	96,900
33830	5378ED 3 9 6,000 Sq. Feet				M Municipal				
	NR LAND	E	28	Municipal Reserve	Exempt Total:	96,900	0	0	96,900
33840	5378ED 3 16 6,000 Sq. Feet				M Municipal				
	NR LAND	E	28	Municipal Reserve	Exempt Total:	96,900	0	0	96,900
33850	5378ED 3 17 6,000 Sq. Feet				M Municipal				
	NR LAND	E	28	Municipal Reserve	Exempt Total:	96,900	0	0	96,900
33900	5378ED 3 10-12 NW-9-20-2-5 17,160 Sq. Feet 343 CENTRE AVENUE EAST				I Individual				
	R LAND & IMPROVEMENTS	T	2	Residential	Taxable Total:	151,700	310,600	0	462,300



## 2022 Assessment Roll for 2023 Taxation

Assessment Year: 2022  
Tax Year: 2023

Roll	Legal Address					Land	Impr.	Other	Total
34000	5378ED 3 13-15 NW-9-20-2-5 16,320 Sq. Feet 103 3rd. STREET S.E.				I Individual				
	R LAND & IMPROVEMENTS	T	2	Residential	Taxable Total:	202,500	324,500	0	527,000
34100	5378ED 3 18 6,000 Sq. Feet				M Municipal				
	NR LAND	E	28	Municipal Reserve	Exempt Total:	67,800	0	0	67,800
34110	5378ED 3 19 6,000 Sq. Feet				M Municipal				
	NR LAND	E	28	Municipal Reserve	Exempt Total:	67,800	0	0	67,800
34300	5378ED 4 1 6,000 Sq. Feet 107 2ND AVE. S.E.				I Individual				
	R LAND & IMPROVEMENTS	T	2	Residential	Taxable Total:	102,000	175,800	0	277,800
34400	5378ED 4 2 6,000 Sq. Feet 306 GOVERNMENT RD. S.				1902 CHURCH NOW COMMERCIAL OFFICE SPACE C Corporation				
	NR LAND & IMPROVEMENTS	T	3	Commercial	Taxable Total:	0	0	154,600	154,600
34500	5378ED 4 3, 4 10,800 Sq. Feet 314 GOVERNMENT RD. S.				I Individual				
	R LAND & IMPROVEMENTS	T	2	Residential	Taxable Total:	147,000	138,700	0	285,700
34600	5378ED 4 5 6,000 Sq. Feet 318 GOVERNMENT RD. S.				I Individual				
	R LAND & IMPROVEMENTS	T	2	Residential	Taxable Total:	102,000	76,600	0	178,600
34800	5378ED 4 6-8 NW-9-20-2-5 18,000 Sq. Feet 325 GOVERNMENT RD. S.				COWBOY TRAIL APARTMENTS & MOTEL C Corporation				
	R LAND & IMPROVEMENTS	T	2	Residential		0	0	80,100	80,100
	NR	T	3	Commercial		0	0	299,000	299,000
					Taxable Total:	0	0	379,100	379,100
34900	5378ED 4 9 NW-9-20-2-5 6,000 Sq. Feet 400 GOVERNMENT ROAD SOUTH				PARKING LOT FOR CATHOLIC CHURCH C Corporation				
	NR LAND	E	22	Religious	Exempt Total:	102,000	0	0	102,000
35000	5378ED 4 10 NW-9-20-2-5 6,000 Sq. Feet 400 GOVERNMENT ROAD SOUTH				SAINT MICHAEL'S CATHOLIC CHURCH C Corporation				
	NR LAND & IMPROVEMENTS	E	22	Religious	Exempt Total:	103,800	334,600	0	438,400





## 2022 Assessment Roll for 2023 Taxation

Assessment Year: 2022  
Tax Year: 2023

Roll	Legal Address					Land	Impr.	Other	Total
35100	5378ED 4 11 NW-9-20-2-5 6,000 Sq. Feet 402 GOVERNMENT RD. S.				Saint Michael's Catholic Church Parking I Individual				
	NR LAND	E	22	Religious	Exempt Total:	102,000	0	0	102,000
35200	5378ED 4 12 6,000 Sq. Feet 410 GOVERNMENT RD. S.				I Individual				
	R LAND & IMPROVEMENTS	T	2	Residential	Taxable Total:	102,000	179,900	0	281,900
35300	5378ED 4 13 6,000 Sq. Feet 414 GOVERNMENT RD S				I Individual				
	R LAND & IMPROVEMENTS	T	2	Residential	Taxable Total:	102,000	76,500	0	178,500
35400	5378ED 4 14,15 12,000 Sq. Feet 418 GOVERNMENT RD. S.				I Individual				
	R LAND & IMPROVEMENTS	T	2	Residential	Taxable Total:	147,900	70,600	0	218,500
35500	5378ED 4 16 5,990 Sq. Feet 421 1ST ST. S.E.				I Individual				
	R LAND & IMPROVEMENTS	T	2	Residential	Taxable Total:	101,800	117,100	0	218,900
35600	5378ED 4 17 6,500 Sq. Feet 417 1ST ST. S.E.				I Individual				
	R LAND & IMPROVEMENTS	T	2	Residential	Taxable Total:	110,200	225,900	0	336,100
35700	5378ED 4 18 6,000 Sq. Feet 415 1st Street SE				I Individual				
	R LAND & IMPROVEMENTS	T	2	Residential	Taxable Total:	102,000	335,600	0	437,600
35800	5378ED 4 19 6,000 Sq. Feet 413 1ST ST. S.E.				I Individual				
	R LAND & IMPROVEMENTS	T	2	Residential	Taxable Total:	102,000	218,700	0	320,700
35900	5378ED 4 20 6,000 Sq. Feet 403 1ST ST. S.E.				I Individual				
	R LAND & IMPROVEMENTS	T	2	Residential	Taxable Total:	102,000	173,700	0	275,700
36000	5378ED 4 21 NW-9-20-2-5 6,000 Sq. Feet 401 1ST ST. S.E.				I Individual				
	R LAND & IMPROVEMENTS	T	2	Residential	Taxable Total:	102,000	233,400	0	335,400
36100	5378ED 4 22 NW-9-20-2-5 6,000 Sq. Feet 333 1ST ST. S.E.				I Individual				
	R LAND & IMPROVEMENTS	T	2	Residential	Taxable Total:	102,000	86,300	0	188,300



# 2022 Assessment Roll for 2023 Taxation

Assessment Year: 2022  
Tax Year: 2023

Roll	Legal Address					Land	Impr.	Other	Total
36200	5378ED 4 23 NW-9-20-2-5 6,000 Sq. Feet 329 1ST ST. S.E.				I Individual				
	R LAND & IMPROVEMENTS	T	2	Residential	Taxable Total:	102,000	152,700	0	254,700
36300	5378ED 4 24 NW-9-20-2-5 6,000 Sq. Feet 325 1ST ST. S.E.				I Individual				
	R LAND & IMPROVEMENTS	T	2	Residential	Taxable Total:	102,000	61,900	0	163,900
36400	5378ED 4 25 NW-9-20-2-5 6,000 Sq. Feet 321 1ST ST. S.E.				I Individual				
	R LAND & IMPROVEMENTS	T	2	Residential	Taxable Total:	102,000	132,400	0	234,400
36500	5378ED 4 26 NW-9-20-2-5 6,000 Sq. Feet 317 1ST ST. S.E.				I Individual				
	R LAND & IMPROVEMENTS	T	2	Residential	Taxable Total:	102,000	165,300	0	267,300
36600	5378ED 4 27 NW-9-20-2-5 6,000 Sq. Feet 313 1ST ST. S.E.				I Individual				
	R LAND & IMPROVEMENTS	T	6	Residential Multi Family	Taxable Total:	102,000	294,100	0	396,100
36700	5378ED 4 28 NW-9-20-2-5 4,800 Sq. Feet 309 1ST ST. S.E.				I Individual				
	R LAND & IMPROVEMENTS	T	2	Residential	Taxable Total:	84,200	116,900	0	201,100
36800	5378ED 4 29 NW-9-20-2-5 6,000 Sq. Feet 305 1ST ST. S.E.				I Individual				
	R LAND & IMPROVEMENTS	T	2	Residential	Taxable Total:	102,000	206,700	0	308,700
36900	5378ED 4 30 NW-9-20-2-5 6,000 Sq. Feet 301 1ST ST. S.E.				I Individual				
	R LAND & IMPROVEMENTS	T	2	Residential	Taxable Total:	102,000	106,500	0	208,500
37000	5533EF 5 1-3 18,000 Sq. Feet 502 GOVERNMENT RD. S.				I Individual				
	R LAND & IMPROVEMENTS	T	2	Residential	Taxable Total:	152,300	203,800	0	356,100
37100	5533EF 5 4-5 NW-9-20-2-5 12,000 Sq. Feet 518 GOVERNMENT RD. S.				I Individual				
	R LAND & IMPROVEMENTS	T	2	Residential	Taxable Total:	147,900	208,900	0	356,800
37200	0614630 5 19 NW-9-20-2-5 11,400 Sq. Feet 522 GOVERNMENT RD. S.				I Individual				
	R LAND & IMPROVEMENTS	T	2	Residential	Taxable Total:	154,800	204,900	0	359,700



## 2022 Assessment Roll for 2023 Taxation

Assessment Year: 2022  
Tax Year: 2023

Roll	Legal Address					Land	Impr.	Other	Total
37300	0614630 5 20 NW-9-20-2-5 6,458 Sq. Feet 526 GOVERNMENT ROAD S.				I Individual				
	R LAND & IMPROVEMENTS	T	2	Residential	Taxable Total:	109,500	316,400	0	425,900
37400	5533EF 5 9 NW-9-20-2-5 6,000 Sq. Feet 530 GOVERNMENT RD. S.				I Individual				
	R LAND & IMPROVEMENTS	T	2	Residential	Taxable Total:	102,000	154,000	0	256,000
37500	5533EF 5 10 NW-9-20-2-5 6,000 Sq. Feet 533 1ST ST. S.E.				Corner Lot South Frontage I Individual				
	R LAND & IMPROVEMENTS	T	2	Residential	Taxable Total:	102,000	213,700	0	315,700
37600	5533EF 5 11 NW-9-20-2-5 6,000 Sq. Feet 529 1ST ST. S.E.				I Individual				
	R LAND & IMPROVEMENTS	T	2	Residential	Taxable Total:	102,000	253,800	0	355,800
37700	5533EF 5 12 NW-9-20-2-5 6,000 Sq. Feet 525 1ST ST. S.E.				I Individual				
	R LAND & IMPROVEMENTS	T	2	Residential	Taxable Total:	102,000	189,800	0	291,800
37800	5533EF 5 13 NW-9-20-2-5 6,000 Sq. Feet 521 1ST ST. S.E.				I Individual				
	R LAND & IMPROVEMENTS	T	2	Residential	Taxable Total:	102,000	269,100	0	371,100
37900	5533EF 5 14 NW-9-20-2-5 6,000 Sq. Feet 517 1ST ST. S.E.				I Individual				
	R LAND & IMPROVEMENTS	T	2	Residential	Taxable Total:	102,000	149,000	0	251,000
38000	5533EF 5 15 NW-9-20-2-5 6,000 Sq. Feet 513 1st. St. SE				I Individual				
	R LAND	T	1	Residential Vacant	Taxable Total:	102,000	0	0	102,000
38100	5533EF 5 16 NW-9-20-2-5 6,000 Sq. Feet 509 1ST ST. S.E.				I Individual				
	R LAND & IMPROVEMENTS	T	2	Residential	Taxable Total:	102,000	96,700	0	198,700
38200	5533EF 5 17 NW-9-20-2-5 6,000 Sq. Feet 505 1ST ST. S.E.				I Individual				
	R LAND & IMPROVEMENTS	T	2	Residential	Taxable Total:	102,000	176,900	0	278,900
38300	5533EF 5 18 NW-9-20-2-5 6,000 Sq. Feet 501 1ST ST. S.E.				I Individual				
	R LAND & IMPROVEMENTS	T	2	Residential	Taxable Total:	102,000	75,100	0	177,100



## 2022 Assessment Roll for 2023 Taxation

Assessment Year: 2022  
Tax Year: 2023

Roll	Legal Address					Land	Impr.	Other	Total
38400	5533EF 6 1 NW-9-20-2-5 6,000 Sq. Feet 502 1ST ST. S.E.				I Individual				
	R LAND & IMPROVEMENTS	T	2	Residential	Taxable Total:	102,000	156,100	0	258,100
38500	5533EF 6 2 NW-9-20-2-5 6,000 Sq. Feet 506 1ST ST. S.E.				C Corporation				
	R LAND & IMPROVEMENTS	T	2	Residential	Taxable Total:	102,000	174,200	0	276,200
38600	5533EF 6 3 NW-9-20-2-5 6,000 Sq. Feet 510 1ST ST. S.E.				I Individual				
	R LAND & IMPROVEMENTS	T	2	Residential	Taxable Total:	102,000	137,000	0	239,000
38700	5533EF 6 4 NW-9-20-2-5 6,000 Sq. Feet 514 1ST ST. S.E.				I Individual				
	R LAND & IMPROVEMENTS	T	2	Residential	Taxable Total:	102,000	187,800	0	289,800
38800	5533EF 6 5 NW-9-20-2-5 6,000 Sq. Feet 518 1ST ST. S.E.				I Individual				
	R LAND & IMPROVEMENTS	T	2	Residential	Taxable Total:	102,000	194,100	0	296,100
38900	5533EF 6 6 NW-9-20-2-5 6,000 Sq. Feet 522 1ST ST. S.E.				I Individual				
	R LAND & IMPROVEMENTS	T	2	Residential	Taxable Total:	102,000	154,300	0	256,300
39200	6383JK 7 1 NW-9-20-2-5 7,440 Sq. Feet 601 1ST ST. S.E.				I Individual				
	R LAND & IMPROVEMENTS	T	2	Residential	Taxable Total:	129,900	198,200	0	328,100
39300	6383JK 7 2 NW-9-20-2-5 9,000 Sq. Feet 603 1ST ST. S.E.				I Individual				
	R LAND & IMPROVEMENTS	T	2	Residential	Taxable Total:	145,800	201,100	0	346,900
39400	6383JK 7 R3 NW-9-20-2-5 6,600 Sq. Feet 605 1ST STREET S.E.				I Individual				
	R LAND & IMPROVEMENTS	T	2	Residential	Taxable Total:	135,500	414,100	0	549,600
39500	6383JK 7 N85' 4 NW-9-20-2-5 10,200 Sq. Feet 607 1ST ST. S.E.				I Individual				
	R LAND & IMPROVEMENTS	T	2	Residential	Taxable Total:	153,700	278,800	0	432,500
39600	6383JK 7 S98' 4 NW-9-20-2-5 13,560 Sq. Feet 609 1ST ST. S.E.				I Individual				
	R LAND & IMPROVEMENTS	T	2	Residential	Taxable Total:	156,900	175,700	0	332,600



## 2022 Assessment Roll for 2023 Taxation

Assessment Year: 2022  
Tax Year: 2023

Roll	Legal Address					Land	Impr.	Other	Total
39700	1610090 7 11MR NW-9-20-2-5 11,248 Sq. Feet 620 Government Road South				M Municipal				
	NR LAND	E	28	Municipal Reserve	Exempt Total:	155,100	0	0	155,100
39800	1610090 7 9 NW-9-20-2-5 10,816 Sq. Feet 610 GOVERNMENT RD. S.				I Individual				
	R LAND & IMPROVEMENTS	T	2	Residential	Taxable Total:	154,700	171,000	0	325,700
39850	1610090 7 10 NW-9-20-2-5 6,596 Sq. Feet 614 Government Road South				I Individual				
	R LAND & IMPROVEMENTS	T	2	Residential	Taxable Total:	117,800	286,400	0	404,200
39900	6383JK 7 7 NW-9-20-2-5 9,000 Sq. Feet 606 GOVERNMENT RD. S.				I Individual				
	R LAND & IMPROVEMENTS	T	2	Residential	Taxable Total:	145,800	168,600	0	314,400
40000	6383JK 7 8 NW-9-20-2-5 9,000 Sq. Feet 602 GOVERNMENT RD. S.				I Individual				
	R LAND & IMPROVEMENTS	T	2	Residential	Taxable Total:	145,800	124,900	0	270,700
40100	6383JK 8 1 NW-9-20-2-5 8,160 Sq. Feet 602 1ST ST. S.E.				I Individual				
	R LAND & IMPROVEMENTS	T	2	Residential	Taxable Total:	138,500	226,900	0	365,400
40200	6383JK 8 2 NW-9-20-2-5 8,160 Sq. Feet 606 1ST ST. S.E.				I Individual				
	R LAND & IMPROVEMENTS	T	2	Residential	Taxable Total:	138,500	182,400	0	320,900
40300	7710602 NW-9-20-2-5 2.76 Acres 600 1ST. STREET S.E.				WATER RESERVOIR SITE M Municipal				
	NR LAND & IMPROVEMENTS	E	28	Municipal Reserve	Exempt Total:	177,000	466,100	0	643,100
40400	6383JK 8 3 NW-9-20-2-5 8,160 Sq. Feet 610 1ST ST. S.E.				I Individual				
	R LAND & IMPROVEMENTS	T	2	Residential	Taxable Total:	138,500	186,200	0	324,700
40500	6383JK 8 4 NW-9-20-2-5 8,160 Sq. Feet 614 1ST ST. S.E.				I Individual				
	R LAND & IMPROVEMENTS	T	2	Residential	Taxable Total:	138,500	221,500	0	360,000
40700	5533EF 9 S37' 1 4,500 Sq. Feet 312 1ST ST. S.E.				I Individual				
	R LAND & IMPROVEMENTS	T	2	Residential	Taxable Total:	79,800	148,700	0	228,500



## 2022 Assessment Roll for 2023 Taxation

Assessment Year: 2022  
Tax Year: 2023


Roll	Legal Address					Land	Impr.	Other	Total
40800	5533EF 9 N37' 1 4,500 Sq. Feet 310 1ST ST. S.E.				I Individual				
	R LAND & IMPROVEMENTS	T	2	Residential	Taxable Total:	79,800	148,700	0	228,500
40900	5533EF 9 2,PTN3 9,600 Sq. Feet 316 1ST ST. S.E.				I Individual				
	R LAND & IMPROVEMENTS	T	2	Residential	Taxable Total:	142,300	73,000	0	215,300
41000	5533EF 9 PTN3,4 8,400 Sq. Feet 326 1ST ST. S.E.				I Individual				
	R LAND & IMPROVEMENTS	T	2	Residential	Taxable Total:	134,200	94,800	0	229,000
41100	5533EF 9 5 6,000 Sq. Feet 330 1ST ST. S.E.				I Individual				
	R LAND & IMPROVEMENTS	T	2	Residential	Taxable Total:	102,000	167,600	0	269,600
41200	5533EF 9 6,PTN7 9,000 Sq. Feet 402 1ST ST. S.E.				I Individual				
	R LAND & IMPROVEMENTS	T	2	Residential	Taxable Total:	131,600	95,400	0	227,000
41300	0012424 9 15 NW-9-20-2-5 4,500 Sq. Feet 406 1ST ST. S.E.				I Individual				
	R LAND & IMPROVEMENTS	T	6	Residential Multi Family	Taxable Total:	101,900	187,500	0	289,400
41350	0012424 9 16 NW-9-20-2-5 4,500 Sq. Feet 408 1ST ST. S.E.				I Individual				
	R LAND & IMPROVEMENTS	T	6	Residential Multi Family	Taxable Total:	101,900	184,200	0	286,100
41400	5533EF 9 9 6,000 Sq. Feet 412 1ST ST. S.E.				I Individual				
	R LAND & IMPROVEMENTS	T	2	Residential	Taxable Total:	102,000	194,300	0	296,300
41500	5533EF 9 10 6,000 Sq. Feet 414 1ST ST. S.E.				I Individual				
	R LAND & IMPROVEMENTS	T	2	Residential	Taxable Total:	102,000	57,300	0	159,300
41600	5533EF 9 11 NW-9-20-2-5 6,000 Sq. Feet 418 1ST ST. S.E.				I Individual				
	R LAND & IMPROVEMENTS	T	2	Residential	Taxable Total:	102,000	141,600	0	243,600
41700	5533EF 9 12 6,000 Sq. Feet 422 1ST ST. S.E.				I Individual				
	R LAND & IMPROVEMENTS	T	2	Residential	Taxable Total:	102,000	156,100	0	258,100



## 2022 Assessment Roll for 2023 Taxation

Assessment Year: 2022  
Tax Year: 2023

Roll	Legal Address					Land	Impr.	Other	Total
41800	9112384 2 2 NW-9-20-2-5 1.33 Acres 424 1ST AVENUE S.E.				I Individual				
	R LAND & IMPROVEMENTS	T	2	Residential	Taxable Total:	304,100	223,900	0	528,000
41900	2945HJ PTN8 NW-9-20-2-5 1.11 Acres 421 CENTRE AVENUE EAST				LARGE GARAGE WITH ROOMS OVER I Individual				
	R LAND & IMPROVEMENTS	T	2	Residential	Taxable Total:	288,300	215,700	0	504,000
42200	2945HJ 9 NW-9-20-2-5 35,284 Sq. Feet 425 CENTER AVENUE EAST				I Individual				
	R LAND & IMPROVEMENTS	T	2	Residential	Taxable Total:	266,600	102,400	0	369,000
42300	NW-9-20-2-5 3.43 Acres 501 Centre Avenue East				Wood King I Individual				
	NR LAND & IMPROVEMENTS	T	3	Commercial	Taxable Total:	682,800	45,900	0	728,700
42700	6234FF PTN.B 1.01 Acres 299 3RD ST. S.E.				I Individual				
	R LAND & IMPROVEMENTS	T	2	Residential	Taxable Total:	351,300	84,400	0	435,700
43100	5503EH 1 1 SE-17-20-2-5 5,500 Sq. Feet 126 2ND AVE. N.W.				I Individual				
	R LAND & IMPROVEMENTS	T	2	Residential	Taxable Total:	99,300	138,000	0	237,300
43200	5503EH 1 2 SE-17-20-2-5 5,000 Sq. Feet 120 2ND AVE. N.W.				I Individual				
	R LAND & IMPROVEMENTS	T	2	Residential	Taxable Total:	91,700	169,100	0	260,800
43300	5503EH 1 3 SE-17-20-2-5 5,000 Sq. Feet 118 2ND AVE. N.W.				I Individual				
	R LAND & IMPROVEMENTS	T	2	Residential	Taxable Total:	91,700	101,600	0	193,300
43400	5503EH 1 4 SE-17-20-2-5 5,000 Sq. Feet 114 2ND AVE. N.W.				I Individual				
	R LAND & IMPROVEMENTS	T	2	Residential	Taxable Total:	91,700	135,100	0	226,800
43500	5503EH 1 5 SE-17-20-2-5 5,000 Sq. Feet 110 2ND AVE. N.W.				I Individual				
	R LAND & IMPROVEMENTS	T	2	Residential	Taxable Total:	96,300	87,800	0	184,100
43600	5503EH 1 6 SE-17-20-2-5 5,000 Sq. Feet 106 2ND AVE. N.W.				I Individual				
	R LAND & IMPROVEMENTS	T	2	Residential	Taxable Total:	91,700	96,200	0	187,900



# 2022 Assessment Roll for 2023 Taxation

Assessment Year: 2022  
Tax Year: 2023

Roll	Legal Address					Land	Impr.	Other	Total
43700	5503EH 1 7 SE-17-20-2-5 5,500 Sq. Feet 102 2ND AVE. N.W.				I Individual				
	R LAND & IMPROVEMENTS	T	2	Residential	Taxable Total:	99,300	178,800	0	278,100
43800	8985FM 1 8 SE-17-20-2-5 5,500 Sq. Feet 103 2A AVE. N.W.				I Individual				
	R LAND & IMPROVEMENTS	T	2	Residential	Taxable Total:	120,400	231,000	0	351,400
43810	8985FM 1 9 SE-17-20-2-5 5,000 Sq. Feet 107 2A AVE. N.W.				I Individual				
	R LAND & IMPROVEMENTS	T	2	Residential	Taxable Total:	111,100	315,200	0	426,300
43820	8985FM 1 10 SE-17-20-2-5 5,000 Sq. Feet 111 2A AVE. N.W.				I Individual				
	R LAND & IMPROVEMENTS	T	2	Residential	Taxable Total:	122,300	271,400	0	393,700
43900	8985FM 1 11 SE-17-20-2-5 5,000 Sq. Feet 115 2A AVE. N.W.				I Individual				
	R LAND & IMPROVEMENTS	T	2	Residential	Taxable Total:	122,300	361,000	0	483,300
44000	8985FM 1 12, 13 SE-17-20-2-5 9,950 Sq. Feet 119 2A AVE. N.W.				I Individual				
	R LAND & IMPROVEMENTS	T	2	Residential	Taxable Total:	165,900	228,800	0	394,700
44100	5503EH 2 1 SE-17-20-2-5 5,500 Sq. Feet 125 2ND AVE. N.W.				I Individual				
	R LAND & IMPROVEMENTS	T	2	Residential	Taxable Total:	99,300	211,100	0	310,400
44200	5503EH 2 3 SE-17-20-2-5 5,000 Sq. Feet 121 2ND AVE. N.W.				I Individual				
	R LAND & IMPROVEMENTS	T	2	Residential	Taxable Total:	91,700	113,800	0	205,500
44300	5503EH 2 2 SE-17-20-2-5 5,000 Sq. Feet 123 2ND AVE. N.W.				I Individual				
	R LAND & IMPROVEMENTS	T	2	Residential	Taxable Total:	91,700	161,000	0	252,700
44400	5503EH 2 4 SE-17-20-2-5 5,000 Sq. Feet 113 2ND AVE. N.W.				I Individual				
	R LAND & IMPROVEMENTS	T	2	Residential	Taxable Total:	91,700	135,200	0	226,900
44500	5503EH 2 5 SE-17-20-2-5 5,000 Sq. Feet 109 2ND AVE. N.W.				I Individual				
	R LAND & IMPROVEMENTS	T	2	Residential	Taxable Total:	91,700	284,000	0	375,700





## 2022 Assessment Roll for 2023 Taxation

Assessment Year: 2022  
Tax Year: 2023

Roll	Legal Address					Land	Impr.	Other	Total
44600	5503EH 2 6 SE-17-20-2-5 5,000 Sq. Feet 105 2ND AVE. N.W.				I Individual				
	R LAND & IMPROVEMENTS	T	2	Residential	Taxable Total:	91,700	144,000	0	235,700
44700	5503EH 2 7 SE-17-20-2-5 5,500 Sq. Feet 101 2ND AVE. N.W.				I Individual				
	R LAND & IMPROVEMENTS	T	2	Residential	Taxable Total:	99,300	222,500	0	321,800
44800	5503EH 2 8 SE-17-20-2-5 5,500 Sq. Feet 102 1ST AVE. N.W.				I Individual				
	R LAND & IMPROVEMENTS	T	2	Residential	Taxable Total:	99,300	189,400	0	288,700
44900	5503EH 2 9 SE-17-20-2-5 5,000 Sq. Feet 106 1ST AVE. N.W.				I Individual				
	R LAND & IMPROVEMENTS	T	2	Residential	Taxable Total:	91,700	95,900	0	187,600
45100	5503EH 2 10 SE-17-20-2-5 5,000 Sq. Feet 110 1ST AVE. N.W.				I Individual				
	R LAND	T	1	Residential Vacant	Taxable Total:	91,700	0	0	91,700
45200	5503EH 2 E48'11 SE-17-20-2-5 4,800 Sq. Feet 114 1ST AVE. N.W.				I Individual				
	R LAND & IMPROVEMENTS	T	2	Residential	Taxable Total:	88,600	107,300	0	195,900
45300	5503EH 2 P11,12 SE-17-20-2-5 5,200 Sq. Feet 118 1ST AVE. N.W.				I Individual				
	R LAND & IMPROVEMENTS	T	2	Residential	Taxable Total:	94,800	70,000	0	164,800
45400	5503EH 3 1 SE-17-20-2-5 7,500 Sq. Feet 215 1ST AVE. N.W.				I Individual				
	R LAND & IMPROVEMENTS	T	2	Residential	Taxable Total:	130,700	137,000	0	267,700
45500	5503EH 2 13 SE-17-20-2-5 5,000 Sq. Feet 122 1ST AVE. N.W.				I Individual				
	R LAND & IMPROVEMENTS	T	2	Residential	Taxable Total:	91,700	175,200	0	266,900
45600	5503EH 2 14 5,500 Sq. Feet 126 1ST AVE. N.W.				I Individual				
	R LAND & IMPROVEMENTS	T	2	Residential	Taxable Total:	99,300	162,900	0	262,200
45700	5503EH 3 2 5,000 Sq. Feet 223 1ST. Avenue NW				I Individual				
	R LAND	T	1	Residential Vacant	Taxable Total:	91,700	0	0	91,700



## 2022 Assessment Roll for 2023 Taxation

Assessment Year: 2022  
Tax Year: 2023

Roll	Legal Address					Land	Impr.	Other	Total
45800	5503EH 3 3 5,000 Sq. Feet 219 1ST AVE. N.W.				I Individual				
	R LAND & IMPROVEMENTS	T	2	Residential	Taxable Total:	91,700	95,600	0	187,300
46100	5503EH 3 4-6 SE-17-20-2-5 15,000 Sq. Feet 201 1ST ST. N.W.				I Individual				
	R LAND & IMPROVEMENTS	T	2	Residential	Taxable Total:	158,000	57,900	0	215,900
46200	5503EH 3 7 5,000 Sq. Feet 201 1ST AVE. N.W.				I Individual				
	R LAND & IMPROVEMENTS	T	2	Residential	Taxable Total:	91,700	161,200	0	252,900
46300	5503EH 3 8-12 SW-16-20-2-5 12,500 Sq. Feet 202 CENTRE AVE. W.				DIAMOND VALLEY RESTURANT C Corporation				
	NR LAND & IMPROVEMENTS	T	3	Commercial	Taxable Total:	0	0	678,200	678,200
46500	5503EH 3 13,14 5,000 Sq. Feet 212 CENTRE AVENUE W.				BLACK DIAMOND GOSPEL CHAPEL M Municipal				
	NR LAND & IMPROVEMENTS	E	22	Religious	Exempt Total:	0	0	693,800	693,800
46510	5503EH 3 15 SW-16-20-2-5 2,500 Sq. Feet 212 Centre Avenue West				M Municipal				
	NR LAND	E	22	Religious	Exempt Total:	68,000	0	0	68,000
46520	5503EH 3 16 SW-16-20-2-5 2,500 Sq. Feet 212 Centre Avenue West				M Municipal				
	NR LAND	E	22	Religious	Exempt Total:	68,000	0	0	68,000
46530	5503EH 3 17 SW-16-20-2-5 2,500 Sq. Feet 212 Centre Avenue West				M Municipal				
	NR LAND	E	22	Religious	Exempt Total:	68,000	0	0	68,000
46600	5503EH 3 18-22 SW-16-20-2-5 12,500 Sq. Feet 220 CENTRE AVE. W.				C Corporation				
	NR LAND & IMPROVEMENTS	T	3	Commercial	Taxable Total:	0	0	1,018,200	1,018,200
46700	5503EH 4 1 SW-16-20-2-5 6,000 Sq. Feet 123 1ST AVE. N.W.				I Individual				
	R LAND & IMPROVEMENTS	T	2	Residential	Taxable Total:	107,400	131,200	0	238,600
46800	5503EH 4 2,PTN3 SW-16-20-2-5 9,000 Sq. Feet 119 1ST AVE. N.W.				I Individual				
	R LAND & IMPROVEMENTS	T	2	Residential	Taxable Total:	145,800	121,200	0	267,000



# 2022 Assessment Roll for 2023 Taxation

Assessment Year: 2022  
Tax Year: 2023

Roll	Legal Address					Land	Impr.	Other	Total
46900	5503EH 4 E30' 3 3,000 Sq. Feet 115 1ST AVE. N.W.				I Individual				
	R LAND & IMPROVEMENTS	T	2	Residential	Taxable Total:	85,500	62,100	0	147,600
47000	0213899 4 22 SE-17-20-2-5 7,486 Sq. Feet 111 1ST AVE. N.W.				I Individual				
	R LAND & IMPROVEMENTS	T	2	Residential	Taxable Total:	130,500	89,900	0	220,400
47100	0213899 4 23 SE-17-20-2-5 5,496 Sq. Feet 117 GOVERNMENT RD. N.				I Individual				
	R LAND & IMPROVEMENTS	T	2	Residential	Taxable Total:	99,300	118,500	0	217,800
47200	5503EH 4 7,8 5,000 Sq. Feet 115 GOVERNMENT RD. N.				I Individual				
	R LAND & IMPROVEMENTS	T	2	Residential	Taxable Total:	91,700	155,600	0	247,300
47400	5503EH 4 9 3,500 Sq. Feet 102 CENTRE AVE. W.				C Corporation				
	NR LAND & IMPROVEMENTS	T	3	Commercial	Taxable Total:	0	0	212,900	212,900
47500	5503EH 4 10 2,500 Sq. Feet 104 CENTRE AVE. W.				C Corporation				
	NR LAND & IMPROVEMENTS	T	3	Commercial	Taxable Total:	0	0	75,100	75,100
47600	5503EH 4 11 2,500 Sq. Feet				C Corporation				
	NR LAND	T	3	Commercial	Taxable Total:	68,000	0	0	68,000
47700	5503EH 4 12 2,480 Sq. Feet 108 CENTRE AVE. W.				I Individual				
	NR LAND & IMPROVEMENTS	T	3	Commercial	Taxable Total:	0	54,600	127,600	182,200
47900	5503EH 4 13 2,690 Sq. Feet 110 CENTRE AVE. W.				TERRA COTTA DUDES POTTERY GALLERY I Individual				
	NR LAND & IMPROVEMENTS	T	3	Commercial	Taxable Total:	0	0	231,900	231,900
48100	5503EH 4 14 2,500 Sq. Feet 112 CENTRE AVE. W.				FOOTHILLS SCHOOL DIVISION NO. # 38 I Individual				
	NR LAND & IMPROVEMENTS	T	3	Commercial	Taxable Total:	0	0	312,000	312,000
48200	5503EH 4 15 SE-17-20-2-5 2,500 Sq. Feet 114 CENTRE AVE. W.				DIAMOND OASIS SALON & DAY SPA C Corporation				
	NR LAND & IMPROVEMENTS	T	3	Commercial	Taxable Total:	0	0	165,500	165,500



# 2022 Assessment Roll for 2023 Taxation

Assessment Year: 2022  
Tax Year: 2023

Roll	Legal Address					Land	Impr.	Other	Total
48300	5503EH 4 16,17 SE-17-20-2-5 5,000 Sq. Feet 118 CENTRE AVENUE WEST				ALBERTA TREASURY BRANCHES C Corporation				
	NR LAND & IMPROVEMENTS	T	3	Commercial	Taxable Total:	0	0	556,700	556,700
48400	5503EH 4 18-20 SE-17-20-2-5 7,500 Sq. Feet 122 CENTRE AVE. W.				Pharmacy Store I Individual				
	R LAND & IMPROVEMENTS	T	2	Residential		0	202,900	0	202,900
	NR	T	3	Commercial		0	0	567,300	567,300
					Taxable Total:	0	202,900	567,300	770,200
48700	5503EH 4 21 4,850 Sq. Feet 126 CENTRE AVE. W.				SHEEP RIVER CENTRE C Corporation				
	NR LAND & IMPROVEMENTS	T	3	Commercial	Taxable Total:	0	0	720,300	720,300
48800	1811395 5 26 SW-16-20-2-5 11,000 Sq. Feet 116 GOVERNMENT RD. N.				CANDLE SHOP BUILDING C Corporation				
	NR LAND & IMPROVEMENTS	T	3	Commercial		0	148,400	350,950	499,350
	R	T	6	Residential Multi Family		0	148,400	350,950	499,350
					Taxable Total:	0	296,800	701,900	998,700
48900	5503EH 5 5 4,450 Sq. Feet 102 CENTRE AVE. E.				C Corporation				
	NR LAND & IMPROVEMENTS	T	3	Commercial		0	0	256,700	256,700
	R	T	6	Residential Multi Family		0	0	256,700	256,700
					Taxable Total:	0	0	513,400	513,400
49000	5503EH 5 6-8 11,000 Sq. Feet 106 CENTRE AVE. E.				C Corporation				
	NR LAND	T	3	Commercial	Taxable Total:	178,400	0	0	178,400
49100	5503EH 5 9-11 SW-16-20-2-5 7,500 Sq. Feet 110 CENTRE AVE. E.				ALL RITE TOWING C Corporation				
	NR LAND & IMPROVEMENTS	T	3	Commercial	Taxable Total:	0	0	185,500	185,500
49200	5503EH 5 12-19 22,300 Sq. Feet 124 CENTRE AVE. EAST				C Corporation				
	NR LAND	T	3	Commercial	Taxable Total:	245,200	0	0	245,200
49800	1013093 5 24 SW-16-20-2-5 3,550 Sq. Feet 134 CENTRE AVE. E.				C Corporation				
	NR LAND & IMPROVEMENTS	T	3	Commercial	Taxable Total:	0	0	279,200	279,200



# 2022 Assessment Roll for 2023 Taxation

Assessment Year: 2022  
Tax Year: 2023

Roll	Legal Address					Land	Impr.	Other	Total
49900	8411013 5 22A 6,200 Sq. Feet 105 1ST AVE. N.E.				I Individual				
	R LAND & IMPROVEMENTS	T	2	Residential	Taxable Total:	115,800	211,600	0	327,400
50000	8411013 5 21 A 9,200 Sq. Feet 101 1ST AVE. N.E.				I Individual				
	R LAND & IMPROVEMENTS	T	2	Residential	Taxable Total:	139,800	177,600	0	317,400
50100	8411013 5 22 B 6,200 Sq. Feet 103 1ST AVE. N.E.				I Individual				
	R LAND & IMPROVEMENTS	T	2	Residential	Taxable Total:	110,500	223,100	0	333,600
50200	1811395 5 25 SW-16-20-2-5 11,000 Sq. Feet 107 1ST AVE. N.E.				I Individual				
	R LAND & IMPROVEMENTS	T	2	Residential	Taxable Total:	147,100	96,400	0	243,500
50300	8985FM 6 1 8,870 Sq. Feet 132 1ST AVE. N.E.				I Individual				
	R LAND & IMPROVEMENTS	T	2	Residential	Taxable Total:	137,700	154,300	0	292,000
50400	8985FM 6 2 8,870 Sq. Feet 124 1ST AVE. N.E.				I Individual				
	R LAND & IMPROVEMENTS	T	2	Residential	Taxable Total:	137,700	167,800	0	305,500
50500	8985FM 6 3 8,870 Sq. Feet 118 1ST AVE. N.E.				I Individual				
	R LAND & IMPROVEMENTS	T	2	Residential	Taxable Total:	137,700	162,800	0	300,500
50600	8985FM 6 E 18. 5,900 Sq. Feet 106 1ST AVE. N.E.				I Individual				
	R LAND & IMPROVEMENTS	T	2	Residential	Taxable Total:	100,300	174,200	0	274,500
50700	8985FM 6 4,5 6,000 Sq. Feet 104 1ST AVE. N.E.				I Individual				
	R LAND & IMPROVEMENTS	T	2	Residential	Taxable Total:	102,000	178,600	0	280,600
50800	8985FM 6 6 8,870 Sq. Feet 120 GOVERNMENT RD. N.				I Individual				
	R LAND & IMPROVEMENTS	T	2	Residential	Taxable Total:	137,700	172,900	0	310,600
50900	8985FM 6 7 SW-16-20-2-5 8,870 Sq. Feet 111 2ND AVE. N.E.				I Individual				
	R LAND & IMPROVEMENTS	T	2	Residential	Taxable Total:	137,700	271,900	0	409,600



# 2022 Assessment Roll for 2023 Taxation

Assessment Year: 2022  
Tax Year: 2023

Roll	Legal Address					Land	Impr.	Other	Total
51000	8985FM 6 9 SW-16-20-2-5 8,870 Sq. Feet 127 2ND AVE. N.E.				I Individual				
	R LAND & IMPROVEMENTS	T	2	Residential	Taxable Total:	137,700	144,200	0	281,900
51100	8985FM 6 8 SW-16-20-2-5 8,870 Sq. Feet 119 2ND AVE. N.E.				I Individual				
	R LAND & IMPROVEMENTS	T	2	Residential	Taxable Total:	137,700	235,100	0	372,800
51200	8985FM 6 10 SW-16-20-2-5 8,850 Sq. Feet 135 2ND AVE. N.E.				I Individual				
	R LAND & IMPROVEMENTS	T	2	Residential	Taxable Total:	137,600	140,900	0	278,500
51400	8985FM 7 1 SW-16-20-2-5 8,870 Sq. Feet 132 2ND AVE. N.E.				I Individual				
	R LAND & IMPROVEMENTS	T	2	Residential	Taxable Total:	137,700	127,100	0	264,800
51500	8985FM 7 2 SW-16-20-2-5 8,870 Sq. Feet 124 2ND AVE. N.E.				I Individual				
	R LAND & IMPROVEMENTS	T	2	Residential	Taxable Total:	137,700	179,800	0	317,500
51600	8985FM 7 3 SW-16-20-2-5 8,870 Sq. Feet 118 2ND AVE. N.E.				I Individual				
	R LAND & IMPROVEMENTS	T	2	Residential	Taxable Total:	137,700	172,500	0	310,200
51700	8985FM 7 4 SW-16-20-2-5 8,870 Sq. Feet 108 2ND AVE. N.E.				I Individual				
	R LAND & IMPROVEMENTS	T	2	Residential	Taxable Total:	137,700	138,600	0	276,300
51800	8985FM 7 5 SW-16-20-2-5 8,870 Sq. Feet 102 2ND AVE. N.E.				I Individual				
	R LAND & IMPROVEMENTS	T	2	Residential	Taxable Total:	137,700	170,000	0	307,700
51900	8985FM 8 1 & 2 SE-17-20-2-5 7,300 Sq. Feet 202 1ST AVE. N.W.				I Individual				
	R LAND & IMPROVEMENTS	T	2	Residential	Taxable Total:	128,300	150,200	0	278,500
52000	8985FM 8 3 NE-17-20-2-5 9,700 Sq. Feet 210 1ST. AVE. N.W.				I Individual				
	R LAND	T	1	Residential Vacant	Taxable Total:	120,300	0	0	120,300
52100	8985FM 8 4 SE-17-20-2-5 7,650 Sq. Feet 215A 1ST ST. N.W.				I Individual				
	R LAND & IMPROVEMENTS	T	2	Residential	Taxable Total:	119,200	9,700	0	128,900



## 2022 Assessment Roll for 2023 Taxation

Assessment Year: 2022  
Tax Year: 2023

Roll	Legal Address					Land	Impr.	Other	Total
52110	8985FM 8 5 SE-17-20-2-5 9,350 Sq. Feet 215 1ST STREET NORTH WEST				I Individual				
	R LAND & IMPROVEMENTS	T	2	Residential	Taxable Total:	148,100	105,400	0	253,500
52200	8985FM 8 6,PTN7 SE-17-20-2-5 13,260 Sq. Feet 223 1ST ST. N.W.				I Individual				
	R LAND & IMPROVEMENTS	T	2	Residential	Taxable Total:	156,600	147,400	0	304,000
52300	8985FM 8 PTN7,8 SE-17-20-2-5 18,360 Sq. Feet 227 1ST ST. N.W.				I Individual				
	R LAND & IMPROVEMENTS	T	2	Residential	Taxable Total:	160,600	207,200	0	367,800
52400	8985FM 8 9 SE-17-20-2-5 9,534 Sq. Feet 218 2ND ST. N.W.				I Individual				
	R LAND & IMPROVEMENTS	T	2	Residential	Taxable Total:	149,300	271,100	0	420,400
52500	8985FM 8 10 SE-17-20-2-5 8,500 Sq. Feet 216 2ND ST. N.W.				I Individual				
	R LAND & IMPROVEMENTS	T	2	Residential	Taxable Total:	142,500	214,300	0	356,800
52600	8985FM 8 11 SE-17-20-2-5 8,500 Sq. Feet 214 2ND ST. N.W.				I Individual				
	R LAND & IMPROVEMENTS	T	2	Residential	Taxable Total:	142,500	194,500	0	337,000
52700	8985FM 8 12 SE-17-20-2-5 8,500 Sq. Feet 212 2ND ST. N.W.				I Individual				
	R LAND & IMPROVEMENTS	T	2	Residential	Taxable Total:	142,500	160,100	0	302,600
52800	8985FM 8 13 SE-17-20-2-5 8,500 Sq. Feet 210 2ND ST. N.W.				I Individual				
	R LAND & IMPROVEMENTS	T	2	Residential	Taxable Total:	142,500	213,200	0	355,700
52900	8985FM 8 14 SE-17-20-2-5 8,500 Sq. Feet 208 2ND ST. N.W.				I Individual				
	R LAND & IMPROVEMENTS	T	2	Residential	Taxable Total:	142,500	140,200	0	282,700
53000	8985FM 8 15 SE-17-20-2-5 8,500 Sq. Feet 206 2ND ST. N.W.				I Individual				
	R LAND & IMPROVEMENTS	T	2	Residential	Taxable Total:	142,500	180,200	0	322,700
53100	8985FM 8 16 SE-17-20-2-5 8,500 Sq. Feet 202 2ND ST. N.W.				I Individual				
	R LAND & IMPROVEMENTS	T	2	Residential	Taxable Total:	142,500	111,000	0	253,500



## 2022 Assessment Roll for 2023 Taxation

Assessment Year: 2022  
Tax Year: 2023

Roll	Legal Address					Land	Impr.	Other	Total
53200	8985FM 9 P1,P2 SE-17-20-2-5 7,200 Sq. Feet 302 1ST AVE. N.W.				I Individual				
	R LAND & IMPROVEMENTS	T	2	Residential	Taxable Total:	127,100	156,700	0	283,800
53300	8985FM 9 P1,P2 SE-17-20-2-5 10,000 Sq. Feet 310 1ST AVE. N.W.				I Individual				
	R LAND & IMPROVEMENTS	T	2	Residential	Taxable Total:	152,400	190,300	0	342,700
53400	8985FM 9 3-4 SE-17-20-2-5 17,200 Sq. Feet 201 2ND ST. N.W.				I Individual				
	R LAND & IMPROVEMENTS	T	2	Residential	Taxable Total:	159,700	202,400	0	362,100
53500	8985FM 9 5 SE-17-20-2-5 8,600 Sq. Feet 203 & 205 2ND ST. N.W.				I Individual				
	R LAND & IMPROVEMENTS	T	6	Residential Multi Family	Taxable Total:	178,900	415,400	0	594,300
53600	8985FM 9 6 SE-17-20-2-5 8,600 Sq. Feet 207 & 209 2ND ST. N.W.				I Individual				
	R LAND & IMPROVEMENTS	T	6	Residential Multi Family	Taxable Total:	178,900	423,900	0	602,800
53700	8985FM 9 7 SE-17-20-2-5 9,630 Sq. Feet 211 & 213 2ND ST. N.W.				I Individual				
	R LAND & IMPROVEMENTS	T	6	Residential Multi Family	Taxable Total:	187,400	415,400	0	602,800
53800	8985FM 9 8 SE-17-20-2-5 8,600 Sq. Feet 215 & 217 2ND ST. N.W.				I Individual				
	R LAND & IMPROVEMENTS	T	6	Residential Multi Family	Taxable Total:	178,900	425,200	0	604,100
53900	8985FM 9 9 SE-17-20-2-5 9,630 Sq. Feet 216 3RD ST. N.W.				I Individual				
	R LAND & IMPROVEMENTS	T	2	Residential	Taxable Total:	157,800	229,800	0	387,600
54000	8985FM 9 10 SE-17-20-2-5 8,600 Sq. Feet 214 3RD ST. N.W.				I Individual				
	R LAND & IMPROVEMENTS	T	2	Residential	Taxable Total:	150,700	274,100	0	424,800
54100	8985FM 9 11 SE-17-20-2-5 8,600 Sq. Feet 212 3RD ST. N.W.				I Individual				
	R LAND & IMPROVEMENTS	T	2	Residential	Taxable Total:	150,700	198,200	0	348,900
54200	8985FM 9 12 SE-17-20-2-5 8,600 Sq. Feet 210 3RD ST. N.W.				I Individual				
	R LAND & IMPROVEMENTS	T	2	Residential	Taxable Total:	150,700	253,900	0	404,600





## 2022 Assessment Roll for 2023 Taxation

Assessment Year: 2022  
Tax Year: 2023

Roll	Legal Address					Land	Impr.	Other	Total
54300	8985FM 9 13 SE-17-20-2-5 8,600 Sq. Feet 208 3RD ST. N.W.				I Individual				
	R LAND & IMPROVEMENTS	T	2	Residential	Taxable Total:	150,700	284,800	0	435,500
54400	8985FM 9 14 SE-17-20-2-5 8,600 Sq. Feet 206 3RD ST. N.W.				I Individual				
	R LAND & IMPROVEMENTS	T	2	Residential	Taxable Total:	150,700	210,700	0	361,400
54500	8985FM 9 15-16 SE-17-20-2-5 17,200 Sq. Feet 320 1ST AVE. N.W.				I Individual				
	R LAND & IMPROVEMENTS	T	2	Residential	Taxable Total:	168,200	170,900	0	339,100
54600	8985FM 10 1,PTN2 20,680 Sq. Feet 302 CENTRE AVE. W.				I Individual				
	R LAND & IMPROVEMENTS	T	2	Residential	Taxable Total:	162,400	221,200	0	383,600
54700	0013315 10 10 SE-17-20-2-5 10,696 Sq. Feet 308 CENTRE AVE. W.				I Individual				
	R LAND & IMPROVEMENTS	T	2	Residential	Taxable Total:	154,600	187,700	0	342,300
54750	0013315 10 9 SE-17-20-2-5 9,288 Sq. Feet 303 1ST AVE. N.W.				I Individual				
	R LAND & IMPROVEMENTS	T	2	Residential	Taxable Total:	147,700	223,300	0	371,000
54800	7610825 10 7 6,820 Sq. Feet 314 CENTRE AVE. W.				I Individual				
	R LAND & IMPROVEMENTS	T	2	Residential	Taxable Total:	121,600	83,300	0	204,900
54900	7610825 10 8 6,820 Sq. Feet 305 1ST AVE. N.W.				I Individual				
	R LAND & IMPROVEMENTS	T	2	Residential	Taxable Total:	121,600	153,200	0	274,800
55000	8985FM 10 P5,P6 11,250 Sq. Feet 104 3RD ST. N.W.				I Individual				
	R LAND & IMPROVEMENTS	T	2	Residential	Taxable Total:	155,100	242,900	0	398,000
55200	2893FT A SE-17-20-2-5 5.23 Acres 606 CENTRE AVE. W.				SHEEP RIVER FRONTAGE I Individual				
	NR LAND	E	28	Municipal Reserve	Exempt Total:	584,800	0	0	584,800
55300	Parcel C SE-17-20-2-5 9.20 Acres 301 3RD STREET N.W.				Vales Greenhouse S.E. of Sheep River C Corporation				
	R LAND & IMPROVEMENTS	T	2	Residential		424,300	144,000	0	568,300



# 2022 Assessment Roll for 2023 Taxation

Assessment Year: 2022  
Tax Year: 2023

Roll	Legal Address					Land	Impr.	Other	Total
	F	T	7	Farmland		500	0	0	500
					Taxable Total:	424,800	144,000	0	568,800
55400	0915773 1 4 SE-8-20-2-5 2.52 Acres 707 GOVERNMENT RD. S.				HIGH COUNTRY LODGE AND 2 STORAGE SHEDS C Corporation				
55410	R LAND & IMPROVEMENTS 0915773 1 3 SE-8-20-2-5 1.99 Acres 701,703 GOVERNMENT ROAD	E	27	Lodge Accommodation	Exempt Total:	389,700	5,775,400	0	6,165,100
					GLEN MEAD UNITS 1 AND 2 P Provincial				
55420	R LAND & IMPROVEMENTS 0915773 1 5 SE-8-20-2-5 1.37 Acres 707 GOVERNMENT ROAD SOUTH	E	27	Lodge Accommodation	Exempt Total:	351,600	2,478,900	0	2,830,500
					GLEN MEAD UNIT 3 P Provincial				
55430	R LAND & IMPROVEMENTS 0915773 1 6 SE-8-20-2-5 3.81 Acres 711 GOVERNMENT ROAD SOUTH	E	27	Lodge Accommodation	Exempt Total:	307,000	3,233,200	0	3,540,200
					GLEN MEAD SUBDIVISION - VACANT P Provincial				
55440	R LAND 0915773 1 7ER SE-8-20-2-5 1.94 Acres 705 GOVERNMENT ROAD SOUTH	E	27	Lodge Accommodation	Exempt Total:	482,600	0	0	482,600
					GLEN MEAD SUBDIVISION - VACANT M Municipal				
55500	NR LAND 8311033 3 10.43 Acres 717 Government Road South	E	28	Municipal Reserve	Exempt Total:	348,000	0	0	348,000
					OILFIELDS HOSPITAL C Corporation				
55700	NR LAND & IMPROVEMENTS 1910041 14 89MR SE-8-20-2-5 22,119 Sq. Feet Riverwood Estates Phase 4	E	26	Health Region	Exempt Total:	959,000	13,325,600	0	14,284,600
					South & East of the Sheep River M Municipal				
55900	NR LAND 7710857 1 1 6,350 Sq. Feet 211 4TH AVE. S.E.	E	28	Municipal Reserve	Exempt Total:	122,400	0	0	122,400
					I Individual				
56000	R LAND & IMPROVEMENTS 7710857 1 2 NW-9-20-2-5 6,350 Sq. Feet 215 4TH AVE. S.E.	T	2	Residential	Taxable Total:	119,400	202,500	0	321,900
					I Individual				
56100	R LAND & IMPROVEMENTS 7710857 1 3 6,570 Sq. Feet 219 4TH AVE. S.E.	T	2	Residential	Taxable Total:	119,400	155,900	0	275,300
					I Individual				
	R LAND & IMPROVEMENTS	T	2	Residential	Taxable Total:	123,400	198,600	0	322,000



# 2022 Assessment Roll for 2023 Taxation

Assessment Year: 2022  
Tax Year: 2023

Roll	Legal Address	Land	Impr.	Other	Total
56200	7710857 1 4 NW-9-20-2-5 7,320 Sq. Feet 1 PARKVIEW CRES.				
	R LAND & IMPROVEMENTS T 2 Residential				
	Taxable Total:	135,300	151,200	0	286,500
56300	7710857 1 5 NW-9-20-2-5 5,400 Sq. Feet 3 PARKVIEW CRES.				
	R LAND & IMPROVEMENTS T 2 Residential				
	Taxable Total:	102,800	153,300	0	256,100
56400	7710857 1 6 NW-9-20-2-5 5,400 Sq. Feet 5 PARKVIEW CRES.				
	R LAND & IMPROVEMENTS T 2 Residential				
	Taxable Total:	102,800	195,400	0	298,200
56500	7710857 1 7 NW-9-20-2-5 5,400 Sq. Feet 7 PARKVIEW CRES.				
	R LAND & IMPROVEMENTS T 2 Residential				
	Taxable Total:	102,800	167,400	0	270,200
56600	7710857 1 8 NW-9-20-2-5 5,400 Sq. Feet 9 PARKVIEW CRES.				
	R LAND & IMPROVEMENTS T 2 Residential				
	Taxable Total:	102,800	169,200	0	272,000
56700	7710857 1 9 NW-9-20-2-5 9,040 Sq. Feet 13 PARKVIEW CRES.				
	R LAND & IMPROVEMENTS T 2 Residential				
	Taxable Total:	153,700	198,800	0	352,500
56800	7710857 1 10 NW-9-20-2-5 6,570 Sq. Feet 17 PARKVIEW CRES.				
	R LAND & IMPROVEMENTS T 2 Residential				
	Taxable Total:	129,600	244,600	0	374,200
56900	7710857 1 11 NW-9-20-2-5 6,340 Sq. Feet 19 PARKVIEW CRES.				
	R LAND & IMPROVEMENTS T 2 Residential				
	Taxable Total:	119,200	224,800	0	344,000
57000	7710857 1 12 NW-9-20-2-5 5,400 Sq. Feet 9 PARKVIEW PLACE				
	R LAND & IMPROVEMENTS T 2 Residential				
	Taxable Total:	102,800	227,000	0	329,800
57100	7710857 1 13 NW-9-20-2-5 5,400 Sq. Feet 8 PARKVIEW PLACE				
	R LAND & IMPROVEMENTS T 2 Residential				
	Taxable Total:	102,800	161,700	0	264,500
57200	7710857 1 14 NW-9-20-2-5 9,150 Sq. Feet 7 PARKVIEW PLACE				
	R LAND & IMPROVEMENTS T 2 Residential				
	Taxable Total:	154,500	190,600	0	345,100



# 2022 Assessment Roll for 2023 Taxation

Assessment Year: 2022  
Tax Year: 2023

Roll	Legal Address					Land	Impr.	Other	Total
57300	7710857 1 15 NW-9-20-2-5 16,790 Sq. Feet 6 PARKVIEW PLACE				I Individual				
	R LAND & IMPROVEMENTS	T	2	Residential	Taxable Total:	167,900	291,200	0	459,100
57400	7710857 1 16 NW-9-20-2-5 13,350 Sq. Feet 5 PARKVIEW PLACE				I Individual				
	R LAND & IMPROVEMENTS	T	2	Residential	Taxable Total:	165,100	227,000	0	392,100
57500	7710857 1 17 NW-9-20-2-5 7,970 Sq. Feet 4 PARKVIEW PLACE 725574				I Individual				
	R LAND & IMPROVEMENTS	T	2	Residential	Taxable Total:	143,400	166,200	0	309,600
57600	7710857 1 18 NW-9-20-2-5 13,350 Sq. Feet 3 PARKVIEW PLACE				I Individual				
	R LAND & IMPROVEMENTS	T	2	Residential	Taxable Total:	165,100	173,300	0	338,400
57700	7710857 1 19 NW-9-20-2-5 10,870 Sq. Feet 2 PARKVIEW PLACE				I Individual				
	R LAND & IMPROVEMENTS	T	2	Residential	Taxable Total:	163,000	172,600	0	335,600
57800	7710857 1 20 NW-9-20-2-5 10,330 Sq. Feet 1 PARKVIEW PLACE				I Individual				
	R LAND & IMPROVEMENTS	T	2	Residential	Taxable Total:	162,600	239,600	0	402,200
57900	7710857 2 6 NW-9-20-2-5 8,610 Sq. Feet 22 PARKVIEW CRES.				I Individual				
	R LAND & IMPROVEMENTS	T	2	Residential	Taxable Total:	150,700	164,900	0	315,600
58000	7710857 2 7 NW-9-20-2-5 6,460 Sq. Feet 20 PARKVIEW CRES.				I Individual				
	R LAND & IMPROVEMENTS	T	2	Residential	Taxable Total:	121,400	156,300	0	277,700
58100	7710857 2 8 NW-9-20-2-5 6,780 Sq. Feet 18 PARKVIEW CRES.				I Individual				
	R LAND & IMPROVEMENTS	T	2	Residential	Taxable Total:	127,300	163,100	0	290,400
58200	7710857 2 9 NW-9-20-2-5 7,400 Sq. Feet 16 PARKVIEW CRES.				I Individual				
	R LAND & IMPROVEMENTS	T	2	Residential	Taxable Total:	129,400	190,000	0	319,400
58300	7710857 2 10 NW-9-20-2-5 8,500 Sq. Feet 14 PARKVIEW CRES.				I Individual				
	R LAND & IMPROVEMENTS	T	2	Residential	Taxable Total:	150,000	192,300	0	342,300



# 2022 Assessment Roll for 2023 Taxation

Assessment Year: 2022  
Tax Year: 2023

Roll	Legal Address	Land	Impr.	Other	Total
58400	7710857 2 11 NW-9-20-2-5 11,950 Sq. Feet 12 PARKVIEW CRES.				
		I Individual			
	R LAND & IMPROVEMENTS T 2 Residential	Taxable Total:	163,900	211,900	0 375,800
58500	7710857 2 12 NW-9-20-2-5 11,090 Sq. Feet 10 PARKVIEW CRES.				
		I Individual			
	R LAND & IMPROVEMENTS T 2 Residential	Taxable Total:	163,200	212,800	0 376,000
58600	7710857 2 13 NW-9-20-2-5 9,660 Sq. Feet 8 PARKVIEW CRES.				
		I Individual			
	R LAND & IMPROVEMENTS T 2 Residential	Taxable Total:	158,000	177,200	0 335,200
58700	7710857 2 14 NW-9-20-2-5 9,600 Sq. Feet 6 PARKVIEW CRES.				
		I Individual			
	R LAND & IMPROVEMENTS T 2 Residential	Taxable Total:	157,600	209,200	0 366,800
58800	7710857 2 15 NW-9-20-2-5 9,540 Sq. Feet 4 PARKVIEW CRES.				
		I Individual			
	R LAND & IMPROVEMENTS T 2 Residential	Taxable Total:	157,200	196,800	0 354,000
58900	7710857 2 16 NW-9-20-2-5 9,150 Sq. Feet 2 PARKVIEW CRES.				
		I Individual			
	R LAND & IMPROVEMENTS T 2 Residential	Taxable Total:	154,500	252,400	0 406,900
59000	7710857 2 R4 NW-9-20-2-5 1.16 Acres				
		M Municipal			
	NR LAND E 28 Municipal Reserve	Exempt Total:	291,900	0	0 291,900
59100	7710857 6 R5 1.66 Acres				
		M Municipal			
	NR LAND E 28 Municipal Reserve	Exempt Total:	327,900	0	0 327,900
59200	NW-9-20-2-5 28.18 Acres Ptn. of NW 9				
		I Individual			
	R LAND T 1 Residential Vacant	Taxable Total:	1,565,400	0	0 1,565,400
59300	8111593 1 1 NW-9-20-2-5 5,600 Sq. Feet 430 MAPLEWOOD DRIVE S.E.				
		I Individual			
	R LAND & IMPROVEMENTS T 2 Residential	Taxable Total:	100,900	165,600	0 266,500
59400	8111593 1 2 NW-9-20-2-5 5,500 Sq. Feet 101 MAPLEWOOD PLACE S.E.				
		I Individual			
	R LAND & IMPROVEMENTS T 2 Residential	Taxable Total:	99,300	184,100	0 283,400



## 2022 Assessment Roll for 2023 Taxation

Assessment Year: 2022  
Tax Year: 2023


Roll	Legal Address					Land	Impr.	Other	Total
59500	8111593 1 3 NW-9-20-2-5 5,500 Sq. Feet 103 MAPLEWOOD PLACE S.E.				I Individual				
	R LAND & IMPROVEMENTS	T	2	Residential	Taxable Total:	99,300	182,500	0	281,800
59600	8111593 1 4 NW-9-20-2-5 7,810 Sq. Feet 105 MAPLEWOOD PLACE S.E.				I Individual				
	R LAND & IMPROVEMENTS	T	2	Residential	Taxable Total:	134,300	178,200	0	312,500
59700	8111593 1 5 NW-9-20-2-5 7,000 Sq. Feet 107 MAPLEWOOD PLACE S.E.				I Individual				
	R LAND & IMPROVEMENTS	T	2	Residential	Taxable Total:	124,800	165,100	0	289,900
59800	8111593 1 6 NW-9-20-2-5 6,570 Sq. Feet 109 MAPLEWOOD PLACE S.E.				I Individual				
	R LAND & IMPROVEMENTS	T	2	Residential	Taxable Total:	117,300	159,700	0	277,000
59900	8111593 1 7 NW-9-20-2-5 7,100 Sq. Feet 111 MAPLEWOOD PLACE S.E.				I Individual				
	R LAND & IMPROVEMENTS	T	2	Residential	Taxable Total:	125,900	153,700	0	279,600
60000	8111593 1 8 NW-9-20-2-5 6,140 Sq. Feet 110 MAPLEWOOD PLACE S.E.				I Individual				
	R LAND & IMPROVEMENTS	T	2	Residential	Taxable Total:	109,900	180,300	0	290,200
60100	8111593 1 9 NW-9-20-2-5 5,810 Sq. Feet 108 MAPLEWOOD PLACE S.E.				I Individual				
	R LAND & IMPROVEMENTS	T	2	Residential	Taxable Total:	104,100	168,200	0	272,300
60200	8111593 1 10 NW-9-20-2-5 6,030 Sq. Feet 106 MAPLEWOOD PLACE S.E.				I Individual				
	R LAND & IMPROVEMENTS	T	2	Residential	Taxable Total:	108,000	176,600	0	284,600
60300	8111593 1 11 NW-9-20-2-5 6,490 Sq. Feet 104 MAPLEWOOD PLACE S.E.				I Individual				
	R LAND & IMPROVEMENTS	T	2	Residential	Taxable Total:	115,900	163,000	0	278,900
60400	8111593 1 12 NW-9-20-2-5 6,050 Sq. Feet 102 MAPLEWOOD PLACE S.E.				I Individual				
	R LAND & IMPROVEMENTS	T	2	Residential	Taxable Total:	108,300	175,900	0	284,200
60500	8111593 1 13 NW-9-20-2-5 6,050 Sq. Feet 100 MAPLEWOOD PLACE S.E.				I Individual				
	R LAND & IMPROVEMENTS	T	2	Residential	Taxable Total:	108,300	164,800	0	273,100



# 2022 Assessment Roll for 2023 Taxation

Assessment Year: 2022  
Tax Year: 2023

Roll	Legal Address	Land	Impr.	Other	Total
60600	8111593 1 14MR NW-9-20-2-5 6,940 Sq. Feet				
		M Municipal			
	NR LAND E 28 Municipal Reserve	Exempt Total:	86,600	0	0
60700	8310962 2 25 NW-9-20-2-5 7,150 Sq. Feet 429 MAPLEWOOD DRIVE S.E.	I Individual			
	R LAND & IMPROVEMENTS T 2 Residential	Taxable Total:	133,100	154,200	0
60800	8310962 2 26 NW-9-20-2-5 7,150 Sq. Feet 431 MAPLEWOOD DRIVE S.E.	I Individual			
	R LAND & IMPROVEMENTS T 2 Residential	Taxable Total:	133,100	161,400	0
60900	8310962 2 27 NW-9-20-2-5 7,410 Sq. Feet 433 MAPLEWOOD DRIVE S.E.	I Individual			
	R LAND & IMPROVEMENTS T 2 Residential	Taxable Total:	136,400	161,900	0
61000	8310962 2 28 NW-9-20-2-5 7,540 Sq. Feet 435 MAPLEWOOD DRIVE S.E.	I Individual			
	R LAND & IMPROVEMENTS T 2 Residential	Taxable Total:	138,000	154,200	0
61100	8310962 2 29 NW-9-20-2-5 7,800 Sq. Feet 437 MAPLEWOOD DRIVE S.E.	I Individual			
	R LAND & IMPROVEMENTS T 2 Residential	Taxable Total:	141,300	181,300	0
61200	8111593 2 MR 25 NW-9-20-2-5 2,600 Sq. Feet				
		M Municipal			
	NR LAND E 28 Municipal Reserve	Exempt Total:	34,700	0	0
61300	8111593 3 1 NW-9-20-2-5 6,050 Sq. Feet 515 MAPLEWOOD DRIVE S.E.	I Individual			
	R LAND & IMPROVEMENTS T 2 Residential	Taxable Total:	114,000	158,800	0
61400	8111593 3 2 NW-9-20-2-5 6,050 Sq. Feet 519 MAPLEWOOD DRIVE S.E.	I Individual			
	R LAND & IMPROVEMENTS T 2 Residential	Taxable Total:	114,000	178,300	0
61500	8111593 3 3 NW-9-20-2-5 6,050 Sq. Feet 523 MAPLEWOOD DRIVE S.E.	I Individual			
	R LAND & IMPROVEMENTS T 2 Residential	Taxable Total:	114,000	170,800	0
61600	8111593 3 4 NW-9-20-2-5 6,050 Sq. Feet 527 MAPLEWOOD DRIVE S.E.	I Individual			
	R LAND & IMPROVEMENTS T 2 Residential	Taxable Total:	114,000	159,400	0




## 2022 Assessment Roll for 2023 Taxation

Assessment Year: 2022  
Tax Year: 2023

Roll	Legal Address					Land	Impr.	Other	Total
61700	8111593 3 5 NW-9-20-2-5 6,050 Sq. Feet 531 MAPLEWOOD DRIVE S.E.				I Individual				
	R LAND & IMPROVEMENTS	T	2	Residential	Taxable Total:	114,000	113,100	0	227,100
61800	8111593 3 6 NW-9-20-2-5 5,490 Sq. Feet 601 MAPLEWOOD DRIVE S.E.				I Individual				
	R LAND & IMPROVEMENTS	T	2	Residential	Taxable Total:	104,300	158,300	0	262,600
61900	8111593 3 7 NW-9-20-2-5 7,210 Sq. Feet 605 MAPLEWOOD DRIVE S.E.				I Individual				
	R LAND & IMPROVEMENTS	T	2	Residential	Taxable Total:	133,900	195,300	0	329,200
62000	8111593 3 8 NW-9-20-2-5 7,320 Sq. Feet 609 MAPLEWOOD DRIVE S.E.				I Individual				
	R LAND & IMPROVEMENTS	T	2	Residential	Taxable Total:	135,300	155,000	0	290,300
62100	8111593 3 9 NW-9-20-2-5 6,300 Sq. Feet 613 MAPLEWOOD DRIVE S.E.				I Individual				
	R LAND & IMPROVEMENTS	T	2	Residential	Taxable Total:	118,500	163,900	0	282,400
62200	8111593 4 1 NW-9-20-2-5 7,000 Sq. Feet 502 MAPLEWOOD DRIVE S.E.				I Individual				
	R LAND & IMPROVEMENTS	T	2	Residential	Taxable Total:	151,100	164,600	0	315,700
62300	8111593 4 2 NW-9-20-2-5 6,140 Sq. Feet 506 MAPLEWOOD DRIVE S.E.				I Individual				
	R LAND & IMPROVEMENTS	T	2	Residential	Taxable Total:	133,100	162,600	0	295,700
62400	8111593 4 3 NW-9-20-2-5 5,940 Sq. Feet 510 MAPLEWOOD DRIVE S.E.				I Individual				
	R LAND & IMPROVEMENTS	T	2	Residential	Taxable Total:	128,900	202,200	0	331,100
62500	8111593 4 4 NW-9-20-2-5 5,940 Sq. Feet 514 MAPLEWOOD DRIVE S.E.				I Individual				
	R LAND & IMPROVEMENTS	T	2	Residential	Taxable Total:	128,900	223,700	0	352,600
62600	8111593 4 5 NW-9-20-2-5 5,940 Sq. Feet 518 MAPLEWOOD DRIVE S.E.				I Individual				
	R LAND & IMPROVEMENTS	T	2	Residential	Taxable Total:	128,900	187,000	0	315,900
62700	8111593 4 6 NW-9-20-2-5 5,940 Sq. Feet 522 MAPLEWOOD DRIVE S.E.				I Individual				
	R LAND & IMPROVEMENTS	T	2	Residential	Taxable Total:	128,900	194,700	0	323,600





# 2022 Assessment Roll for 2023 Taxation

Assessment Year: 2022  
Tax Year: 2023

Roll	Legal Address					Land	Impr.	Other	Total
62800	8111593 4 MR 7 4,792 Sq. Feet				M Municipal				
	NR LAND	E	28	Municipal Reserve	Exempt Total:	55,900	0	0	55,900
62900	8111593 5 MR 5 1.38 Acres				M Municipal				
	NR LAND	E	28	Municipal Reserve	Exempt Total:	153,200	0	0	153,200
63000	9210920 1 1 5,802 Sq. Feet 401 1ST AVE. N.W.				I Individual				
	R LAND & IMPROVEMENTS	T	2	Residential	Taxable Total:	126,000	150,900	0	276,900
63100	9210920 1 2 5,614 Sq. Feet 405 1ST AVE. N.W.				I Individual				
	R LAND & IMPROVEMENTS	T	2	Residential	Taxable Total:	122,500	197,600	0	320,100
63200	5503EH P SE-17-20-2-5 21.50 Acres 2nd Street NW				BLACK DIAMOND OFF LEASH DOG PARK M Municipal				
	NR LAND	E	28	Municipal Reserve	Exempt Total:	392,300	0	0	392,300
63300	9210920 1 3 5,614 Sq. Feet 409 1ST AVE. N.W.				I Individual				
	R LAND & IMPROVEMENTS	T	2	Residential	Taxable Total:	122,500	231,200	0	353,700
63400	9210920 1 4 5,614 Sq. Feet 413 1ST AVE. N.W.				I Individual				
	R LAND & IMPROVEMENTS	T	2	Residential	Taxable Total:	122,500	207,500	0	330,000
63500	9210920 1 5 5,614 Sq. Feet 417 1ST AVE. N.W.				I Individual				
	R LAND & IMPROVEMENTS	T	2	Residential	Taxable Total:	122,500	226,400	0	348,900
63600	9210920 1 6 5,614 Sq. Feet 421 1ST AVE. N.W.				I Individual				
	R LAND & IMPROVEMENTS	T	2	Residential	Taxable Total:	122,500	199,900	0	322,400
63700	9210920 1 7 5,614 Sq. Feet 425 1ST AVE. N.W.				I Individual				
	R LAND & IMPROVEMENTS	T	2	Residential	Taxable Total:	122,500	243,200	0	365,700
63800	9210920 1 8 5,662 Sq. Feet 429 1ST AVE. N.W.				I Individual				
	R LAND & IMPROVEMENTS	T	2	Residential	Taxable Total:	123,400	200,000	0	323,400



# 2022 Assessment Roll for 2023 Taxation

Assessment Year: 2022  
Tax Year: 2023

Roll	Legal Address					Land	Impr.	Other	Total
63900	9210920 1 9 17,434 Sq. Feet West of Strip Mall - Over Flow				C Corporation				
	NR LAND	T	3	Commercial	Taxable Total:	230,200	0	0	230,200
64000	9210920 1 10 SE-17-20-2-5 1.06 Acres 402 CENTRE AVENUE WEST				Diamond Centre C Corporation				
	NR LAND & IMPROVEMENTS	T	3	Commercial	Taxable Total:	0	0	1,565,300	1,565,300
64100	8010709 1 11 3,320 Sq. Feet 402 Centre Avenue West				Blvd. in front of the Mall I Individual				
	NR LAND	T	3	Commercial	Taxable Total:	15,500	0	0	15,500
64200	8010709 2 1 SE-17-20-2-5 5,500 Sq. Feet 402 2ND AVE. N.W.				I Individual				
	R LAND & IMPROVEMENTS	T	2	Residential	Taxable Total:	120,400	181,900	0	302,300
64300	8010709 2 2 SE-17-20-2-5 5,500 Sq. Feet 406 2ND AVE. N.W.				I Individual				
	R LAND & IMPROVEMENTS	T	2	Residential	Taxable Total:	120,400	184,800	0	305,200
64400	8010709 2 3 SE-17-20-2-5 5,500 Sq. Feet 410 2ND AVE. N.W.				I Individual				
	R LAND & IMPROVEMENTS	T	2	Residential	Taxable Total:	120,400	229,800	0	350,200
64500	8010709 2 4 SE-17-20-2-5 5,060 Sq. Feet 414 2ND AVE. N.W.				I Individual				
	R LAND & IMPROVEMENTS	T	2	Residential	Taxable Total:	112,300	231,700	0	344,000
64600	8010709 2 5 SE-17-20-2-5 4,640 Sq. Feet 418 2ND AVE. N.W.				I Individual				
	R LAND & IMPROVEMENTS	T	2	Residential	Taxable Total:	104,500	219,400	0	323,900
64700	8010709 2 6 SE-17-20-2-5 4,950 Sq. Feet 422 2ND AVE. N.W.				I Individual				
	R LAND & IMPROVEMENTS	T	2	Residential	Taxable Total:	110,200	189,700	0	299,900
64800	8010709 2 7 SE-17-20-2-5 6,890 Sq. Feet 426 2ND AVE. N.W.				I Individual				
	R LAND & IMPROVEMENTS	T	2	Residential	Taxable Total:	148,800	241,900	0	390,700
64900	8010709 2 8 SE-17-20-2-5 6,140 Sq. Feet 430 2ND AVE. N.W.				I Individual				
	R LAND & IMPROVEMENTS	T	2	Residential	Taxable Total:	139,700	269,700	0	409,400



# 2022 Assessment Roll for 2023 Taxation

Assessment Year: 2022  
Tax Year: 2023


Roll	Legal Address					Land	Impr.	Other	Total
65000	8010709 2 9 SE-17-20-2-5 9,150 Sq. Feet 425 2ND AVE. N.W.				I Individual				
	R LAND & IMPROVEMENTS	T	2	Residential	Taxable Total:	178,000	235,600	0	413,600
65100	8010709 2 10 SE-17-20-2-5 5,920 Sq. Feet 421 2ND AVE. N.W.				I Individual				
	R LAND & IMPROVEMENTS	T	2	Residential	Taxable Total:	128,500	267,400	0	395,900
65200	8010709 2 11 SE-17-20-2-5 6,380 Sq. Feet 417 2ND AVE. N.W.				I Individual				
	R LAND & IMPROVEMENTS	T	2	Residential	Taxable Total:	138,100	249,600	0	387,700
65300	8010709 2 12 SE-17-20-2-5 6,890 Sq. Feet 413 2ND AVE. N.W.				I Individual				
	R LAND & IMPROVEMENTS	T	2	Residential	Taxable Total:	148,800	192,700	0	341,500
65400	8010709 2 13 SE-17-20-2-5 6,875 Sq. Feet 409 2ND AVE. N.W.				I Individual				
	R LAND & IMPROVEMENTS	T	2	Residential	Taxable Total:	148,500	157,200	0	305,700
65500	8010709 2 14 SE-17-20-2-5 6,875 Sq. Feet 405 2ND AVE. N.W.				I Individual				
	R LAND & IMPROVEMENTS	T	2	Residential	Taxable Total:	148,500	246,600	0	395,100
65600	8010709 2 15 SE-17-20-2-5 7,130 Sq. Feet 401 2ND AVE. N.W.				I Individual				
	R LAND & IMPROVEMENTS	T	2	Residential	Taxable Total:	153,100	236,600	0	389,700
65700	8010709 2 16 NE-8-20-2-5 7,846 Sq. Feet 402 1ST AVENUE N.W.				I Individual				
	R LAND & IMPROVEMENTS	T	2	Residential	Taxable Total:	163,400	244,500	0	407,900
65800	8010709 2 17 NE-8-20-2-5 6,320 Sq. Feet 406 1ST AVENUE NW				I Individual				
	R LAND & IMPROVEMENTS	T	2	Residential	Taxable Total:	136,900	227,800	0	364,700
65900	8010709 2 18 NE-8-20-2-5 6,320 Sq. Feet 410 1ST AVENUE N.W.				I Individual				
	R LAND & IMPROVEMENTS	T	2	Residential	Taxable Total:	136,900	208,200	0	345,100
66000	8010709 2 19 NE-8-20-2-5 6,320 Sq. Feet 414 1ST AVENUE N.W.				I Individual				
	R LAND & IMPROVEMENTS	T	2	Residential	Taxable Total:	136,900	235,500	0	372,400



## 2022 Assessment Roll for 2023 Taxation

Assessment Year: 2022  
Tax Year: 2023

Roll	Legal Address					Land	Impr.	Other	Total
66100	8010709 2 20 NE-8-20-2-5 6,320 Sq. Feet 418 1ST. AVENUE N.W.				I Individual				
	R LAND & IMPROVEMENTS	T	2	Residential	Taxable Total:	136,900	211,300	0	348,200
66200	8010709 2 21 NE-8-20-2-5 6,320 Sq. Feet 422 1ST AVENUE N.W.				I Individual				
	R LAND & IMPROVEMENTS	T	2	Residential	Taxable Total:	136,900	224,500	0	361,400
66300	8010709 2 22 NE-8-20-2-5 6,320 Sq. Feet 426 1ST AVENUE N.W.				I Individual				
	R LAND & IMPROVEMENTS	T	2	Residential	Taxable Total:	136,900	248,800	0	385,700
66400	8010709 2 23 NE-8-20-2-5 7,209 Sq. Feet 430 1ST AVENUE N.W.				I Individual				
	R LAND & IMPROVEMENTS	T	2	Residential	Taxable Total:	154,200	190,700	0	344,900
66500	8010709 2 MR 24 SE-17-20-2-5 1,133 Sq. Feet 4A STREET NORTH WEST				STRIP OF LAND SOUTH OF CARWASH M Municipal				
	NR LAND	E	28	Municipal Reserve	Exempt Total:	15,100	0	0	15,100
66600	0011777 2 28 SE-17-20-2-5 29,621 Sq. Feet 401 4A STREET N.W.				CAR WASH / STORE / GAS STATION C Corporation				
	NR LAND & IMPROVEMENTS	T	3	Commercial	Taxable Total:	0	0	790,700	790,700
66650	0011777 2 29 SE-17-20-2-5 1.26 Acres 415 4A ST. N.W.				C Corporation				
	R LAND	T	1	Residential Vacant	Taxable Total:	373,800	0	0	373,800
66700	8010709 2 MR 26 SE-17-20-2-5 1.15 Acres 475 4A STREET NORTH WEST				WILRICH PLAYGROUND M Municipal				
	NR LAND	E	28	Municipal Reserve	Exempt Total:	291,200	0	0	291,200
66800	8010709 2 ER 27 27,225 Sq. Feet				M Municipal				
	NR LAND	E	28	Municipal Reserve	Exempt Total:	154,200	0	0	154,200
67000	2143FS 1 1 3.00 Acres 210 3RD AVENUE N.W.				I Individual				
	R LAND & IMPROVEMENTS	T	2	Residential	Taxable Total:	297,000	76,700	0	373,700
67100	2143FS 2 2 SE-17-20-2-5 2.00 Acres 150 3RD AVENUE N.W.				URBAN RESERVE FLOOD FRINGE PARKLAND M Municipal				
	NR LAND	E	28	Municipal Reserve	Exempt Total:	281,900	0	0	281,900



## 2022 Assessment Roll for 2023 Taxation

Assessment Year: 2022  
Tax Year: 2023

Roll	Legal Address	Land	Impr.	Other	Total
67200	2143FS 3 3 1.87 Acres 100 3RD AVENUE N.W.	I Individual			
	R LAND T 1 Residential Vacant	Taxable Total:	103,900	0	103,900
67300	SW-16-20-2-5 90.87 Acres	Lagoon Facility C Corporation			
	NR LAND & IMPROVEMENTS E 28 Municipal Reserve	Exempt Total:	612,900	170,400	783,300
67310	W -16-20-2-5 76.50 Acres	GRAZING LEASE BY LAGOON C Corporation			
	F LAND T 7 Farmland	Taxable Total:	7,000	0	7,000
67500	1758LK 52.88 Acres Lagoons	Salt & Sand Storage M Municipal			
	NR LAND E 28 Municipal Reserve	Exempt Total:	400,600	0	400,600
67600	8353HJ W1/2 6.25 Acres	LAGOON M Municipal			
	NR LAND E 28 Municipal Reserve	Exempt Total:	192,800	0	192,800
68200	GL46 4 2 22,651 Sq. Feet	SPECIAL FRANCHISE FEE IN LIEU OF ASSESS C Corporation			
	NR LAND T 3 Commercial	Taxable Total:	38,800	0	38,800
68500	8985FM 6 W59' 5 SW-16-20-2-5 5,900 Sq. Feet 102 1ST AVE. N.E.	I Individual			
	R LAND & IMPROVEMENTS T 2 Residential	Taxable Total:	100,300	172,400	272,700
68650	0813206 1 2 SE-8-20-2-5 37,461 Sq. Feet 6TH AVE. SW	WEST OF SENIOR'S LODGE/HOUSING M Municipal			
	NR LAND E 28 Municipal Reserve	Exempt Total:	94,600	0	94,600
71700	ROAD 40,946 Sq. Feet PTN. 4TH ST. S.W.	ROAD CLOSURE C Corporation			
	NR LAND E 25 School	Exempt Total:	189,400	0	189,400
71900	ROAD 21,280 Sq. Feet 4TH AVE. S.W.	C Corporation			
	NR LAND E 25 School	Exempt Total:	159,400	0	159,400
72000	ROAD 39,640 Sq. Feet 4TH AVE. S.W.	Road Closure C Corporation			
	NR LAND E 25 School	Exempt Total:	187,600	0	187,600



## 2022 Assessment Roll for 2023 Taxation

Assessment Year: 2022  
Tax Year: 2023


Roll	Legal Address					Land	Impr.	Other	Total
72100	ROAD 28,750 Sq. Feet 4TH AVE. S.W.				Road Closure C Corporation				
	NR LAND	E	25	School	Exempt Total:	172,800	0	0	172,800
72500	9110637 1 1 NW-9-20-2-5 1.63 Acres 430 1ST AVE. S.E.				I Individual				
	R LAND & IMPROVEMENTS	T	2	Residential	Taxable Total:	293,100	272,400	0	565,500
72600	9110637 1 2 NW-9-20-2-5 2.74 Acres 436 1ST AVENUE S.E.				I Individual				
	R LAND & IMPROVEMENTS	T	2	Residential	Taxable Total:	405,600	290,500	0	696,100
73300	9111951 9 13 6,460 Sq. Feet 304 1ST ST. S.E.				I Individual				
	R LAND & IMPROVEMENTS	T	2	Residential	Taxable Total:	109,500	200,400	0	309,900
73400	9111951 9 14 6,510 Sq. Feet 302 1ST ST. S.E.				I Individual				
	R LAND & IMPROVEMENTS	T	2	Residential	Taxable Total:	110,400	254,700	0	365,100
73500	5431ED A 2,150 Sq. Feet				M Municipal				
	NR LAND	E	28	Municipal Reserve	Exempt Total:	43,200	0	0	43,200
73900	9112384 2 1 NW-9-20-2-5 31,250 Sq. Feet 418 1ST. AVENUE South East				I Individual				
	R LAND & IMPROVEMENTS	T	2	Residential	Taxable Total:	260,000	249,300	0	509,300
74400	9212065 3 10 6,093 Sq. Feet 617 MAPLEWOOD DRIVE S.E.				I Individual				
	R LAND & IMPROVEMENTS	T	2	Residential	Taxable Total:	132,100	222,700	0	354,800
74500	9212065 3 11 6,060 Sq. Feet 621 MAPLEWOOD DRIVE S.E.				I Individual				
	R LAND & IMPROVEMENTS	T	2	Residential	Taxable Total:	131,400	251,100	0	382,500
74600	5378ED 3 7 6,000 Sq. Feet Public Service Lot				M Municipal				
	NR LAND	E	28	Municipal Reserve	Exempt Total:	67,800	0	0	67,800
74700	9212065 3 13 NE-8-20-2-5 6,781 Sq. Feet 629 MAPLEWOOD DRIVE S.E.				I Individual				
	R LAND & IMPROVEMENTS	T	2	Residential	Taxable Total:	146,500	307,100	0	453,600



## 2022 Assessment Roll for 2023 Taxation

Assessment Year: 2022  
Tax Year: 2023

Roll	Legal Address					Land	Impr.	Other	Total
74800	3306HW 2 NE-8-20-2-5 5,500 Sq. Feet 212 5TH ST. S.W.				South Half of Duplex I Individual				
	R LAND & IMPROVEMENTS	T	6	Residential Multi Family	Taxable Total:	94,400	177,000	0	271,400
75000	9212065 3 16 NE-8-20-2-5 6,179 Sq. Feet 525 MAPLEWOOD WAY S.E.				I Individual				
	R LAND & IMPROVEMENTS	T	2	Residential	Taxable Total:	133,900	254,700	0	388,600
75100	9212065 3 17 NE-8-20-2-5 5,942 Sq. Feet 529 MAPLEWOOD WAY S.E.				I Individual				
	R LAND & IMPROVEMENTS	T	2	Residential	Taxable Total:	128,900	201,600	0	330,500
75200	9212065 3 18 NE-8-20-2-5 6,233 Sq. Feet 533 MAPLEWOOD WAY S.E.				I Individual				
	R LAND & IMPROVEMENTS	T	2	Residential	Taxable Total:	135,000	241,100	0	376,100
75300	9212065 4 8 NE-8-20-2-5 8,278 Sq. Feet 501 MAPLEWOOD WAY S.E.				I Individual				
	R LAND & IMPROVEMENTS	T	2	Residential	Taxable Total:	169,600	218,600	0	388,200
75400	9212065 4 9 NE-8-20-2-5 7,879 Sq. Feet 505 MAPLEWOOD WAY S.E.				I Individual				
	R LAND & IMPROVEMENTS	T	2	Residential	Taxable Total:	163,800	235,800	0	399,600
75500	9212065 4 10 NE-8-20-2-5 8,870 Sq. Feet 509 MAPLEWOOD WAY S.E.				I Individual				
	R LAND & IMPROVEMENTS	T	2	Residential	Taxable Total:	175,700	259,200	0	434,900
75600	9212065 4 11 NE-8-20-2-5 6,125 Sq. Feet 634 MAPLEWOOD DRIVE S.E.				I Individual				
	R LAND & IMPROVEMENTS	T	2	Residential	Taxable Total:	132,800	213,500	0	346,300
75700	9212065 4 12 NE-8-20-2-5 6,426 Sq. Feet 630 MAPLEWOOD DRIVE S.E.				I Individual				
	R LAND & IMPROVEMENTS	T	2	Residential	Taxable Total:	139,100	216,500	0	355,600
75800	9212065 4 13 NE-8-20-2-5 6,566 Sq. Feet 626 MAPLEWOOD DRIVE S.E.				I Individual				
	R LAND & IMPROVEMENTS	T	2	Residential	Taxable Total:	142,000	212,900	0	354,900
75900	9212065 4 14 NE-8-20-2-5 6,577 Sq. Feet 622 MAPLEWOOD DRIVE S.E.				I Individual				
	R LAND & IMPROVEMENTS	T	2	Residential	Taxable Total:	142,300	211,100	0	353,400



## 2022 Assessment Roll for 2023 Taxation

Assessment Year: 2022  
Tax Year: 2023

Roll	Legal Address					Land	Impr.	Other	Total
76000	8811636 28 6 NE-8-20-2-5 19,550 Sq. Feet 615 GOVERNMENT RD. S.				I Individual				
	R LAND & IMPROVEMENTS	T	2	Residential	Taxable Total:	169,600	283,100	0	452,700
76100	9212065 5 1 MR NE-8-20-2-5 1,895 Sq. Feet				M Municipal				
	NR LAND	E	28	Municipal Reserve	Exempt Total:	48,500	0	0	48,500
76200	9212065 5 2 NE-8-20-2-5 6,157 Sq. Feet 502 MAPLEWOOD WAY S.E.				I Individual				
	R LAND & IMPROVEMENTS	T	2	Residential	Taxable Total:	133,400	250,600	0	384,000
76300	9212065 5 3 NE-8-20-2-5 6,954 Sq. Feet 506 MAPLEWOOD WAY S.E.				I Individual				
	R LAND & IMPROVEMENTS	T	2	Residential	Taxable Total:	150,200	185,600	0	335,800
76400	9212065 5 4 NE-8-20-2-5 6,534 Sq. Feet 510 MAPLEWOOD WAY S.E.				I Individual				
	R LAND & IMPROVEMENTS	T	2	Residential	Taxable Total:	141,400	221,600	0	363,000
76500	9212065 5 5 NE-8-20-2-5 6,157 Sq. Feet 514 MAPLEWOOD WAY S.E.				I Individual				
	R LAND & IMPROVEMENTS	T	2	Residential	Taxable Total:	133,400	227,600	0	361,000
76600	9212065 5 6 NW-9-20-2-5 6,254 Sq. Feet 518 MAPLEWOOD WAY S.E.				I Individual				
	R LAND & IMPROVEMENTS	T	2	Residential	Taxable Total:	135,500	274,700	0	410,200
76700	9212065 5 7 NW-9-20-2-5 6,459 Sq. Feet 522 MAPLEWOOD WAY S.E.				I Individual				
	R LAND & IMPROVEMENTS	T	2	Residential	Taxable Total:	139,800	224,000	0	363,800
76800	9212065 5 8 NW-9-20-2-5 6,512 Sq. Feet 526 MAPLEWOOD WAY S.E.				I Individual				
	R LAND & IMPROVEMENTS	T	2	Residential	Taxable Total:	140,900	271,100	0	412,000
76900	9212065 5 9 NW-9-20-2-5 6,114 Sq. Feet 530 MAPLEWOOD WAY S.E.				I Individual				
	R LAND & IMPROVEMENTS	T	2	Residential	Taxable Total:	132,500	288,200	0	420,700
77000	9212065 5 10 NW-9-20-2-5 6,760 Sq. Feet 534 MAPLEWOOD WAY S.E.				I Individual				
	R LAND & IMPROVEMENTS	T	2	Residential	Taxable Total:	146,100	242,900	0	389,000





# 2022 Assessment Roll for 2023 Taxation

Assessment Year: 2022  
Tax Year: 2023

Roll	Legal Address					Land	Impr.	Other	Total
77100	9212065 4 15 NW-9-20-2-5 6,480 Sq. Feet 618 MAPLEWOOD DRIVE S.E.				I Individual				
	R LAND & IMPROVEMENTS	T	2	Residential	Taxable Total:	140,200	269,600	0	409,800
77200	9010773 6 9 NW-9-20-2-5 6,000 Sq. Feet 526 1ST ST. S.E.				I Individual				
	R LAND & IMPROVEMENTS	T	2	Residential	Taxable Total:	102,000	198,200	0	300,200
77300	9010773 6 10 NW-9-20-2-5 10,870 Sq. Feet 530 1ST ST. S.E.				I Individual				
	R LAND & IMPROVEMENTS	T	2	Residential	Taxable Total:	147,000	176,600	0	323,600
77400	9212065 3 14 NW-9-20-2-5 8,170 Sq. Feet 633 MAPLEWOOD DRIVE S.E.				I Individual				
	R LAND & IMPROVEMENTS	T	2	Residential	Taxable Total:	168,000	220,200	0	388,200
77600	9012124 3 NW-9-20-2-5 11.12 Acres 625 2nd Avenue SE				I Individual				
	R LAND & IMPROVEMENTS	T	2	Residential	Taxable Total:	605,200	182,800	0	788,000
77800	9212065 3 12 6,168 Sq. Feet 625 MAPLEWOOD DRIVE S.E.				I Individual				
	R LAND	T	1	Residential Vacant	Taxable Total:	133,700	0	0	133,700
77900	9212065 3 15 6,179 Sq. Feet 521 MAPLEWOOD WAY S.E.				I Individual				
	R LAND & IMPROVEMENTS	T	2	Residential	Taxable Total:	133,900	251,300	0	385,200
83200	9310427 3 1 NW-9-20-2-5 1.69 Acres 403 FIRST AVENUE S.E.				EAST HILL - NO SERVICES I Individual				
	R LAND & IMPROVEMENTS	T	2	Residential	Taxable Total:	379,500	279,000	0	658,500
83300	9310427 3 2 NW-9-20-2-5 31,363 Sq. Feet 405 1ST AVENUE S.E.				I Individual				
	R LAND & IMPROVEMENTS	T	2	Residential	Taxable Total:	247,100	250,700	0	497,800
83800	9410746 10 10 10,314 Sq. Feet 102A 3RD ST. N.W.				I Individual				
	R LAND & IMPROVEMENTS	T	2	Residential	Taxable Total:	154,300	144,700	0	299,000
83900	9410746 10 9 5,939 Sq. Feet 102B 3RD ST. N.W.				I Individual				
	R LAND & IMPROVEMENTS	T	2	Residential	Taxable Total:	106,400	146,800	0	253,200



## 2022 Assessment Roll for 2023 Taxation

Assessment Year: 2022  
Tax Year: 2023

Roll	Legal Address					Land	Impr.	Other	Total
84000	9812496 7 NW-9-20-2-5 2.57 Acres 301 3RD STREET S.E.				I Individual				
	R LAND & IMPROVEMENTS	T	2	Residential	Taxable Total:	334,300	118,600	0	452,900
84400	7588JK A 1 NW-9-20-2-5 1 112 1ST ST. S.E.				I Individual				
	R IMPROVEMENTS	T	14	R & F -Mobile Homes	Taxable Total:	0	40,100	0	40,100
84500	7588JK A 2 NW-9-20-2-5 2 112 1ST ST. S.E.				I Individual				
	R IMPROVEMENTS	T	14	R & F -Mobile Homes	Taxable Total:	0	38,300	0	38,300
84600	7588JK A 3 NW-9-20-2-5 3 112 1ST ST. S.E.				I Individual				
	R IMPROVEMENTS	T	14	R & F -Mobile Homes	Taxable Total:	0	75,100	0	75,100
84700	7588JK A 4 NW-9-20-2-5 4 112 1ST ST. S.E.				I Individual				
	R IMPROVEMENTS	T	14	R & F -Mobile Homes	Taxable Total:	0	35,200	0	35,200
84800	7588JK A 5 NW-9-20-2-5 5 112 1ST ST. S.E.				I Individual				
	R IMPROVEMENTS	T	14	R & F -Mobile Homes	Taxable Total:	0	36,200	0	36,200
84900	7588JK A 6 NW-9-20-2-5 6 112 1ST ST. S.E.				I Individual				
	R IMPROVEMENTS	T	14	R & F -Mobile Homes	Taxable Total:	0	42,200	0	42,200
85000	7588JK A 7 NW-9-20-2-5 7 112 1ST ST. S.E.				1968 Safeway Mobile Trailer I Individual				
	R IMPROVEMENTS	T	14	R & F -Mobile Homes	Taxable Total:	0	37,200	0	37,200
85100	7588JK A 8 NW-9-20-2-5 8 112 1ST ST. S.E.				I Individual				
	R IMPROVEMENTS	T	14	R & F -Mobile Homes	Taxable Total:	0	32,400	0	32,400
85200	7588JK A 9 NW-9-20-2-5 9 112 1ST ST. S.E.				I Individual				
	R IMPROVEMENTS	T	14	R & F -Mobile Homes	Taxable Total:	0	132,000	0	132,000
85300	7588JK A 10 NW-9-20-2-5 10 112 1ST ST. S.E.				I Individual				
	R IMPROVEMENTS	T	14	R & F -Mobile Homes	Taxable Total:	0	38,900	0	38,900



## 2022 Assessment Roll for 2023 Taxation

Assessment Year: 2022  
Tax Year: 2023

Roll	Legal Address					Land	Impr.	Other	Total
85400	7588JK A 11 NW-9-20-2-5 11 112 1ST ST. S.E.				I Individual				
	R IMPROVEMENTS	T	14	R & F -Mobile Homes	Taxable Total:	0	39,300	0	39,300
85500	7588JK A 12 NW-9-20-2-5 12 112 1ST ST. S.E.				I Individual				
	R IMPROVEMENTS	T	14	R & F -Mobile Homes	Taxable Total:	0	82,200	0	82,200
85600	7588JK A 13 NW-9-20-2-5 13 112 1ST ST. S.E.				I Individual				
	R IMPROVEMENTS	T	14	R & F -Mobile Homes	Taxable Total:	0	51,900	0	51,900
85700	7588JK A 14 NW-9-20-2-5 14 112 1ST ST. S.E.				I Individual				
	R IMPROVEMENTS	T	14	R & F -Mobile Homes	Taxable Total:	0	33,800	0	33,800
85800	7588JK A 15 NW-9-20-2-5 15 112 1ST ST. S.E.				I Individual				
	R IMPROVEMENTS	T	14	R & F -Mobile Homes	Taxable Total:	0	33,800	0	33,800
85910	7588JK A 16 NW-9-20-2-5 16 112 1ST ST. S.E.				I Individual				
	R IMPROVEMENTS	T	14	R & F -Mobile Homes	Taxable Total:	0	30,500	0	30,500
86000	7588JK A 17 NW-9-20-2-5 17 112 1ST ST. S.E.				I Individual				
	R IMPROVEMENTS	T	14	R & F -Mobile Homes	Taxable Total:	0	69,100	0	69,100
86100	7588JK A 18 NW-9-20-2-5 18 112 1ST ST. S.E.				I Individual				
	R IMPROVEMENTS	T	14	R & F -Mobile Homes	Taxable Total:	0	70,700	0	70,700
86200	7588JK A 19 NW-9-20-2-5 19 112 1ST ST. S.E.				I Individual				
	R IMPROVEMENTS	T	14	R & F -Mobile Homes	Taxable Total:	0	37,100	0	37,100
86310	7588JK A 20 NW-9-20-2-5 20 112 1ST ST. S.E.				I Individual				
	R IMPROVEMENTS	T	14	R & F -Mobile Homes	Taxable Total:	0	102,100	0	102,100
86400	7588JK A 21 NW-9-20-2-5 21 112 1ST ST. S.E.				I Individual				
	R IMPROVEMENTS	T	14	R & F -Mobile Homes	Taxable Total:	0	54,700	0	54,700



## 2022 Assessment Roll for 2023 Taxation

Assessment Year: 2022  
Tax Year: 2023

Roll	Legal Address					Land	Impr.	Other	Total
86500	7588JK A 22 NW-9-20-2-5 22 112 1ST ST. S.E.				I Individual				
	R IMPROVEMENTS	T	14	R & F -Mobile Homes	Taxable Total:	0	94,300	0	94,300
86600	7588JK A 23 NW-9-20-2-5 23 112 1st ST. S.E.				I Individual				
	R IMPROVEMENTS	T	14	R & F -Mobile Homes	Taxable Total:	0	50,700	0	50,700
86700	7588JK A 24 NW-9-20-2-5 24 112 1ST ST. S.E.				I Individual				
	R IMPROVEMENTS	T	14	R & F -Mobile Homes	Taxable Total:	0	68,500	0	68,500
86800	7588JK A 25 NW-9-20-2-5 25 112 1ST ST. S.E.				I Individual				
	R IMPROVEMENTS	T	14	R & F -Mobile Homes	Taxable Total:	0	88,000	0	88,000
86900	7588JK A 26 NW-9-20-2-5 26 112 1ST ST. S.E.				I Individual				
	R IMPROVEMENTS	T	14	R & F -Mobile Homes	Taxable Total:	0	55,000	0	55,000
87000	7588JK A 27 NW-9-20-2-5 27 112 1ST ST. S.E.				I Individual				
	R IMPROVEMENTS	T	14	R & F -Mobile Homes	Taxable Total:	0	54,800	0	54,800
87100	7588JK A 28 NW-9-20-2-5 28 112 1ST ST. S.E.				I Individual				
	R IMPROVEMENTS	T	14	R & F -Mobile Homes	Taxable Total:	0	55,400	0	55,400
87200	7588JK A 29 NW-9-20-2-5 29 112 1ST ST. S.E.				I Individual				
	R IMPROVEMENTS	T	14	R & F -Mobile Homes	Taxable Total:	0	64,300	0	64,300
87300	7588JK A 30 NW-9-20-2-5 30 112 1ST ST. S.E.				I Individual				
	R IMPROVEMENTS	T	14	R & F -Mobile Homes	Taxable Total:	0	39,900	0	39,900
87400	7588JK A 31 NW-9-20-2-5 31 112 1ST ST. S.E.				I Individual				
	R IMPROVEMENTS	T	14	R & F -Mobile Homes	Taxable Total:	0	29,600	0	29,600
87500	7588JK A 32 NW-9-20-2-5 32 112 1ST ST. S.E.				I Individual				
	R IMPROVEMENTS	T	14	R & F -Mobile Homes	Taxable Total:	0	92,400	0	92,400



# 2022 Assessment Roll for 2023 Taxation

Assessment Year: 2022  
Tax Year: 2023

Roll	Legal Address					Land	Impr.	Other	Total
87600	7588JK A 33 NW-9-20-2-5 33 112 1ST ST. S.E.				I Individual				
	R IMPROVEMENTS	T	14	R & F -Mobile Homes	Taxable Total:	0	35,200	0	35,200
87700	7588JK A 34 NW-9-20-2-5 34 112 1ST ST. S.E.				I Individual				
	R IMPROVEMENTS	T	14	R & F -Mobile Homes	Taxable Total:	0	81,000	0	81,000
87800	7588JK A 35 NW-9-20-2-5 35 112 1ST ST. S.E.				I Individual				
	R IMPROVEMENTS	T	14	R & F -Mobile Homes	Taxable Total:	0	88,100	0	88,100
87900	7588JK A 36 NW-9-20-2-5 36 112 1ST ST. S.E.				I Individual				
	R IMPROVEMENTS	T	14	R & F -Mobile Homes	Taxable Total:	0	22,500	0	22,500
88000	7588JK A 37 NW-9-20-2-5 37 112 1ST ST. S.E.				I Individual				
	R IMPROVEMENTS	T	14	R & F -Mobile Homes	Taxable Total:	0	45,500	0	45,500
88100	7588JK A 38 NW-9-20-2-5 38 112 1ST ST. S.E.				I Individual				
	R IMPROVEMENTS	T	14	R & F -Mobile Homes	Taxable Total:	0	31,000	0	31,000
88200	7588JK A 39 NW-9-20-2-5 39 112 1ST ST. S.E.				I Individual				
	R IMPROVEMENTS	T	14	R & F -Mobile Homes	Taxable Total:	0	35,600	0	35,600
88300	7588JK A 40 NW-9-20-2-5 40 112 1ST ST. S.E.				I Individual				
	R IMPROVEMENTS	T	14	R & F -Mobile Homes	Taxable Total:	0	33,800	0	33,800
88400	7588JK A 41 NW-9-20-2-5 41 112 1ST ST. S.E.				I Individual				
	R IMPROVEMENTS	T	14	R & F -Mobile Homes	Taxable Total:	0	35,500	0	35,500
88500	7588JK A 42 NW-9-20-2-5 42 112 1ST ST. S.E.				I Individual				
	R IMPROVEMENTS	T	14	R & F -Mobile Homes	Taxable Total:	0	91,000	0	91,000
88600	7588JK A 43 NW-9-20-2-5 43 112 1ST ST. S.E.				I Individual				
	R IMPROVEMENTS	T	14	R & F -Mobile Homes	Taxable Total:	0	42,700	0	42,700



## 2022 Assessment Roll for 2023 Taxation

Assessment Year: 2022  
Tax Year: 2023

Roll	Legal Address					Land	Impr.	Other	Total
88700	7588JK A 44 NW-9-20-2-5 44 112 1ST ST. S.E.				I Individual				
	R IMPROVEMENTS	T	14	R & F -Mobile Homes	Taxable Total:	0	52,400	0	52,400
88800	7588JK A 45 NW-9-20-2-5 45 112 1ST ST. S.E.				I Individual				
	R IMPROVEMENTS	T	14	R & F -Mobile Homes	Taxable Total:	0	33,200	0	33,200
88900	7588JK A 46 NW-9-20-2-5 46 112 1ST ST. S.E.				I Individual				
	R IMPROVEMENTS	T	14	R & F -Mobile Homes	Taxable Total:	0	77,700	0	77,700
89000	7588JK A 47 NW-9-20-2-5 47 112 1ST ST. S.E.				I Individual				
	R IMPROVEMENTS	T	14	R & F -Mobile Homes	Taxable Total:	0	31,100	0	31,100
89250	7588JK A 50 NW-9-20-2-5 50 112 1ST ST. S.E.				I Individual				
	R IMPROVEMENTS	T	14	R & F -Mobile Homes	Taxable Total:	0	46,600	0	46,600
89300	7588JK A 51 NW-9-20-2-5 51 112 1ST ST. S.E.				I Individual				
	R IMPROVEMENTS	T	14	R & F -Mobile Homes	Taxable Total:	0	136,100	0	136,100
89400	7588JK A 52 NW-9-20-2-5 52 112 1ST ST. S.E.				I Individual				
	R IMPROVEMENTS	T	14	R & F -Mobile Homes	Taxable Total:	0	155,600	0	155,600
89600	7588JK A 54 NW-9-20-2-5 54 112 1ST ST. S.E.				I Individual				
	R IMPROVEMENTS	T	14	R & F -Mobile Homes	Taxable Total:	0	68,900	0	68,900
89700	7588JK A 55 NW-9-20-2-5 55 112 1ST ST. S.E.				I Individual				
	R IMPROVEMENTS	T	14	R & F -Mobile Homes	Taxable Total:	0	42,800	0	42,800
89800	7588JK A 56 NW-9-20-2-5 56 112 1ST ST. S.E.				I Individual				
	R IMPROVEMENTS	T	14	R & F -Mobile Homes	Taxable Total:	0	78,900	0	78,900
89950	7588JK A 49 NW-9-20-2-5 49 112 1ST ST. S.E.				I Individual				
	R IMPROVEMENTS	T	14	R & F -Mobile Homes	Taxable Total:	0	91,000	0	91,000



# 2022 Assessment Roll for 2023 Taxation

Assessment Year: 2022  
Tax Year: 2023

Roll	Legal Address					Land	Impr.	Other	Total
90000	7588JK A 48 NW-9-20-2-5 48 112 1ST ST. S.E.				I Individual				
	R IMPROVEMENTS	T	14	R & F -Mobile Homes	Taxable Total:	0	85,200	0	85,200
90100	9812496 5 1-27 NW-9-20-2-5 4.10 Acres 1-27 201-227 2ND AVE. S.E.				MOBILE HOME PARK PHASE TWO LAND I Individual				
	R LAND & IMPROVEMENTS	T	2	Residential	Taxable Total:	503,400	162,400	0	665,800
90110	9812496 5 1 NW-9-20-2-5 201 2ND AVE. S.E.				Site #1 I Individual				
	R IMPROVEMENTS	T	14	R & F -Mobile Homes	Taxable Total:	0	118,000	0	118,000
90120	9812496 5 2 NW-9-20-2-5 202 2ND AVE. S.E.				Site #2 I Individual				
	R IMPROVEMENTS	T	14	R & F -Mobile Homes	Taxable Total:	0	116,400	0	116,400
90130	9812496 5 3 NW-9-20-2-5 203 2ND AVE. S.E.				SITE #3 I Individual				
	R IMPROVEMENTS	T	14	R & F -Mobile Homes	Taxable Total:	0	89,500	0	89,500
90140	9812496 5 4 NW-9-20-2-5 204 2ND AVE. S.E.				Site #4 I Individual				
	R IMPROVEMENTS	T	14	R & F -Mobile Homes	Taxable Total:	0	83,300	0	83,300
90150	9812496 5 5 NW-9-20-2-5 205 2nd AVE. S.E.				Site #5 I Individual				
	R IMPROVEMENTS	T	14	R & F -Mobile Homes	Taxable Total:	0	118,600	0	118,600
90160	9812496 5 6 206 2ND AVE. S.E.				Unit #6 in Mobile Home Park I Individual				
	R IMPROVEMENTS	T	14	R & F -Mobile Homes	Taxable Total:	0	124,800	0	124,800
90170	9812496 5 7 NW-9-20-2-5 207 2ND AVE. S.E.				Site #7 I Individual				
	R IMPROVEMENTS	T	14	R & F -Mobile Homes	Taxable Total:	0	105,400	0	105,400
90180	9812496 5 17 NW-9-20-2-5 208 2ND AVE. S.E.				SITE # 8 I Individual				
	R IMPROVEMENTS	T	14	R & F -Mobile Homes	Taxable Total:	0	136,000	0	136,000
90190	9812496 5 9 NW-9-20-2-5 209 2ND AVE. S.E.				Site #9 I Individual				
	R IMPROVEMENTS	T	14	R & F -Mobile Homes	Taxable Total:	0	98,900	0	98,900



## 2022 Assessment Roll for 2023 Taxation

Assessment Year: 2022  
Tax Year: 2023

Roll	Legal Address					Land	Impr.	Other	Total
90200	9812496 5 10 NW-9-20-2-5 200 2ND AVE. S.E.				Site # 10 I Individual				
	R IMPROVEMENTS	T	14	R & F -Mobile Homes	Taxable Total:	0	117,000	0	117,000
90210	9812496 5 11 NW-9-20-2-5 211 2ND AVE. S.E.				Site #11 I Individual				
	R IMPROVEMENTS	T	14	R & F -Mobile Homes	Taxable Total:	0	109,800	0	109,800
90220	9812496 5 12 NW-9-20-2-5 212 2ND AVE. S.E.				Site #12 I Individual				
	R IMPROVEMENTS	T	14	R & F -Mobile Homes	Taxable Total:	0	144,600	0	144,600
90230	9812496 5 13 NW-9-20-2-5 213 2ND AVENUE S.E.				Site #13 I Individual				
	R IMPROVEMENTS	T	14	R & F -Mobile Homes	Taxable Total:	0	142,100	0	142,100
90240	9812496 5 14 NW-9-20-2-5 214 2ND AVE. S.E.				Site # 14 I Individual				
	R IMPROVEMENTS	T	14	R & F -Mobile Homes	Taxable Total:	0	124,200	0	124,200
90250	9812496 5 15 NW-9-20-2-5 215 2ND AVE. S.E.				Unit #15 Mobile Home Park I Individual				
	R IMPROVEMENTS	T	14	R & F -Mobile Homes	Taxable Total:	0	122,400	0	122,400
90260	9812496 5 16 NW-9-20-2-5 216 2ND AVE. S.E.				Site #16 I Individual				
	R IMPROVEMENTS	T	14	R & F -Mobile Homes	Taxable Total:	0	109,800	0	109,800
90270	9812496 5 17 NW-9-20-2-5 217 2ND AVE. S.E.				Site #17 I Individual				
	R IMPROVEMENTS	T	14	R & F -Mobile Homes	Taxable Total:	0	116,400	0	116,400
90280	9812496 5 18 NW-9-20-2-5 218 2ND AVE. S.E.				SITE #18 I Individual				
	R IMPROVEMENTS	T	14	R & F -Mobile Homes	Taxable Total:	0	122,900	0	122,900
90290	9812496 5 19 NW-9-20-2-5 219 2ND AVE. S.E.				Site # 19 I Individual				
	R IMPROVEMENTS	T	14	R & F -Mobile Homes	Taxable Total:	0	131,800	0	131,800
90300	9812496 5 20 NW-9-20-2-5 220 2ND AVE. S.E.				Site #20 I Individual				
	R IMPROVEMENTS	T	14	R & F -Mobile Homes	Taxable Total:	0	110,900	0	110,900





## 2022 Assessment Roll for 2023 Taxation

Assessment Year: 2022  
Tax Year: 2023

Roll	Legal Address					Land	Impr.	Other	Total
90310	9812496 5 21 NW-9-20-2-5 221 2ND AVE. S.E.				Site #21 I Individual				
	R IMPROVEMENTS	T	14	R & F -Mobile Homes	Taxable Total:	0	113,400	0	113,400
90320	9812496 5 22 NW-9-20-2-5 222 2ND AVE. S.E.				Site # 22 I Individual				
	R IMPROVEMENTS	T	14	R & F -Mobile Homes	Taxable Total:	0	124,600	0	124,600
90330	9812496 5 23 NW-9-20-2-5 223 2ND AVE. S.E.				Site #23 I Individual				
	R IMPROVEMENTS	T	14	R & F -Mobile Homes	Taxable Total:	0	118,100	0	118,100
90340	9812496 5 24 NW-9-20-2-5 224 2ND AVE. S.E.				Site # 24 I Individual				
	R IMPROVEMENTS	T	14	R & F -Mobile Homes	Taxable Total:	0	144,300	0	144,300
90350	9812496 5 25 NW-9-20-2-5 225 2ND AVE. S.E.				Site #25 I Individual				
	R IMPROVEMENTS	T	14	R & F -Mobile Homes	Taxable Total:	0	147,900	0	147,900
90360	9812496 5 26 NW-9-20-2-5 226 2ND AVE. S.E.				Site #26 Mobile Home Park I Individual				
	R IMPROVEMENTS	T	14	R & F -Mobile Homes	Taxable Total:	0	109,800	0	109,800
90370	9812496 5 27 NW-9-20-2-5 227 2ND AVENUE S.E.				SITE # 27 I Individual				
	R IMPROVEMENTS	T	14	R & F -Mobile Homes	Taxable Total:	0	38,400	0	38,400
91000	9812319 1 1 NW-9-20-2-5 6,332 Sq. Feet 402 GARNET CLOSE S.E.				I Individual				
	R LAND & IMPROVEMENTS	T	2	Residential	Taxable Total:	137,100	276,400	0	413,500
91100	9812319 1 2 NW-9-20-2-5 6,807 Sq. Feet 406 GARNET CLOSE S.E.				I Individual				
	R LAND & IMPROVEMENTS	T	2	Residential	Taxable Total:	147,100	251,300	0	398,400
91200	9812319 1 3 NW-9-20-2-5 7,077 Sq. Feet 410 GARNET CLOSE S.E.				I Individual				
	R LAND & IMPROVEMENTS	T	2	Residential	Taxable Total:	152,300	257,600	0	409,900
91300	9812319 1 4 NW-9-20-2-5 6,942 Sq. Feet 414 GARNET CLOSE S.E.				I Individual				
	R LAND & IMPROVEMENTS	T	2	Residential	Taxable Total:	149,900	330,400	0	480,300



## 2022 Assessment Roll for 2023 Taxation

Assessment Year: 2022  
Tax Year: 2023


Roll	Legal Address					Land	Impr.	Other	Total
91400	9812319 1 5 NW-9-20-2-5 6,359 Sq. Feet 418 GARNET CLOSE S.E.				I Individual				
	R LAND & IMPROVEMENTS	T	2	Residential	Taxable Total:	137,700	273,000	0	410,700
91500	9812319 2 1 NW-9-20-2-5 6,032 Sq. Feet 501 EMERALD WAY S.E.				I Individual				
	R LAND & IMPROVEMENTS	T	2	Residential	Taxable Total:	130,800	248,200	0	379,000
91600	9812319 2 2 NW-9-20-2-5 6,032 Sq. Feet 505 EMERALD WAY S.E.				I Individual				
	R LAND & IMPROVEMENTS	T	2	Residential	Taxable Total:	130,800	255,400	0	386,200
91700	9812319 2 3 NW-9-20-2-5 5,773 Sq. Feet 509 EMERALD WAY S.E.				I Individual				
	R LAND & IMPROVEMENTS	T	2	Residential	Taxable Total:	125,500	304,900	0	430,400
91800	9910571 2 15 NW-9-20-2-5 6,200 Sq. Feet 513 EMERALD WAY S.E.				I Individual				
	R LAND & IMPROVEMENTS	T	2	Residential	Taxable Total:	134,300	276,400	0	410,700
91900	9812319 2 6 NW-9-20-2-5 5,773 Sq. Feet 517 EMERALD WAY S.E.				I Individual				
	R LAND & IMPROVEMENTS	T	2	Residential	Taxable Total:	125,500	251,400	0	376,900
92000	9910571 2 16 NW-9-20-2-5 6,440 Sq. Feet 521 EMERALD WAY S.E.				I Individual				
	R LAND & IMPROVEMENTS	T	2	Residential	Taxable Total:	139,400	297,300	0	436,700
92100	9812319 2 9 NW-9-20-2-5 6,666 Sq. Feet 525 EMERALD WAY S.E.				I Individual				
	R LAND & IMPROVEMENTS	T	2	Residential	Taxable Total:	144,100	291,200	0	435,300
92200	9812319 2 10 NW-9-20-2-5 6,815 Sq. Feet 529 EMERALD WAY S.E.				I Individual				
	R LAND & IMPROVEMENTS	T	2	Residential	Taxable Total:	147,300	295,200	0	442,500
92300	9812319 2 11 NW-9-20-2-5 6,943 Sq. Feet 533 EMERALD WAY S.E.				I Individual				
	R LAND & IMPROVEMENTS	T	2	Residential	Taxable Total:	149,900	303,300	0	453,200
92400	9812319 2 12PUL NW-9-20-2-5 2,210 Sq. Feet EMERALD WAY S.E.				M Municipal				
	NR LAND	E	28	Municipal Reserve	Exempt Total:	11,300	0	0	11,300



# 2022 Assessment Roll for 2023 Taxation

Assessment Year: 2022  
Tax Year: 2023


Roll	Legal Address	Land	Impr.	Other	Total
92500	9812319 2 13MR NW-9-20-2-5 2.58 Acres 4TH AVE. S.E.				
		M Municipal			
	NR LAND E 28 Municipal Reserve	Exempt Total:	275,800	0	0
92600	9812319 2 14MR NW-9-20-2-5 2.17 Acres 4TH AVE. S.E.				
		M Municipal			
	NR LAND E 28 Municipal Reserve	Exempt Total:	255,200	0	0
92700	9812319 3 1PUL NW-9-20-2-5 7,022 Sq. Feet EMERALD WAY S.E.				
		M Municipal			
	NR LAND E 28 Municipal Reserve	Exempt Total:	30,300	0	0
92800	9910571 3 27 NW-9-20-2-5 6,372 Sq. Feet 534 EMERALD WAY S.E.				
		I Individual			
	R LAND & IMPROVEMENTS T 2 Residential	Taxable Total:	138,000	265,100	0
92900	9812319 3 4 NW-9-20-2-5 5,966 Sq. Feet 530 EMERALD WAY S.E.				
		I Individual			
	R LAND & IMPROVEMENTS T 2 Residential	Taxable Total:	129,400	265,600	0
93000	9812319 3 5 NW-9-20-2-5 5,966 Sq. Feet 526 EMERALD WAY S.E.				
		I Individual			
	R LAND & IMPROVEMENTS T 2 Residential	Taxable Total:	129,400	309,000	0
93100	9812319 3 6 NW-9-20-2-5 5,966 Sq. Feet 522 EMERALD WAY S.E.				
		I Individual			
	R LAND & IMPROVEMENTS T 2 Residential	Taxable Total:	129,400	274,700	0
93200	9812319 3 7 NW-9-20-2-5 5,966 Sq. Feet 518 EMERALD WAY S.E.				
		I Individual			
	R LAND & IMPROVEMENTS T 2 Residential	Taxable Total:	129,400	258,400	0
93300	9910571 3 28 NW-9-20-2-5 5,966 Sq. Feet 514 EMERALD WAY S.E.				
		I Individual			
	R LAND & IMPROVEMENTS T 2 Residential	Taxable Total:	129,400	277,400	0
93400	9812319 3 10 NW-9-20-2-5 5,966 Sq. Feet 510 EMERALD WAY S.E.				
		I Individual			
	R LAND & IMPROVEMENTS T 2 Residential	Taxable Total:	129,400	290,800	0
93500	9812319 3 11 NW-9-20-2-5 5,966 Sq. Feet 506 EMERALD WAY S.E.				
		I Individual			
	R LAND & IMPROVEMENTS T 2 Residential	Taxable Total:	129,400	318,300	0



## 2022 Assessment Roll for 2023 Taxation

Assessment Year: 2022  
Tax Year: 2023

Roll	Legal Address					Land	Impr.	Other	Total
93600	9812319 3 12,13 NW-9-20-2-5 6,610 Sq. Feet 502 EMERALD WAY S.E.				I Individual				
	R LAND & IMPROVEMENTS	T	2	Residential	Taxable Total:	143,000	238,200	0	381,200
93700	9812319 3 14 NW-9-20-2-5 5,566 Sq. Feet 501 DIAMOND CRESCENT S.E.				I Individual				
	R LAND & IMPROVEMENTS	T	2	Residential	Taxable Total:	121,600	244,200	0	365,800
93800	9812319 3 15 NW-9-20-2-5 5,503 Sq. Feet 505 DIAMOND CRESCENT S.E.				I Individual				
	R LAND & IMPROVEMENTS	T	2	Residential	Taxable Total:	120,500	287,000	0	407,500
93900	9812319 3 16 NW-9-20-2-5 5,503 Sq. Feet 509 DIAMOND CRESCENT S.E.				I Individual				
	R LAND & IMPROVEMENTS	T	2	Residential	Taxable Total:	120,500	263,400	0	383,900
94000	9910571 3 29 NW-9-20-2-5 5,910 Sq. Feet 513 DIAMOND CRESCENT S.E.				I Individual				
	R LAND & IMPROVEMENTS	T	2	Residential	Taxable Total:	128,300	255,700	0	384,000
94100	9812319 3 19 NW-9-20-2-5 5,503 Sq. Feet 517 DIAMOND CRESCENT S.E.				I Individual				
	R LAND & IMPROVEMENTS	T	2	Residential	Taxable Total:	120,500	287,100	0	407,600
94200	9812319 3 20 NW-9-20-2-5 5,538 Sq. Feet 521 DIAMOND CRESCENT S.E.				I Individual				
	R LAND & IMPROVEMENTS	T	2	Residential	Taxable Total:	121,100	311,800	0	432,900
94300	9812319 3 21 NW-9-20-2-5 5,740 Sq. Feet 525 DIAMOND CRESCENT S.E.				I Individual				
	R LAND & IMPROVEMENTS	T	2	Residential	Taxable Total:	124,900	284,400	0	409,300
94400	9812319 3 22 NW-9-20-2-5 7,591 Sq. Feet 529 DIAMOND CRESCENT S.E.				I Individual				
	R LAND & IMPROVEMENTS	T	2	Residential	Taxable Total:	159,700	337,300	0	497,000
94500	9812319 3 23 NW-9-20-2-5 7,842 Sq. Feet 533 DIAMOND CRESCENT S.E.				I Individual				
	R LAND & IMPROVEMENTS	T	2	Residential	Taxable Total:	163,300	286,200	0	449,500
94600	9812319 3 24 NW-9-20-2-5 5,920 Sq. Feet 537 DIAMOND CRESCENT S.E.				I Individual				
	R LAND & IMPROVEMENTS	T	2	Residential	Taxable Total:	128,500	265,600	0	394,100



# 2022 Assessment Roll for 2023 Taxation

Assessment Year: 2022  
Tax Year: 2023

Roll	Legal Address					Land	Impr.	Other	Total
94700	9910571 3 30 NW-9-20-2-5 6,120 Sq. Feet 541 DIAMOND CRESCENT S.E.				I Individual				
	R LAND & IMPROVEMENTS	T	2	Residential	Taxable Total:	132,700	284,400	0	417,100
94800	9812319 4 1 NW-9-20-2-5 6,487 Sq. Feet 502 DIAMOND CRESCENT S.E.				I Individual				
	R LAND & IMPROVEMENTS	T	2	Residential	Taxable Total:	140,400	287,600	0	428,000
94900	9812319 4 2 NW-9-20-2-5 5,530 Sq. Feet 506 DIAMOND CRESCENT S.E.				I Individual				
	R LAND & IMPROVEMENTS	T	2	Residential	Taxable Total:	121,000	274,800	0	395,800
95000	9812319 4 3 NW-9-20-2-5 5,530 Sq. Feet 510 DIAMOND CRESCENT S.E.				I Individual				
	R LAND & IMPROVEMENTS	T	2	Residential	Taxable Total:	121,000	252,700	0	373,700
95100	9812319 4 4 NW-9-20-2-5 5,530 Sq. Feet 514 DIAMOND CRESCENT S.E.				I Individual				
	R LAND & IMPROVEMENTS	T	2	Residential	Taxable Total:	121,000	325,900	0	446,900
95200	9812319 4 5 NW-9-20-2-5 5,530 Sq. Feet 518 DIAMOND CRESCENT S.E.				I Individual				
	R LAND & IMPROVEMENTS	T	2	Residential	Taxable Total:	121,000	279,200	0	400,200
95300	9812319 4 6 NW-9-20-2-5 5,530 Sq. Feet 522 DIAMOND CRESCENT S.E.				I Individual				
	R LAND & IMPROVEMENTS	T	2	Residential	Taxable Total:	121,000	280,100	0	401,100
95400	9812319 4 7 NW-9-20-2-5 5,221 Sq. Feet 526 DIAMOND CRESCENT S.E.				DIAMOND MEADOWS PHASE ONE I Individual				
	R LAND & IMPROVEMENTS	T	2	Residential	Taxable Total:	115,200	257,500	0	372,700
95500	0412341 3 31 NW-9-20-2-5 5,763 Sq. Feet 545 DIAMOND CRESCENT S.E.				DIAMOND MEADOWS PHASE TWO I Individual				
	R LAND & IMPROVEMENTS	T	2	Residential	Taxable Total:	125,300	268,400	0	393,700
95600	0412341 3 32 NW-9-20-2-5 6,148 Sq. Feet 549 DIAMOND CRESCENT S.E.				DIAMOND MEADOWS PHASE TWO I Individual				
	R LAND & IMPROVEMENTS	T	2	Residential	Taxable Total:	133,300	287,300	0	420,600
95700	0412341 3 33 NW-9-20-2-5 8,550 Sq. Feet 553 DIAMOND CRESCENT S.E.				DIAMOND MEADOWS PHASE TWO I Individual				
	R LAND & IMPROVEMENTS	T	2	Residential	Taxable Total:	173,200	319,500	0	492,700



## 2022 Assessment Roll for 2023 Taxation

Assessment Year: 2022  
Tax Year: 2023

Roll	Legal Address	Land	Impr.	Other	Total
95800	0412341 3 34 NW-9-20-2-5 8,737 Sq. Feet 557 DIAMOND CRESCENT S.E.	DIAMOND MEADOWS PHASE TWO I Individual			
	R LAND & IMPROVEMENTS T 2 Residential	Taxable Total:	174,700	276,500	0
95900	0412341 3 35 NW-9-20-2-5 6,225 Sq. Feet 561 DIAMOND CRESCENT S.E.	DIAMOND MEADOWS PHASE TWO I Individual			451,200
	R LAND & IMPROVEMENTS T 2 Residential	Taxable Total:	134,900	373,600	0
96000	0412341 3 36 NW-9-20-2-5 6,034 Sq. Feet 565 DIAMOND CRESCENT S.E.	DIAMOND MEADOWS PHASE TWO I Individual			508,500
	R LAND & IMPROVEMENTS T 2 Residential	Taxable Total:	130,900	306,800	0
96100	0412341 3 37 NW-9-20-2-5 6,037 Sq. Feet 569 DIAMOND CRESCENT S.E.	DIAMOND MEADOWS PHASE TWO I Individual			437,700
	R LAND & IMPROVEMENTS T 2 Residential	Taxable Total:	130,900	323,200	0
96200	0412341 3 38 NW-9-20-2-5 6,037 Sq. Feet 573 DIAMOND CRESCENT S.E.	DIAMOND MEADOWS PHASE TWO I Individual			454,100
	R LAND & IMPROVEMENTS T 2 Residential	Taxable Total:	137,500	288,300	0
96300	0412341 3 39 NW-9-20-2-5 6,037 Sq. Feet 577 DIAMOND CRESCENT S.E.	DIAMOND MEADOWS PHASE TWO I Individual			425,800
	R LAND & IMPROVEMENTS T 2 Residential	Taxable Total:	130,900	286,800	0
96400	0412341 3 40 NW-9-20-2-5 6,037 Sq. Feet 581 DIAMOND CRESCENT S.E.	DIAMOND MEADOWS PHASE TWO I Individual			417,700
	R LAND & IMPROVEMENTS T 2 Residential	Taxable Total:	130,900	299,300	0
96500	0412341 3 41 NW-9-20-2-5 6,576 Sq. Feet 585 DIAMOND CRESCENT S.E.	DIAMOND MEADOWS PHASE TWO I Individual			430,200
	R LAND & IMPROVEMENTS T 2 Residential	Taxable Total:	142,200	327,200	0
96550	0412341 3 42PUL SW-9-20-2-5 5,227 Sq. Feet PUL DIAMOND CRESCENT S.E.	DIAMOND MEADOWS PHASE TWO M Municipal			469,400
	NR LAND E 28 Municipal Reserve	Exempt Total:	115,400	0	0
96600	0412341 4 14 NW-9-20-2-5 6,970 Sq. Feet 584 DIAMOND CRESCENT S.E.	DIAMOND MEADOWS PHASE TWO I Individual			115,400
	R LAND & IMPROVEMENTS T 2 Residential	Taxable Total:	150,500	384,300	0
96700	0412341 4 13 NW-9-20-2-5 5,530 Sq. Feet 580 DIAMOND CRESCENT S.E.	DIAMOND MEADOWS PHASE TWO I Individual			534,800
	R LAND & IMPROVEMENTS T 2 Residential	Taxable Total:	121,000	273,600	0
					394,600



## 2022 Assessment Roll for 2023 Taxation

Assessment Year: 2022  
Tax Year: 2023

Roll	Legal Address	Land	Impr.	Other	Total
96800	0412341 4 12 NW-9-20-2-5 5,530 Sq. Feet 576 DIAMOND CRESCENT S.E.	DIAMOND MEADOWS PHASE TWO I Individual			
	R LAND & IMPROVEMENTS T 2 Residential	Taxable Total:	121,000	341,000	0 462,000
96900	0412341 4 11 NW-9-20-2-5 5,530 Sq. Feet 572 DIAMOND CRESCENT S.E.	DIAMOND MEADOWS PHASE TWO I Individual			
	R LAND & IMPROVEMENTS T 2 Residential	Taxable Total:	121,000	288,300	0 409,300
97000	0412341 4 10 NW-9-20-2-5 5,530 Sq. Feet 568 DIAMOND CRESCENT S.E.	DIAMOND MEADOWS PHASE TWO I Individual			
	R LAND & IMPROVEMENTS T 2 Residential	Taxable Total:	121,000	309,900	0 430,900
97100	0412341 4 9 NW-9-20-2-5 5,530 Sq. Feet 564 DIAMOND CRESCENT S.E.	DIAMOND MEADOWS PHASE TWO I Individual			
	R LAND & IMPROVEMENTS T 2 Residential	Taxable Total:	121,000	268,200	0 389,200
97200	0412341 4 8 NW-9-20-2-5 5,661 Sq. Feet 560 DIAMOND CRESCENT S.E.	DIAMOND MEADOWS PHASE TWO I Individual			
	R LAND & IMPROVEMENTS T 2 Residential	Taxable Total:	123,400	249,000	0 372,400
121000	9812739 8 1 SW-16-20-2-5 7,104 Sq. Feet 1 VALLEY RIDGE PLACE N.E.	I Individual			
	R LAND & IMPROVEMENTS T 2 Residential	Taxable Total:	152,700	261,200	0 413,900
121100	9812739 8 2 SW-16-20-2-5 6,351 Sq. Feet 2 VALLEY RIDGE PLACE N.E.	I Individual			
	R LAND & IMPROVEMENTS T 2 Residential	Taxable Total:	137,500	234,700	0 372,200
121200	9812739 8 3 SW-16-20-2-5 6,351 Sq. Feet 3 VALLEY RIDGE PLACE N.E.	I Individual			
	R LAND & IMPROVEMENTS T 2 Residential	Taxable Total:	137,500	262,300	0 399,800
121300	9812739 8 4 SW-16-20-2-5 6,351 Sq. Feet 4 VALLEY RIDGE PLACE N.E.	I Individual			
	R LAND & IMPROVEMENTS T 2 Residential	Taxable Total:	137,500	297,500	0 435,000
121400	9812739 8 5 SW-16-20-2-5 6,351 Sq. Feet 5 VALLEY RIDGE PLACE N.E.	I Individual			
	R LAND & IMPROVEMENTS T 2 Residential	Taxable Total:	137,500	241,200	0 378,700
121500	9812739 8 6 SW-16-20-2-5 5,705 Sq. Feet 6 VALLEY RIDGE PLACE N.E.	I Individual			
	R LAND & IMPROVEMENTS T 2 Residential	Taxable Total:	124,200	260,600	0 384,800



## 2022 Assessment Roll for 2023 Taxation

Assessment Year: 2022  
Tax Year: 2023

Roll	Legal Address					Land	Impr.	Other	Total
121600	9812739 8 7 SW-16-20-2-5 7 VALLEY RIDGE PLACE N.E.	9,365 Sq. Feet			I Individual				
	R LAND & IMPROVEMENTS		T	2	Residential	Taxable Total:	179,700	257,100	0
121700	9812739 8 8 SW-16-20-2-5 8 VALLEY RIDGE PLACE N.E.	9,042 Sq. Feet			I Individual				436,800
	R LAND & IMPROVEMENTS		T	2	Residential	Taxable Total:	177,100	259,600	0
121800	9812739 8 9 SW-16-20-2-5 9 VALLEY RIDGE PLACE N.E.	5,920 Sq. Feet			I Individual				436,700
	R LAND & IMPROVEMENTS		T	2	Residential	Taxable Total:	128,500	235,200	0
121900	9812739 8 10 SW-16-20-2-5 10 VALLEY RIDGE PLACE N.E.	6,459 Sq. Feet			I Individual				363,700
	R LAND & IMPROVEMENTS		T	2	Residential	Taxable Total:	139,800	257,500	0
122000	9812739 8 11 SW-16-20-2-5 11 VALLEY RIDGE PLACE N.E.	6,674 Sq. Feet			I Individual				397,300
	R LAND & IMPROVEMENTS		T	2	Residential	Taxable Total:	144,300	264,000	0
122100	9812739 8 12 SW-16-20-2-5 12 VALLEY RIDGE PLACE N.E.	7,858 Sq. Feet			I Individual				408,300
	R LAND & IMPROVEMENTS		T	2	Residential	Taxable Total:	163,500	335,200	0
122200	9812739 8 13 SW-16-20-2-5 13 VALLEY RIDGE PLACE N.E.	9,257 Sq. Feet			I Individual				498,700
	R LAND & IMPROVEMENTS		T	2	Residential	Taxable Total:	178,800	289,300	0
122300	9812739 8 14 SW-16-20-2-5 14 VALLEY RIDGE PLACE N.E.	10,010 Sq. Feet			I Individual				468,100
	R LAND & IMPROVEMENTS		T	2	Residential	Taxable Total:	184,900	257,600	0
122400	9812739 8 15 SW-16-20-2-5 15 VALLEY RIDGE PLACE N.E.	10,441 Sq. Feet			I Individual				442,500
	R LAND & IMPROVEMENTS		T	2	Residential	Taxable Total:	187,300	275,200	0
122500	9812739 8 16 SW-16-20-2-5 16 VALLEY RIDGE PLACE N.E.	6,780 Sq. Feet			I Individual				462,500
	R LAND & IMPROVEMENTS		T	2	Residential	Taxable Total:	146,500	256,200	0
122600	9812739 8 17 SW-16-20-2-5 17 VALLEY RIDGE PLACE N.E.	6,351 Sq. Feet			I Individual				402,700
	R LAND & IMPROVEMENTS		T	2	Residential	Taxable Total:	137,500	273,900	0
									411,400





# 2022 Assessment Roll for 2023 Taxation

Assessment Year: 2022  
Tax Year: 2023

Roll	Legal Address						Land	Impr.	Other	Total
122700	9812739 8 18 SW-16-20-2-5 18 VALLEY RIDGE PLACE N.E.	6,459 Sq. Feet				I Individual				
	R LAND & IMPROVEMENTS		T	2	Residential	Taxable Total:	139,800	254,900	0	394,700
122800	9812739 8 19 SW-16-20-2-5 19 VALLEY RIDGE PLACE N.E.	6,459 Sq. Feet				I Individual				
	R LAND & IMPROVEMENTS		T	2	Residential	Taxable Total:	139,800	305,300	0	445,100
122900	9812739 8 20 SW-16-20-2-5 20 VALLEY RIDGE PLACE N.E.	6,566 Sq. Feet				I Individual				
	R LAND & IMPROVEMENTS		T	2	Residential	Taxable Total:	142,000	262,900	0	404,900
123000	9812739 8 21 SW-16-20-2-5 21 VALLEY RIDGE PLACE N.E.	7,535 Sq. Feet				I Individual				
	R LAND & IMPROVEMENTS		T	2	Residential	Taxable Total:	158,900	261,800	0	420,700
123100	9812739 8 22 SW-16-20-2-5 22 VALLEY RIDGE PLACE N.E.	7,104 Sq. Feet				I Individual				
	R LAND & IMPROVEMENTS		T	2	Residential	Taxable Total:	152,700	317,800	0	470,500
123200	9812739 8 23 SW-16-20-2-5 23 VALLEY RIDGE PLACE N.E.	6,243 Sq. Feet				I Individual				
	R LAND & IMPROVEMENTS		T	2	Residential	Taxable Total:	135,200	243,300	0	378,500
123300	9812739 8 24 SW-16-20-2-5 24 VALLEY RIDGE PLACE N.E.	18,406 Sq. Feet				Park in centre of subdivision M Municipal				
	NR LAND		E	28	Municipal Reserve	Exempt Total:	19,500	0	0	19,500
124210	1811462 2 9 SW-16-20-2-5 100 3RD STREET N.E.	35,420 Sq. Feet				DIAMOND VALLEY INDUSTRIAL PARK C Corporation				
	NR LAND & IMPROVEMENTS		T	3	Commercial	Taxable Total:	0	0	758,800	758,800
124215	1811462 2 8 SW-16-20-2-5 150 Third Street NE	32,492 Sq. Feet				A&W/Pet Store C Corporation				
	NR LAND & IMPROVEMENTS		T	3	Commercial	Taxable Total:	0	0	1,097,700	1,097,700
124220	1710563 2 8 SW-16-20-2-5 451 1ST AVENUE N.E.	1.00 Acres				DIAMOND VALLEY INDUSTRIAL PARK I Individual				
	NR LAND		T	3	Commercial	Taxable Total:	281,000	0	0	281,000
124230	1710563 2 9 SW-16-20-2-5 445 1ST. Avenue N.E.	33,106 Sq. Feet				I Individual				
	NR LAND & IMPROVEMENTS		T	3	Commercial	Taxable Total:	0	0	653,200	653,200



# 2022 Assessment Roll for 2023 Taxation

Assessment Year: 2022  
Tax Year: 2023

Roll	Legal Address					Land	Impr.	Other	Total
124240	1710563 2 10 SW-16-20-2-5 1.50 Acres 439 1ST. Avenue N.E.				C Corporation				
	NR LAND & IMPROVEMENTS	T	3	Commercial	Taxable Total:	446,700	444,100	0	890,800
124300	0512374 3 2 SW-16-20-2-5 1.23 Acres 400 1ST AVENUE N.E.				DIAMOND VALLEY INDUSTRIAL PARK C Corporation				
	NR LAND & IMPROVEMENTS	T	3	Commercial	Taxable Total:	378,700	1,347,900	0	1,726,600
124410	0610957 1 7 SW-16-20-2-5 29,815 Sq. Feet 151 3RD STREET N.E.				CANADIAN TIMBER PRODUCTS C Corporation				
	NR LAND & IMPROVEMENTS	T	3	Commercial	Taxable Total:	328,800	390,900	0	719,700
124420	0610957 1 8 SW-16-20-2-5 26,048 Sq. Feet 101 3RD STREET N.E.				DIAMOND VALLEY INDUSTRIAL PARK I Individual				
	NR LAND & IMPROVEMENTS	T	3	Commercial	Taxable Total:	0	0	1,255,400	1,255,400
124500	0512113 4 1PUL SW-16-20-2-5 41,870 Sq. Feet NORTH OF 3RD STREET N.E.				DIAMOND VALLEY INDUSTRIAL PARK M Municipal				
	NR LAND	E	28	Municipal Reserve	Exempt Total:	63,300	0	0	63,300
124600	1510284 1 13 SW-16-20-2-5 47,352 Sq. Feet 191 3RD STREET N.E.				AUTO SERVICE I Individual				
	R LAND & IMPROVEMENTS	T	2	Residential		94,750	117,200	0	211,950
	NR	T	3	Commercial		284,250	412,100	0	696,350
					Taxable Total:	379,000	529,300	0	908,300
124800	1510284 1 12 SW-16-20-2-5 40,377 Sq. Feet 211 3RD STREET N.E.				DIAMOND VALLEY INDUSTRIAL PARK I Individual				
	NR LAND & IMPROVEMENTS	T	3	Commercial	Taxable Total:	0	0	905,000	905,000
124910	0611863 1 9 SW-16-20-2-5 1.00 Acres 241 3RD STREET N.E.				DIAMOND VALLEY INDUSTRIAL PARK C Corporation				
	NR LAND & IMPROVEMENTS	T	3	Commercial	Taxable Total:	0	0	483,100	483,100
124920	0611863 1 10 SW-16-20-2-5 1.43 Acres 261 3RD AVENUE N.E.				DIAMOND VALLEY INDUSTRIAL PARK C Corporation				
	NR LAND	T	3	Commercial	Taxable Total:	397,100	0	0	397,100
125100	9910437 4MR SW-16-20-2-5 1.53 Acres 205 2ND AVE. NE				MAINLY USED AS A GARDEN PLOT M Municipal				
	NR LAND	E	28	Municipal Reserve	Exempt Total:	208,700	0	0	208,700



## 2022 Assessment Roll for 2023 Taxation

Assessment Year: 2022  
Tax Year: 2023


Roll	Legal Address							Land	Impr.	Other	Total
125200	9910437 5MR	SW-16-20-2-5	15,681 Sq. Feet				MUNICIPAL RESERVE M Municipal				
	NR LAND			E	28	Municipal Reserve	Exempt Total:	150,600	0	0	150,600
125300	9910437 7PUL	SW-16-20-2-5	28,314 Sq. Feet				PUBLIC UTILITY LOT M Municipal				
	NR LAND			E	28	Municipal Reserve	Exempt Total:	163,500	0	0	163,500
125400	9910437 3ER	SW-16-20-2-5	2.14 Acres				ENVIRONMENTAL RESERVE M Municipal				
	NR LAND			E	28	Municipal Reserve	Exempt Total:	226,700	0	0	226,700
125500	9910437 6PUL	SW-16-20-2-5	9,148 Sq. Feet				PUBLIC UTILITY LOT M Municipal				
	NR LAND			E	28	Municipal Reserve	Exempt Total:	139,500	0	0	139,500
125600	9910437 2ER	SW-16-20-2-5	7.34 Acres				ENVIRONMENTAL RESERVE M Municipal				
	NR LAND			E	28	Municipal Reserve	Exempt Total:	285,200	0	0	285,200
126001	0811222 UNIT 1 101 220 3RD. ST. NE	SW-16-20-2-5	1,908 Sq. Feet				DIAMOND VALLEY INDUSTRIAL PARK C Corporation				
	NR LAND & IMPROVEMENTS			T	3	Commercial	Taxable Total:	0	0	268,700	268,700
126002	0811222 UNIT 2 105 220 3RD. ST. NE	SW-16-20-2-5	1,964 Sq. Feet				DIAMOND VALLEY INDUSTRIAL PARK C Corporation				
	NR LAND & IMPROVEMENTS			T	3	Commercial	Taxable Total:	0	0	276,500	276,500
126003	0811222 UNIT 3 109 220 3RD. ST. NE	SW-16-20-2-5	1,964 Sq. Feet				DIAMOND VALLEY INDUSTRIAL PARK C Corporation				
	NR LAND & IMPROVEMENTS			T	3	Commercial	Taxable Total:	0	0	276,500	276,500
126004	0811222 UNIT 4 113 220 3RD. ST. NE	SW-16-20-2-5	1,964 Sq. Feet				DIAMOND VALLEY INDUSTRIAL PARK C Corporation				
	NR LAND & IMPROVEMENTS			T	3	Commercial	Taxable Total:	0	0	276,500	276,500
126005	0811222 UNIT 5 117 220 3RD. ST. NE	SW-16-20-2-5	1,964 Sq. Feet				DIAMOND VALLEY INDUSTRIAL PARK C Corporation				
	NR LAND & IMPROVEMENTS			T	3	Commercial	Taxable Total:	0	0	276,500	276,500
126006	0811222 UNIT 6 121 220 3RD. ST. NE	SW-16-20-2-5	1,964 Sq. Feet				DIAMOND VALLEY INDUSTRIAL PARK C Corporation				
	NR LAND & IMPROVEMENTS			T	3	Commercial	Taxable Total:	0	0	276,500	276,500



## 2022 Assessment Roll for 2023 Taxation

Assessment Year: 2022  
Tax Year: 2023

Roll	Legal Address					Land	Impr.	Other	Total
126007	0811222 UNIT 7 SW-16-20-2-5 1,871 Sq. Feet 125 220 3RD. ST. NE					DIAMOND VALLEY INDUSTRIAL PARK C Corporation			
	NR LAND & IMPROVEMENTS	T	3	Commercial	Taxable Total:	0	0	263,500	263,500
126008	0811222 UNIT 8 SW-16-20-2-5 1,871 Sq. Feet 201 220 3RD. ST. NE					DIAMOND VALLEY INDUSTRIAL PARK C Corporation			
	NR LAND & IMPROVEMENTS	T	3	Commercial	Taxable Total:	0	0	263,500	263,500
126009	0811222 UNIT 9 SW-16-20-2-5 1,964 Sq. Feet 205 220 3RD. ST. NE					DIAMOND VALLEY INDUSTRIAL PARK C Corporation			
	NR LAND & IMPROVEMENTS	T	3	Commercial	Taxable Total:	0	0	276,500	276,500
126010	0811222 UNIT 10 SW-16-20-2-5 1,964 Sq. Feet 209 220 3RD. ST. NE					DIAMOND VALLEY INDUSTRIAL PARK C Corporation			
	NR LAND & IMPROVEMENTS	T	3	Commercial	Taxable Total:	0	0	276,500	276,500
126011	0811222 UNIT 11 SW-16-20-2-5 1,964 Sq. Feet 213 220 3RD. ST. NE					DIAMOND VALLEY INDUSTRIAL PARK C Corporation			
	NR LAND & IMPROVEMENTS	T	3	Commercial	Taxable Total:	0	0	276,500	276,500
126012	0811222 UNIT 12 SW-16-20-2-5 1,964 Sq. Feet 217 220 3RD. ST. NE					DIAMOND VALLEY INDUSTRIAL PARK C Corporation			
	NR LAND & IMPROVEMENTS	T	3	Commercial	Taxable Total:	0	0	276,500	276,500
126013	0811222 UNIT 13 SW-16-20-2-5 1,964 Sq. Feet 221 220 3RD. ST. NE					DIAMOND VALLEY INDUSTRIAL PARK C Corporation			
	NR LAND & IMPROVEMENTS	T	3	Commercial	Taxable Total:	0	0	276,500	276,500
126014	0811222 UNIT 14 SW-16-20-2-5 1,907 Sq. Feet 225 220 3RD. ST. NE					DIAMOND VALLEY INDUSTRIAL PARK C Corporation			
	NR LAND & IMPROVEMENTS	T	3	Commercial	Taxable Total:	0	0	268,500	268,500
126100	0710797 3 11 SW-16-20-2-5 1.86 Acres 260 3RD STREET N.E.					DIAMOND VALLEY INDUSTRIAL PARK I Individual			
	NR LAND	T	3	Commercial	Taxable Total:	436,500	0	0	436,500
126200	0513528 3 6 SW-16-20-2-5 31,214 Sq. Feet 450 1ST AVENUE N.E.					DIAMOND VALLEY INDUSTRIAL PARK I Individual			
	NR LAND & IMPROVEMENTS	T	3	Commercial	Taxable Total:	0	0	927,600	927,600
126300	0513528 3 7 SW-16-20-2-5 31,201 Sq. Feet 500 1ST AVENUE N.E.					DIAMOND VALLEY INDUSTRIAL PARK I Individual			
	NR LAND	T	3	Commercial	Taxable Total:	284,400	0	0	284,400



## 2022 Assessment Roll for 2023 Taxation

Assessment Year: 2022  
Tax Year: 2023

Roll	Legal Address					Land	Impr.	Other	Total
126400	0710797 3 10 SW-16-20-2-5 5.05 Acres 560 1ST AVENUE N.E.				DIAMOND VALLEY INDUSTRIAL PARK I Individual				
	R LAND & IMPROVEMENTS	T	2	Residential		0	0	209,100	209,100
	NR	T	3	Commercial		0	0	2,039,000	2,039,000
					Taxable Total:	0	0	2,248,100	2,248,100
127000	0611534 3 9 SW-16-20-2-5 6.42 Acres 690 1ST AVENUE N.E.				DIAMOND VALLEY INDUSTRIAL PARK C Corporation				
	NR LAND	T	3	Commercial	Taxable Total:	641,300	0	0	641,300
127100	1610484 2 7 SW-16-20-2-5 4.08 Acres 601 1ST AVENUE N.E.				DIAMOND VALLEY INDUSTRIAL PARK C Corporation				
	NR LAND & IMPROVEMENTS	T	3	Commercial	Taxable Total:	0	0	1,681,600	1,681,600
127110	0611534 2 3PUL SW-16-20-2-5 5,812 Sq. Feet 691 1ST AVENUE NORTH EAST				DIAMOND VALLEY INDUSTRIAL PARK M Municipal				
	NR LAND	E	28	Municipal Reserve	Exempt Total:	115,000	0	0	115,000
128000	1210014 10 6 NW-9-20-2-5 2.03 Acres 202 2ND STREET S.E.				EAST OF MOBILE HOME PARK I Individual				
	R LAND & IMPROVEMENTS	T	6	Residential Multi Family	Taxable Total:	354,500	4,805,600	0	5,160,100
128100	0811832 10 2 NW-9-20-2-5 41,979 Sq. Feet 301 2ND STREET S.E.				EAST OF MOBILE HOME PARK I Individual				
	R LAND	T	1	Residential Vacant	Taxable Total:	277,700	0	0	277,700
128200	1210014 10 5 NW-9-20-2-5 9,041 Sq. Feet 110 2ND STREET S.E.				Day Care C Corporation				
	NR LAND & IMPROVEMENTS	T	3	Commercial	Taxable Total:	177,100	543,900	0	721,000
128300	1210014 10 7PUL NW-9-20-2-5 4,198 Sq. Feet 101 2ND STREET S.E.				M Municipal				
	NR LAND	E	28	Municipal Reserve	Exempt Total:	96,300	0	0	96,300
128400	1210014 10 8PUL NW-9-20-2-5 4,198 Sq. Feet 105 2ND STREET S.E.				M Municipal				
	NR LAND	E	28	Municipal Reserve	Exempt Total:	96,300	0	0	96,300
128500	0811832 10 3MR NW-9-20-2-5 40,903 Sq. Feet 201 2ND STREET S.E.				EAST OF MOBILE HOME PARK M Municipal				
	NR LAND	E	28	Municipal Reserve	Exempt Total:	275,900	0	0	275,900



## 2022 Assessment Roll for 2023 Taxation

Assessment Year: 2022  
Tax Year: 2023

Roll	Legal Address					Land	Impr.	Other	Total
130000	0011520 1 1 SE-8-20-2-5 11.10 Acres 100 WILLOW RIDGE GATE S.W.				WEST OF GOV. RD. S. OF WILLOW RG. GATE C Corporation				
	NR LAND	T	3	Commercial	Taxable Total:	1,259,000	0	0	1,259,000
130100	0613337 1 1MR SE-8-20-2-5 4.00 Acres 299 6th Ave. S.W.				M Municipal				
	NR LAND	E	28	Municipal Reserve	Exempt Total:	347,400	0	0	347,400
131510	0813188 3 1 SE-8-20-2-5 1.10 Acres 950 3RD STREET S.W.				WEST OF HOSPITAL I Individual				
	R LAND	T	1	Residential Vacant	Taxable Total:	287,600	0	0	287,600
132010	0813188 3 2 SE-8-20-2-5 4.11 Acres 900 3RD STREET S.W.				WEST OF HOSPITAL C Corporation				
	R LAND	T	1	Residential Vacant	Taxable Total:	554,600	0	0	554,600
132500	0011520 4 1 SE-8-20-2-5 6,534 Sq. Feet 1053 3RD STREET S.W.				I Individual				
	R LAND & IMPROVEMENTS	T	2	Residential	Taxable Total:	155,500	258,000	0	413,500
132600	0011520 4 2 SE-8-20-2-5 6,098 Sq. Feet 1049 3RD STREET S.W.				I Individual				
	R LAND & IMPROVEMENTS	T	2	Residential	Taxable Total:	145,400	277,200	0	422,600
132700	0011520 4 3 SE-8-20-2-5 6,098 Sq. Feet 1045 3RD STREET S.W.				I Individual				
	R LAND & IMPROVEMENTS	T	2	Residential	Taxable Total:	145,400	277,800	0	423,200
132800	0011520 4 4 SE-8-20-2-5 6,534 Sq. Feet 1041 3RD STREET S.W.				I Individual				
	R LAND & IMPROVEMENTS	T	2	Residential	Taxable Total:	155,500	227,700	0	383,200
132900	0011520 4 5 SE-8-20-2-5 3,049 Sq. Feet 1037 3RD STREET S.W.				I Individual				
	R LAND & IMPROVEMENTS	T	2	Residential	Taxable Total:	89,900	199,900	0	289,800
133000	0011520 4 6 SE-8-20-2-5 3,049 Sq. Feet 1033 3RD STREET S.W.				I Individual				
	R LAND & IMPROVEMENTS	T	2	Residential	Taxable Total:	89,900	214,400	0	304,300
133100	0011520 4 7 SE-8-20-2-5 6,534 Sq. Feet 1029 3RD STREET S.W.				I Individual				
	R LAND & IMPROVEMENTS	T	2	Residential	Taxable Total:	155,500	284,200	0	439,700



# 2022 Assessment Roll for 2023 Taxation

Assessment Year: 2022  
Tax Year: 2023

Roll	Legal Address					Land	Impr.	Other	Total
133200	0011520 4 8 SE-8-20-2-5 3,485 Sq. Feet 1025 3RD STREET S.W.				I Individual				
	R LAND & IMPROVEMENTS	T	2	Residential	Taxable Total:	91,300	222,500	0	313,800
133300	0011520 4 9 SE-8-20-2-5 3,485 Sq. Feet 1021 3RD STREET S.W.				I Individual				
	R LAND & IMPROVEMENTS	T	2	Residential	Taxable Total:	91,300	222,500	0	313,800
133400	0011520 4 10 SE-8-20-2-5 5,663 Sq. Feet 1017 3RD STREET S.W.				I Individual				
	R LAND & IMPROVEMENTS	T	2	Residential	Taxable Total:	135,800	193,700	0	329,500
133500	0011520 4 11 SE-8-20-2-5 3,485 Sq. Feet 1013 3RD STREET S.W.				I Individual				
	R LAND & IMPROVEMENTS	T	2	Residential	Taxable Total:	91,300	199,900	0	291,200
133600	0011520 4 12 SE-8-20-2-5 3,485 Sq. Feet 1009 3RD STREET S.W.				I Individual				
	R LAND & IMPROVEMENTS	T	2	Residential	Taxable Total:	91,300	199,900	0	291,200
133700	0011520 4 13 SE-8-20-2-5 6,098 Sq. Feet 1005 3RD STREET S.W.				I Individual				
	R LAND & IMPROVEMENTS	T	2	Residential	Taxable Total:	145,400	287,500	0	432,900
133800	0011520 4 14 SE-8-20-2-5 6,970 Sq. Feet 1001 3RD STREET S.W.				I Individual				
	R LAND & IMPROVEMENTS	T	2	Residential	Taxable Total:	165,600	302,100	0	467,700
133900	0110054 6 7 SE-8-20-2-5 6,371 Sq. Feet 959 3RD STREET S.W.				I Individual				
	R LAND & IMPROVEMENTS	T	2	Residential	Taxable Total:	151,700	262,000	0	413,700
134000	0110054 6 6 SE-8-20-2-5 6,288 Sq. Feet 955 3RD STREET S.W.				I Individual				
	R LAND & IMPROVEMENTS	T	2	Residential	Taxable Total:	149,800	256,200	0	406,000
134100	0110054 6 5 SE-8-20-2-5 6,280 Sq. Feet 951 3RD STREET S.W.				I Individual				
	R LAND & IMPROVEMENTS	T	2	Residential	Taxable Total:	149,600	319,600	0	469,200
134200	0110054 6 4 SE-8-20-2-5 6,234 Sq. Feet 947 3RD STREET S.W.				I Individual				
	R LAND & IMPROVEMENTS	T	2	Residential	Taxable Total:	148,600	320,600	0	469,200



## 2022 Assessment Roll for 2023 Taxation

Assessment Year: 2022  
Tax Year: 2023

Roll	Legal Address					Land	Impr.	Other	Total
134300	0110054 6 3 SE-8-20-2-5 6,287 Sq. Feet 943 3RD STREET S.W.				I Individual				
	R LAND & IMPROVEMENTS	T	2	Residential	Taxable Total:	149,800	273,700	0	423,500
134400	0110054 7 1 SE-8-20-2-5 6,835 Sq. Feet 303 WILLOW RIDGE WAY S.W.				I Individual				
	R LAND & IMPROVEMENTS	T	2	Residential	Taxable Total:	162,400	319,600	0	482,000
134500	0110054 7 2 SE-8-20-2-5 5,988 Sq. Feet 307 WILLOW RIDGE WAY S.W.				I Individual				
	R LAND & IMPROVEMENTS	T	2	Residential	Taxable Total:	142,900	274,600	0	417,500
134700	0910930 6 36 SE-8-20-2-5 6,421 Sq. Feet 935 3RD STREET SW				I Individual				
	R LAND & IMPROVEMENTS	T	2	Residential	Taxable Total:	152,900	379,600	0	532,500
134800	0910930 6 35 SE-8-20-2-5 6,278 Sq. Feet 939 3RD STREET SW				I Individual				
	R LAND & IMPROVEMENTS	T	2	Residential	Taxable Total:	149,600	382,300	0	531,900
135100	0412435 4 15 SE-8-20-2-5 6,544 Sq. Feet 140 WILLOW RIDGE MANOR S.W.				WILLOW RIDGE PHASE TWO I Individual				
	R LAND & IMPROVEMENTS	T	2	Residential	Taxable Total:	155,700	253,400	0	409,100
135200	0412435 5 1 SE-8-20-2-5 6,013 Sq. Feet 157 WILLOW RIDGE MANOR S.W.				WILLOW RIDGE PHASE TWO I Individual				
	R LAND & IMPROVEMENTS	T	2	Residential	Taxable Total:	143,500	379,100	0	522,600
135300	0412435 5 2 SE-8-20-2-5 5,674 Sq. Feet 153 WILLOW RIDGE MANOR S.W.				WILLOW RIDGE PHASE TWO I Individual				
	R LAND & IMPROVEMENTS	T	2	Residential	Taxable Total:	136,000	291,100	0	427,100
135400	0412435 5 3 SE-8-20-2-5 5,674 Sq. Feet 149 WILLOW RIDGE MANOR S.W.				WILLOW RIDGE PHASE TWO I Individual				
	R LAND & IMPROVEMENTS	T	2	Residential	Taxable Total:	136,000	331,400	0	467,400
135500	0412435 5 4 SE-8-20-2-5 5,674 Sq. Feet 145 WILLOW RIDGE MANOR S.W.				WILLOW RIDGE PHASE TWO I Individual				
	R LAND & IMPROVEMENTS	T	2	Residential	Taxable Total:	136,000	275,100	0	411,100
135600	0412435 5 5 SE-8-20-2-5 5,674 Sq. Feet 141 WILLOW RIDGE MANOR S.W.				WILLOW RIDGE PHASE TWO I Individual				
	R LAND & IMPROVEMENTS	T	2	Residential	Taxable Total:	136,000	357,300	0	493,300





## 2022 Assessment Roll for 2023 Taxation

Assessment Year: 2022  
Tax Year: 2023

Roll	Legal Address					Land	Impr.	Other	Total
135700	0412435 5 16 SE-8-20-2-5 6,336 Sq. Feet 150 WILLOW RIDGE CRESCENT					WILLOW RIDGE PHASE TWO I Individual			
	R LAND & IMPROVEMENTS	T	2	Residential		Taxable Total: 150,900	261,100	0	412,000
135800	0412435 6 8 SE-8-20-2-5 5,826 Sq. Feet 144 WILLOW RIDGE MANOR S.W.					WILLOW RIDGE PHASE TWO I Individual			
	R LAND & IMPROVEMENTS	T	2	Residential		Taxable Total: 139,100	276,600	0	415,700
135900	0412435 6 9 SE-8-20-2-5 5,552 Sq. Feet 148 WILLOW RIDGE MANOR S.W.					WILLOW RIDGE PHASE TWO I Individual			
	R LAND & IMPROVEMENTS	T	2	Residential		Taxable Total: 133,500	262,300	0	395,800
136000	0412435 6 10 SE-9-20-2-5 5,552 Sq. Feet 152 WILLOW RIDGE MANOR S.W.					WILLOW RIDGE PHASE TWO I Individual			
	R LAND & IMPROVEMENTS	T	2	Residential		Taxable Total: 133,500	298,200	0	431,700
136100	0412435 6 11 SE-8-20-2-5 5,674 Sq. Feet 156 WILLOW RIDGE MANOR S.W.					WILLOW RIDGE PHASE TWO I Individual			
	R LAND & IMPROVEMENTS	T	2	Residential		Taxable Total: 136,000	250,900	0	386,900
136200	0412435 6 12 SE-8-20-2-5 6,026 Sq. Feet 160 WILLOW RIDGE MANOR S.W.					WILLOW RIDGE PHASE TWO I Individual			
	R LAND & IMPROVEMENTS	T	2	Residential		Taxable Total: 143,800	369,300	0	513,100
136300	0412435 6 13 SE-8-20-2-5 9,250 Sq. Feet 164 WILLOW RIDGE MANOR S.W.					WILLOW RIDGE PHASE TWO I Individual			
	R LAND & IMPROVEMENTS	T	2	Residential		Taxable Total: 196,700	297,900	0	494,600
136400	0412435 6 14 SE-8-20-2-5 6,557 Sq. Feet 168 WILLOW RIDGE MANOR S.W.					WILLOW RIDGE PHASE TWO I Individual			
	R LAND & IMPROVEMENTS	T	2	Residential		Taxable Total: 156,000	299,100	0	455,100
136500	0412435 6 15 SE-8-20-2-5 5,800 Sq. Feet 172 WILLOW RIDGE MANOR S.W.					WILLOW RIDGE PHASE TWO I Individual			
	R LAND & IMPROVEMENTS	T	2	Residential		Taxable Total: 138,600	335,700	0	474,300
136600	0412435 6 16 SE-8-20-2-5 5,847 Sq. Feet 176 WILLOW RIDGE MANOR S.W.					WILLOW RIDGE PHASE TWO I Individual			
	R LAND & IMPROVEMENTS	T	2	Residential		Taxable Total: 139,600	374,900	0	514,500
136700	0412435 6 17 SE-8-20-2-5 5,847 Sq. Feet 180 WILLOW RIDGE MANOR S.W.					WILLOW RIDGE PHASE TWO I Individual			
	R LAND & IMPROVEMENTS	T	2	Residential		Taxable Total: 139,600	356,800	0	496,400



## 2022 Assessment Roll for 2023 Taxation

Assessment Year: 2022  
Tax Year: 2023


Roll	Legal Address					Land	Impr.	Other	Total	
136800	0412435 6 18 SE-8-20-2-5 5,847 Sq. Feet 184 WILLOW RIDGE MANOR S.W.					WILLOW RIDGE PHASE TWO I Individual				
	R LAND & IMPROVEMENTS	T	2	Residential		Taxable Total:	139,600	339,400	0	479,000
136900	0412435 6 19 SE-8-20-2-5 5,847 Sq. Feet 188 WILLOW RIDGE MANOR S.W.					WILLOW RIDGE PHASE TWO I Individual				
	R LAND & IMPROVEMENTS	T	2	Residential		Taxable Total:	139,600	276,200	0	415,800
137000	0412435 6 20 SE-8-20-2-5 5,832 Sq. Feet 192 WILLOW RIDGE MANOR S.W.					WILLOW RIDGE PHASE TWO I Individual				
	R LAND & IMPROVEMENTS	T	2	Residential		Taxable Total:	139,300	334,900	0	474,200
137100	0412435 6 21 SE-8-20-2-5 5,768 Sq. Feet 196 WILLOW RIDGE MANOR S.W.					WILLOW RIDGE PHASE TWO I Individual				
	R LAND & IMPROVEMENTS	T	2	Residential		Taxable Total:	137,900	317,400	0	455,300
137200	0412435 6 22 SE-8-20-2-5 5,842 Sq. Feet 200 WILLOW RIDGE MANOR S.W.					WILLOW RIDGE PHASE TWO I Individual				
	R LAND & IMPROVEMENTS	T	2	Residential		Taxable Total:	139,500	430,700	0	570,200
137300	0412435 7 34 SE-8-20-2-5 5,583 Sq. Feet 149 WILLOW RIDGE CRESCENT					WILLOW RIDGE PHASE TWO I Individual				
	R LAND & IMPROVEMENTS	T	2	Residential		Taxable Total:	134,200	320,800	0	455,000
137400	0413143 7 33 SE-8-20-2-5 5,559 Sq. Feet 145 WILLOW RIDGE CRESCENT					WILLOW RIDGE PHASE THREE I Individual				
	R LAND & IMPROVEMENTS	T	2	Residential		Taxable Total:	133,700	244,200	0	377,900
137500	0413143 7 32 SE-8-20-2-5 5,147 Sq. Feet 141 WILLOW RIDGE CRESCENT					WILLOW RIDGE PHASE THREE I Individual				
	R LAND & IMPROVEMENTS	T	2	Residential		Taxable Total:	125,300	333,800	0	459,100
137600	0413143 7 31 SE-8-20-2-5 5,147 Sq. Feet 137 WILLOW RIDGE CRESCENT					WILLOW RIDGE PHASE THREE I Individual				
	R LAND & IMPROVEMENTS	T	2	Residential		Taxable Total:	125,300	284,400	0	409,700
137700	0413143 7 30 SE-8-20-2-5 5,147 Sq. Feet 133 WILLOW RIDGE CRESCENT					WILLOW RIDGE PHASE THREE I Individual				
	R LAND & IMPROVEMENTS	T	2	Residential		Taxable Total:	125,300	293,700	0	419,000
137800	0413143 7 29 SE-8-20-2-5 5,422 Sq. Feet 129 WILLOW RIDGE CRESCENT					WILLOW RIDGE PHASE THREE I Individual				
	R LAND & IMPROVEMENTS	T	2	Residential		Taxable Total:	130,900	276,800	0	407,700



# 2022 Assessment Roll for 2023 Taxation

Assessment Year: 2022  
Tax Year: 2023

Roll	Legal Address					Land	Impr.	Other	Total
137900	0413143 7 28 SE-8-20-2-5 8,635 Sq. Feet 125 WILLOW RIDGE CRESCENT					WILLOW RIDGE PHASE THREE I Individual			
	R LAND & IMPROVEMENTS	T	2	Residential	Taxable Total:	191,300	380,100	0	571,400
138000	0413143 7 27 SE-8-20-2-5 8,890 Sq. Feet 121 WILLOW RIDGE CRESCENT					WILLOW RIDGE PHASE THREE I Individual			
	R LAND & IMPROVEMENTS	T	2	Residential	Taxable Total:	193,500	343,400	0	536,900
138100	0413143 7 26 SE-8-20-2-5 5,175 Sq. Feet 117 WILLOW RIDGE CRESCENT					WILLOW RIDGE PHASE THREE I Individual			
	R LAND & IMPROVEMENTS	T	2	Residential	Taxable Total:	125,800	249,600	0	375,400
138200	0413143 7 25 SE-8-20-2-5 5,414 Sq. Feet 113 WILLOW RIDGE CRESCENT					WILLOW RIDGE PHASE THREE I Individual			
	R LAND & IMPROVEMENTS	T	2	Residential	Taxable Total:	130,700	218,700	0	349,400
138300	0413143 7 24 SE-8-20-2-5 5,414 Sq. Feet 109 WILLOW RIDGE CRESCENT					WILLOW RIDGE PHASE THREE I Individual			
	R LAND & IMPROVEMENTS	T	2	Residential	Taxable Total:	130,700	257,900	0	388,600
138400	0413143 7 23 SE-8-20-2-5 5,848 Sq. Feet 105 WILLOW RIDGE CRESCENT					WILLOW RIDGE PHASE THREE I Individual			
	R LAND & IMPROVEMENTS	T	2	Residential	Taxable Total:	139,700	266,200	0	405,900
138500	0413143 7 22 SE-8-20-2-5 5,955 Sq. Feet 101 WILLOW RIDGE CRESCENT					WILLOW RIDGE PHASE THREE I Individual			
	R LAND & IMPROVEMENTS	T	2	Residential	Taxable Total:	142,100	297,100	0	439,200
138600	0413143 5 6 SE-8-20-2-5 5,674 Sq. Feet 137 WILLOW RIDGE MANOR S.W.					WILLOW RIDGE PHASE THREE I Individual			
	R LAND & IMPROVEMENTS	T	2	Residential	Taxable Total:	136,000	252,200	0	388,200
138700	0413143 5 7 SE-8-20-2-5 5,674 Sq. Feet 133 WILLOW RIDGE MANOR S.W.					WILLOW RIDGE PHASE THREE I Individual			
	R LAND & IMPROVEMENTS	T	2	Residential	Taxable Total:	136,000	289,000	0	425,000
138800	0413143 5 8 SE-8-20-2-5 5,674 Sq. Feet 129 WILLOW RIDGE MANOR S.W.					WILLOW RIDGE PHASE THREE I Individual			
	R LAND & IMPROVEMENTS	T	2	Residential	Taxable Total:	136,000	274,000	0	410,000
138900	0413143 5 9 SE-8-20-2-5 6,137 Sq. Feet 125 WILLOW RIDGE MANOR S.W.					WILLOW RIDGE PHASE THREE I Individual			
	R LAND & IMPROVEMENTS	T	2	Residential	Taxable Total:	146,300	385,200	0	531,500



## 2022 Assessment Roll for 2023 Taxation

Assessment Year: 2022  
Tax Year: 2023

Roll	Legal Address					Land	Impr.	Other	Total
139000	0413143 5 10 SE-8-20-2-5 6,165 Sq. Feet 126 WILLOW RIDGE CRESCENT					WILLOW RIDGE PHASE THREE I Individual			
	R LAND & IMPROVEMENTS	T	2	Residential	Taxable Total:	147,000	247,600	0	394,600
139100	0413143 5 11 SE-8-20-2-5 6,077 Sq. Feet 130 WILLOW RIDGE CRESCENT					WILLOW RIDGE PHASE THREE I Individual			
	R LAND & IMPROVEMENTS	T	2	Residential	Taxable Total:	144,900	271,300	0	416,200
139200	0413143 5 12 SE-8-20-2-5 5,852 Sq. Feet 134 WILLOW RIDGE CRESCENT					WILLOW RIDGE PHASE THREE I Individual			
	R LAND & IMPROVEMENTS	T	2	Residential	Taxable Total:	139,700	308,700	0	448,400
139300	0413143 5 13 SE-8-20-2-5 5,625 Sq. Feet 138 WILLOW RIDGE CRESCENT					WILLOW RIDGE PHASE THREE I Individual			
	R LAND & IMPROVEMENTS	T	2	Residential	Taxable Total:	135,000	277,400	0	412,400
139400	0413143 5 14 SE-8-20-2-5 5,852 Sq. Feet 142 WILLOW RIDGE CRESCENT					WILLOW RIDGE PHASE THREE I Individual			
	R LAND & IMPROVEMENTS	T	2	Residential	Taxable Total:	139,700	282,000	0	421,700
139500	0413143 5 15 SE-8-20-2-5 6,077 Sq. Feet 146 WILLOW RIDGE CRESCENT					WILLOW RIDGE PHASE THREE I Individual			
	R LAND & IMPROVEMENTS	T	2	Residential	Taxable Total:	144,900	272,800	0	417,700
139600	0413143 4 16 SE-8-20-2-5 5,774 Sq. Feet 136 WILLOW RIDGE MANOR S.W.					WILLOW RIDGE PHASE THREE I Individual			
	R LAND & IMPROVEMENTS	T	2	Residential	Taxable Total:	138,100	239,500	0	377,600
139700	0413143 4 17 SE-8-20-2-5 5,774 Sq. Feet 132 WILLOW RIDGE MANOR S.W.					WILLOW RIDGE PHASE THREE I Individual			
	R LAND & IMPROVEMENTS	T	2	Residential	Taxable Total:	138,100	286,000	0	424,100
139800	0413143 4 18 SE-8-20-2-5 5,768 Sq. Feet 128 WILLOW RIDGE MANOR S.W.					WILLOW RIDGE PHASE THREE I Individual			
	R LAND & IMPROVEMENTS	T	2	Residential	Taxable Total:	137,900	228,100	0	366,000
139900	0413143 4 19 SE-8-20-2-5 5,774 Sq. Feet 124 WILLOW RIDGE MANOR S.W.					WILLOW RIDGE PHASE THREE I Individual			
	R LAND & IMPROVEMENTS	T	2	Residential	Taxable Total:	138,100	240,700	0	378,800
140000	0413143 4 20 SE-8-20-2-5 5,686 Sq. Feet 120 WILLOW RIDGE MANOR S.W.					WILLOW RIDGE PHASE THREE I Individual			
	R LAND & IMPROVEMENTS	T	2	Residential	Taxable Total:	136,300	241,200	0	377,500



## 2022 Assessment Roll for 2023 Taxation

Assessment Year: 2022  
Tax Year: 2023

Roll	Legal Address				Land	Impr.	Other	Total
140100	0413143 4 21 SE-8-20-2-5 5,633 Sq. Feet 116 WILLOW RIDGE MANOR S.W.				WILLOW RIDGE PHASE THREE I Individual			
	R LAND & IMPROVEMENTS	T	2	Residential	Taxable Total:	135,200	215,900	0 351,100
140200	0514068 4 22 SE-8-20-2-5 5,643 Sq. Feet 112 WILLOW RIDGE MANOR S.W.				WILLOW RIDGE PHASE 4 I Individual			
	R LAND & IMPROVEMENTS	T	2	Residential	Taxable Total:	135,400	282,700	0 418,100
140300	0514068 4 23 SE-8-20-2-5 5,650 Sq. Feet 108 WILLOW RIDGE MANOR S.W.				WILLOW RIDGE PHASE 4 I Individual			
	R LAND & IMPROVEMENTS	T	2	Residential	Taxable Total:	135,500	290,500	0 426,000
140400	0514068 4 24 SE-8-20-2-5 5,656 Sq. Feet 104 WILLOW RIDGE MANOR S.W.				WILLOW RIDGE PHASE 4 I Individual			
	R LAND & IMPROVEMENTS	T	2	Residential	Taxable Total:	135,600	269,900	0 405,500
140500	0514068 4 25 SE-8-20-2-5 6,238 Sq. Feet 100 WILLOW RIDGE MANOR S.W.				WILLOW RIDGE PHASE 4 I Individual			
	R LAND & IMPROVEMENTS	T	2	Residential	Taxable Total:	148,700	317,700	0 466,400
140600	0514068 7 3 SE-8-20-2-5 5,816 Sq. Feet 311 WILLOW RIDGE WAY S.W.				WILLOW RIDGE PHASE 4 I Individual			
	R LAND & IMPROVEMENTS	T	2	Residential	Taxable Total:	138,900	318,900	0 457,800
140700	0514068 7 4 SE-8-20-2-5 5,801 Sq. Feet 315 WILLOW RIDGE WAY S.W.				WILLOW RIDGE PHASE 4 I Individual			
	R LAND & IMPROVEMENTS	T	2	Residential	Taxable Total:	138,600	336,000	0 474,600
140800	0514068 7 5 SE-8-20-2-5 5,801 Sq. Feet 319 WILLOW RIDGE WAY S.W.				WILLOW RIDGE PHASE 4 I Individual			
	R LAND & IMPROVEMENTS	T	2	Residential	Taxable Total:	138,600	338,200	0 476,800
140900	0514068 7 6 SE-8-20-2-5 5,801 Sq. Feet 323 WILLOW RIDGE WAY S.W.				WILLOW RIDGE PHASE 4 I Individual			
	R LAND & IMPROVEMENTS	T	2	Residential	Taxable Total:	138,600	390,500	0 529,100
141000	0514068 7 7 SE-8-20-2-5 5,801 Sq. Feet 100 WILLOW RIDGE CLOSE S.W.				WILLOW RIDGE PHASE 4 I Individual			
	R LAND & IMPROVEMENTS	T	2	Residential	Taxable Total:	138,600	320,100	0 458,700
141100	0514068 7 8 SE-8-20-2-5 5,801 Sq. Feet 104 WILLOW RIDGE CLOSE S.W.				WILLOW RIDGE PHASE 4 I Individual			
	R LAND & IMPROVEMENTS	T	2	Residential	Taxable Total:	138,600	283,900	0 422,500



## 2022 Assessment Roll for 2023 Taxation

Assessment Year: 2022  
Tax Year: 2023

Roll	Legal Address					Land	Impr.	Other	Total
141200	0514068 7 9 SE-8-20-2-5 5,801 Sq. Feet 108 WILLOW RIDGE CLOSE S.W.					WILLOW RIDGE PHASE 4 I Individual			
	R LAND & IMPROVEMENTS	T	2	Residential	Taxable Total:	138,600	326,900	0	465,500
141300	0514068 7 10 SE-8-20-2-5 5,690 Sq. Feet 112 WILLOW RIDGE CLOSE S.W.					WILLOW RIDGE PHASE 4 I Individual			
	R LAND & IMPROVEMENTS	T	2	Residential	Taxable Total:	136,300	351,900	0	488,200
141400	0514068 7 11 SE-8-20-2-5 5,160 Sq. Feet 116 WILLOW RIDGE CLOSE S.W.					WILLOW RIDGE PHASE 4 I Individual			
	R LAND & IMPROVEMENTS	T	2	Residential	Taxable Total:	125,500	324,900	0	450,400
141500	0514068 7 12 SE-8-20-2-5 7,125 Sq. Feet 120 WILLOW RIDGE CLOSE S.W.					WILLOW RIDGE PHASE 4 I Individual			
	R LAND & IMPROVEMENTS	T	2	Residential	Taxable Total:	168,300	383,300	0	551,600
141600	0514068 7 13 SE-8-20-2-5 7,560 Sq. Feet 124 WILLOW RIDGE CLOSE S.W.					WILLOW RIDGE PHASE 4 I Individual			
	R LAND & IMPROVEMENTS	T	2	Residential	Taxable Total:	175,200	314,600	0	489,800
141700	0514068 7 14 SE-8-20-2-5 6,303 Sq. Feet 128 WILLOW RIDGE CLOSE S.W.					WILLOW RIDGE PHASE 4 I Individual			
	R LAND & IMPROVEMENTS	T	2	Residential	Taxable Total:	150,200	302,500	0	452,700
141800	0514068 7 15 SE-8-20-2-5 8,350 Sq. Feet 132 WILLOW RIDGE CLOSE S.W.					WILLOW RIDGE PHASE 4 I Individual			
	R LAND & IMPROVEMENTS	T	2	Residential	Taxable Total:	187,700	336,300	0	524,000
141900	0514068 7 16 SE-8-20-2-5 5,789 Sq. Feet 136 WILLOW RIDGE WAY S.W.					WILLOW RIDGE PHASE 4 I Individual			
	R LAND & IMPROVEMENTS	T	2	Residential	Taxable Total:	138,400	266,400	0	404,800
142000	0514068 7 17 SE-8-20-2-5 5,167 Sq. Feet 140 WILLOW RIDGE CLOSE S.W.					WILLOW RIDGE PHASE 4 I Individual			
	R LAND & IMPROVEMENTS	T	2	Residential	Taxable Total:	125,700	266,800	0	392,500
142100	0514068 7 18 SE-8-20-2-5 5,020 Sq. Feet 144 WILLOW RIDGE CLOSE S.W.					WILLOW RIDGE PHASE 4 I Individual			
	R LAND & IMPROVEMENTS	T	2	Residential	Taxable Total:	122,700	281,700	0	404,400
142200	0514068 7 19 SE-8-20-2-5 5,414 Sq. Feet 148 WILLOW RIDGE CLOSE S.W.					WILLOW RIDGE PHASE 4 I Individual			
	R LAND & IMPROVEMENTS	T	2	Residential	Taxable Total:	130,700	356,200	0	486,900



## 2022 Assessment Roll for 2023 Taxation

Assessment Year: 2022  
Tax Year: 2023

Roll	Legal Address					Land	Impr.	Other	Total	
142300	0514068 7 20 SE-8-20-2-5 5,414 Sq. Feet 152 WILLOW RIDGE CLOSE S.W.					WILLOW RIDGE PHASE 4 I Individual				
	R LAND & IMPROVEMENTS	T	2	Residential		Taxable Total:	130,700	282,800	0	413,500
142400	0514068 7 21 SE-8-20-2-5 5,305 Sq. Feet 156 WILLOW RIDGE CLOSE S.W.					WILLOW RIDGE PHASE 4 I Individual				
	R LAND & IMPROVEMENTS	T	2	Residential		Taxable Total:	128,500	263,000	0	391,500
143000	0613910 6 23 SE-8-20-2-5 5,687 Sq. Feet 204 Willow Ridge Manor S.W.					Willow Ridge Phase 5 I Individual				
	R LAND & IMPROVEMENTS	T	2	Residential		Taxable Total:	154,900	332,700	0	487,600
143100	0613910 6 24 SE-8-20-2-5 5,767 Sq. Feet 208 Willow Ridge Manor S.W.					Willow Ridge Phase 5 I Individual				
	R LAND & IMPROVEMENTS	T	2	Residential		Taxable Total:	156,700	324,600	0	481,300
143200	0613910 6 25 SE-8-20-2-5 5,894 Sq. Feet 212 Willow Ridge Manor S.W.					Willow Ridge Phase 5 I Individual				
	R LAND & IMPROVEMENTS	T	2	Residential		Taxable Total:	153,500	365,300	0	518,800
143300	0613910 6 26 SE-8-20-2-5 6,046 Sq. Feet 216 Willow Ridge Manor S.W.					Willow Ridge Phase 5 I Individual				
	R LAND & IMPROVEMENTS	T	2	Residential		Taxable Total:	163,900	420,600	0	584,500
143400	0613910 6 27 SE-8-20-2-5 5,946 Sq. Feet 220 Willow Ridge Manor S.W.					Willow Ridge Phase 5 I Individual				
	R LAND & IMPROVEMENTS	T	2	Residential		Taxable Total:	161,300	398,500	0	559,800
143500	0613910 6 28 SE-8-20-2-5 5,876 Sq. Feet 224 Willow Ridge Manor S.W.					Willow Ridge Phase 5 I Individual				
	R LAND & IMPROVEMENTS	T	2	Residential		Taxable Total:	153,100	361,200	0	514,300
143600	0613910 6 29 SE-8-20-2-5 5,803 Sq. Feet 228 Willow Ridge Manor S.W.					Willow Ridge Manor S.W. I Individual				
	R LAND & IMPROVEMENTS	T	2	Residential		Taxable Total:	157,500	335,500	0	493,000
143700	0613910 6 30 SE-8-20-2-5 5,747 Sq. Feet 232 Willow Ridge Manor S.W.					Willow Ridge Phase 5 I Individual				
	R LAND & IMPROVEMENTS	T	2	Residential		Taxable Total:	156,300	332,000	0	488,300
143800	0613910 6 31 SE-8-20-2-5 5,681 Sq. Feet 236 Willow Ridge Manor S.W.					Willow Ridge Phase 5 I Individual				
	R LAND & IMPROVEMENTS	T	2	Residential		Taxable Total:	154,700	354,300	0	509,000



## 2022 Assessment Roll for 2023 Taxation

Assessment Year: 2022  
Tax Year: 2023

Roll	Legal Address					Land	Impr.	Other	Total
143900	0613910 6 32 SE-8-20-2-5 5,616 Sq. Feet 240 Willow Ridge Manor S.W.					Willow Ridge Phase 5 I Individual			
	R LAND & IMPROVEMENTS	T	2	Residential	Taxable Total:	147,100	348,700	0	495,800
144000	0613910 6 33 SE-8-20-2-5 6,248 Sq. Feet 244 Willow Ridge Manor S.W.					Willow Ridge Phase 5 I Individual			
	R LAND & IMPROVEMENTS	T	2	Residential	Taxable Total:	169,200	421,700	0	590,900
144100	0613910 6 34MR SE-8-20-2-5 10,548 Sq. Feet 248 Willow Ridge Manor S.W.					Willow Ridge Phase 5 M Municipal			
	NR LAND	E	28	Municipal Reserve	Exempt Total:	206,100	0	0	206,100
144200	0613910 7 63 SE-8-20-2-5 7,439 Sq. Feet 251 Willow Ridge Manor S.W.					Willow Ridge Phase 5 I Individual			
	R LAND & IMPROVEMENTS	T	2	Residential	Taxable Total:	204,800	396,500	0	601,300
144300	0613910 7 62 SE-8-20-2-5 7,420 Sq. Feet 255 Willow Ridge Manor S.W.					Willow Ridge Phase 5 I Individual			
	R LAND & IMPROVEMENTS	T	2	Residential	Taxable Total:	188,700	497,400	0	686,100
144400	0613910 7 61 SE-8-20-2-5 7,343 Sq. Feet 259 Willow Ridge Manor S.W.					Willow Ridge Phase 5 I Individual			
	R LAND & IMPROVEMENTS	T	2	Residential	Taxable Total:	187,400	326,900	0	514,300
144500	0613910 7 60 SE-8-20-2-5 7,583 Sq. Feet 263 Willow Ridge Manor S.W.					Willow Ridge Phase 5 I Individual			
	R LAND & IMPROVEMENTS	T	2	Residential	Taxable Total:	191,500	316,800	0	508,300
144600	0613910 7 59 SE-8-20-2-5 10,290 Sq. Feet 267 Willow Ridge Manor S.W.					Willow Ridge Phase 5 I Individual			
	R LAND & IMPROVEMENTS	T	2	Residential	Taxable Total:	205,800	355,100	0	560,900
144700	0613910 7 58 SE-8-20-2-5 9,547 Sq. Feet 271 Willow Ridge Manor S.W.					Willow Ridge Phase 5 I Individual			
	R LAND & IMPROVEMENTS	T	2	Residential	Taxable Total:	199,300	296,800	0	496,100
144800	0613910 7 57 SE-8-20-2-5 5,353 Sq. Feet 275 Willow Ridge Manor S.W.					Willow Ridge Phase 5 I Individual			
	R LAND & IMPROVEMENTS	T	2	Residential	Taxable Total:	129,500	376,400	0	505,900
144900	0613910 7 56 SE-8-20-2-5 5,590 Sq. Feet 279 Willow Ridge Manor S.W.					Willow Ridge Phase 5 I Individual			
	R LAND & IMPROVEMENTS	T	2	Residential	Taxable Total:	134,300	366,500	0	500,800





## 2022 Assessment Roll for 2023 Taxation

Assessment Year: 2022  
Tax Year: 2023

Roll	Legal Address					Land	Impr.	Other	Total
145000	0613910 7 55 SE-8-20-2-5 283 Willow Ridge Manor S.W.	5,606 Sq. Feet				Willow Ridge Phase 5 I Individual			
	R LAND & IMPROVEMENTS		T	2	Residential	Taxable Total:	134,600	307,800	0
145100	0613910 7 54 SE-8-20-2-5 287 Willow Ridge Manor S.W.	5,621 Sq. Feet				Willow Ridge Phase 5 I Individual			442,400
	R LAND & IMPROVEMENTS		T	2	Residential	Taxable Total:	134,900	340,000	0
145200	0613910 7 53 SE-8-20-2-5 291 Willow Ridge Manor S.W.	5,637 Sq. Feet				Willow Ridge Phase 5 I Individual			474,900
	R LAND & IMPROVEMENTS		T	2	Residential	Taxable Total:	135,300	367,700	0
145300	0613910 7 52 SE-8-20-2-5 295 Willow Ridge Manor S.W.	5,652 Sq. Feet				Willow Ridge Phase 5 I Individual			503,000
	R LAND & IMPROVEMENTS		T	2	Residential	Taxable Total:	135,600	388,400	0
145400	0613910 7 51 SE-8-20-2-5 299 Willow Ridge Manor S.W.	5,671 Sq. Feet				Willow Ridge Phase 5 I Individual			524,000
	R LAND & IMPROVEMENTS		T	2	Residential	Taxable Total:	136,000	311,400	0
145500	0613910 7 50 SE-8-20-2-5 303 Willow Ridge Manor S.W.	5,684 Sq. Feet				Willow Ridge Phase 5 I Individual			447,400
	R LAND & IMPROVEMENTS		T	2	Residential	Taxable Total:	136,200	306,100	0
145600	0613910 7 49 SE-8-20-2-5 307 Willow Ridge Manor S.W.	5,699 Sq. Feet				Willow Ridge Phase 5 I Individual			442,300
	R LAND & IMPROVEMENTS		T	2	Residential	Taxable Total:	136,500	276,400	0
145700	0613910 7 48 SE-8-20-2-5 311 Willow Ridge Manor S.W.	5,684 Sq. Feet				Willow Ridge Phase 5 I Individual			412,900
	R LAND & IMPROVEMENTS		T	2	Residential	Taxable Total:	136,200	357,100	0
145800	0613910 7 47 SE-8-20-2-5 315 Willow Ridge Manor S.W.	5,520 Sq. Feet				Willow Ridge Phase 5 I Individual			493,300
	R LAND & IMPROVEMENTS		T	2	Residential	Taxable Total:	132,900	309,900	0
145900	0613910 7 46 SE-8-20-2-5 319 Willow Ridge Manor S.W.	7,496 Sq. Feet				Willow Ridge Phase 5 I Individual			442,800
	R LAND & IMPROVEMENTS		T	2	Residential	Taxable Total:	174,200	269,300	0
146000	0613910 7 45 SE-8-20-2-5 320 Willow Ridge Manor S.W.	8,630 Sq. Feet				Willow Ridge Phase 5 I Individual			443,500
	R LAND & IMPROVEMENTS		T	2	Residential	Taxable Total:	191,200	324,400	0
									515,600



# 2022 Assessment Roll for 2023 Taxation

Assessment Year: 2022  
Tax Year: 2023

Roll	Legal Address					Land	Impr.	Other	Total
146100	0613910 7 44 SE-8-20-2-5 5,488 Sq. Feet 324 Willow Ridge Manor S.W.					Willow Ridge Phase 5 I Individual			
	R LAND & IMPROVEMENTS	T	2	Residential		Taxable Total:	132,200	295,600	0 427,800
146200	0613910 7 43 SE-8-20-2-5 5,446 Sq. Feet 328 Willow Ridge Manor S.W.					Willow Ridge Phase 5 I Individual			
	R LAND & IMPROVEMENTS	T	2	Residential		Taxable Total:	131,400	315,500	0 446,900
146300	0613910 7 42 SE-8-20-2-5 5,436 Sq. Feet 332 Willow Ridge Manor S.W.					Willow Ridge Phase 5 I Individual			
	R LAND & IMPROVEMENTS	T	2	Residential		Taxable Total:	131,200	343,300	0 474,500
146400	0613910 7 41 SE-8-20-2-5 5,451 Sq. Feet 336 Willow Ridge Manor S.W.					Willow Ridge Phase 5 I Individual			
	R LAND & IMPROVEMENTS	T	2	Residential		Taxable Total:	131,500	268,400	0 399,900
146500	0613910 7 40 SE-8-20-2-5 5,546 Sq. Feet 340 Willow Ridge Manor S.W.					Willow Ridge Phase 5 I Individual			
	R LAND & IMPROVEMENTS	T	2	Residential		Taxable Total:	133,400	299,900	0 433,300
146600	0613910 7 39 SE-8-20-2-5 5,826 Sq. Feet 344 Willow Ridge Manor S.W.					Willow Ridge Phase 5 I Individual			
	R LAND & IMPROVEMENTS	T	2	Residential		Taxable Total:	139,100	303,100	0 442,200
146700	0613910 7 38 SE-8-20-2-5 6,379 Sq. Feet 348 Willow Ridge Manor S.W.					Willow Ridge Phase 5 I Individual			
	R LAND & IMPROVEMENTS	T	2	Residential		Taxable Total:	151,900	346,800	0 498,700
146800	0613910 7 37 SE-8-20-2-5 6,663 Sq. Feet 352 Willow Ridge Manor S.W.					Willow Ridge Phase 5 I Individual			
	R LAND & IMPROVEMENTS	T	2	Residential		Taxable Total:	158,500	291,400	0 449,900
146900	0613910 7 36 SE-8-20-2-5 7,350 Sq. Feet 356 Willow Ridge Manor S.W.					Willow Ridge Phase 5 I Individual			
	R LAND & IMPROVEMENTS	T	2	Residential		Taxable Total:	171,900	256,400	0 428,300
147000	0613910 7 35 SE-8-20-2-5 6,594 Sq. Feet 360 Willow Ridge Manor S.W.					Willow Ridge Phase 5 I Individual			
	R LAND & IMPROVEMENTS	T	2	Residential		Taxable Total:	156,900	275,700	0 432,600
147100	0613910 8 1 SE-8-20-2-5 6,505 Sq. Feet 347 Willow Ridge Manor S.W.					Willow Ridge Phase 5 I Individual			
	R LAND & IMPROVEMENTS	T	2	Residential		Taxable Total:	154,800	392,400	0 547,200



# 2022 Assessment Roll for 2023 Taxation

Assessment Year: 2022  
Tax Year: 2023

Roll	Legal Address					Land	Impr.	Other	Total
147200	0613910 8 2 SE-8-20-2-5 5,154 Sq. Feet 343 Willow Ridge Manor S.W.					Willow Ridge Phase 5 I Individual			
	R LAND & IMPROVEMENTS	T	2	Residential	Taxable Total:	125,400	386,100	0	511,500
147300	0613910 8 3 SE-8-20-2-5 5,816 Sq. Feet 339 Willow Ridge Manor S.W.					Willow Ridge Phase 5 I Individual			
	R LAND & IMPROVEMENTS	T	2	Residential	Taxable Total:	138,900	339,500	0	478,400
147400	0613910 8 4 SE-8-20-2-5 5,829 Sq. Feet 335 Willow Ridge Manor S.W.					Willow Ridge Phase 5 I Individual			
	R LAND & IMPROVEMENTS	T	2	Residential	Taxable Total:	139,200	363,800	0	503,000
147500	0613910 8 5 SE-8-20-2-5 5,847 Sq. Feet 331 Willow Ridge Manor S.W.					Willow Ridge Phase 5 I Individual			
	R LAND & IMPROVEMENTS	T	2	Residential	Taxable Total:	139,600	334,300	0	473,900
147600	0613910 8 6 SE-8-20-2-5 5,847 Sq. Feet 327 Willow Ridge Manor S.W.					Willow Ridge Phase 5 I Individual			
	R LAND & IMPROVEMENTS	T	2	Residential	Taxable Total:	139,600	348,800	0	488,400
147700	0613910 8 7 SE-8-20-2-5 6,019 Sq. Feet 323 Willow Ridge Manor S.W.					Willow Ridge Phase 5 I Individual			
	R LAND	T	1	Residential Vacant	Taxable Total:	143,600	0	0	143,600
147800	0613910 8 8 SE-8-20-2-5 5,834 Sq. Feet 120 Willow Ridge Link S.W.					Willow Ridge Phase 5 I Individual			
	R LAND & IMPROVEMENTS	T	2	Residential	Taxable Total:	139,300	280,200	0	419,500
147900	0613910 8 9 SE-8-20-2-5 5,414 Sq. Feet 116 Willow Ridge Link S.W.					Willow Ridge Phase 5 I Individual			
	R LAND & IMPROVEMENTS	T	2	Residential	Taxable Total:	130,700	309,900	0	440,600
148000	0613910 8 10 SE-8-20-2-5 5,414 Sq. Feet 112 Willow Ridge Link S.W.					Willow Ridge Phase 5 I Individual			
	R LAND & IMPROVEMENTS	T	2	Residential	Taxable Total:	130,700	314,400	0	445,100
148100	0613910 8 11 SE-8-20-2-5 5,622 Sq. Feet 108 Willow Ridge Link S.W.					Willow Ridge Phase 5 I Individual			
	R LAND & IMPROVEMENTS	T	2	Residential	Taxable Total:	134,900	306,900	0	441,800
148200	0613910 8 12 SE-8-20-2-5 5,726 Sq. Feet 104 Willow Ridge Link S.W.					Willow Ridge Phase 5 I Individual			
	R LAND & IMPROVEMENTS	T	2	Residential	Taxable Total:	137,100	367,600	0	504,700



# 2022 Assessment Roll for 2023 Taxation

Assessment Year: 2022  
Tax Year: 2023

Roll	Legal Address					Land	Impr.	Other	Total
148300	0613910 8 13 SE-8-20-2-5 5,419 Sq. Feet 100 Willow Ridge Link S.W.					Willow Ridge Phase 5 I Individual			
	R LAND & IMPROVEMENTS	T	2	Residential		Taxable Total: 130,800	298,000	0	428,800
148400	0613910 9 1 SE-8-20-2-5 5,500 Sq. Feet 101 Willow Ridge Link S.W.					Willow Ridge Phase 5 I Individual			
	R LAND & IMPROVEMENTS	T	2	Residential		Taxable Total: 132,500	302,400	0	434,900
148500	0613910 9 2 SE-8-20-2-5 6,526 Sq. Feet 105 Willow Ridge Link S.W.					Willow Ridge Phase 5 I Individual			
	R LAND & IMPROVEMENTS	T	2	Residential		Taxable Total: 155,300	370,400	0	525,700
148600	0613910 9 3 SE-8-20-2-5 6,311 Sq. Feet 109 Willow Ridge Link S.W.					Willow Ridge Phase 5 I Individual			
	R LAND & IMPROVEMENTS	T	2	Residential		Taxable Total: 150,300	330,800	0	481,100
148700	0613910 9 4 SE-8-20-2-5 5,953 Sq. Feet 113 Willow Ridge Link S.W.					Willow Ridge Phase 5 I Individual			
	R LAND & IMPROVEMENTS	T	2	Residential		Taxable Total: 142,100	343,600	0	485,700
148800	0613910 9 5 SE-8-20-2-5 5,408 Sq. Feet 260 Willow Ridge Manor S.W.					Willow Ridge Phase 5 I Individual			
	R LAND & IMPROVEMENTS	T	2	Residential		Taxable Total: 130,600	330,000	0	460,600
148900	0613910 9 6 SE-8-20-2-5 5,485 Sq. Feet 256 Willow Ridge Manor S.W.					Willow Ridge Phase 5 I Individual			
	R LAND & IMPROVEMENTS	T	2	Residential		Taxable Total: 132,200	295,000	0	427,200
149000	0613910 9 7 SE-8-20-2-5 5,324 Sq. Feet 252 Willow Ridge Manor S.W.					Willow Ridge Phase 5 I Individual			
	R LAND & IMPROVEMENTS	T	2	Residential		Taxable Total: 128,900	265,000	0	393,900
149100	0910930 10 1 SE-8-20-2-5 6,572 Sq. Feet 305 RIVERWOOD CRESCENT SW					I Individual			
	R LAND & IMPROVEMENTS	T	2	Residential		Taxable Total: 170,600	349,300	0	519,900
149200	0910930 10 2 SE-8-20-2-5 5,630 Sq. Feet 301 RIVERWOOD CRESCENT SW					I Individual			
	R LAND & IMPROVEMENTS	T	2	Residential		Taxable Total: 147,400	318,100	0	465,500
149300	0910930 10 3 SE-8-20-2-5 5,413 Sq. Feet 297 RIVERWOOD CRESCENT SW					I Individual			
	R LAND & IMPROVEMENTS	T	2	Residential		Taxable Total: 148,500	350,200	0	498,700



# 2022 Assessment Roll for 2023 Taxation

Assessment Year: 2022  
Tax Year: 2023

Roll	Legal Address					Land	Impr.	Other	Total
149400	0910930 10 4 SE-8-20-2-5 5,419 Sq. Feet 293 RIVERWOOD CRESCENT SW				I Individual				
	R LAND & IMPROVEMENTS	T	2	Residential	Taxable Total:	148,600	473,100	0	621,700
149500	0910930 10 5 SE-8-20-2-5 5,619 Sq. Feet 289 RIVERWOOD CRESCENT SW				I Individual				
	R LAND & IMPROVEMENTS	T	2	Residential	Taxable Total:	147,200	395,900	0	543,100
149600	0910930 10 6 SE-8-20-2-5 5,552 Sq. Feet 285 RIVERWOOD CRESCENT SW				I Individual				
	R LAND & IMPROVEMENTS	T	2	Residential	Taxable Total:	151,700	375,600	0	527,300
149700	0910930 10 7 SE-8-20-2-5 5,674 Sq. Feet 281 RIVERWOOD CRESCENT SW				I Individual				
	R LAND & IMPROVEMENTS	T	2	Residential	Taxable Total:	148,400	423,900	0	572,300
149800	0910930 11 10 SE-8-20-2-5 7,383 Sq. Feet 137 RIVERWOOD WAY SW				I Individual				
	R LAND & IMPROVEMENTS	T	2	Residential	Taxable Total:	188,000	448,900	0	636,900
149900	0910930 11 9 SE-8-20-2-5 5,631 Sq. Feet 133 RIVERWOOD WAY SW				I Individual				
	R LAND & IMPROVEMENTS	T	2	Residential	Taxable Total:	153,600	263,800	0	417,400
150000	0910930 11 8 SE-8-20-2-5 5,631 Sq. Feet 129 RIVERWOOD WAY SW				I Individual				
	R LAND & IMPROVEMENTS	T	2	Residential	Taxable Total:	153,600	326,200	0	479,800
150100	0910930 11 7 SE-8-20-2-5 6,031 Sq. Feet 125 RIVERWOOD WAY SW				I Individual				
	R LAND & IMPROVEMENTS	T	2	Residential	Taxable Total:	157,000	317,100	0	474,100
150200	0910930 11 6 SE-8-20-2-5 6,049 Sq. Feet 121 RIVERWOOD WAY SW				I Individual				
	R LAND & IMPROVEMENTS	T	2	Residential	Taxable Total:	157,400	322,200	0	479,600
150300	0910930 11 5 SE-8-20-2-5 5,556 Sq. Feet 117 RIVERWOOD WAY SW				I Individual				
	R LAND & IMPROVEMENTS	T	2	Residential	Taxable Total:	145,700	357,100	0	502,800
150400	0910930 11 4 SE-8-20-2-5 5,535 Sq. Feet 113 RIVERWOOD WAY SW				I Individual				
	R LAND & IMPROVEMENTS	T	2	Residential	Taxable Total:	145,300	326,300	0	471,600



## 2022 Assessment Roll for 2023 Taxation

Assessment Year: 2022  
Tax Year: 2023

Roll	Legal Address					Land	Impr.	Other	Total
150500	0910930 11 3 SE-8-20-2-5 5,612 Sq. Feet 109 RIVERWOOD WAY SW				I Individual				
	R LAND & IMPROVEMENTS	T	2	Residential	Taxable Total:	147,000	277,200	0	424,200
150600	0910930 11 2 SE-8-20-2-5 5,691 Sq. Feet 105 RIVERWOOD WAY SW				I Individual				
	R LAND & IMPROVEMENTS	T	2	Residential	Taxable Total:	148,800	293,700	0	442,500
150700	0910930 11 1 SE-8-20-2-5 5,754 Sq. Feet 101 RIVERWOOD WAY SW				I Individual				
	R LAND & IMPROVEMENTS	T	2	Residential	Taxable Total:	150,200	368,800	0	519,000
150800	0910930 10 62 SE-8-20-2-5 5,264 Sq. Feet 122 RIVERWOOD CRESCENT SW				I Individual				
	R LAND & IMPROVEMENTS	T	2	Residential	Taxable Total:	150,800	385,800	0	536,600
150900	0910930 10 63 SE-8-20-2-5 6,168 Sq. Feet 118 RIVERWOOD CRESCENT SW				I Individual				
	R LAND & IMPROVEMENTS	T	2	Residential	Taxable Total:	173,800	408,800	0	582,600
151000	0910930 10 64 SE-8-20-2-5 7,102 Sq. Feet 114 RIVERWOOD CRESCENT SW				I Individual				
	R LAND & IMPROVEMENTS	T	2	Residential	Taxable Total:	198,500	451,200	0	649,700
151100	0910930 10 65 SE-8-20-2-5 8,680 Sq. Feet 110 RIVERWOOD CRESCENT SW				I Individual				
	R LAND & IMPROVEMENTS	T	2	Residential	Taxable Total:	209,100	395,400	0	604,500
151200	0910930 10 66 SE-8-20-2-5 7,115 Sq. Feet 106 RIVERWOOD CRESCENT SW				I Individual				
	R LAND & IMPROVEMENTS	T	2	Residential	Taxable Total:	175,800	373,800	0	549,600
151300	0910930 10 67 SE-8-20-2-5 6,540 Sq. Feet 102 RIVERWOOD CRESCENT SW				I Individual				
	R LAND & IMPROVEMENTS	T	2	Residential	Taxable Total:	162,700	358,800	0	521,500
151400	0910930 10 68 SE-8-20-2-5 6,067 Sq. Feet 729 3RD STREET SW				I Individual				
	R LAND & IMPROVEMENTS	T	2	Residential	Taxable Total:	138,100	400,100	0	538,200
151500	0910930 10 69 SE-8-20-2-5 5,645 Sq. Feet 725 3RD STREET SW				I Individual				
	R LAND & IMPROVEMENTS	T	2	Residential	Taxable Total:	147,700	384,300	0	532,000



# 2022 Assessment Roll for 2023 Taxation

Assessment Year: 2022  
Tax Year: 2023

Roll	Legal Address					Land	Impr.	Other	Total
151600	0910930 10 70 SE-8-20-2-5 5,645 Sq. Feet 721 3RD STREET SW				I Individual				
	R LAND & IMPROVEMENTS	T	2	Residential	Taxable Total:	141,600	314,900	0	456,500
151700	0910930 10 71 SE-8-20-2-5 5,499 Sq. Feet 717 3RD STREET SW				I Individual				
	R LAND & IMPROVEMENTS	T	2	Residential	Taxable Total:	138,500	381,600	0	520,100
151800	0910930 10 72 SE-8-20-2-5 5,145 Sq. Feet 6 RIVERWOOD CLOSE SW				I Individual				
	R LAND & IMPROVEMENTS	T	2	Residential	Taxable Total:	142,300	314,800	0	457,100
151900	0910930 10 73 SE-8-20-2-5 7,801 Sq. Feet 5 RIVERWOOD CLOSE SW				I Individual				
	R LAND & IMPROVEMENTS	T	2	Residential	Taxable Total:	179,000	389,000	0	568,000
152000	0910930 10 74 SE-8-20-2-5 7,305 Sq. Feet 4 RIVERWOOD CLOSE SW				I Individual				
	R LAND & IMPROVEMENTS	T	2	Residential	Taxable Total:	186,700	473,100	0	659,800
152100	0910930 10 75 SE-8-20-2-5 7,469 Sq. Feet 3 RIVERWOOD CLOSE SW				I Individual				
	R LAND & IMPROVEMENTS	T	2	Residential	Taxable Total:	189,500	371,600	0	561,100
152200	0910930 10 76 SE-8-20-2-5 9,097 Sq. Feet 2 RIVERWOOD CLOSE SW				I Individual				
	R LAND & IMPROVEMENTS	T	2	Residential	Taxable Total:	213,100	413,200	0	626,300
152300	0910930 10 77 SE-8-20-2-5 8,337 Sq. Feet 1 RIVERWOOD CLOSE SW				I Individual				
	R LAND & IMPROVEMENTS	T	2	Residential	Taxable Total:	170,400	523,000	0	693,400
152400	0910930 10 78 SE-8-20-2-5 6,585 Sq. Feet 713 3RD STREET SW				I Individual				
	R LAND & IMPROVEMENTS	T	2	Residential	Taxable Total:	170,900	311,700	0	482,600
152500	0910930 10 79 SE-8-20-2-5 6,689 Sq. Feet 709 3RD STREET SW				I Individual				
	R LAND & IMPROVEMENTS	T	2	Residential	Taxable Total:	173,500	289,100	0	462,600
152600	0910930 10 80 SE-8-20-2-5 6,906 Sq. Feet 705 3RD STREET SW				I Individual				
	R LAND & IMPROVEMENTS	T	2	Residential	Taxable Total:	171,500	388,600	0	560,100



## 2022 Assessment Roll for 2023 Taxation

Assessment Year: 2022  
Tax Year: 2023

Roll	Legal Address					Land	Impr.	Other	Total
152700	0910930 10 81 SE-8-20-2-5 6,679 Sq. Feet 701 3RD STREET SW				I Individual				
	R LAND & IMPROVEMENTS	T	2	Residential	Taxable Total:	173,300	355,600	0	528,900
152800	0910930 12 1 SE-8-20-2-5 6,356 Sq. Feet 801 3RD STREET SW				I Individual				
	R LAND & IMPROVEMENTS	T	2	Residential	Taxable Total:	158,300	300,400	0	458,700
152900	0910930 12 2 SE-8-20-2-5 5,896 Sq. Feet 805 3RD STREET SW				I Individual				
	R LAND & IMPROVEMENTS	T	2	Residential	Taxable Total:	147,200	324,600	0	471,800
153000	0910930 12 3 SE-8-20-2-5 5,824 Sq. Feet 809 3RD STREET SW				I Individual				
	R LAND & IMPROVEMENTS	T	2	Residential	Taxable Total:	145,400	378,600	0	524,000
153100	0910930 12 4 SE-8-20-2-5 5,964 Sq. Feet 813 3RD STREET SW				I Individual				
	R LAND & IMPROVEMENTS	T	2	Residential	Taxable Total:	148,800	349,100	0	497,900
153200	0910930 12 5 SE-8-20-2-5 6,255 Sq. Feet 817 3RD STREET SW				I Individual				
	R LAND & IMPROVEMENTS	T	2	Residential	Taxable Total:	155,800	344,700	0	500,500
153300	0910930 12 6 SE-8-20-2-5 6,007 Sq. Feet 821 3RD STREET SW				I Individual				
	R LAND & IMPROVEMENTS	T	2	Residential	Taxable Total:	149,800	357,300	0	507,100
153400	0910930 12 7 SE-8-20-2-5 6,613 Sq. Feet 825 3RD STREET SW				I Individual				
	R LAND & IMPROVEMENTS	T	2	Residential	Taxable Total:	157,300	349,900	0	507,200
153500	0910930 12 8 SE-8-20-2-5 5,537 Sq. Feet 132 RIVERWOOD WAY SW				PLAYGROUND M Municipal				
	NR LAND & IMPROVEMENTS	E	28	Municipal Reserve	Exempt Total:	139,300	25,000	0	164,300
153600	0910930 12 9 SE-8-20-2-5 5,631 Sq. Feet 128 RIVERWOOD WAY SW				PLAYGROUND M Municipal				
	NR LAND	E	28	Municipal Reserve	Exempt Total:	147,400	0	0	147,400
153700	0910930 12 10 SE-8-20-2-5 5,590 Sq. Feet 124 RIVERWOOD WAY SW				I Individual				
	R LAND & IMPROVEMENTS	T	2	Residential	Taxable Total:	140,400	300,200	0	440,600





# 2022 Assessment Roll for 2023 Taxation

Assessment Year: 2022  
Tax Year: 2023

Roll	Legal Address					Land	Impr.	Other	Total
153800	0910930 12 11 SE-8-20-2-5 5,248 Sq. Feet 120 RIVERWOOD WAY SW				I Individual				
	R LAND & IMPROVEMENTS	T	2	Residential	Taxable Total:	144,700	299,700	0	444,400
153900	0910930 12 12 SE-8-20-2-5 5,633 Sq. Feet 116 RIVERWOOD WAY SW				I Individual				
	R LAND & IMPROVEMENTS	T	2	Residential	Taxable Total:	147,500	332,500	0	480,000
154000	0910930 12 13 SE-8-20-2-5 5,748 Sq. Feet 112 RIVERWOOD WAY SW				I Individual				
	R LAND & IMPROVEMENTS	T	2	Residential	Taxable Total:	150,000	296,200	0	446,200
154100	0910930 12 14 SE-8-20-2-5 5,813 Sq. Feet 108 RIVERWOOD WAY SE				I Individual				
	R LAND & IMPROVEMENTS	T	2	Residential	Taxable Total:	151,500	271,000	0	422,500
154200	0910930 12 15 SE-8-20-2-5 5,878 Sq. Feet 104 RIVERWOOD WAY SW				I Individual				
	R LAND & IMPROVEMENTS	T	2	Residential	Taxable Total:	153,100	313,900	0	467,000
154300	0910930 12 16 SE-8-20-2-5 6,307 Sq. Feet 100 RIVERWOOD WAY SW				I Individual				
	R LAND & IMPROVEMENTS	T	2	Residential	Taxable Total:	163,900	374,400	0	538,300
154400	0910930 13 1 SE-8-20-2-5 8,238 Sq. Feet 824 3RD STREET SW				I Individual				
	R LAND & IMPROVEMENTS	T	2	Residential	Taxable Total:	194,400	465,700	0	660,100
154500	0910930 13 2 SE-8-20-2-5 6,070 Sq. Feet 820 3RD STREET SW				I Individual				
	R LAND & IMPROVEMENTS	T	2	Residential	Taxable Total:	164,500	417,900	0	582,400
154600	0910930 13 3 SE-8-20-2-5 5,964 Sq. Feet 816 3RD STREET SW				I Individual				
	R LAND & IMPROVEMENTS	T	2	Residential	Taxable Total:	155,300	396,300	0	551,600
154700	0910930 13 4 SE-8-20-2-5 6,852 Sq. Feet 1 RIVERWOOD RISE SW				I Individual				
	R LAND & IMPROVEMENTS	T	2	Residential	Taxable Total:	170,200	432,900	0	603,100
154800	0910930 13 5 SE-8-20-2-5 4,909 Sq. Feet 2 RIVERWOOD RISE SW				I Individual				
	R LAND & IMPROVEMENTS	T	2	Residential	Taxable Total:	142,300	350,400	0	492,700



## 2022 Assessment Roll for 2023 Taxation

Assessment Year: 2022  
Tax Year: 2023

Roll	Legal Address					Land	Impr.	Other	Total
154900	0910930 13 6 SE-8-20-2-5 4,859 Sq. Feet 3 RIVERWOOD RISE SW				I Individual				
	R LAND & IMPROVEMENTS	T	2	Residential	Taxable Total:	135,700	355,900	0	491,600
155000	0910930 13 7 SE-8-20-2-5 5,653 Sq. Feet 4 RIVERWOOD RISE SW				I Individual				
	R LAND & IMPROVEMENTS	T	2	Residential	Taxable Total:	147,900	331,300	0	479,200
155100	0910930 13 8 SE-8-20-2-5 5,438 Sq. Feet 5 RIVERWOOD RISE SW				I Individual				
	R LAND & IMPROVEMENTS	T	2	Residential	Taxable Total:	143,100	332,300	0	475,400
155200	0910930 13 9 SE-8-20-2-5 5,596 Sq. Feet 6 RIVERWOOD RISE SW				I Individual				
	R LAND & IMPROVEMENTS	T	2	Residential	Taxable Total:	146,600	380,500	0	527,100
155300	0910930 13 10 SE-8-20-2-5 6,245 Sq. Feet 7 RIVERWOOD RISE SW				I Individual				
	R LAND & IMPROVEMENTS	T	2	Residential	Taxable Total:	162,300	305,800	0	468,100
155400	0910930 13 11 SE-8-20-2-5 7,652 Sq. Feet 8 RIVERWOOD RISE SW				I Individual				
	R LAND & IMPROVEMENTS	T	2	Residential	Taxable Total:	184,700	345,400	0	530,100
155500	0910930 13 12 SE-8-20-2-5 5,808 Sq. Feet 812 3RD STREET SW				I Individual				
	R LAND & IMPROVEMENTS	T	2	Residential	Taxable Total:	157,600	391,000	0	548,600
155600	0910930 13 13 SE-8-20-2-5 5,978 Sq. Feet 808 3RD STREET SW				I Individual				
	R LAND & IMPROVEMENTS	T	2	Residential	Taxable Total:	149,100	268,900	0	418,000
155700	0910930 13 14 SE-8-20-2-5 5,913 Sq. Feet 804 3RD STREET SW				C Corporation				
	R LAND & IMPROVEMENTS	T	6	Residential Multi Family	Taxable Total:	154,000	419,600	0	573,600
155800	0910930 13 15 SE-8-20-2-5 13,650 Sq. Feet 730 3RD STREET SW				C Corporation				
	R LAND & IMPROVEMENTS	T	6	Residential Multi Family	Taxable Total:	218,900	765,700	0	984,600
155900	0910930 13 16MR SE-8-20-2-5 4.20 Acres WILLOW RIDGE PHASE 6A				M Municipal				
	NR LAND	E	28	Municipal Reserve	Exempt Total:	255,300	0	0	255,300



# 2022 Assessment Roll for 2023 Taxation

Assessment Year: 2022  
Tax Year: 2023

Roll	Legal Address						Land	Impr.	Other	Total
156000	0910930 13 17ER SE-8-20-2-5 1.55 Acres WILLOW RIDGE PHASE 6A					M Municipal				
	NR LAND	E	28	Municipal Reserve	Exempt Total:		160,000	0	0	160,000
156100	0910930 10 82ER SE-8-20-2-5 2.16 Acres WILLOW RIDGE PHASE 6A					M Municipal				
	NR LAND	E	28	Municipal Reserve	Exempt Total:		181,900	0	0	181,900
156200	0910930 10 86MR SE-8-20-2-5 31,368 Sq. Feet WILLOW RIDGE PHASE 6A					M Municipal				
	NR LAND	E	28	Municipal Reserve	Exempt Total:		130,100	0	0	130,100
156300	0910930 10 87PUL SE-8-20-2-5 3.87 Acres PUL LOT WILLOW RIDGE PHASE 6					M Municipal				
	NR LAND	E	28	Municipal Reserve	Exempt Total:		243,400	0	0	243,400
156400	0910930 10 85PUL SE-8-20-2-5 2.23 Acres WILLOW RIDGE PHASE 6A					M Municipal				
	NR LAND	E	28	Municipal Reserve	Exempt Total:		184,400	0	0	184,400
156500	0910930 10 83MR SE-8-20-2-5 1.51 Acres WILLOW RIDGE PHASE 6A					M Municipal				
	NR LAND	E	28	Municipal Reserve	Exempt Total:		158,500	0	0	158,500
156600	SE-8-20-2-5 6.84 Acres West of Riverbend Close					Town Exempt Green Space Flood Plain M Municipal				
	NR LAND	E	28	Municipal Reserve	Exempt Total:		140,100	0	0	140,100
157000	1312949 11 11 SE-8-20-2-5 6,758 Sq. Feet 276 Riverwood Crescent					I Individual				
	R LAND & IMPROVEMENTS	T	2	Residential	Taxable Total:		175,300	345,400	0	520,700
157100	1312949 11 12 SE-8-20-2-5 5,413 Sq. Feet 272 Riverwood Crescent					I Individual				
	R LAND & IMPROVEMENTS	T	2	Residential	Taxable Total:		142,600	308,200	0	450,800
157200	1312949 11 13 SE-8-20-2-5 5,413 Sq. Feet 268 Riverwood Crescent					I Individual				
	R LAND & IMPROVEMENTS	T	2	Residential	Taxable Total:		154,400	324,500	0	478,900
157300	1312949 11 14 SE-8-20-2-5 5,413 Sq. Feet 264 Riverwood Crescent					I Individual				
	R LAND & IMPROVEMENTS	T	2	Residential	Taxable Total:		154,400	354,500	0	508,900



# 2022 Assessment Roll for 2023 Taxation

Assessment Year: 2022  
Tax Year: 2023

Roll	Legal Address						Land	Impr.	Other	Total
157400	1312949 11 15 SE-8-20-2-5 5,877 Sq. Feet 260 Riverwood Crescent					I Individual				
	R LAND & IMPROVEMENTS	T	2	Residential	Taxable Total:		153,100	423,500	0	576,600
157500	1312949 11 16 SE-8-20-2-5 5,639 Sq. Feet 245 Riverwood Crescent					I Individual				
	R LAND & IMPROVEMENTS	T	2	Residential	Taxable Total:		147,600	395,200	0	542,800
157600	1312949 11 17 SE-8-20-2-5 6,255 Sq. Feet 241 Riverwood Crescent					I Individual				
	R LAND & IMPROVEMENTS	T	2	Residential	Taxable Total:		162,600	348,200	0	510,800
157700	1312949 11 18 SE-8-20-2-5 5,631 Sq. Feet 237 Riverwood Crescent					I Individual				
	R LAND & IMPROVEMENTS	T	2	Residential	Taxable Total:		159,700	351,200	0	510,900
157800	1312949 11 19 SE-8-20-2-5 5,631 Sq. Feet 233 Riverwood Crescent					I Individual				
	R LAND & IMPROVEMENTS	T	2	Residential	Taxable Total:		159,700	293,200	0	452,900
157900	1312949 11 20 SE-8-20-2-5 5,277 Sq. Feet 229 Riverwood Crescent					I Individual				
	R LAND & IMPROVEMENTS	T	2	Residential	Taxable Total:		139,500	310,700	0	450,200
158000	1312949 11 21 SE-8-20-2-5 6,527 Sq. Feet 225 Riverwood Crescent					I Individual				
	R LAND & IMPROVEMENTS	T	2	Residential	Taxable Total:		169,500	410,500	0	580,000
158100	1312949 11 22 SE-8-20-2-5 5,240 Sq. Feet 221 Riverwood Crescent					I Individual				
	R LAND & IMPROVEMENTS	T	2	Residential	Taxable Total:		144,500	354,600	0	499,100
158200	1312949 11 23 SE-8-20-2-5 5,397 Sq. Feet 217 Riverwood Crescent					I Individual				
	R LAND & IMPROVEMENTS	T	2	Residential	Taxable Total:		142,200	305,700	0	447,900
158300	1312949 11 24 SE-8-20-2-5 5,422 Sq. Feet 213 Riverwood Crescent					I Individual				
	R LAND & IMPROVEMENTS	T	2	Residential	Taxable Total:		142,800	314,100	0	456,900
158400	1312949 11 25 SE-8-20-2-5 5,423 Sq. Feet 211 Riverwood Crescent					I Individual				
	R LAND & IMPROVEMENTS	T	2	Residential	Taxable Total:		142,800	296,400	0	439,200



# 2022 Assessment Roll for 2023 Taxation

Assessment Year: 2022  
Tax Year: 2023

Roll	Legal Address					Land	Impr.	Other	Total
158500	1312949 10 8 SE-8-20-2-5 5,795 Sq. Feet 277 Riverwood Crescent				I Individual				
	R LAND & IMPROVEMENTS	T	2	Residential	Taxable Total:	151,100	330,400	0	481,500
158600	1312949 10 9 SE-8-20-2-5 5,916 Sq. Feet 273 Riverwood Crescent				I Individual				
	R LAND & IMPROVEMENTS	T	2	Residential	Taxable Total:	154,100	373,500	0	527,600
158700	1312949 10 10 SE-8-20-2-5 6,038 Sq. Feet 269 Riverwood Crescent				I Individual				
	R LAND & IMPROVEMENTS	T	2	Residential	Taxable Total:	157,100	298,400	0	455,500
158800	1312949 10 11 SE-8-20-2-5 6,159 Sq. Feet 265 Riverwood Crescent				I Individual				
	R LAND & IMPROVEMENTS	T	2	Residential	Taxable Total:	160,200	324,000	0	484,200
158900	1312949 10 12 SE-8-20-2-5 6,350 Sq. Feet 261 Riverwood Crescent				Riverwood Estates Phase 2 I Individual				
	R LAND & IMPROVEMENTS	T	2	Residential	Taxable Total:	171,900	328,600	0	500,500
159000	1312949 10 13 SE-8-20-2-5 6,381 Sq. Feet 257 Riverwood Crescent				I Individual				
	R LAND & IMPROVEMENTS	T	2	Residential	Taxable Total:	165,800	385,800	0	551,600
159100	1312949 10 14 SE-8-20-2-5 6,374 Sq. Feet 253 Riverwood Crescent				I Individual				
	R LAND & IMPROVEMENTS	T	2	Residential	Taxable Total:	165,600	511,200	0	676,800
159200	1312949 10 15 SE-8-20-2-5 6,280 Sq. Feet 249 Riverwood Crescent				I Individual				
	R LAND & IMPROVEMENTS	T	2	Residential	Taxable Total:	163,200	442,900	0	606,100
159300	1312949 10 16 SE-8-20-2-5 6,099 Sq. Feet 201 Riverwood Park				I Individual				
	R LAND & IMPROVEMENTS	T	2	Residential	Taxable Total:	158,700	432,500	0	591,200
159400	1312949 10 17 SE-8-20-2-5 5,831 Sq. Feet 205 Riverwood Park				I Individual				
	R LAND & IMPROVEMENTS	T	2	Residential	Taxable Total:	164,600	448,600	0	613,200
159500	1312949 10 18 SE-8-20-2-5 5,475 Sq. Feet 209 Riverwood Park				I Individual				
	R LAND & IMPROVEMENTS	T	2	Residential	Taxable Total:	143,900	347,200	0	491,100



# 2022 Assessment Roll for 2023 Taxation

Assessment Year: 2022  
Tax Year: 2023

Roll	Legal Address					Land	Impr.	Other	Total
159600	1312949 10 19 SE-8-20-2-5 5,524 Sq. Feet 213 Riverwood Park				I Individual				
	R LAND & IMPROVEMENTS	T	2	Residential	Taxable Total:	151,100	384,500	0	535,600
159700	1312949 10 20 SE-8-20-2-5 8,451 Sq. Feet 217 Riverwood Park				I Individual				
	R LAND & IMPROVEMENTS	T	2	Residential	Taxable Total:	215,100	427,800	0	642,900
159800	1312949 10 21 SE-8-20-2-5 6,718 Sq. Feet 246 Riverwood Crescent				I Individual				
	R LAND & IMPROVEMENTS	T	2	Residential	Taxable Total:	188,800	417,300	0	606,100
159900	1312949 10 22 SE-8-20-2-5 5,630 Sq. Feet 242 Riverwood Crescent				I Individual				
	R LAND & IMPROVEMENTS	T	2	Residential	Taxable Total:	178,100	373,300	0	551,400
160000	1312949 10 23 SE-8-20-2-5 5,630 Sq. Feet 238 Riverwood Crescent				I Individual				
	R LAND & IMPROVEMENTS	T	2	Residential	Taxable Total:	165,800	334,500	0	500,300
160100	1312949 10 24 SE-8-20-2-5 5,630 Sq. Feet 234 Riverwood Crescent				I Individual				
	R LAND & IMPROVEMENTS	T	2	Residential	Taxable Total:	165,800	425,800	0	591,600
160200	1312949 10 24 SE-8-20-2-5 7,742 Sq. Feet 222 Riverwood Crescent				C Corporation				
	R LAND & IMPROVEMENTS	T	2	Residential	Taxable Total:	218,500	537,700	0	756,200
160300	1312949 10 84MR SE-8-20-2-5 2.56 Acres 200 Riverwood Park				M Municipal				
	NR LAND	E	28	Municipal Reserve	Exempt Total:	274,800	0	0	274,800
160400	1412911 14 88MR SE-8-20-2-5 35,719 Sq. Feet Reserve Lot				M Municipal				
	NR LAND	E	28	Municipal Reserve	Exempt Total:	160,800	0	0	160,800
170000	1612264 10 61 SE-8-20-2-5 5,515 Sq. Feet 126 Riverwood Crescent				Riverwood Phase 3 I Individual				
	R LAND & IMPROVEMENTS	T	2	Residential	Taxable Total:	162,900	388,200	0	551,100
170100	1612264 10 60 SE-8-20-2-5 6,125 Sq. Feet 130 Riverwood Crescent				Riverwood Phase 3 I Individual				
	R LAND & IMPROVEMENTS	T	2	Residential	Taxable Total:	179,200	482,100	0	661,300



# 2022 Assessment Roll for 2023 Taxation

Assessment Year: 2022  
Tax Year: 2023

Roll	Legal Address					Land	Impr.	Other	Total
170200	1612264 10 59 SE-8-20-2-5 5,239 Sq. Feet 134 Riverwood Crescent					Riverwood Phase 3 I Individual			
	R LAND & IMPROVEMENTS	T	2	Residential	Taxable Total:	156,000	356,400	0	512,400
170300	1612264 11 39 SE-8-20-2-5 6,049 Sq. Feet 135 Riverwood Crescent					Riverwood Phase 3 I Individual			
	R LAND & IMPROVEMENTS	T	2	Residential	Taxable Total:	157,400	432,700	0	590,100
170400	1612264 10 58 SE-8-20-2-5 5,416 Sq. Feet 138 Riverwood Crescent					Riverwood Phase 3 I Individual			
	R LAND & IMPROVEMENTS	T	2	Residential	Taxable Total:	172,300	383,600	0	555,900
170500	1612264 11 38 SE-8-20-2-5 5,404 Sq. Feet 139 Riverwood Crescent					Riverwood Phase 3 I Individual			
	R LAND & IMPROVEMENTS	T	2	Residential	Taxable Total:	148,300	292,100	0	440,400
170600	1612264 10 57 SE-8-20-2-5 5,412 Sq. Feet 142 Riverwood Crescent					Riverwood Phase 3 C Corporation			
	R LAND & IMPROVEMENTS	T	2	Residential	Taxable Total:	160,400	388,900	0	549,300
170700	1612264 11 37 SE-8-20-2-5 5,413 Sq. Feet 143 Riverwood Crescent					Riverwood Phase 3 I Individual			
	R LAND & IMPROVEMENTS	T	2	Residential	Taxable Total:	154,400	325,100	0	479,500
170800	1612264 10 56 SE-8-20-2-5 5,413 Sq. Feet 146 Riverwood Crescent					Riverwood Phase 3 I Individual			
	R LAND & IMPROVEMENTS	T	2	Residential	Taxable Total:	166,300	446,700	0	613,000
170900	1612264 11 36 SE-8-20-2-5 5,413 Sq. Feet 147 Riverwood Crescent					Riverwood Phase 3 I Individual			
	R LAND & IMPROVEMENTS	T	2	Residential	Taxable Total:	148,500	363,400	0	511,900
171000	1612264 10 55 SE-8-20-2-5 5,414 Sq. Feet 150 Riverwood Crescent					Riverwood Phase 3 I Individual			
	R LAND & IMPROVEMENTS	T	2	Residential	Taxable Total:	166,300	436,100	0	602,400
171100	1612264 11 35 SE-8-20-2-5 5,628 Sq. Feet 151 Riverwood Crescent					Riverwood Phase 3 I Individual			
	R LAND & IMPROVEMENTS	T	2	Residential	Taxable Total:	153,500	308,000	0	461,500
171200	1612264 10 54 SE-8-20-2-5 5,272 Sq. Feet 154 Riverwood Crescent					Riverwood Phase 3 C Corporation			
	R LAND & IMPROVEMENTS	T	2	Residential	Taxable Total:	156,900	369,200	0	526,100



## 2022 Assessment Roll for 2023 Taxation

Assessment Year: 2022  
Tax Year: 2023

Roll	Legal Address					Land	Impr.	Other	Total
171300	1612264 10 53 SE-8-20-2-5 5,216 Sq. Feet 158 Riverwood Crescent					Riverwood Phase 3 C Corporation			
	R LAND	T	1	Residential Vacant	Taxable Total:	155,400	0	0	155,400
171400	1612264 11 63 SE-8-20-2-5 7,132 Sq. Feet 100 Riverwood Bay SW					Riverwood Phase 3 I Individual			
	R LAND & IMPROVEMENTS	T	2	Residential	Taxable Total:	176,100	472,400	0	648,500
171500	1612264 11 62 SE-8-20-2-5 5,417 Sq. Feet 104 Riverwood Bay S.W.					Riverwood Phase 3 I Individual			
	R LAND & IMPROVEMENTS	T	2	Residential	Taxable Total:	148,600	323,900	0	472,500
171600	1612264 11 61 SE-8-20-2-5 5,418 Sq. Feet 108 Riverwood Bay					Riverwood Phase 3 I Individual			
	R LAND & IMPROVEMENTS	T	2	Residential	Taxable Total:	148,600	289,400	0	438,000
171700	1612264 11 60 SE-8-20-2-5 5,414 Sq. Feet 112 Riverwood Bay					Riverwood Phase 3 I Individual			
	R LAND & IMPROVEMENTS	T	2	Residential	Taxable Total:	154,500	314,200	0	468,700
171800	1612264 11 59 SE-8-20-2-5 5,413 Sq. Feet 116 Riverwood Bay					Riverwood Phase 3 I Individual			
	R LAND & IMPROVEMENTS	T	2	Residential	Taxable Total:	154,400	342,900	0	497,300
171900	1612264 11 58 SE-8-20-2-5 5,735 Sq. Feet 120 Riverwood Bay					Riverwood Phase 3 I Individual			
	R LAND & IMPROVEMENTS	T	2	Residential	Taxable Total:	156,000	354,600	0	510,600
172000	1612264 11 57 SE-8-20-2-5 5,840 Sq. Feet 124 Riverwood Bay					Riverwood Phase 3 C Corporation			
	R LAND & IMPROVEMENTS	T	2	Residential	Taxable Total:	158,500	327,000	0	485,500
172100	1612264 11 56 SE-8-20-2-5 8,518 Sq. Feet 128 Riverwood Bay					Riverwood Phase 3 I Individual			
	R LAND & IMPROVEMENTS	T	2	Residential	Taxable Total:	216,200	359,700	0	575,900
172200	1612264 11 55 SE-8-20-2-5 7,541 Sq. Feet 132 Riverwood Bay					Riverwood Phase 3 I Individual			
	R LAND & IMPROVEMENTS	T	2	Residential	Taxable Total:	190,800	325,800	0	516,600
172300	1612264 11 54 SE-8-20-2-5 12,033 Sq. Feet 136 Riverwood Bay					Riverwood Phase 3 I Individual			
	R LAND & IMPROVEMENTS	T	2	Residential	Taxable Total:	226,600	474,800	0	701,400





# 2022 Assessment Roll for 2023 Taxation

Assessment Year: 2022  
Tax Year: 2023

Roll	Legal Address					Land	Impr.	Other	Total
172400	1612264 11 53 SE-8-20-2-5 7,989 Sq. Feet 140 Riverwood Bay					Riverwood Phase 3 I Individual			
	R LAND & IMPROVEMENTS	T	2	Residential	Taxable Total:	198,500	353,500	0	552,000
172500	1612264 11 52 SE-8-20-2-5 6,851 Sq. Feet 144 Riverwood Bay					Riverwood Phase 3 I Individual			
	R LAND & IMPROVEMENTS	T	2	Residential	Taxable Total:	185,000	351,000	0	536,000
172600	1612264 11 51 SE-8-20-2-5 5,803 Sq. Feet 148 Riverwood Bay					Riverwood Phase 3 I Individual			
	R LAND & IMPROVEMENTS	T	2	Residential	Taxable Total:	157,500	339,100	0	496,600
172700	1612264 11 40 SE-8-20-2-5 6,065 Sq. Feet 200 Riverwood Bay					Riverwood Phase 3 I Individual			
	R LAND & IMPROVEMENTS	T	2	Residential	Taxable Total:	164,400	386,700	0	551,100
172800	1612264 11 41 SE-8-20-2-5 5,418 Sq. Feet 204 Riverwood Bay					Riverwood Phase 3 I Individual			
	R LAND & IMPROVEMENTS	T	2	Residential	Taxable Total:	160,500	322,100	0	482,600
172900	1612264 11 42 SE-8-20-2-5 5,413 Sq. Feet 208 Riverwood Bay					Riverwood Phase 3 I Individual			
	R LAND & IMPROVEMENTS	T	2	Residential	Taxable Total:	154,400	334,500	0	488,900
173000	1612264 11 43 SE-8-20-2-5 5,325 Sq. Feet 212 Riverwood Bay					Riverwood Phase 3 I Individual			
	R LAND & IMPROVEMENTS	T	2	Residential	Taxable Total:	152,300	302,900	0	455,200
173100	1612264 11 44 SE-8-20-2-5 6,045 Sq. Feet 216 Riverwood Bay					Riverwood Phase 3 I Individual			
	R LAND & IMPROVEMENTS	T	2	Residential	Taxable Total:	163,900	311,300	0	475,200
173200	1612264 11 45 SE-8-20-2-5 5,436 Sq. Feet 220 Riverwood Bay					Riverwood Phase 3 I Individual			
	R LAND & IMPROVEMENTS	T	2	Residential	Taxable Total:	149,000	364,700	0	513,700
173300	1612264 11 46 SE-8-20-2-5 5,819 Sq. Feet 224 Riverwood Bay					Riverwood Phase 3 I Individual			
	R LAND & IMPROVEMENTS	T	2	Residential	Taxable Total:	157,900	375,600	0	533,500
173400	1612264 11 47 SE-8-20-2-5 7,441 Sq. Feet 228 Riverwood Bay					Riverwood Phase 3 I Individual			
	R LAND & IMPROVEMENTS	T	2	Residential	Taxable Total:	196,900	337,000	0	533,900



# 2022 Assessment Roll for 2023 Taxation

Assessment Year: 2022  
Tax Year: 2023

Roll	Legal Address					Land	Impr.	Other	Total
173500	1612264 11 48 SE-8-20-2-5 6,025 Sq. Feet 232 Riverwood Bay					Riverwood Phase 3 I Individual			
	R LAND & IMPROVEMENTS	T	2	Residential	Taxable Total:	163,300	318,300	0	481,600
173600	1612264 11 49 SE-8-20-2-5 5,113 Sq. Feet 236 Riverwood Bay					Riverwood Phase 3 I Individual			
	R LAND & IMPROVEMENTS	T	2	Residential	Taxable Total:	141,500	327,000	0	468,500
173700	1612264 11 50 SE-8-20-2-5 5,473 Sq. Feet 240 Riverwood Bay					Riverwood Phase 3 I Individual			
	R LAND & IMPROVEMENTS	T	2	Residential	Taxable Total:	149,900	351,600	0	501,500
200000	1106EH NE-8-20-2-5 1.12 Acres 601 5th. Avenue S.W.					M Municipal			
	NR LAND	E	28	Municipal Reserve	Exempt Total:	165,100	0	0	165,100
200001	2281HK NW-9-20-2-5 19,295 Sq. Feet 600 1st. Street S.E.					Water Reservoir M Municipal			
	NR LAND	E	28	Municipal Reserve	Exempt Total:	152,400	0	0	152,400
200002	2298DR NE-8-20-2-5 13,564 Sq. Feet 301 Centre Avenue S.W.					M Municipal			
	NR LAND	E	28	Municipal Reserve	Exempt Total:	140,600	0	0	140,600
200003	8010853 20 15MR NE-8-20-2-5 135 Sq. Feet 401 Centre Ave. W.					Sliver of Land Adjacent to Road R/W M Municipal			
	NR LAND	E	28	Municipal Reserve	Exempt Total:	3,500	0	0	3,500
200004	5503EH 3 SE-17-20-2-5 2,505 Sq. Feet 202 Centre Avenue N.W.					M Municipal			
	NR LAND	E	28	Municipal Reserve	Exempt Total:	68,000	0	0	68,000
200008	9910437 5MR SW-16-20-2-5 15,830 Sq. Feet 203 1ST. Avenue N.E.					Public Open Space/Park M Municipal			
	NR LAND	E	28	Municipal Reserve	Exempt Total:	192,400	0	0	192,400
200009	9812496 6ER NW-9-20-2-5 40,715 Sq. Feet					Kaiser ER M Municipal			
	NR LAND	E	28	Municipal Reserve	Exempt Total:	163,000	0	0	163,000
200010	9910437 3ER SW-16-20-2-5 2.14 Acres 200 Block Centre Ave. N.E.					M Municipal			
	NR LAND	E	28	Municipal Reserve	Exempt Total:	172,500	0	0	172,500



# 2022 Assessment Roll for 2023 Taxation

Assessment Year: 2022  
Tax Year: 2023

Roll	Legal Address					Land	Impr.	Other	Total
200011	9910437 6PUL SW-16-20-2-5 9,167 Sq. Feet 200 Block Centre Ave. N.E.				M Municipal				
	NR LAND	E	28	Municipal Reserve	Exempt Total:	126,900	0	0	126,900
200012	9910437 2ER SW-16-20-2-5 6.57 Acres 200 Block Centre Ave. N.E.				Commercial Garden M Municipal				
	NR LAND	E	28	Municipal Reserve	Exempt Total:	204,700	0	0	204,700
200017	NW-16-20-2-5 92.65 Acres 851 3rd Street N.E.				Westend Sewer/Water Area C Corporation				
	NR LAND	E	28	Municipal Reserve	Exempt Total:	1,718,900	0	0	1,718,900
200018	SW-16-20-2-5 74.38 Acres 451 3rd. Street N.E.				North Parcel- Sewage Treatment Plant C Corporation				
	NR LAND	E	28	Municipal Reserve	Exempt Total:	1,390,200	0	0	1,390,200
200022	NW-9-20-2-5 22,244 Sq. Feet Maplewood Pipeline				CWNG Pipeline Parcel in 2 Parts C Corporation				
	NR LAND	T	3	Commercial	Taxable Total:	36,800	0	0	36,800
201000	0813182 B 1 NW-9-20-2-5 31,646 Sq. Feet 404 1ST Avenue South East				MOUNTAIN VIEW MANOR CONDO'S C Corporation				
	R LAND	T	1	Residential Vacant	Taxable Total:	364,900	0	0	364,900
202001	0813285 UNIT 1 NW-9-20-2-5 28,524 Sq. Feet 201 404 1ST. AVE. SE				MOUNTAIN VIEW MANOR CONDO'S I Individual				
	R LAND & IMPROVEMENTS	T	6	Residential Multi Family	Taxable Total:	25,500	172,000	0	197,500
202002	0813285 UNIT 2 NW-9-20-2-5 28,524 Sq. Feet 202 404 1ST. AVE. SE				MOUNTAIN VIEW MANOR CONDO'S I Individual				
	R LAND & IMPROVEMENTS	T	6	Residential Multi Family	Taxable Total:	25,500	175,600	0	201,100
202003	0813285 UNIT 3 NW-9-20-2-5 28,524 Sq. Feet 203 404 1ST. AVE. SE				MOUNTAIN VIEW MANOR CONDO'S I Individual				
	R LAND & IMPROVEMENTS	T	6	Residential Multi Family	Taxable Total:	25,500	228,800	0	254,300
202004	0813285 UNIT 4 NW-9-20-2-5 28,524 Sq. Feet 204 404 1ST. AVE. SE				MOUNTAIN VIEW MANOR CONDO'S I Individual				
	R LAND & IMPROVEMENTS	T	6	Residential Multi Family	Taxable Total:	25,500	208,000	0	233,500
202005	0813285 UNIT 5 NW-9-20-2-5 28,524 Sq. Feet 205 404 1ST. AVE. SE				MOUNTAIN VIEW MANOR CONDO'S I Individual				
	R LAND & IMPROVEMENTS	T	6	Residential Multi Family	Taxable Total:	25,500	175,400	0	200,900



## 2022 Assessment Roll for 2023 Taxation

Assessment Year: 2022  
Tax Year: 2023

Roll	Legal Address						Land	Impr.	Other	Total
202006	0813285 UNIT 6 NW-9-20-2-5 28,524 Sq. Feet 206 404 1ST. AVE. SE					MOUNTAIN VIEW MANOR CONDO'S I Individual				
	R LAND & IMPROVEMENTS	T	6	Residential Multi Family	Taxable Total:		25,500	188,200	0	213,700
202007	0813285 UNIT 7 NW-9-20-2-5 28,524 Sq. Feet 207 404 1ST. AVE. SE					MOUNTAIN VIEW MANOR CONDO'S I Individual				
	R LAND & IMPROVEMENTS	T	6	Residential Multi Family	Taxable Total:		25,500	205,700	0	231,200
202008	0813285 UNIT 8 NW-9-20-2-5 28,524 Sq. Feet 208 404 1ST. AVE. SE					MOUNTAIN VIEW MANOR CONDO'S I Individual				
	R LAND & IMPROVEMENTS	T	6	Residential Multi Family	Taxable Total:		25,500	206,000	0	231,500
202009	0813285 UNIT 9 NW-9-20-2-5 28,524 Sq. Feet 301 404 1ST. AVE. SE					MOUNTAIN VIEW MANOR CONDO'S I Individual				
	R LAND & IMPROVEMENTS	T	6	Residential Multi Family	Taxable Total:		31,500	172,300	0	203,800
202010	0813285 UNIT 10 NW-9-20-2-5 28,524 Sq. Feet 302 404 1ST. AVE. SE					MOUNTAIN VIEW MANOR CONDO'S I Individual				
	R LAND & IMPROVEMENTS	T	6	Residential Multi Family	Taxable Total:		31,500	175,800	0	207,300
202011	0813285 UNIT 11 NW-9-20-2-5 28,524 Sq. Feet 303 404 1ST. AVE. SE					MOUNTAIN VIEW MANOR CONDO'S I Individual				
	R LAND & IMPROVEMENTS	T	6	Residential Multi Family	Taxable Total:		31,500	238,400	0	269,900
202012	0813285 UNIT 12 NW-9-20-2-5 28,524 Sq. Feet 304 404 1ST. AVE. SE					MOUNTAIN VIEW MANOR CONDO'S I Individual				
	R LAND & IMPROVEMENTS	T	6	Residential Multi Family	Taxable Total:		57,100	217,400	0	274,500
202013	0813285 UNIT 13 NW-9-20-2-5 28,524 Sq. Feet 305 404 1ST. AVE. SE					MOUNTAIN VIEW MANOR CONDO'S I Individual				
	R LAND & IMPROVEMENTS	T	6	Residential Multi Family	Taxable Total:		31,500	192,300	0	223,800
202014	0813285 UNIT 14 NW-9-20-2-5 28,524 Sq. Feet 306 404 1ST. AVE. SE					MOUNTAIN VIEW MANOR CONDO'S I Individual				
	R LAND & IMPROVEMENTS	T	6	Residential Multi Family	Taxable Total:		31,500	190,900	0	222,400
202015	0813285 UNIT 15 NW-9-20-2-5 28,524 Sq. Feet 307 404 1ST. AVE. SE					MOUNTAIN VIEW MANOR CONDO'S I Individual				
	R LAND & IMPROVEMENTS	T	6	Residential Multi Family	Taxable Total:		31,500	205,600	0	237,100
202016	0813285 UNIT 16 NW-9-20-2-5 28,524 Sq. Feet 308 404 1ST. AVE. SE					MOUNTAIN VIEW MANOR CONDO'S I Individual				
	R LAND & IMPROVEMENTS	T	6	Residential Multi Family	Taxable Total:		31,500	206,000	0	237,500



## 2022 Assessment Roll for 2023 Taxation

Assessment Year: 2022  
Tax Year: 2023

Roll	Legal Address						Land	Impr.	Other	Total
202017	0813285 UNIT 17 NW-9-20-2-5 28,524 Sq. Feet 401 404 1ST. AVE. SE					MOUNTAIN VIEW MANOR CONDO'S I Individual				
	R LAND & IMPROVEMENTS	T	6	Residential Multi Family	Taxable Total:		37,500	211,000	0	248,500
202018	0813285 UNIT 18 NW-9-20-2-5 28,524 Sq. Feet 403 404 1ST. AVE. SE					MOUNTAIN VIEW MANOR CONDO'S I Individual				
	R LAND & IMPROVEMENTS	T	6	Residential Multi Family	Taxable Total:		37,500	293,700	0	331,200
202019	0813285 UNIT 19 NW-9-20-2-5 28,524 Sq. Feet 404 404 1ST. AVE. SE					MOUNTAIN VIEW MANOR CONDO'S I Individual				
	R LAND & IMPROVEMENTS	T	6	Residential Multi Family	Taxable Total:		37,500	302,200	0	339,700
202020	0813285 UNIT 20 NW-9-20-2-5 28,524 Sq. Feet 406 404 1ST. AVE. SE					MOUNTAIN VIEW MANOR CONDO'S I Individual				
	R LAND & IMPROVEMENTS	T	6	Residential Multi Family	Taxable Total:		37,500	259,900	0	297,400
202021	0813285 UNIT 21 NW-9-20-2-5 28,524 Sq. Feet 407 404 1ST. AVE. SE					MOUNTAIN VIEW MANOR CONDO'S I Individual				
	R LAND & IMPROVEMENTS	T	6	Residential Multi Family	Taxable Total:		37,500	205,700	0	243,200
202022	0813285 UNIT 22 NW-9-20-2-5 28,524 Sq. Feet 408 404 1ST. AVE. SE					MOUNTAIN VIEW MANOR CONDO'S I Individual				
	R LAND & IMPROVEMENTS	T	6	Residential Multi Family	Taxable Total:		37,500	207,100	0	244,600
203001	1410478 1 NW-9-20-2-5 30,247 Sq. Feet 201 408 1 Avenue SE					Mountain View Place Condo's I Individual				
	R LAND & IMPROVEMENTS	T	6	Residential Multi Family	Taxable Total:		25,800	173,800	0	199,600
203002	1410478 2 NW-9-20-2-5 30,247 Sq. Feet 202 408 1 Avenue SE					Mountain View Place Condo's I Individual				
	R LAND & IMPROVEMENTS	T	6	Residential Multi Family	Taxable Total:		25,800	191,700	0	217,500
203003	1410478 3 NW-9-20-2-5 30,247 Sq. Feet 203 408 1 Avenue SE					Mountain View Place Condo's I Individual				
	R LAND & IMPROVEMENTS	T	6	Residential Multi Family	Taxable Total:		25,800	251,300	0	277,100
203004	1410478 4 NW-9-20-2-5 30,247 Sq. Feet 204 408 1 Avenue SE					Mountain View Place Condo's I Individual				
	R LAND & IMPROVEMENTS	T	6	Residential Multi Family	Taxable Total:		25,800	229,100	0	254,900
203005	1410478 5 NW-9-20-2-5 30,247 Sq. Feet 205 408 1 Avenue SE					Mountain View Place Condo's I Individual				
	R LAND & IMPROVEMENTS	T	6	Residential Multi Family	Taxable Total:		25,800	188,700	0	214,500



## 2022 Assessment Roll for 2023 Taxation

Assessment Year: 2022  
Tax Year: 2023

Roll	Legal Address					Land	Impr.	Other	Total
203006	1410478 6 NW-9-20-2-5 30,247 Sq. Feet 206 408 1 Avenue SE					Mountain View Place Condo's I Individual			
	R LAND & IMPROVEMENTS	T	6	Residential Multi Family	Taxable Total:	25,800	204,200	0	230,000
203007	1410478 7 NW-9-20-2-5 30,247 Sq. Feet 207 408 1ST. AVE. S.E.					Mountain View Place Condo's I Individual			
	R LAND & IMPROVEMENTS	T	6	Residential Multi Family	Taxable Total:	25,800	248,800	0	274,600
203008	1410478 8 NW-9-20-2-5 30,247 Sq. Feet 208 408 1Avenue SE					Mountain View Place Condo's I Individual			
	R LAND & IMPROVEMENTS	T	6	Residential Multi Family	Taxable Total:	25,800	223,900	0	249,700
203009	1410478 9 NW-9-20-2-5 30,247 Sq. Feet 301 408 1Avenue SE					Mountain View Place Condo's I Individual			
	R LAND & IMPROVEMENTS	T	6	Residential Multi Family	Taxable Total:	31,800	173,700	0	205,500
203010	1410478 10 NW-9-20-2-5 30,247 Sq. Feet 302 408 1Avenue SE					Mountain View Place Condo's I Individual			
	R LAND & IMPROVEMENTS	T	6	Residential Multi Family	Taxable Total:	31,800	192,100	0	223,900
203011	1410478 11 NW-9-20-2-5 30,247 Sq. Feet 303 408 1Avenue SE					Mountain View Place Condo's I Individual			
	R LAND & IMPROVEMENTS	T	6	Residential Multi Family	Taxable Total:	31,800	264,200	0	296,000
203012	1410478 12 NW-9-20-2-5 30,247 Sq. Feet 304 408 1Avenue SE					Mountain View Place Condo's I Individual			
	R LAND & IMPROVEMENTS	T	6	Residential Multi Family	Taxable Total:	31,800	232,400	0	264,200
203013	1410478 13 NW-9-20-2-5 30,247 Sq. Feet 305 408 1Avenue SE					Mountain View Place Condo's I Individual			
	R LAND & IMPROVEMENTS	T	6	Residential Multi Family	Taxable Total:	31,800	229,400	0	261,200
203014	1410478 14 NW-9-20-2-5 30,247 Sq. Feet 306 408 1Avenue SE					Mountain View Place Condo's I Individual			
	R LAND & IMPROVEMENTS	T	6	Residential Multi Family	Taxable Total:	31,800	213,300	0	245,100
203015	1410478 15 NW-9-20-2-5 30,247 Sq. Feet 307 408 1Avenue SE					Mountain View Place Condo's C Corporation			
	R LAND & IMPROVEMENTS	T	6	Residential Multi Family	Taxable Total:	44,700	230,300	0	275,000
203016	1410478 16 NW-9-20-2-5 30,247 Sq. Feet 308 408 1Avenue SE					Mountain View Place Condo's I Individual			
	R LAND & IMPROVEMENTS	T	6	Residential Multi Family	Taxable Total:	31,800	223,500	0	255,300



# 2022 Assessment Roll for 2023 Taxation

Assessment Year: 2022  
Tax Year: 2023

Roll	Legal Address	Land	Impr.	Other	Total
203017	1410478 17 NW-9-20-2-5 30,247 Sq. Feet 401 408 1Avenue SE	Mountain View Place Condo's I Individual			
	R LAND & IMPROVEMENTS T 6 Residential Multi Family	Taxable Total: 28,800	181,400	0	210,200
203018	1410478 18 NW-9-20-2-5 30,247 Sq. Feet 402 408 1Avenue SE	Mountain View Place Condo's I Individual			
	R LAND & IMPROVEMENTS T 6 Residential Multi Family	Taxable Total: 37,800	191,700	0	229,500
203019	1410478 19 NW-9-20-2-5 30,247 Sq. Feet 403 408 1Avenue SE	Mountain View Place Condo's I Individual			
	R LAND & IMPROVEMENTS T 6 Residential Multi Family	Taxable Total: 37,800	254,600	0	292,400
203020	1410478 20 NW-9-20-2-5 30,247 Sq. Feet 404 408 1Avenue SE	Mountain View Place Condo's I Individual			
	R LAND & IMPROVEMENTS T 6 Residential Multi Family	Taxable Total: 37,800	321,300	0	359,100
203021	1410478 21 NW-9-20-2-5 30,247 Sq. Feet 406 408 1Avenue SE	Mountain View Place Condo's I Individual			
	R LAND & IMPROVEMENTS T 6 Residential Multi Family	Taxable Total: 37,800	274,100	0	311,900
203022	1410478 22 NW-9-20-2-5 30,247 Sq. Feet 407 408 1Avenue SE	Mountain View Place Condo's I Individual			
	R LAND & IMPROVEMENTS T 6 Residential Multi Family	Taxable Total: 37,800	230,500	0	268,300
203023	1410478 23 NW-9-20-2-5 30,247 Sq. Feet 408 408 1Avenue SE	Mountain View Place Condo's I Individual			
	R LAND & IMPROVEMENTS T 6 Residential Multi Family	Taxable Total: 37,800	242,500	0	280,300
205000	1111915 10 4 NW-9-20-2-5 19,806 Sq. Feet 341 1st. Avenue S.E.	I Individual			
	R LAND & IMPROVEMENTS T 2 Residential	Taxable Total: 245,100	599,700	0	844,800
300000	0513308 2 3 SE-8-20-2-5 38,964 Sq. Feet 115 RIDGESTONE LANE	SENIORS LODGE C Corporation			
	R LAND & IMPROVEMENTS E 27 Lodge Accommodation	Exempt Total: 231,800	1,101,300	0	1,333,100
300600	0713596 UNIT 1 SE-8-20-2-5 2,326 Sq. Feet #1 100 Ridgestone Lane S.W.	Garden Suite Condo's I Individual			
	R LAND & IMPROVEMENTS T 6 Residential Multi Family	Taxable Total: 65,500	102,400	0	167,900
300700	0713596 UNIT 2 SE-8-20-2-5 2,326 Sq. Feet #2 100 Ridgestone Lane S.W.	Garden Suite Condo's I Individual			
	R LAND & IMPROVEMENTS T 6 Residential Multi Family	Taxable Total: 65,500	102,400	0	167,900



## 2022 Assessment Roll for 2023 Taxation

Assessment Year: 2022  
Tax Year: 2023

Roll	Legal Address						Land	Impr.	Other	Total
300800	0713596 UNIT 3 SE-8-20-2-5 2,326 Sq. Feet #3 100 Ridgestone Lane S.W.					Garden Suite Condo's I Individual				
	R LAND & IMPROVEMENTS	T	6	Residential Multi Family	Taxable Total:	65,500	102,400	0		167,900
300900	0713596 UNIT 4 SE-8-20-2-5 2,326 Sq. Feet #4 100 Ridgestone Lane S.W.					Garden Suite Condo's I Individual				
	R LAND & IMPROVEMENTS	T	6	Residential Multi Family	Taxable Total:	65,500	102,400	0		167,900
301000	0713596 UNIT 5 SE-8-20-2-5 2,326 Sq. Feet #5 100 Ridgestone Lane S.W.					Garden Suite Condo's I Individual				
	R LAND & IMPROVEMENTS	T	6	Residential Multi Family	Taxable Total:	65,500	102,400	0		167,900
301100	0713596 UNIT 6 SE-8-20-2-5 2,326 Sq. Feet #6 100 Ridgestone Lane S.W.					Garden Suite Condo's I Individual				
	R LAND & IMPROVEMENTS	T	6	Residential Multi Family	Taxable Total:	65,500	102,400	0		167,900
301200	0713596 UNIT 7 SE-8-20-2-5 2,326 Sq. Feet #7 100 Ridgestone Lane S.W.					Garden Suite Condo's I Individual				
	R LAND & IMPROVEMENTS	T	6	Residential Multi Family	Taxable Total:	65,500	102,400	0		167,900
301300	0713596 UNIT 8 SE-8-20-2-5 2,326 Sq. Feet #8 100 Ridgestone Lane S.W.					Garden Suite Condo's I Individual				
	R LAND & IMPROVEMENTS	T	6	Residential Multi Family	Taxable Total:	65,500	102,400	0		167,900
301400	0713596 UNIT 9 SE-8-20-2-5 2,326 Sq. Feet #9 100 Ridgestone Lane SW					Garden Suite Condo's I Individual				
	R LAND & IMPROVEMENTS	T	6	Residential Multi Family	Taxable Total:	65,500	102,400	0		167,900
301500	0713596 UNIT 10 SE-8-20-2-5 2,326 Sq. Feet #10 100 Ridgestone Lane S.W.					Garden Suite Condo's I Individual				
	R LAND & IMPROVEMENTS	T	6	Residential Multi Family	Taxable Total:	65,500	102,400	0		167,900
301600	0915113 Unit 12 SE-8-20-2-5 2,326 Sq. Feet #12 116 Ridgestone Lane SW					Garden Suite Condo's I Individual				
	R LAND & IMPROVEMENTS	T	6	Residential Multi Family	Taxable Total:	65,500	102,400	0		167,900
301700	0915113 Unit 13 SE-8-20-2-5 2,326 Sq. Feet #13 116 Ridgestone Lane SW					Garden Suite Condo's I Individual				
	R LAND & IMPROVEMENTS	T	6	Residential Multi Family	Taxable Total:	65,500	102,400	0		167,900
301800	0915113 Unit14 SE-8-20-2-5 2,326 Sq. Feet #14 Ridgestone Lane SW					Garden Suite Condo's I Individual				
	R LAND & IMPROVEMENTS	T	6	Residential Multi Family	Taxable Total:	65,500	102,400	0		167,900





## 2022 Assessment Roll for 2023 Taxation

Assessment Year: 2022  
Tax Year: 2023

Roll	Legal Address					Land	Impr.	Other	Total
301900	0915113 Unit15 SE-8-20-2-5 2,326 Sq. Feet #15 116 Ridgestone Lane SW					Garden Suite Condo's I Individual			
	R LAND & IMPROVEMENTS	T	6	Residential Multi Family	Taxable Total:	65,500	102,400	0	167,900
302000	0915113 Unit16 SE-8-20-2-5 2,326 Sq. Feet #16 116 Ridgestone Lane SW					Garden Suite Condo's I Individual			
	R LAND & IMPROVEMENTS	T	6	Residential Multi Family	Taxable Total:	65,500	102,400	0	167,900
302100	0915113 Unit17 SE-8-20-2-5 2,326 Sq. Feet #17 116 Ridgestone Lane SW					Garden Suite Condo's I Individual			
	R LAND & IMPROVEMENTS	T	6	Residential Multi Family	Taxable Total:	65,500	102,400	0	167,900
302200	0915113 Unit18 SE-8-20-2-5 2,326 Sq. Feet #18 116 Ridgestone Lane SW					Garden Suite Condo's I Individual			
	R LAND & IMPROVEMENTS	T	6	Residential Multi Family	Taxable Total:	65,500	102,400	0	167,900
302300	0915113 Unit19 SE-8-20-2-5 2,326 Sq. Feet #19 116 Ridgestone Lane SW					Garden Suite Condo's I Individual			
	R LAND & IMPROVEMENTS	T	6	Residential Multi Family	Taxable Total:	65,500	102,400	0	167,900
302400	0915113 Unit20 SE-8-20-2-5 2,326 Sq. Feet #20 116 Ridgestone Lane SW					Garden Suite Condo's I Individual			
	R LAND & IMPROVEMENTS	T	6	Residential Multi Family	Taxable Total:	65,500	102,400	0	167,900
302500	0915113 Unit21 SE-8-20-2-5 2,326 Sq. Feet #21 116 Ridgestone Lane SW					Garden Suite Condo's I Individual			
	R LAND & IMPROVEMENTS	T	6	Residential Multi Family	Taxable Total:	65,500	102,400	0	167,900
305100	0610095 Unit 22 SE-8-20-2-5 3,201 Sq. Feet 120 Ridgestone Lane S.W.					Ridgestone Condos I Individual			
	R LAND & IMPROVEMENTS	T	2	Residential	Taxable Total:	85,500	193,700	0	279,200
305200	0610095 Unit 21 SE-8-20-2-5 3,285 Sq. Feet 124 Ridgestone Lane S.W.					Ridgestone Condos I Individual			
	R LAND & IMPROVEMENTS	T	2	Residential	Taxable Total:	87,200	233,000	0	320,200
305300	0610095 Unit 20 SE-8-20-2-5 3,278 Sq. Feet 128 Ridgestone Lane S.W.					Ridgestone Condos I Individual			
	R LAND & IMPROVEMENTS	T	2	Residential	Taxable Total:	87,100	200,000	0	287,100
305400	0610095 Unit 19 SE-8-20-2-5 3,270 Sq. Feet 132 Ridgestone Lane S.W.					Ridgestone Condos I Individual			
	R LAND & IMPROVEMENTS	T	2	Residential	Taxable Total:	86,900	225,300	0	312,200



## 2022 Assessment Roll for 2023 Taxation

Assessment Year: 2022  
Tax Year: 2023

Roll	Legal Address					Land	Impr.	Other	Total
305500	0610095 Unit 18 SE-8-20-2-5 3,263 Sq. Feet 136 Ridgestone Lane S.W.					Ridgestone Condos I Individual			
	R LAND & IMPROVEMENTS	T	2	Residential	Taxable Total:	86,800	203,400	0	290,200
305600	0610095 Unit 17 SE-8-20-2-5 3,253 Sq. Feet 140 Ridgestone Lane S.W.					Ridgestone Condos I Individual			
	R LAND & IMPROVEMENTS	T	2	Residential	Taxable Total:	86,600	206,400	0	293,000
305700	0610095 Unit 16 SE-8-20-2-5 3,808 Sq. Feet 144 Ridgestone Lane S.W.					Ridgestone Condos I Individual			
	R LAND & IMPROVEMENTS	T	2	Residential	Taxable Total:	97,900	233,000	0	330,900
305800	0610095 Unit 15 SE-8-20-2-5 3,145 Sq. Feet 148 Ridgestone Lane S.W.					Ridgestone Condos I Individual			
	R LAND & IMPROVEMENTS	T	2	Residential	Taxable Total:	84,400	203,400	0	287,800
305900	0610095 Unit 14 SE-8-20-2-5 3,232 Sq. Feet 152 Ridgestone Lane S.W.					Ridgestone Condos I Individual			
	R LAND & IMPROVEMENTS	T	2	Residential	Taxable Total:	86,200	193,700	0	279,900
306000	0610095 Unit 13 SE-8-20-2-5 3,226 Sq. Feet 156 Ridgestone Lane S.W.					Ridgestone Condos I Individual			
	R LAND & IMPROVEMENTS	T	2	Residential	Taxable Total:	86,000	203,400	0	289,400
306100	0610095 Unit 12 SE-8-20-2-5 3,218 Sq. Feet 160 Ridgestone Lane S.W.					Ridgestone Condos C Corporation			
	R LAND	T	1	Residential Vacant	Taxable Total:	78,100	0	0	78,100
306200	0610095 Unit 11 SE-8-20-2-5 3,758 Sq. Feet 164 Ridgestone Lane S.W.					Ridgestone Condos C Corporation			
	R LAND	T	1	Residential Vacant	Taxable Total:	88,100	0	0	88,100
306300	0610095 Unit 10 SE-8-20-2-5 3,748 Sq. Feet 168 Ridgestone Lane S.W.					Ridgestone Condos C Corporation			
	R LAND	T	1	Residential Vacant	Taxable Total:	87,900	0	0	87,900
306400	0610095 Unit 9 SE-8-20-2-5 3,192 Sq. Feet 172 Ridgestone Lane S.W.					Ridgestone Condos C Corporation			
	R LAND	T	1	Residential Vacant	Taxable Total:	77,600	0	0	77,600
306500	0610095 Unit 8 SE-8-20-2-5 3,184 Sq. Feet 176 Ridgestone Lane S.W.					Ridgestone Condos I Individual			
	R LAND	T	1	Residential Vacant	Taxable Total:	77,400	0	0	77,400



# 2022 Assessment Roll for 2023 Taxation

Assessment Year: 2022  
Tax Year: 2023

Roll	Legal Address					Land	Impr.	Other	Total
306600	0610095 Unit 7 SE-8-20-2-5 3,222 Sq. Feet 180 Ridgestone Lane S.W.				Ridgestone Condos I Individual				
	R LAND	T	1	Residential Vacant	Taxable Total:	78,100	0	0	78,100
306700	0610095 Unit 6 SE-8-20-2-5 3,667 Sq. Feet 184 Ridgestone Lane S.W.				Ridgestone Condos I Individual				
	R LAND	T	1	Residential Vacant	Taxable Total:	86,400	0	0	86,400
306800	0610095 Unit 5 SE-8-20-2-5 3,069 Sq. Feet 188 Ridgestone Lane S.W.				Ridgestone Condos I Individual				
	R LAND	T	1	Residential Vacant	Taxable Total:	75,300	0	0	75,300
306900	0610095 Unit 4 SE-8-20-2-5 4,172 Sq. Feet 192 Ridgestone Lane S.W.				Ridgestone Condos I Individual				
	R LAND & IMPROVEMENTS	T	2	Residential	Taxable Total:	105,300	262,600	0	367,900
307000	0610095 Unit 3 SE-8-20-2-5 3,978 Sq. Feet 196 Ridgestone Lane S.W.				Ridgestone Condos I Individual				
	R LAND & IMPROVEMENTS	T	2	Residential	Taxable Total:	101,400	281,000	0	382,400
307100	0610095 Unit 2 SE-8-20-2-5 3,977 Sq. Feet 200 Ridgestone Lane S.W.				Ridgestone Condos I Individual				
	R LAND & IMPROVEMENTS	T	2	Residential	Taxable Total:	101,400	265,900	0	367,300
307200	0610095 Unit 1 SE-8-20-2-5 4,920 Sq. Feet 204 Ridgestone Lane S.W.				Ridgestone Condos I Individual				
	R LAND & IMPROVEMENTS	T	2	Residential	Taxable Total:	120,600	264,000	0	384,600
307300	0610095 Unit 36 SE-8-20-2-5 4,793 Sq. Feet 203 Ridgestone Lane S.W.				Ridgestone Condos I Individual				
	R LAND & IMPROVEMENTS	T	2	Residential	Taxable Total:	118,000	256,800	0	374,800
307400	0610095 Unit 35 SE-8-20-2-5 3,931 Sq. Feet 199 Ridgestone Lane S.W.				Ridgestone Condos I Individual				
	R LAND & IMPROVEMENTS	T	2	Residential	Taxable Total:	100,400	256,800	0	357,200
307500	0610095 Unit 34 SE-8-20-2-5 3,948 Sq. Feet 195 Ridgestone Lane S.W.				Ridgestone Condos I Individual				
	R LAND & IMPROVEMENTS	T	2	Residential	Taxable Total:	100,800	290,500	0	391,300
307600	0610095 Unit 33 SE-8-20-2-5 4,130 Sq. Feet 191 Ridgestone Lane S.W.				Ridgestone Condos I Individual				
	R LAND & IMPROVEMENTS	T	2	Residential	Taxable Total:	104,500	257,200	0	361,700



## 2022 Assessment Roll for 2023 Taxation

Assessment Year: 2022  
Tax Year: 2023

Roll	Legal Address						Land	Impr.	Other	Total
307700	0610095 Unit 32 SE-8-20-2-5 4,100 Sq. Feet 161 Ridgestone Lane S.W.					Ridgestone Condos I Individual				
	R LAND & IMPROVEMENTS	T	2	Residential		Taxable Total:	103,900	255,400	0	359,300
307800	0610095 Unit 31 SE-8-20-2-5 3,385 Sq. Feet 157 Ridgestone Lane S.W.					Ridgestone Condos I Individual				
	R LAND & IMPROVEMENTS	T	2	Residential		Taxable Total:	89,300	247,300	0	336,600
307900	0610095 Unit 30 SE-8-20-2-5 3,846 Sq. Feet 153 Ridgestone Lane S.W.					Ridgestone Condos I Individual				
	R LAND & IMPROVEMENTS	T	2	Residential		Taxable Total:	98,700	263,200	0	361,900
308000	0610095 Unit 29 SE-8-20-2-5 3,793 Sq. Feet 149 Ridgestone Lane S.W.					Ridgestone Condos I Individual				
	R LAND & IMPROVEMENTS	T	2	Residential		Taxable Total:	97,600	257,000	0	354,600
308100	0610095 Unit 28 SE-8-20-2-5 3,332 Sq. Feet 145 Ridgestone Lane S.W.					Ridgestone Condos I Individual				
	R LAND & IMPROVEMENTS	T	2	Residential		Taxable Total:	88,200	201,100	0	289,300
308200	0610095 Unit 27 SE-8-20-2-5 4,025 Sq. Feet 141 Ridgestone Lane S.W.					Ridgestone Condos I Individual				
	R LAND & IMPROVEMENTS	T	2	Residential		Taxable Total:	102,300	237,800	0	340,100
308300	0610095 Unit 26 SE-8-20-2-5 3,625 Sq. Feet 137 Ridgestone Lane S.W.					Ridgestone Condos I Individual				
	R LAND & IMPROVEMENTS	T	2	Residential		Taxable Total:	94,200	206,600	0	300,800
308400	0610095 Unit 25 SE-8-20-2-5 3,773 Sq. Feet 133 Ridgestone Lane S.W.					Ridgestone Condos I Individual				
	R LAND & IMPROVEMENTS	T	2	Residential		Taxable Total:	97,200	189,200	0	286,400
308500	0610095 Unit 24 SE-8-20-2-5 3,830 Sq. Feet 129 Ridgestone Lane S.W.					Ridgestone Condos I Individual				
	R LAND & IMPROVEMENTS	T	2	Residential		Taxable Total:	98,400	232,800	0	331,200
308600	0610095 Unit 23 SE-8-20-2-5 3,156 Sq. Feet 125 Ridgestone Lane S.W.					Ridgestone Condos I Individual				
	R LAND & IMPROVEMENTS	T	2	Residential		Taxable Total:	84,600	189,500	0	274,100
308700	0610095 Unit 48 SE-8-20-2-5 4,455 Sq. Feet 1020 3rd Street SW					Ridgestone Condos I Individual				
	R LAND & IMPROVEMENTS	T	2	Residential		Taxable Total:	111,100	205,700	0	316,800



# 2022 Assessment Roll for 2023 Taxation

Assessment Year: 2022  
Tax Year: 2023

Roll	Legal Address					Land	Impr.	Other	Total
308800	0610095 Unit 47 SE-8-20-2-5 3,803 Sq. Feet 1024 3rd Street S.W.					Ridgestone Condos I Individual			
	R LAND & IMPROVEMENTS	T	2	Residential	Taxable Total:	97,800	196,700	0	294,500
308900	0610095 Unit 46 SE-8-20-2-5 4,024 Sq. Feet 1028 3rd Street S.W.					Ridgestone Condos I Individual			
	R LAND & IMPROVEMENTS	T	2	Residential	Taxable Total:	102,300	208,200	0	310,500
309000	0610095 Unit 45 SE-8-20-2-5 3,879 Sq. Feet 1032 3rd Street S.W.					Ridgestone Condos I Individual			
	R LAND & IMPROVEMENTS	T	2	Residential	Taxable Total:	99,400	209,300	0	308,700
309100	0610095 Unit 44 SE-8-20-2-5 3,502 Sq. Feet 1036 3rd Street S.W.					Ridgestone Condos I Individual			
	R LAND & IMPROVEMENTS	T	2	Residential	Taxable Total:	91,700	222,000	0	313,700
309200	0610095 Unit 43 SE-8-20-2-5 4,004 Sq. Feet 1040 3rd Street S.W.					Ridgestone Condos I Individual			
	R LAND & IMPROVEMENTS	T	2	Residential	Taxable Total:	101,900	232,100	0	334,000
309300	0610095 Unit 42 SE-8-20-2-5 4,075 Sq. Feet 1044 3rd Street S.W.					Ridgestone Condos I Individual			
	R LAND & IMPROVEMENTS	T	2	Residential	Taxable Total:	103,400	211,900	0	315,300
309400	0610095 Unit 41 SE-8-20-2-5 3,382 Sq. Feet 1048 3rd Street S.W.					Ridgestone Condos I Individual			
	R LAND & IMPROVEMENTS	T	2	Residential	Taxable Total:	89,200	218,700	0	307,900
309500	0610095 Unit 40 SE-8-20-2-5 3,860 Sq. Feet 1052 3rd Street SW					Ridgestone Condos I Individual			
	R LAND & IMPROVEMENTS	T	2	Residential	Taxable Total:	99,000	256,700	0	355,700
309600	0610095 Unit 39 SE-8-20-2-5 3,926 Sq. Feet 1056 3rd Street S.W.					Ridgestone Condos I Individual			
	R LAND & IMPROVEMENTS	T	2	Residential	Taxable Total:	100,300	226,500	0	326,800
309700	0610095 Unit 38 SE-8-20-2-5 3,465 Sq. Feet 1060 3rd Street S.W.					Ridgestone Condos I Individual			
	R LAND & IMPROVEMENTS	T	2	Residential	Taxable Total:	90,900	222,000	0	312,900
309800	0610095 Unit 37 SE-8-20-2-5 4,209 Sq. Feet 1064 3rd Street S.W.					Ridgestone Condos I Individual			
	R LAND & IMPROVEMENTS	T	2	Residential	Taxable Total:	106,100	226,200	0	332,300



## 2022 Assessment Roll for 2023 Taxation

Assessment Year: 2022  
Tax Year: 2023

Roll	Legal Address					Land	Impr.	Other	Total
310000	1910041 10 26 SE-8-20-2-5 7,934 Sq. Feet 50 Riverwood Place SW					Riverwood Estates Phase 4 I Individual			
	R LAND & IMPROVEMENTS	T	2	Residential		Taxable Total: 230,500	599,900	0	830,400
310100	1910041 10 27 SE-8-20-2-5 8,793 Sq. Feet 46 Riverwood Place SW					Riverwood Estates Phase 4 I Individual			
	R LAND & IMPROVEMENTS	T	2	Residential		Taxable Total: 245,200	368,400	0	613,600
310200	1910041 10 28 SE-8-20-2-5 9,795 Sq. Feet 42 Riverwood Place SW					Riverwood Estates Phase 4 I Individual			
	R LAND & IMPROVEMENTS	T	2	Residential		Taxable Total: 256,400	427,900	0	684,300
310300	1910041 10 29 SE-8-20-2-5 11,163 Sq. Feet 38 Riverwood Place SW					Riverwood Estates Phase 4 I Individual			
	R LAND & IMPROVEMENTS	T	2	Residential		Taxable Total: 263,200	404,600	0	667,800
310400	1910041 10 30 SE-8-20-2-5 7,143 Sq. Feet 34 Riverwood Place SW					Riverwood Estates Phase 4 C Corporation			
	R LAND & IMPROVEMENTS	T	2	Residential		Taxable Total: 214,500	314,500	0	529,000
310500	1910041 10 31 SE-8-20-2-5 6,477 Sq. Feet 30 Riverwood Place SW					Riverwood Estates Phase 4 I Individual			
	R LAND & IMPROVEMENTS	T	2	Residential		Taxable Total: 196,200	431,300	0	627,500
310600	1910041 10 32 SE-8-20-2-5 5,411 Sq. Feet 26 Riverwood Place SW					Riverwood Estates Phase 4 C Corporation			
	R LAND & IMPROVEMENTS	T	2	Residential		Taxable Total: 166,300	381,400	0	547,700
310700	1910041 10 33 SE-8-20-2-5 5,411 Sq. Feet 22 Riverwood Place SW					Riverwood Estates Phase 4 C Corporation			
	R LAND	T	1	Residential Vacant		Taxable Total: 166,300	0	0	166,300
310800	1910041 10 34 SE-8-20-2-5 5,411 Sq. Feet 18 Riverwood Place SW					Riverwood Estates Phase 4 I Individual			
	R LAND & IMPROVEMENTS	T	2	Residential		Taxable Total: 166,300	356,600	0	522,900
310900	1910041 10 35 SE-8-20-2-5 5,412 Sq. Feet 14 Riverwood Place SW					Riverwood Estates Phase 4 C Corporation			
	R LAND & IMPROVEMENTS	T	2	Residential		Taxable Total: 166,300	396,500	0	562,800
311000	1910041 10 36 SE-8-20-2-5 5,412 Sq. Feet 10 Riverwood Place SW					Riverwood Estates Phase 4 I Individual			
	R LAND & IMPROVEMENTS	T	2	Residential		Taxable Total: 172,200	367,800	0	540,000



## 2022 Assessment Roll for 2023 Taxation

Assessment Year: 2022  
Tax Year: 2023

Roll	Legal Address					Land	Impr.	Other	Total
311100	1910041 10 37 SE-8-20-2-5 5,412 Sq. Feet 6 Riverwood Place SW					Riverwood Estates Phase 4 C Corporation			
	R LAND & IMPROVEMENTS	T	2	Residential	Taxable Total:	166,300	362,400	0	528,700
311200	1910041 10 38 SE-8-20-2-5 5,413 Sq. Feet 2 Riverwood Place SW					Riverwood Estates Phase 4 C Corporation			
	R LAND & IMPROVEMENTS	T	2	Residential	Taxable Total:	166,300	144,800	0	311,100
311300	1910041 10 39 SE-8-20-2-5 5,413 Sq. Feet 214 Riverwood Crescent SW					Riverwood Estates Phase 4 I Individual			
	R LAND & IMPROVEMENTS	T	2	Residential	Taxable Total:	166,300	438,900	0	605,200
311400	1910041 10 40 SE-8-20-2-5 5,413 Sq. Feet 208 Riverwood Crescent SW					Riverwood Estates Phase 4 C Corporation			
	R LAND	T	1	Residential Vacant	Taxable Total:	166,300	0	0	166,300
311500	1910041 10 41 SE-8-20-2-5 5,414 Sq. Feet 206 Riverwood Crescent SW					Riverwood Estates Phase 4 C Corporation			
	R LAND	T	1	Residential Vacant	Taxable Total:	166,300	0	0	166,300
311600	1910041 10 42 SE-8-20-2-5 5,414 Sq. Feet 202 Riverwood Crescent SE					Riverwood Estates Phase 4 C Corporation			
	R LAND	T	1	Residential Vacant	Taxable Total:	166,300	0	0	166,300
311700	1910041 10 43 SE-8-20-2-5 5,414 Sq. Feet 198 Riverwood Crescent SW					Riverwood Estates Phase 4 C Corporation			
	R LAND & IMPROVEMENTS	T	2	Residential	Taxable Total:	166,300	375,100	0	541,400
311800	1910041 10 44 SE-8-20-2-5 5,415 Sq. Feet 194 Riverwood Crescent SW					Riverwood Estates Phase 4 C Corporation			
	R LAND	T	1	Residential Vacant	Taxable Total:	166,400	0	0	166,400
311900	1910041 10 45 SE-8-20-2-5 5,415 Sq. Feet 190 Riverwood Crescent SW					Riverwood Estates Phase 4 C Corporation			
	R LAND	T	1	Residential Vacant	Taxable Total:	166,400	0	0	166,400
312000	1910041 10 46 SE-8-20-2-5 5,408 Sq. Feet 186 Riverwood Crescent SW					Riverwood Estates Phase 4 C Corporation			
	R LAND	T	1	Residential Vacant	Taxable Total:	166,200	0	0	166,200
312100	1910041 10 47 SE-8-20-2-5 5,896 Sq. Feet 182 Riverwood Crescent SW					Riverwood Estates Phase 4 I Individual			
	R LAND & IMPROVEMENTS	T	2	Residential	Taxable Total:	179,200	353,600	0	532,800



## 2022 Assessment Roll for 2023 Taxation

Assessment Year: 2022  
Tax Year: 2023

Roll	Legal Address	Land	Impr.	Other	Total
312200	1910041 10 48 SE-8-20-2-5 6,463 Sq. Feet 178 Riverwood Crescent SW	Riverwood Estates Phase 4 I Individual			
	R LAND & IMPROVEMENTS T 2 Residential	Taxable Total: 202,800	375,600	0	578,400
312300	1910041 10 49 SE-8-20-2-5 5,539 Sq. Feet 174 Riverwood Crescent SW	Riverwood Estates Phase 4 I Individual			
	R LAND & IMPROVEMENTS T 2 Residential	Taxable Total: 169,600	360,400	0	530,000
312400	1910041 10 50 SE-8-20-2-5 5,514 Sq. Feet 170 Riverwood Crescent SW	Riverwood Estates Phase 4 I Individual			
	R LAND & IMPROVEMENTS T 2 Residential	Taxable Total: 168,900	364,800	0	533,700
312500	1910041 10 51 SE-8-20-2-5 5,451 Sq. Feet 166 Riverwood Crescent SW	Riverwood Estates Phase 4 I Individual			
	R LAND & IMPROVEMENTS T 2 Residential	Taxable Total: 167,300	357,900	0	525,200
312600	1910041 10 52 SE-8-20-2-5 5,588 Sq. Feet 162 Riverwood Crescent SW	Riverwood Estates Phase 4 I Individual			
	R LAND & IMPROVEMENTS T 2 Residential	Taxable Total: 170,900	374,800	0	545,700
312700	1910041 11 34 SE-8-20-2-5 6,276 Sq. Feet 159 Riverwood Crescent SW	Riverwood Estates Phase 4 I Individual			
	R LAND & IMPROVEMENTS T 2 Residential	Taxable Total: 163,100	337,300	0	500,400
312800	1910041 11 33 SE-8-20-2-5 5,641 Sq. Feet 167 Riverwood Crescent SW	Riverwood Estates Phase 4 I Individual			
	R LAND & IMPROVEMENTS T 2 Residential	Taxable Total: 147,600	342,100	0	489,700
312900	1910041 11 32 SE-8-20-2-5 7,192 Sq. Feet 173 Riverwood Crescent SW	Riverwood Estates Phase 4 I Individual			
	R LAND & IMPROVEMENTS T 2 Residential	Taxable Total: 184,700	358,800	0	543,500
313000	1910041 11 31 SE-8-20-2-5 5,878 Sq. Feet 185 Riverwood Crescent SW	Riverwood Estates Phase 4 C Corporation			
	R LAND T 1 Residential Vacant	Taxable Total: 153,100	0	0	153,100
313100	1910041 11 30 E-8-20-2-5 5,433 Sq. Feet 191 Riverwood Crescent SW	Riverwood Estates Phase 4 I Individual			
	R LAND & IMPROVEMENTS T 2 Residential	Taxable Total: 143,000	327,100	0	470,100
313200	1910041 11 29 SE-8-20-2-5 5,420 Sq. Feet 195 Riverwood Crescent SW	Riverwood Estates Phase 4 I Individual			
	R LAND & IMPROVEMENTS T 2 Residential	Taxable Total: 142,700	371,400	0	514,100





## 2022 Assessment Roll for 2023 Taxation

Assessment Year: 2022  
Tax Year: 2023

Roll	Legal Address					Land	Impr.	Other	Total
313300	1910041 11 28 SE-8-20-2-5 5,419 Sq. Feet 199 Riverwood Crescent SW					Riverwood Estates Phase 4 I Individual			
	R LAND & IMPROVEMENTS	T	2	Residential		Taxable Total:	142,700	385,000	0
313400	1910041 11 27 SE-8-20-2-5 5,417 Sq. Feet 203 Riverwood Crescent SW					Riverwood Estates Phase 4 I Individual			527,700
	R LAND & IMPROVEMENTS	T	2	Residential		Taxable Total:	142,700	328,000	0
313500	1910041 11 26 SE-8-20-2-5 6,370 Sq. Feet 207 Riverwood Crescent SW					Riverwood Estates Phase 4 I Individual			470,700
	R LAND & IMPROVEMENTS	T	2	Residential		Taxable Total:	165,500	344,100	0
500010	8054EK A 1 SW-12-20-3-5 6,000 Sq. Feet 502 SUNSET BLVD. N.W.					I Individual			509,600
	R LAND & IMPROVEMENTS	T	2	Residential		Taxable Total:	112,700	47,600	0
500020	8054EK A 2 SW-12-20-3-5 6,000 Sq. Feet 504 SUNSET BLVD. N.W.					I Individual			160,300
	R LAND & IMPROVEMENTS	T	2	Residential		Taxable Total:	112,700	98,600	0
500030	8054EK A 3 SW-12-20-3-5 6,000 Sq. Feet 506 SUNSET BLVD. N.W.					I Individual			211,300
	R LAND & IMPROVEMENTS	T	2	Residential		Taxable Total:	112,700	179,900	0
500040	8054EK A 4 SW-12-20-3-5 6,000 Sq. Feet 508 SUNSET BLVD. N.W.					I Individual			292,600
	R LAND & IMPROVEMENTS	T	2	Residential		Taxable Total:	112,700	152,400	0
500050	8054EK A 5 SW-12-20-3-5 6,000 Sq. Feet 510 SUNSET BLVD. N.W.					I Individual			265,100
	R LAND & IMPROVEMENTS	T	2	Residential		Taxable Total:	112,700	97,000	0
500060	8054EK A 9 SW-12-20-3-5 10,330 Sq. Feet 519 WINDSOR AVE. N.W.					I Individual			209,700
	R LAND & IMPROVEMENTS	T	2	Residential		Taxable Total:	131,400	129,100	0
500070	8054EK A 10 SW-12-20-3-5 6,000 Sq. Feet 517 WINDSOR AVE. N.W.					I Individual			260,500
	R LAND & IMPROVEMENTS	T	2	Residential		Taxable Total:	112,700	117,100	0
500080	8054EK A 11 SW-12-20-3-5 6,000 Sq. Feet 515 WINDSOR AVE. N.W.					I Individual			229,800
	R LAND & IMPROVEMENTS	T	2	Residential		Taxable Total:	112,700	203,800	0
									316,500



# 2022 Assessment Roll for 2023 Taxation

Assessment Year: 2022  
Tax Year: 2023

Roll	Legal Address					Land	Impr.	Other	Total
500090	8054EK A 12 SW-12-20-3-5 6,000 Sq. Feet 513 WINDSOR AVE. N.W.				I Individual				
	R LAND & IMPROVEMENTS	T	2	Residential	Taxable Total:	112,700	203,800	0	316,500
500100	8054EK A 13 SW-12-20-3-5 6,000 Sq. Feet 511 WINDSOR AVE. N.W.				I Individual				
	R LAND & IMPROVEMENTS	T	2	Residential	Taxable Total:	112,700	130,000	0	242,700
500110	8054EK A 14 SW-12-20-3-5 6,000 Sq. Feet 509 WINDSOR AVE. N.W.				I Individual				
	R LAND & IMPROVEMENTS	T	2	Residential	Taxable Total:	112,700	147,100	0	259,800
500120	8054EK A 15,16 SW-12-20-3-5 12,000 Sq. Feet 505 WINDSOR AVE. N.W.				I Individual				
	R LAND & IMPROVEMENTS	T	2	Residential	Taxable Total:	134,100	188,700	0	322,800
500140	8054EK A 17 SW-12-20-3-5 6,000 Sq. Feet 503 WINDSOR AVE. N.W.				I Individual				
	R LAND & IMPROVEMENTS	T	2	Residential	Taxable Total:	112,700	228,300	0	341,000
500150	8054EK A 18 SW-12-20-3-5 6,000 Sq. Feet 501 WINDSOR AVE. NW				I Individual				
	R LAND & IMPROVEMENTS	T	2	Residential	Taxable Total:	112,700	162,200	0	274,900
500160	8054EK B 1 SW-12-20-3-5 6,780 Sq. Feet 502 WINDSOR AVE. N.W.				I Individual				
	R LAND & IMPROVEMENTS	T	2	Residential	Taxable Total:	116,200	106,200	0	222,400
500170	8054EK B 2 SW-12-20-3-5 6,780 Sq. Feet 504 WINDSOR AVE. N.W.				I Individual				
	R LAND & IMPROVEMENTS	T	2	Residential	Taxable Total:	116,200	136,200	0	252,400
500180	8054EK B 3 SW-12-20-3-5 13,560 Sq. Feet 156 JOHN ST. N.W.				I Individual				
	R LAND & IMPROVEMENTS	T	2	Residential	Taxable Total:	136,700	81,900	0	218,600
500200	8054EK B 4 SW-12-20-3-5 2.00 Acres 514 WINDSOR AVE. N.W.				TOWN OF TURNER VALLEY TOWN OFFICE M Municipal				
	NR LAND & IMPROVEMENTS	E	10	Municipal Public Lands-Exempt	Exempt Total:	240,000	470,000	0	710,000
500250	8054EK B 5 SW-12-20-3-5 2.00 Acres 526 WINDSOR AVE. N.W.				Town Forestry Garage Storage M Municipal				
	NR LAND & IMPROVEMENTS	E	10	Municipal Public Lands-Exempt	Exempt Total:	240,000	132,700	0	372,700



# 2022 Assessment Roll for 2023 Taxation

Assessment Year: 2022  
Tax Year: 2023

Roll	Legal Address					Land	Impr.	Other	Total
500300	7710288 A 5 SW-12-20-3-5 2,940 Sq. Feet 512 SUNSET BLVD. N.W.				I Individual				
	R LAND & IMPROVEMENTS	T	2	Residential	Taxable Total:	74,100	122,200	0	196,300
500310	7710288 A 4 SW-12-20-3-5 2,160 Sq. Feet 514 SUNSET BLVD. N.W.				I Individual				
	R LAND & IMPROVEMENTS	T	2	Residential	Taxable Total:	54,400	122,900	0	177,300
500320	7710288 A 3 SW-12-20-3-5 2,160 Sq. Feet 516 SUNSET BLVD. N.W.				I Individual				
	R LAND & IMPROVEMENTS	T	2	Residential	Taxable Total:	54,400	130,700	0	185,100
500330	7710288 A 2 SW-12-20-3-5 2,940 Sq. Feet 518 SUNSET BLVD. N.W.				I Individual				
	R LAND & IMPROVEMENTS	T	2	Residential	Taxable Total:	74,100	121,700	0	195,800
500340	7710288 A 1 SE-12-20-3-5 7,970 Sq. Feet 102 SUNSET BLVD. N.W.				I Individual				
	R LAND & IMPROVEMENTS	T	2	Residential	Taxable Total:	145,900	216,800	0	362,700
600010	2474DN A 1 SE-12-20-3-5 8,780 Sq. Feet 146 MAIN ST. N.W.				Country Store Diner I Individual				
	NR LAND & IMPROVEMENTS	T	3	Commercial	Taxable Total:	0	0	318,200	318,200
600015	2474DN 10'A 10 SE-12-20-3-5 250 Sq. Feet 103 EDGAR AVE. N.W.				I Individual				
	NR LAND	T	3	Commercial	Taxable Total:	1,400	0	0	1,400
600020	2474DN A 1-3 SE-12-20-3-5 5,592 Sq. Feet 105 EDGAR AVE. N.W.				I Individual				
	NR LAND & IMPROVEMENTS	T	3	Commercial	Taxable Total:	0	0	338,000	338,000
600030	0311914 26 34 SE-12-20-3-5 7,039 Sq. Feet 140 MAIN ST. N.W.				TURNER VALLEY BUSINESS OFFICES I Individual				
	NR LAND & IMPROVEMENTS	T	3	Commercial	Taxable Total:	0	0	369,200	369,200
600040	0311914 26 35 SE-12-20-3-5 9,513 Sq. Feet 136 Main Street NW				VACANT LOT NORTH OF POST OFFICE I Individual				
	NR LAND	T	3	Commercial	Taxable Total:	155,800	0	0	155,800
600050	2474DN 6,7 SE-12-20-3-5 9,780 Sq. Feet 132 MAIN ST. N.W.				Mountain Air Cannabis I Individual				
	NR LAND & IMPROVEMENTS	T	3	Commercial	Taxable Total:	0	0	219,300	219,300



## 2022 Assessment Roll for 2023 Taxation

Assessment Year: 2022  
Tax Year: 2023

Roll	Legal Address					Land	Impr.	Other	Total
600060	2474DN 8-10 SE-12-20-3-5 12,410 Sq. Feet 128 MAIN ST. N.W.					Real Estate and Accounting Office C Corporation			
	NR LAND & IMPROVEMENTS	T	3	Commercial		Taxable Total:	0	0	331,300
600070	2474DN 10-13 SE-12-20-3-5 14,850 Sq. Feet 118 MAIN ST. N.W.					TWO STOREY STRIP MALL I Individual			331,300
	NR LAND & IMPROVEMENTS	T	3	Commercial		Taxable Total:	0	0	894,200
600075	2474DN Lane 13-14 SE-12-20-3-5 3,600 Sq. Feet 114 Main Street NW					C Corporation			
	NR LAND	T	3	Commercial		Taxable Total:	40,700	0	0
600080	2474DN 14-16 SE-12-20-3-5 14,040 Sq. Feet 112 MAIN ST. N.W.					I Individual			40,700
	NR LAND	T	3	Commercial		Taxable Total:	256,600	0	0
600095	2474DN 17 SE-12-20-3-5 4,680 Sq. Feet 107 Main St. NW					26' X 180' = 4680ft2 I Individual			256,600
	NR LAND	T	3	Commercial		Taxable Total:	123,200	0	0
600100	2474DN 18,19 SE-12-20-3-5 9,780 Sq. Feet 104 MAIN ST. N.W.					Turner Valley Post Office I Individual			123,200
	NR LAND & IMPROVEMENTS	T	3	Commercial		Taxable Total:	0	0	489,300
600105	2474DN 20 SE-12-20-3-5 6,020 Sq. Feet 102 MAIN ST. N.W.					Corner Lot used for off street parking I Individual			489,300
	NR LAND	T	3	Commercial		Taxable Total:	124,800	0	0
600110	2474DN 21-24 SE-12-20-3-5 20,020 Sq. Feet 104 SUNSET BLVD. N.W.					BLUE METAL CLAD SHOP AS A STRIP MALL I Individual			124,800
	NR LAND & IMPROVEMENTS	T	3	Commercial		Taxable Total:	0	0	463,800
600130	2474DN 25,26 SE-12-20-3-5 9,780 Sq. Feet 112 SUNSET BLVD. N.W.					SAX AUTO BODY I Individual			463,800
	NR LAND & IMPROVEMENTS	T	3	Commercial		Taxable Total:	0	0	351,700
600140	2474DN 27,28 SE-12-20-3-5 9,780 Sq. Feet 116 SUNSET BLVD. N.W.					I Individual			351,700
	NR LAND & IMPROVEMENTS	T	3	Commercial		Taxable Total:	0	0	133,700
600150	2474DN 29,30 SE-12-20-3-5 9,776 Sq. Feet 120 SUNSET BLVD. N.W.					Vacant Commercial Lot I Individual			133,700
	NR LAND	T	3	Commercial		Taxable Total:	140,300	0	0



## 2022 Assessment Roll for 2023 Taxation

Assessment Year: 2022  
Tax Year: 2023

Roll	Legal Address					Land	Impr.	Other	Total
600154	2474DN 31,32 SE-12-20-3-5 9,776 Sq. Feet 124 SUNSET BLVD. N.W.					Vacant Commercial Lot I Individual			
	NR LAND	T	3	Commercial	Taxable Total:	140,300	0	0	140,300
600160	2474DN 33 SE-12-20-3-5 7,520 Sq. Feet 130 SUNSET BLVD. N.W.					Evening Light Tabernacle I Individual			
	R LAND & IMPROVEMENTS	T	2	Residential		18,440	47,500	0	65,940
	NR	E	22	Religious		90,060	304,700	0	394,760
					Totals:	108,500	352,200	0	460,700
602010	7423DQ 2 1-3 SE-12-20-3-5 9,000 Sq. Feet 318 MAIN ST. N.W.					I Individual			
	R LAND & IMPROVEMENTS	T	2	Residential	Taxable Total:	114,600	81,100	0	195,700
602020	7423DQ 2 4,5 SE-12-20-3-5 6,000 Sq. Feet 314 MAIN ST. N.W.					CANDY STORE - FORMER OLD RESIDENCE I Individual			
	NR LAND & IMPROVEMENTS	T	3	Commercial	Taxable Total:	102,300	90,300	0	192,600
602040	7423DQ 2 6-9 SE-12-20-3-5 12,000 Sq. Feet 306 MAIN ST. N.W.					I Individual			
	R LAND & IMPROVEMENTS	T	2	Residential	Taxable Total:	121,700	124,200	0	245,900
602050	7423DQ 2 10,11 SE-12-20-3-5 7,080 Sq. Feet 302 MAIN ST. N.W.					PLANET PETROLEUM AND AUTO WORKS SHOP I Individual			
	NR LAND & IMPROVEMENTS	T	3	Commercial	Taxable Total:	0	0	344,300	344,300
602060	8054EK 2 12,E13 SE-12-20-3-5 5,940 Sq. Feet 108 FRONTENAC AVE. N.W.					I Individual			
	R LAND & IMPROVEMENTS	T	2	Residential	Taxable Total:	101,500	138,900	0	240,400
602070	8054EK 2 13,14 SE-12-20-3-5 5,940 Sq. Feet 110 FRONTENAC AVE. N.W.					I Individual			
	R LAND & IMPROVEMENTS	T	2	Residential	Taxable Total:	101,500	201,700	0	303,200
602080	8054EK 2 15,16 SE-12-20-3-5 7,920 Sq. Feet 112 FRONTENAC AVE. N.W.					I Individual			
	R LAND & IMPROVEMENTS	T	2	Residential	Taxable Total:	110,200	187,300	0	297,500
602090	8054EK 2 17,P18 SE-12-20-3-5 5,020 Sq. Feet 114 FRONTENAC AVE. N.W.					I Individual			
	R LAND & IMPROVEMENTS	T	2	Residential	Taxable Total:	89,500	267,000	0	356,500



# 2022 Assessment Roll for 2023 Taxation

Assessment Year: 2022  
Tax Year: 2023

Roll	Legal Address					Land	Impr.	Other	Total
602100	8054EK 2 P18,19 SE-12-20-3-5 3,960 Sq. Feet 116 FRONTENAC AVE. N.W.				I Individual				
	R LAND & IMPROVEMENTS	T	2	Residential	Taxable Total:	72,400	74,100	0	146,500
602110	8054EK 2 19,20 SE-12-20-3-5 5,940 Sq. Feet 118 FRONTENAC AVE. N.W.				I Individual				
	R LAND & IMPROVEMENTS	T	2	Residential	Taxable Total:	101,500	244,400	0	345,900
602120	8054EK 2 21 SE-12-20-3-5 3,960 Sq. Feet 120 FRONTENAC AVE. N.W.				I Individual				
	R LAND & IMPROVEMENTS	T	2	Residential	Taxable Total:	72,400	169,200	0	241,600
602130	8054EK 2 22,23 SE-12-20-3-5 7,520 Sq. Feet 122 FRONTENAC AVE. N.W.				I Individual				
	R LAND & IMPROVEMENTS	T	2	Residential	Taxable Total:	108,500	26,700	0	135,200
602140	8054EK 2 23,24 SE-12-20-3-5 3,400 Sq. Feet 124 FRONTENAC AVE. N.W.				I Individual				
	R LAND & IMPROVEMENTS	T	2	Residential	Taxable Total:	60,900	88,000	0	148,900
602150	8054EK 2 25-W27 SE-12-20-3-5 14,470 Sq. Feet 125 ROYAL AVE. N.W.				United Church I Individual				
	NR LAND & IMPROVEMENTS	E	22	Religious	Exempt Total:	125,400	1,034,000	0	1,159,400
602160	8054EK 2 27-29 SE-12-20-3-5 9,220 Sq. Feet 115 ROYAL AVE. N.W.				I Individual				
	R LAND & IMPROVEMENTS	T	2	Residential	Taxable Total:	115,500	165,900	0	281,400
602170	8054EK 2 29-31 SE-12-20-3-5 10,800 Sq. Feet 113 ROYAL AVE. N.W.				I Individual				
	R LAND & IMPROVEMENTS	T	2	Residential	Taxable Total:	113,900	224,600	0	338,500
602180	8054EK 2 31,32 SE-12-20-3-5 7,060 Sq. Feet 111 ROYAL AVE. N.W.				I Individual				
	R LAND & IMPROVEMENTS	T	2	Residential	Taxable Total:	106,600	183,300	0	289,900
602190	8054EK 2 33,P34 SE-12-20-3-5 7,200 Sq. Feet 109 ROYAL AVE. N.W.				I Individual				
	R LAND & IMPROVEMENTS	T	2	Residential	Taxable Total:	107,200	115,000	0	222,200
602200	8054EK 2 34,35 SE-12-20-3-5 7,060 Sq. Feet 107 ROYAL AVE. N.W.				I Individual				
	R LAND & IMPROVEMENTS	T	2	Residential	Taxable Total:	106,600	108,500	0	215,100



## 2022 Assessment Roll for 2023 Taxation

Assessment Year: 2022  
Tax Year: 2023

Roll	Legal Address	Land	Impr.	Other	Total
602210	8054EK 2 36 SE-12-20-3-5 4,750 Sq. Feet 105 ROYAL AVE. N.W.				
	R LAND & IMPROVEMENTS T 2 Residential				
	Taxable Total:	86,000	188,800	0	274,800
603000	7423DQ 3 1-3 SE-12-20-3-5 8,640 Sq. Feet 230 Main Street NW				
	Excepting out South 3' of Lot 3 I Individual				
	NR LAND T 3 Commercial				
	Taxable Total:	148,200	0	0	148,200
603010	7423DQ 3 4-5 SE-12-20-3-5 6,360 Sq. Feet 220 MAIN ST. N.W.				
	I Individual				
	NR LAND T 3 Commercial				
	Taxable Total:	128,000	0	0	128,000
603030	7423DQ 3 6,7 SE-12-20-3-5 6,000 Sq. Feet 210 MAIN ST. N.W.				
	I Individual				
	NR LAND T 3 Commercial				
	Taxable Total:	124,600	0	0	124,600
603040	7423DQ 3 8,9 SE-12-20-3-5 6,000 Sq. Feet 206 MAIN ST. N.W.				
	LIQUOR STORE - TURNER VALLEY MAIN STREET I Individual				
	NR LAND & IMPROVEMENTS T 3 Commercial				
	Taxable Total:	0	0	240,300	240,300
603050	7423DQ 3 10,11 SE-12-20-3-5 6,000 Sq. Feet 202 MAIN STREET NORTH WEST				
	COYOTE MOON CAFE I Individual				
	NR LAND & IMPROVEMENTS T 3 Commercial				
	Taxable Total:	0	0	399,000	399,000
603060	2229EW 3 12 SE-12-20-3-5 6,300 Sq. Feet 108 EDGAR AVE. N.W.				
	I Individual				
	R LAND & IMPROVEMENTS T 2 Residential				
	Taxable Total:	103,500	134,600	0	238,100
603070	2229EW 3 13 SE-12-20-3-5 6,300 Sq. Feet 110 EDGAR AVE. N.W.				
	I Individual				
	R LAND & IMPROVEMENTS T 2 Residential				
	Taxable Total:	103,500	103,200	0	206,700
603080	2229EW 3 14,15 SE-12-20-3-5 8,160 Sq. Feet 114 EDGAR AVE. N.W.				
	I Individual				
	R LAND & IMPROVEMENTS T 2 Residential				
	Taxable Total:	111,100	177,100	0	288,200
603090	2229EW 3 16,17 SE-12-20-3-5 8,060 Sq. Feet 118 EDGAR AVE. N.W.				
	I Individual				
	R LAND & IMPROVEMENTS T 2 Residential				
	Taxable Total:	110,700	152,400	0	263,100
603100	2229EW 3 18 SE-12-20-3-5 4,160 Sq. Feet 120 EDGAR AVE. N.W.				
	I Individual				
	R LAND & IMPROVEMENTS T 2 Residential				
	Taxable Total:	76,500	105,800	0	182,300



# 2022 Assessment Roll for 2023 Taxation

Assessment Year: 2022  
Tax Year: 2023

Roll	Legal Address					Land	Impr.	Other	Total
603110	2229EW 3 19,P20 SE-12-20-3-5 7,560 Sq. Feet 122 EDGAR AVE. N.W.				I Individual				
	R LAND & IMPROVEMENTS	T	2	Residential	Taxable Total:	108,700	250,600	0	359,300
603120	2229EW 3 PT20 SE-12-20-3-5 6,300 Sq. Feet 124 EDGAR AVE. N.W.				I Individual				
	R LAND & IMPROVEMENTS	T	2	Residential	Taxable Total:	103,500	218,400	0	321,900
603130	2229EW 3 21 SE-12-20-3-5 7,060 Sq. Feet 201 HUBERT ST. N.W.				I Individual				
	R LAND & IMPROVEMENTS	T	2	Residential	Taxable Total:	106,600	101,500	0	208,100
603140	2229EW 3 22 SE-12-20-3-5 5,290 Sq. Feet 121 FRONTENAC AVE. N.W.				I Individual				
	R LAND & IMPROVEMENTS	T	2	Residential	Taxable Total:	93,000	246,300	0	339,300
603150	2229EW 3 23 SE-12-20-3-5 6,450 Sq. Feet 119 FRONTENAC AVE. N.W.				I Individual				
	R LAND & IMPROVEMENTS	T	2	Residential	Taxable Total:	104,100	252,700	0	356,800
603160	2229EW 3 24 SE-12-20-3-5 6,450 Sq. Feet 117 FRONTENAC AVE. N.W.				I Individual				
	R LAND & IMPROVEMENTS	T	2	Residential	Taxable Total:	104,100	109,100	0	213,200
603170	2229EW 3 25 SE-12-20-3-5 5,144 Sq. Feet 115 FRONTENAC AVE. N.W.				WEST 40 FEET OF LOT 25 I Individual				
	R LAND & IMPROVEMENTS	T	2	Residential	Taxable Total:	91,100	136,700	0	227,800
603175	2229EW 3 25-27 SE-12-20-3-5 9,550 Sq. Feet 113 FRONTENAC AVE. N.W.				I Individual				
	R LAND & IMPROVEMENTS	T	2	Residential	Taxable Total:	116,800	40,100	0	156,900
603190	2229EW 3 28,29 SE-12-20-3-5 8,514 Sq. Feet 109 FRONTENAC AVE. N.W.				I Individual				
	R LAND & IMPROVEMENTS	T	2	Residential	Taxable Total:	112,600	83,900	0	196,500
603200	2229EW 3 W.30 SE-12-20-3-5 3,230 Sq. Feet 107B FRONTENAC AVE. N.W.				I Individual				
	R LAND & IMPROVEMENTS	T	2	Residential	Taxable Total:	71,800	160,700	0	232,500
603210	2229EW 3 E.30 SE-12-20-3-5 3,230 Sq. Feet 107A FRONTENAC AVE. N.W.				I Individual				
	R LAND & IMPROVEMENTS	T	2	Residential	Taxable Total:	71,800	160,700	0	232,500





## 2022 Assessment Roll for 2023 Taxation

Assessment Year: 2022  
Tax Year: 2023

Roll	Legal Address					Land	Impr.	Other	Total
603220	2229EW 3 W31 SE-12-20-3-5 3,225 Sq. Feet 105B FRONTENAC AVE. N.W.				WEST HALF OF LOT 31 I Individual				
	R LAND & IMPROVEMENTS	T	2	Residential	Taxable Total:	74,600	162,000	0	236,600
603230	2229EW 3 E31 SE-12-20-3-5 3,225 Sq. Feet 105A FRONTENAC AVE. N.W.				I Individual				
	R LAND & IMPROVEMENTS	T	2	Residential	Taxable Total:	74,600	162,000	0	236,600
604010	7423DQ 4 1,2 SE-12-20-3-5 7,920 Sq. Feet 210 SUNSET BLVD. N.W.				I Individual				
	R LAND & IMPROVEMENTS	T	2	Residential	Taxable Total:	110,200	137,400	0	247,600
604020	7423DQ 4 3 SE-12-20-3-5 3,960 Sq. Feet 212 SUNSET BLVD. N.W.				I Individual				
	R LAND & IMPROVEMENTS	T	2	Residential	Taxable Total:	83,300	53,600	0	136,900
604030	7423DQ 4 4,P5 SE-12-20-3-5 5,940 Sq. Feet 214 SUNSET BLVD. N.W.				I Individual				
	R LAND & IMPROVEMENTS	T	2	Residential	Taxable Total:	101,500	115,400	0	216,900
604040	7423DQ 4 W5,6 SE-12-20-3-5 5,940 Sq. Feet 216 SUNSET BLVD. N.W.				I Individual				
	R LAND & IMPROVEMENTS	T	2	Residential	Taxable Total:	101,500	188,600	0	290,100
604050	7423DQ 4 7 SE-12-20-3-5 3,960 Sq. Feet 218 SUNSET BLVD. N.W.				I Individual				
	R LAND & IMPROVEMENTS	T	2	Residential	Taxable Total:	72,400	39,900	0	112,300
604060	7423DQ 4 8 SE-12-20-3-5 3,960 Sq. Feet 220 SUNSET BLVD. N.W.				I Individual				
	R LAND & IMPROVEMENTS	T	2	Residential	Taxable Total:	72,400	43,900	0	116,300
604070	7423DQ 4 9,10 SE-12-20-3-5 7,920 Sq. Feet 222 SUNSET BLVD. NW				I Individual				
	R LAND & IMPROVEMENTS	T	2	Residential	Taxable Total:	110,200	81,500	0	191,700
604080	7423DQ 4 11,12 SE-12-20-3-5 7,920 Sq. Feet 224 SUNSET BLVD. N.W.				I Individual				
	R LAND & IMPROVEMENTS	T	2	Residential	Taxable Total:	110,200	203,000	0	313,200
604090	7423DQ 4 13 SE-12-20-3-5 6,360 Sq. Feet 226 SUNSET BLVD. N.W.				I Individual				
	R LAND & IMPROVEMENTS	T	2	Residential	Taxable Total:	103,800	143,400	0	247,200



## 2022 Assessment Roll for 2023 Taxation

Assessment Year: 2022  
Tax Year: 2023


Roll	Legal Address					Land	Impr.	Other	Total
604100	8054EK 4 14 SE-12-20-3-5 5,880 Sq. Feet 202 Sunset Blvd. N.W.				I Individual				
	R LAND & IMPROVEMENTS	T	2	Residential	Taxable Total:	107,800	167,000	0	274,800
604105	8054EK 4 14,15 SE-12-20-3-5 6,120 Sq. Feet 204 SUNSET BLVD. N.W.				I Individual				
	R LAND & IMPROVEMENTS	T	2	Residential	Taxable Total:	110,000	123,000	0	233,000
604110	8054EK 4 15,16 SE-12-20-3-5 5,970 Sq. Feet 206 SUNSET BLVD. N.W.				I Individual				
	R LAND & IMPROVEMENTS	T	2	Residential	Taxable Total:	101,900	150,800	0	252,700
604120	8054EK 4 17 SE-12-20-3-5 6,000 Sq. Feet 208 SUNSET BLVD. N.W.				I Individual				
	R LAND & IMPROVEMENTS	T	2	Residential	Taxable Total:	102,300	114,700	0	217,000
604130	8054EK 4 PT18 SE-12-20-3-5 10,812 Sq. Feet 106 HUBERT ST. N.W.				I Individual				
	R LAND & IMPROVEMENTS	T	2	Residential	Taxable Total:	119,900	46,200	0	166,100
604140	3603FD 4 19 SE-12-20-3-5 8,270 Sq. Feet 201 WINDSOR AVE. N.W.				I Individual				
	R LAND & IMPROVEMENTS	T	2	Residential	Taxable Total:	139,500	616,600	0	756,100
604150	9212439 4 18A SE-12-20-3-5 6,000 Sq. Feet 203 WINDSOR AVE. N.W.				I Individual				
	R LAND & IMPROVEMENTS	T	2	Residential	Taxable Total:	102,300	33,800	0	136,100
604160	3603FD 4 20,P21 SE-12-20-3-5 6,600 Sq. Feet 207 WINDSOR AVE. N.W.				I Individual				
	R LAND & IMPROVEMENTS	T	2	Residential	Taxable Total:	104,700	81,600	0	186,300
604170	3603FD 4 P21,22 SE-12-20-3-5 11,280 Sq. Feet 211 WINDSOR AVE. NW				I Individual				
	R LAND & IMPROVEMENTS	T	2	Residential	Taxable Total:	120,600	149,700	0	270,300
604180	1178LK 4 23A SE-12-20-3-5 9,000 Sq. Feet 213 WINDSOR AVE. N.W.				I Individual				
	R LAND & IMPROVEMENTS	T	2	Residential	Taxable Total:	114,600	256,100	0	370,700
604190	1178LK 4 24A SE-12-20-3-5 9,000 Sq. Feet 215 WINDSOR AVE. N.W.				I Individual				
	R LAND & IMPROVEMENTS	T	2	Residential	Taxable Total:	114,600	190,500	0	305,100



## 2022 Assessment Roll for 2023 Taxation

Assessment Year: 2022  
Tax Year: 2023

Roll	Legal Address					Land	Impr.	Other	Total
604200	3603FD 4 26 SE-12-20-3-5 6,000 Sq. Feet 217 WINDSOR AVE. N.W.				I Individual				
	R LAND & IMPROVEMENTS	T	2	Residential	Taxable Total:	102,300	70,900	0	173,200
604210	3603FD 4 27 SE-12-20-3-5 6,000 Sq. Feet 219 WINDSOR AVE. N.W.				I Individual				
	R LAND & IMPROVEMENTS	T	2	Residential	Taxable Total:	102,300	163,600	0	265,900
604220	3603FD 4 28 SE-12-20-3-5 6,000 Sq. Feet 221 WINDSOR AVE. N.W.				I Individual				
	R LAND & IMPROVEMENTS	T	2	Residential	Taxable Total:	102,300	206,100	0	308,400
605010	7423DQ 5 1,E2 SE-12-20-3-5 5,940 Sq. Feet 302 SUNSET BLVD. N.W.				I Individual				
	R LAND & IMPROVEMENTS	T	2	Residential	Taxable Total:	111,800	98,700	0	210,500
605020	7423DQ 5 2-4 SE-12-20-3-5 9,900 Sq. Feet 304 SUNSET BLVD. N.W.				I Individual				
	R LAND & IMPROVEMENTS	T	2	Residential	Taxable Total:	130,300	122,600	0	252,900
605030	7423DQ 5 5,6 SE-12-20-3-5 7,920 Sq. Feet 306 SUNSET BLVD. N.W.				I Individual				
	R LAND & IMPROVEMENTS	T	2	Residential	Taxable Total:	121,400	200,000	0	321,400
605040	7423DQ 5 7,EB SE-12-20-3-5 5,940 Sq. Feet 308 SUNSET BLVD. N.W.				I Individual				
	R LAND & IMPROVEMENTS	T	2	Residential	Taxable Total:	111,800	85,400	0	197,200
605050	7423DQ 5 W8,9 SE-12-20-3-5 5,940 Sq. Feet 310 SUNSET BLVD. N.W.				I Individual				
	R LAND & IMPROVEMENTS	T	2	Residential	Taxable Total:	111,800	121,700	0	233,500
605060	7423DQ 5 10,11 SE-12-20-3-5 7,920 Sq. Feet 312 SUNSET BLVD. N.W.				I Individual				
	R LAND & IMPROVEMENTS	T	2	Residential	Taxable Total:	121,400	113,600	0	235,000
605070	9311679 5 34 SE-12-20-3-5 5,930 Sq. Feet 314 SUNSET BLVD. N.W.				I Individual				
	R LAND & IMPROVEMENTS	T	2	Residential	Taxable Total:	111,700	90,000	0	201,700
605075	9311679 5 35 SE-12-20-3-5 5,930 Sq. Feet 316 SUNSET BLVD. N.W.				I Individual				
	R LAND & IMPROVEMENTS	T	2	Residential	Taxable Total:	111,700	187,000	0	298,700



## 2022 Assessment Roll for 2023 Taxation

Assessment Year: 2022  
Tax Year: 2023

Roll	Legal Address					Land	Impr.	Other	Total
605078	7423DQ 5 15-17 SE-12-20-3-5 11,880 Sq. Feet 320 SUNSET BLVD. N.W.				I Individual				
	R LAND & IMPROVEMENTS	T	2	Residential	Taxable Total:	133,900	131,900	0	265,800
605090	7423DQ 5 18,19 SE-12-20-3-5 7,920 Sq. Feet 324 SUNSET BLVD. N.W.				I Individual				
	R LAND & IMPROVEMENTS	T	2	Residential	Taxable Total:	121,400	75,500	0	196,900
605100	7423DQ 5 20 SE-12-20-3-5 3,960 Sq. Feet 328 SUNSET BLVD. N.W.				I Individual				
	R LAND & IMPROVEMENTS	T	2	Residential	Taxable Total:	79,800	144,000	0	223,800
605110	3603FD 5 21,W22 SE-12-20-3-5 10,200 Sq. Feet 321 WINDSOR AVE. N.W.				WEST HALF OF LOT 21 AND LOT 22 I Individual				
	R LAND & IMPROVEMENTS	T	2	Residential	Taxable Total:	131,200	215,400	0	346,600
605120	3603FD 5 E22P23 SE-12-20-3-5 7,800 Sq. Feet 319 WINDSOR AVE. N.W.				I Individual				
	R LAND & IMPROVEMENTS	T	2	Residential	Taxable Total:	120,900	123,000	0	243,900
605125	3603FD 5 P23,24 SE-12-20-3-5 7,200 Sq. Feet 317 WINDSOR AVE. N.W.				I Individual				
	R LAND & IMPROVEMENTS	T	2	Residential	Taxable Total:	118,100	201,900	0	320,000
605130	3603FD 5 25 SE-12-20-3-5 6,000 Sq. Feet 315 WINDSOR AVE. N.W.				I Individual				
	R LAND & IMPROVEMENTS	T	2	Residential	Taxable Total:	112,700	234,500	0	347,200
605135	3603FD 5 W26 SE-12-20-3-5 5,400 Sq. Feet 313 WINDSOR AVE. N.W.				WEST PORTION OF LOT 26. I Individual				
	R LAND & IMPROVEMENTS	T	2	Residential	Taxable Total:	104,100	263,600	0	367,700
605140	3603FD 5 E26,27 SE-12-20-3-5 6,600 Sq. Feet 311 WINDSOR AVE. N.W.				I Individual				
	R LAND & IMPROVEMENTS	T	2	Residential	Taxable Total:	115,400	186,600	0	302,000
605150	3603FD 5 28 SE-12-20-3-5 6,000 Sq. Feet 309 WINDSOR AVE. N.W.				I Individual				
	R LAND & IMPROVEMENTS	T	2	Residential	Taxable Total:	112,700	163,000	0	275,700
605160	3603FD 5 29,W30 SE-12-20-3-5 9,000 Sq. Feet 307 WINDSOR AVE. N.W.				I Individual				
	R LAND & IMPROVEMENTS	T	2	Residential	Taxable Total:	126,300	171,200	0	297,500



# 2022 Assessment Roll for 2023 Taxation

Assessment Year: 2022  
Tax Year: 2023

Roll	Legal Address					Land	Impr.	Other	Total
605170	3603FD 5 E30,31 SE-12-20-3-5 9,000 Sq. Feet 305 WINDSOR AVE. NW				I Individual				
	R LAND & IMPROVEMENTS	T	2	Residential	Taxable Total:	126,300	193,200	0	319,500
605180	3603FD 5 32,33 SE-12-20-3-5 12,000 Sq. Feet 301 WINDSOR AVE. N.W.				I Individual				
	R LAND & IMPROVEMENTS	T	2	Residential	Taxable Total:	143,500	424,900	0	568,400
606010	3138FM 6 E1 SE-12-20-3-5 4,500 Sq. Feet 401A WINDSOR AVE. N.W.				I Individual				
	R LAND & IMPROVEMENTS	T	2	Residential	Taxable Total:	100,300	133,900	0	234,200
606020	3138FM 6 W1 SE-12-20-3-5 4,500 Sq. Feet 401B WINDSOR AVE. N.W.				I Individual				
	R LAND & IMPROVEMENTS	T	2	Residential	Taxable Total:	100,300	127,600	0	227,900
606030	3138FM 6 2 SE-12-20-3-5 9,000 Sq. Feet 403 WINDSOR AVE. N.W.				I Individual				
	R LAND & IMPROVEMENTS	T	2	Residential	Taxable Total:	126,300	123,800	0	250,100
606040	3138FM 6 3 SE-12-20-3-5 10,560 Sq. Feet 405 WINDSOR AVE. N.W.				P Provincial				
	R LAND & IMPROVEMENTS	E	27	Lodge Accommodation	Exempt Total:	131,700	461,200	0	592,900
606050	3138FM 6 4,5 SE-12-20-3-5 12,000 Sq. Feet 407 WINDSOR AVE. N.W.				I Individual				
	R LAND & IMPROVEMENTS	T	2	Residential	Taxable Total:	134,100	214,900	0	349,000
606060	3138FM 6 6 SE-12-20-3-5 6,000 Sq. Feet 411 WINDSOR AVE. N.W.				I Individual				
	R LAND & IMPROVEMENTS	T	2	Residential	Taxable Total:	112,700	210,600	0	323,300
606070	3138FM 6 7 SE-12-20-3-5 6,000 Sq. Feet 413 WINDSOR AVE. N.W.				I Individual				
	R LAND & IMPROVEMENTS	T	2	Residential	Taxable Total:	112,700	168,400	0	281,100
606080	3138FM 6 8 SE-12-20-3-5 6,000 Sq. Feet 415 WINSOR AVE. N.W.				I Individual				
	R LAND & IMPROVEMENTS	T	2	Residential	Taxable Total:	112,700	140,700	0	253,400
606090	3138FM 6 9 SE-12-20-3-5 6,000 Sq. Feet 417 WINDSOR AVE. N.W.				I Individual				
	R LAND & IMPROVEMENTS	T	2	Residential	Taxable Total:	112,700	178,200	0	290,900



## 2022 Assessment Roll for 2023 Taxation

Assessment Year: 2022  
Tax Year: 2023

Roll	Legal Address					Land	Impr.	Other	Total
606510	7423DQ 6 1,2 SE-12-20-3-5 5,160 Sq. Feet 402 SUNSET BLVD. N.W.				I Individual				
	R LAND & IMPROVEMENTS	T	2	Residential	Taxable Total:	100,600	43,200	0	143,800
606520	7423DQ 6 W2,3 SE-12-20-3-5 6,720 Sq. Feet 404 SUNSET BOULEVARD N.W.				I Individual				
	R LAND & IMPROVEMENTS	T	2	Residential	Taxable Total:	116,000	203,300	0	319,300
606525	7423DQ 6 4-6 SE-12-20-3-5 11,880 Sq. Feet 406 SUNSET BLVD. N.W.				I Individual				
	R LAND & IMPROVEMENTS	T	2	Residential	Taxable Total:	133,900	214,900	0	348,800
606540	7423DQ 6 7,8 SE-12-20-3-5 7,920 Sq. Feet 410 SUNSET BLVD. N.W.				I Individual				
	R LAND & IMPROVEMENTS	T	2	Residential	Taxable Total:	121,400	153,300	0	274,700
606550	7423DQ 6 9,P10 SE-12-20-3-5 5,940 Sq. Feet 414 SUNSET BLVD. N.W.				I Individual				
	R LAND & IMPROVEMENTS	T	2	Residential	Taxable Total:	111,800	58,300	0	170,100
606560	7423DQ 6 10,11 SE-12-20-3-5 5,940 Sq. Feet 416 SUNSET BLVD. N.W.				I Individual				
	R LAND & IMPROVEMENTS	T	2	Residential	Taxable Total:	111,800	158,800	0	270,600
606570	7423DQ 6 12,13 SE-12-20-3-5 5,940 Sq. Feet 418 SUNSET BLVD. N.W.				I Individual				
	R LAND & IMPROVEMENTS	T	2	Residential	Taxable Total:	111,800	137,900	0	249,700
606580	7423DQ 6 13-15 SE-12-20-3-5 7,920 Sq. Feet 420 SUNSET BLVD. N.W.				I Individual				
	R LAND & IMPROVEMENTS	T	2	Residential	Taxable Total:	121,400	107,200	0	228,600
606590	7423DQ 6 15,16 SE-12-20-3-5 7,080 Sq. Feet 422 SUNSET BLVD. N.W.				I Individual				
	R LAND & IMPROVEMENTS	T	2	Residential	Taxable Total:	117,600	154,400	0	272,000
607010	3138FM 7 10 SE-12-20-3-5 6,000 Sq. Feet 151 JOHN ST. N.W.				I Individual				
	R LAND & IMPROVEMENTS	T	2	Residential	Taxable Total:	112,700	236,200	0	348,900
607020	3138FM 7 11,12 SE-12-20-3-5 12,000 Sq. Feet 418 WINDSOR AVE. NW				I Individual				
	R LAND & IMPROVEMENTS	T	2	Residential	Taxable Total:	134,100	208,900	0	343,000



# 2022 Assessment Roll for 2023 Taxation

Assessment Year: 2022  
Tax Year: 2023

Roll	Legal Address					Land	Impr.	Other	Total
607030	3138FM 7 13,14 SE-12-20-3-5 12,000 Sq. Feet 412 WINDSOR AVE. N.W.				I Individual				
	R LAND & IMPROVEMENTS	T	2	Residential	Taxable Total:	134,100	180,000	0	314,100
607040	3138FM 7 15,16 SE-12-20-3-5 9,600 Sq. Feet 410 WINSOR AVE. N.W.				I Individual				
	R LAND & IMPROVEMENTS	T	2	Residential	Taxable Total:	129,000	223,600	0	352,600
607050	3138FM 7 16,17 SE-12-20-3-5 8,400 Sq. Feet 408 WINDSOR AVE. N.W.				I Individual				
	R LAND & IMPROVEMENTS	T	2	Residential	Taxable Total:	123,600	197,800	0	321,400
607060	3138FM 7 18 SE-12-20-3-5 6,000 Sq. Feet 406 WINDSOR AVE. NW				I Individual				
	R LAND & IMPROVEMENTS	T	2	Residential	Taxable Total:	112,700	58,500	0	171,200
607070	3138FM 7 19 SE-12-20-3-5 5,400 Sq. Feet 404 WINDSOR AVE. N.W.				I Individual				
	R LAND & IMPROVEMENTS	T	2	Residential	Taxable Total:	104,100	87,200	0	191,300
607080	3138FM 7 20 SE-12-20-3-5 5,160 Sq. Feet 402 WINDSOR AVE. N.W.				I Individual				
	R LAND & IMPROVEMENTS	T	2	Residential	Taxable Total:	100,600	234,200	0	334,800
607510	7556JK 7 1 SE-12-20-3-5 8,880 Sq. Feet 401 EDGAR AVE. N.W.				I Individual				
	R LAND & IMPROVEMENTS	T	2	Residential	Taxable Total:	125,700	196,300	0	322,000
607520	7556JK 7 2 SE-12-20-3-5 8,400 Sq. Feet 403 EDGAR AVE. N.W.				I Individual				
	R LAND & IMPROVEMENTS	T	2	Residential	Taxable Total:	123,600	182,000	0	305,600
607530	7556JK 7 3 SE-12-20-3-5 7,800 Sq. Feet 405 EDGAR AVE. N.W.				I Individual				
	R LAND & IMPROVEMENTS	T	2	Residential	Taxable Total:	120,900	192,000	0	312,900
607540	7556JK 7 4 SE-12-20-3-5 7,200 Sq. Feet 407 EDGAR AVE. N.W.				I Individual				
	R LAND & IMPROVEMENTS	T	2	Residential	Taxable Total:	118,100	174,600	0	292,700
607550	7556JK 7 5 SE-12-20-3-5 7,800 Sq. Feet 409 EDGAR AVE. N.W.				I Individual				
	R LAND & IMPROVEMENTS	T	2	Residential	Taxable Total:	120,900	166,200	0	287,100



## 2022 Assessment Roll for 2023 Taxation

Assessment Year: 2022  
Tax Year: 2023

Roll	Legal Address					Land	Impr.	Other	Total
607560	7556JK 7 6 SE-12-20-3-5 7,200 Sq. Feet 411 EDGAR AVE. N.W.				I Individual				
	R LAND & IMPROVEMENTS	T	2	Residential	Taxable Total:	118,100	192,800	0	310,900
607570	7556JK 7 7 SE-12-20-3-5 8,400 Sq. Feet 413 EDGAR AVE. N.W.				I Individual				
	R LAND & IMPROVEMENTS	T	2	Residential	Taxable Total:	123,600	262,400	0	386,000
607580	7556JK 7 8 SE-12-20-3-5 8,880 Sq. Feet 415 EDGAR AVE. N.W.				I Individual				
	R LAND & IMPROVEMENTS	T	2	Residential	Taxable Total:	125,700	198,400	0	324,100
608010	3603FD 8 1 SE-12-20-3-5 6,000 Sq. Feet 124 GEORGE ST. N.W.				I Individual				
	R LAND & IMPROVEMENTS	T	2	Residential	Taxable Total:	112,700	194,400	0	307,100
608020	3603FD 8 2 SE-12-20-3-5 6,000 Sq. Feet 304 WINDSOR AVE. N.W.				I Individual				
	R LAND & IMPROVEMENTS	T	2	Residential	Taxable Total:	112,700	151,400	0	264,100
608030	3603FD 8 3,4 SE-12-20-3-5 12,000 Sq. Feet 306 WINDSOR AVE. N.W.				I Individual				
	R LAND & IMPROVEMENTS	T	2	Residential	Taxable Total:	134,100	142,100	0	276,200
608040	3603FD 8 5,6 SE-12-20-3-5 12,000 Sq. Feet 310 WINDSOR AVE. N.W.				I Individual				
	R LAND & IMPROVEMENTS	T	2	Residential	Taxable Total:	134,100	207,800	0	341,900
608050	3603FD 8 7 SE-12-20-3-5 6,000 Sq. Feet 314 WINDSOR AVE. N.W.				I Individual				
	R LAND & IMPROVEMENTS	T	2	Residential	Taxable Total:	112,700	88,100	0	200,800
608060	3603FD 8 8 SE-12-20-3-5 6,000 Sq. Feet 316 WINDSOR AVE. N.W.				I Individual				
	R LAND & IMPROVEMENTS	T	2	Residential	Taxable Total:	112,700	38,200	0	150,900
608070	3603FD 8 9 SE-12-20-3-5 6,000 Sq. Feet 318 WINDSOR AVE. N.W.				I Individual				
	R LAND & IMPROVEMENTS	T	2	Residential	Taxable Total:	112,700	208,100	0	320,800
608075	3603FD 8 10 SE-12-20-3-5 6,000 Sq. Feet 320 Windsor Ave NW				I Individual				
	R LAND & IMPROVEMENTS	T	2	Residential	Taxable Total:	112,700	338,200	0	450,900





# 2022 Assessment Roll for 2023 Taxation

Assessment Year: 2022  
Tax Year: 2023

Roll	Legal Address					Land	Impr.	Other	Total
608080	3603FD 8 11 SE-12-20-3-5 6,000 Sq. Feet 322 WINDSOR AVE. N.W.				I Individual				
	R LAND & IMPROVEMENTS	T	2	Residential	Taxable Total:	112,700	281,500	0	394,200
608100	3603FD 8 12 SE-12-20-3-5 6,000 Sq. Feet 324 WINDSOR AVE. NW				I Individual				
	R LAND & IMPROVEMENTS	T	2	Residential	Taxable Total:	112,700	215,500	0	328,200
608110	3603FD 8 13 SE-12-20-3-5 7,200 Sq. Feet 326 WINDSOR AVE. N.W.				I Individual				
	R LAND & IMPROVEMENTS	T	2	Residential	Taxable Total:	118,100	90,800	0	208,900
608120	1236FK 8 14 SE-12-20-3-5 12,000 Sq. Feet 301 EDGAR AVE. N.W.				I Individual				
	R LAND & IMPROVEMENTS	T	2	Residential	Taxable Total:	134,100	206,700	0	340,800
608130	5676JK 8 15 SE-12-20-3-5 9,000 Sq. Feet 305 EDGAR AVE. N.W.				I Individual				
	R LAND & IMPROVEMENTS	T	2	Residential	Taxable Total:	126,300	167,800	0	294,100
608140	5676JK 8 16 SE-12-20-3-5 9,000 Sq. Feet 307 EDGAR AVE. N.W.				I Individual				
	R LAND & IMPROVEMENTS	T	2	Residential	Taxable Total:	126,300	221,600	0	347,900
608150	5676JK 8 17 SE-12-20-3-5 8,400 Sq. Feet 309 EDGAR AVE. N.W.				I Individual				
	R LAND & IMPROVEMENTS	T	2	Residential	Taxable Total:	123,600	197,600	0	321,200
608160	5676JK 8 18 SE-12-20-3-5 7,200 Sq. Feet 311 EDGAR AVE. N.W.				I Individual				
	R LAND & IMPROVEMENTS	T	2	Residential	Taxable Total:	118,100	174,500	0	292,600
608170	5676JK 8 19 SE-12-20-3-5 8,400 Sq. Feet 313 EDGAR AVE. NW				I Individual				
	R LAND & IMPROVEMENTS	T	2	Residential	Taxable Total:	123,600	200,200	0	323,800
608180	5676JK 8 20 SE-12-20-3-5 8,100 Sq. Feet 315 EDGAR AVE. N.W.				I Individual				
	R LAND & IMPROVEMENTS	T	2	Residential	Taxable Total:	122,200	150,900	0	273,100
608185	5676JK 8 21 SE-12-20-3-5 9,000 Sq. Feet 317 EDGAR AVE. N.W.				I Individual				
	R LAND & IMPROVEMENTS	T	2	Residential	Taxable Total:	126,300	172,700	0	299,000



# 2022 Assessment Roll for 2023 Taxation

Assessment Year: 2022  
Tax Year: 2023

Roll	Legal Address					Land	Impr.	Other	Total
608190	5676JK 8 22 SE-12-20-3-5 9,000 Sq. Feet 319 EDGAR AVE. N.W.				I Individual				
	R LAND & IMPROVEMENTS	T	2	Residential	Taxable Total:	126,300	233,200	0	359,500
609010	3603FD 9 1 SE-12-20-3-5 6,000 Sq. Feet 202 WINDSOR AVE. N.W.				I Individual				
	R LAND & IMPROVEMENTS	T	2	Residential	Taxable Total:	102,300	66,500	0	168,800
609020	3603FD 9 2 SE-12-20-3-5 6,000 Sq. Feet 204 WINDSOR AVE. N.W.				I Individual				
	R LAND & IMPROVEMENTS	T	2	Residential	Taxable Total:	102,300	144,100	0	246,400
609030	3603FD 9 E42'3 SE-12-20-3-5 5,040 Sq. Feet 206 WINDSOR AVE. N.W.				I Individual				
	R LAND & IMPROVEMENTS	T	2	Residential	Taxable Total:	89,800	66,500	0	156,300
609040	3603FD 9 W3,4 SE-12-20-3-5 6,960 Sq. Feet 208 WINDSOR AVE. N.W.				I Individual				
	R LAND & IMPROVEMENTS	T	2	Residential	Taxable Total:	106,200	198,200	0	304,400
609050	3603FD 9 5 SE-12-20-3-5 6,960 Sq. Feet 210 WINDSOR AVE. N.W.				I Individual				
	R LAND & IMPROVEMENTS	T	2	Residential	Taxable Total:	106,200	185,400	0	291,600
609060	3603FD 9 6 SE-12-20-3-5 6,000 Sq. Feet 212 WINDSOR AVE. N.W.				I Individual				
	R LAND & IMPROVEMENTS	T	2	Residential	Taxable Total:	102,300	127,600	0	229,900
609070	3603FD 9 7 SE-12-20-3-5 6,000 Sq. Feet 214 WINDSOR AVE. N.W.				I Individual				
	R LAND & IMPROVEMENTS	T	2	Residential	Taxable Total:	102,300	68,200	0	170,500
609075	3603FD 9 8 SE-12-20-3-5 6,000 Sq. Feet 216 WINDSOR AVE. N.W.				I Individual				
	R LAND & IMPROVEMENTS	T	2	Residential	Taxable Total:	112,500	278,800	0	391,300
609080	3603FD 9 9 SE-12-20-3-5 6,000 Sq. Feet 218 WINDSOR AVE. N.W.				I Individual				
	R LAND & IMPROVEMENTS	T	2	Residential	Taxable Total:	102,300	253,800	0	356,100
609090	3603FD 9 E10 SE-12-20-3-5 3,000 Sq. Feet 220A WINDSOR AVE. N.W.				I Individual				
	R LAND & IMPROVEMENTS	T	2	Residential	Taxable Total:	66,000	170,300	0	236,300



# 2022 Assessment Roll for 2023 Taxation

Assessment Year: 2022  
Tax Year: 2023


Roll	Legal Address					Land	Impr.	Other	Total
609100	3603FD 9 W10 SE-12-20-3-5 3,000 Sq. Feet 220B WINDSOR AVE. N.W.				I Individual				
	R LAND & IMPROVEMENTS	T	2	Residential	Taxable Total:	66,000	162,100	0	228,100
609110	3603FD 9 E11 SE-12-20-3-5 3,000 Sq. Feet 222A WINDSOR AVE. N.W.				I Individual				
	R LAND & IMPROVEMENTS	T	2	Residential	Taxable Total:	68,600	162,600	0	231,200
609120	3603FD 9 W11 SE-12-20-3-5 3,000 Sq. Feet 222B WINDSOR AVE. N.W.				west 1/2 of 11 I Individual				
	R LAND & IMPROVEMENTS	T	2	Residential	Taxable Total:	68,600	159,700	0	228,300
609130	3603FD 9 12,13 SE-12-20-3-5 12,000 Sq. Feet 224 WINDSOR AVE. N.W.				I Individual				
	R LAND & IMPROVEMENTS	T	2	Residential	Taxable Total:	139,400	213,300	0	352,700
609150	3603FD 9 14 SE-12-20-3-5 6,000 Sq. Feet 225 EDGAR AVE. N.W.				I Individual				
	R LAND & IMPROVEMENTS	T	2	Residential	Taxable Total:	102,300	146,700	0	249,000
609160	3603FD 9 W15 SE-12-20-3-5 3,000 Sq. Feet 223B EDGAR AVE. N.W.				I Individual				
	R LAND & IMPROVEMENTS	T	2	Residential	Taxable Total:	60,700	122,500	0	183,200
609170	3603FD 9 E15 SE-12-20-3-5 3,000 Sq. Feet 223A EDGAR AVE. N.W.				I Individual				
	R LAND & IMPROVEMENTS	T	2	Residential	Taxable Total:	60,700	123,600	0	184,300
609175	3603FD 9 16 SE-12-20-3-5 6,000 Sq. Feet 221 Edgar Avenue N.W.				I Individual				
	R LAND & IMPROVEMENTS	T	2	Residential	Taxable Total:	102,300	171,100	0	273,400
609180	3603FD 9 17 SE-12-20-3-5 6,000 Sq. Feet 219 EDGAR AVE. N.W.				I Individual				
	R LAND & IMPROVEMENTS	T	2	Residential	Taxable Total:	102,300	174,000	0	276,300
609190	3603FD 9 18 SE-12-20-3-5 6,000 Sq. Feet 217 EDGAR AVE. N.W.				I Individual				
	R LAND & IMPROVEMENTS	T	2	Residential	Taxable Total:	102,300	162,700	0	265,000
609200	3603FD 9 19 SE-12-20-3-5 6,000 Sq. Feet 215 EDGAR AVE. NW				I Individual				
	R LAND & IMPROVEMENTS	T	2	Residential	Taxable Total:	102,300	189,100	0	291,400



# 2022 Assessment Roll for 2023 Taxation

Assessment Year: 2022  
Tax Year: 2023

Roll	Legal Address					Land	Impr.	Other	Total
609210	3603FD 9 20 SE-12-20-3-5 6,000 Sq. Feet 213 EDGAR AVE. N.W.				I Individual				
	R LAND & IMPROVEMENTS	T	2	Residential	Taxable Total:	102,300	175,000	0	277,300
609220	3603FD 9 21 SE-12-20-3-5 6,960 Sq. Feet 211 EDGAR AVE. N.W.				I Individual				
	R LAND & IMPROVEMENTS	T	2	Residential	Taxable Total:	106,200	105,700	0	211,900
609230	3603FD 9 22 SE-12-20-3-5 6,000 Sq. Feet 209 EDGAR AVE. NW				I Individual				
	R LAND & IMPROVEMENTS	T	2	Residential	Taxable Total:	102,300	80,800	0	183,100
609240	3603FD 9 23 SE-12-20-3-5 6,000 Sq. Feet 207 EDGAR AVE. N.W.				I Individual				
	R LAND & IMPROVEMENTS	T	2	Residential	Taxable Total:	102,300	104,400	0	206,700
609250	3603FD 9 24 SE-12-20-3-5 6,000 Sq. Feet 205 EDGAR AVE. N.W.				I Individual				
	R LAND & IMPROVEMENTS	T	2	Residential	Taxable Total:	102,300	105,100	0	207,400
609260	3603FD 9 25 SE-12-20-3-5 6,000 Sq. Feet 203 EDGAR AVE. N.W.				I Individual				
	R LAND & IMPROVEMENTS	T	2	Residential	Taxable Total:	102,300	212,900	0	315,200
609270	3603FD 9 26 SE-12-20-3-5 6,000 Sq. Feet 136 HUBERT ST. N.W.				I Individual				
	R LAND & IMPROVEMENTS	T	2	Residential	Taxable Total:	102,300	185,700	0	288,000
610010	1236FK 10 1 SE-12-20-3-5 4,680 Sq. Feet 102 WINDSOR AVE. N.W.				I Individual				
	R LAND & IMPROVEMENTS	T	2	Residential	Taxable Total:	85,100	174,400	0	259,500
610020	1236FK 10 2 SE-12-20-3-5 4,680 Sq. Feet 104 WINDSOR AVE. N.W.				I Individual				
	R LAND & IMPROVEMENTS	T	2	Residential	Taxable Total:	93,700	59,900	0	153,600
610030	1236FK 10 3 SE-12-20-3-5 6,000 Sq. Feet 106 WINDSOR AVE. N.W.				I Individual				
	R LAND & IMPROVEMENTS	T	2	Residential	Taxable Total:	102,300	104,800	0	207,100
610040	1236FK 10 4 SE-12-20-3-5 6,000 Sq. Feet 108 WINDSOR AVE. N.W.				I Individual				
	R LAND & IMPROVEMENTS	T	2	Residential	Taxable Total:	102,300	157,800	0	260,100



## 2022 Assessment Roll for 2023 Taxation

Assessment Year: 2022  
Tax Year: 2023

Roll	Legal Address	Land	Impr.	Other	Total
610050	1236FK 10 5 SE-12-20-3-5 6,000 Sq. Feet 110 WINDSOR AVE. N.W.				
	R LAND & IMPROVEMENTS T 2 Residential				
	Taxable Total:	102,300	162,900	0	265,200
610060	1236FK 10 6 SE-12-20-3-5 6,000 Sq. Feet 112 WINDSOR AVE. N.W.				
	I Individual				
	R LAND T 1 Residential Vacant				
	Taxable Total:	102,300	0	0	102,300
610070	1236FK 10 7 SE-12-20-3-5 6,000 Sq. Feet 114 WINDSOR AVE. N.W.				
	I Individual				
	R LAND & IMPROVEMENTS T 2 Residential				
	Taxable Total:	102,300	268,600	0	370,900
610080	1236FK 10 8 SE-12-20-3-5 6,000 Sq. Feet 133 EDGAR AVE. N.W.				
	I Individual				
	R LAND & IMPROVEMENTS T 2 Residential				
	Taxable Total:	102,300	88,300	0	190,600
610090	1236FK 10 9 SE-12-20-3-5 6,000 Sq. Feet 129 EDGAR AVE. N.W.				
	I Individual				
	R LAND & IMPROVEMENTS T 2 Residential				
	Taxable Total:	102,300	84,300	0	186,600
610100	1236FK 10 10 SE-12-20-3-5 6,000 Sq. Feet 125 EDGAR AVE. N.W.				
	I Individual				
	R LAND & IMPROVEMENTS T 2 Residential				
	Taxable Total:	102,300	32,400	0	134,700
610110	1236FK 10 11 SE-12-20-3-5 6,000 Sq. Feet 121 EDGAR AVE. N.W.				
	Car Wash I Individual				
	NR LAND & IMPROVEMENTS T 3 Commercial				
	Taxable Total:	110,500	103,600	0	214,100
610115	9311440 0 1 SE-12-20-3-5 3,810 Sq. Feet 109 EDGAR AVE. N.W.				
	I Individual				
	R LAND & IMPROVEMENTS T 2 Residential				
	Taxable Total:	90,100	201,200	0	291,300
610120	9311440 0 2 SE-12-20-3-5 3,810 Sq. Feet 111 EDGAR AVE. N.W.				
	I Individual				
	R LAND & IMPROVEMENTS T 2 Residential				
	Taxable Total:	90,100	201,200	0	291,300
610125	9311440 0 3 SE-12-20-3-5 3,810 Sq. Feet 113 EDGAR AVE. N.W.				
	I Individual				
	R LAND & IMPROVEMENTS T 2 Residential				
	Taxable Total:	90,100	191,500	0	281,600
610130	9311440 0 4 SE-12-20-3-5 3,810 Sq. Feet 115 EDGAR AVE. N.W.				
	I Individual				
	R LAND & IMPROVEMENTS T 2 Residential				
	Taxable Total:	90,100	191,500	0	281,600



## 2022 Assessment Roll for 2023 Taxation

Assessment Year: 2022  
Tax Year: 2023

Roll	Legal Address					Land	Impr.	Other	Total
611010	2229EW 11 1 SE-12-20-3-5 6,300 Sq. Feet 202 EDGAR AVE. N.W.				I Individual				
	R LAND & IMPROVEMENTS	T	2	Residential	Taxable Total:	103,500	221,000	0	324,500
611020	9911741 11 25 SE-12-20-3-5 6,000 Sq. Feet 204 EDGAR AVE. N.W.				I Individual				
	R LAND & IMPROVEMENTS	T	2	Residential	Taxable Total:	102,300	191,100	0	293,400
611025	9911741 11 26 SE-12-20-3-5 6,000 Sq. Feet 206 EDGAR AVE. N.W.				I Individual				
	R LAND & IMPROVEMENTS	T	2	Residential	Taxable Total:	81,800	20,600	0	102,400
611030	3603FD 11 3 SE-12-20-3-5 6,300 Sq. Feet 208 EDGAR AVE. N.W.				I Individual				
	R LAND & IMPROVEMENTS	T	2	Residential	Taxable Total:	103,500	120,500	0	224,000
611040	3603FD 11 4 SE-12-20-3-5 6,300 Sq. Feet 210 EDGAR AVE. N.W.				I Individual				
	R LAND & IMPROVEMENTS	T	2	Residential	Taxable Total:	103,500	175,800	0	279,300
611050	3603FD 11 5 SE-12-20-3-5 7,310 Sq. Feet 212 EDGAR AVE. N.W.				I Individual				
	R LAND & IMPROVEMENTS	T	2	Residential	Taxable Total:	107,700	118,000	0	225,700
611060	3603FD 11 6 SE-12-20-3-5 6,300 Sq. Feet 214 EDGAR AVE. N.W.				I Individual				
	R LAND & IMPROVEMENTS	T	2	Residential	Taxable Total:	103,500	45,400	0	148,900
611070	3603FD 11 7 SE-12-20-3-5 6,300 Sq. Feet 216 EDGAR AVE. N.W.				I Individual				
	R LAND & IMPROVEMENTS	T	2	Residential	Taxable Total:	103,500	91,300	0	194,800
611080	3603FD 11 8 SE-12-20-3-5 6,300 Sq. Feet 218 EDGAR AVE. N.W.				I Individual				
	R LAND & IMPROVEMENTS	T	2	Residential	Taxable Total:	103,500	103,100	0	206,600
611090	3603FD 11 9 SE-12-20-3-5 6,300 Sq. Feet 220 EDGAR AVE. N.W.				I Individual				
	R LAND & IMPROVEMENTS	T	2	Residential	Taxable Total:	103,500	62,300	0	165,800
611100	3603FD 11 10 SE-12-20-3-5 6,300 Sq. Feet 222 EDGAR AVE. N.W.				I Individual				
	R LAND & IMPROVEMENTS	T	2	Residential	Taxable Total:	103,500	178,400	0	281,900



## 2022 Assessment Roll for 2023 Taxation

Assessment Year: 2022  
Tax Year: 2023

Roll	Legal Address					Land	Impr.	Other	Total
611110	3603FD 11 11 SE-12-20-3-5 6,300 Sq. Feet 224 EDGAR AVE. NW				I Individual				
	R LAND & IMPROVEMENTS	T	2	Residential	Taxable Total:	103,500	128,200	0	231,700
611120	3603FD 11 12 SE-12-20-3-5 6,300 Sq. Feet 226 EDGAR AVE. N.W.				I Individual				
	R LAND & IMPROVEMENTS	T	2	Residential	Taxable Total:	103,500	164,900	0	268,400
611130	2011904 11 27 SE-12-20-3-5 9,675 Sq. Feet 227 GEORGE ST. N.W.				I Individual				
	R LAND & IMPROVEMENTS	T	2	Residential	Taxable Total:	129,100	235,900	0	365,000
611140	2011904 11 28 SE-12-20-3-5 9,675 Sq. Feet 221 FRONTENAC AVE. N.W.				I Individual				
	R LAND & IMPROVEMENTS	T	2	Residential	Taxable Total:	129,100	232,600	0	361,700
611150	3603FD 11 16 SE-12-20-3-5 7,480 Sq. Feet 219 FRONTENAC AVE. N.W.				I Individual				
	R LAND & IMPROVEMENTS	T	2	Residential	Taxable Total:	108,300	218,900	0	327,200
611160	3603FD 11 17 SE-12-20-3-5 6,450 Sq. Feet 217 FRONTENAC AVE. N.W.				I Individual				
	R LAND & IMPROVEMENTS	T	2	Residential	Taxable Total:	104,100	165,900	0	270,000
611170	3603FD 11 18 SE-12-20-3-5 6,450 Sq. Feet 215 FRONTENAC AVE. N.W.				I Individual				
	R LAND & IMPROVEMENTS	T	2	Residential	Taxable Total:	104,100	200,500	0	304,600
611180	3603FD 11 W19 SE-12-20-3-5 3,230 Sq. Feet 213B FRONTENAC AVE. N.W.				I Individual				
	R LAND & IMPROVEMENTS	T	2	Residential	Taxable Total:	66,100	120,300	0	186,400
611190	3603FD 11 E19 SE-12-20-3-5 3,230 Sq. Feet 213A FRONTENAC AVE. N.W.				I Individual				
	R LAND & IMPROVEMENTS	T	2	Residential	Taxable Total:	66,100	110,300	0	176,400
611200	3603FD 11 20,P21 SE-12-20-3-5 9,100 Sq. Feet 211 FRONTENAC AVE. N.W.				I Individual				
	R LAND & IMPROVEMENTS	T	2	Residential	Taxable Total:	115,000	254,100	0	369,100
611210	3603FD 11 E21 SE-12-20-3-5 6,450 Sq. Feet 209 FRONTENAC AVE. N.W.				I Individual				
	R LAND & IMPROVEMENTS	T	2	Residential	Taxable Total:	104,100	146,300	0	250,400



# 2022 Assessment Roll for 2023 Taxation

Assessment Year: 2022  
Tax Year: 2023

Roll	Legal Address					Land	Impr.	Other	Total
611220	3603FD 11 22 SE-12-20-3-5 6,450 Sq. Feet 207 FRONTENAC AVE. N.W.				I Individual				
	R LAND & IMPROVEMENTS	T	2	Residential	Taxable Total:	104,100	102,500	0	206,600
611230	3603FD 11 23 SE-12-20-3-5 5,160 Sq. Feet 205 FRONTENAC AVE. N.W.				I Individual				
	R LAND & IMPROVEMENTS	T	2	Residential	Taxable Total:	91,300	153,000	0	244,300
611240	3603FD 11 24A SE-12-20-3-5 5,160 Sq. Feet 203 FRONTENAC AVE. N.W.				I Individual				
	R LAND & IMPROVEMENTS	T	2	Residential	Taxable Total:	91,300	48,200	0	139,500
611250	2229EW 11 24 SE-12-20-3-5 6,450 Sq. Feet 201 FRONTENAC AVE. N.W.				I Individual				
	R LAND & IMPROVEMENTS	T	2	Residential	Taxable Total:	104,100	201,500	0	305,600
612000	1236FK 12 1 SE-12-20-3-5 12,600 Sq. Feet 302 EDGAR AVE. NW				I Individual				
	R LAND & IMPROVEMENTS	T	2	Residential	Taxable Total:	148,600	107,300	0	255,900
612010	1236FK 12 14 SE-12-20-3-5 12,900 Sq. Feet 301 FRONTENAC AVE. N.W.				I Individual				
	R LAND & IMPROVEMENTS	T	2	Residential	Taxable Total:	135,600	187,800	0	323,400
612020	5676JK 12 2 SE-12-20-3-5 9,450 Sq. Feet 306 EDGAR AVE. N.W.				I Individual				
	R LAND & IMPROVEMENTS	T	2	Residential	Taxable Total:	128,300	219,400	0	347,700
612030	5676JK 12 3 SE-12-20-3-5 9,450 Sq. Feet 308 EDGAR AVE. N.W.				I Individual				
	R LAND & IMPROVEMENTS	T	2	Residential	Taxable Total:	128,300	206,400	0	334,700
612040	5676JK 12 4 SE-12-20-3-5 8,820 Sq. Feet 310 EDGAR AVE. N.W.				I Individual				
	R LAND & IMPROVEMENTS	T	2	Residential	Taxable Total:	125,500	183,600	0	309,100
612050	5676JK 12 5 SE-12-20-3-5 7,560 Sq. Feet 312 EDGAR AVE. N.W.				I Individual				
	R LAND & IMPROVEMENTS	T	2	Residential	Taxable Total:	119,800	206,600	0	326,400
612060	5676JK 12 6 SE-12-20-3-5 8,820 Sq. Feet 314 EDGAR AVE. N.W.				I Individual				
	R LAND & IMPROVEMENTS	T	2	Residential	Taxable Total:	125,500	192,400	0	317,900





## 2022 Assessment Roll for 2023 Taxation

Assessment Year: 2022  
Tax Year: 2023

Roll	Legal Address					Land	Impr.	Other	Total
612070	5676JK 12 7 SE-12-20-3-5 7,560 Sq. Feet 316 EDGAR AVE. N.W.				I Individual				
	R LAND & IMPROVEMENTS	T	2	Residential	Taxable Total:	119,800	155,700	0	275,500
612080	5676JK 12 8 SE-12-20-3-5 9,450 Sq. Feet 318 EDGAR AVE. N.W.				I Individual				
	R LAND & IMPROVEMENTS	T	2	Residential	Taxable Total:	128,300	212,000	0	340,300
612090	5676JK 12 9 SE-12-20-3-5 9,450 Sq. Feet 320 EDGAR AVE. N.W.				I Individual				
	R LAND & IMPROVEMENTS	T	2	Residential	Taxable Total:	128,300	201,300	0	329,600
612100	7610001 12 1 SE-12-20-3-5 8,390 Sq. Feet 305 FRONTENAC AVE. N.W.				I Individual				
	R LAND & IMPROVEMENTS	T	2	Residential	Taxable Total:	123,500	240,900	0	364,400
612110	7610001 12 2 SE-12-20-3-5 7,740 Sq. Feet 307 FRONTENAC AVE. N.W.				I Individual				
	R LAND & IMPROVEMENTS	T	2	Residential	Taxable Total:	120,600	207,000	0	327,600
612120	7610001 12 3 SE-12-20-3-5 7,740 Sq. Feet 309 FRONTENAC AVE. N.W.				I Individual				
	R LAND & IMPROVEMENTS	T	2	Residential	Taxable Total:	120,600	209,600	0	330,200
612130	7610001 12 4 SE-12-20-3-5 7,210 Sq. Feet 311 FRONTENAC AVE. N.W.				I Individual				
	R LAND & IMPROVEMENTS	T	2	Residential	Taxable Total:	118,200	261,400	0	379,600
612140	7610001 12 5 SE-12-20-3-5 6,240 Sq. Feet 313 FRONTENAC AVE. N.W.				I Individual				
	R LAND & IMPROVEMENTS	T	2	Residential	Taxable Total:	113,800	214,300	0	328,100
612150	7610001 12 6 SE-12-20-3-5 8,610 Sq. Feet 315 FRONTENAC AVE. N.W.				I Individual				
	R LAND & IMPROVEMENTS	T	2	Residential	Taxable Total:	124,500	225,700	0	350,200
612160	7610001 12 7 SE-12-20-3-5 7,100 Sq. Feet 317 FRONTENAC AVE. N.W.				I Individual				
	R LAND & IMPROVEMENTS	T	2	Residential	Taxable Total:	117,700	206,200	0	323,900
612170	7610001 12 8 SE-12-20-3-5 5,490 Sq. Feet 316 FRONTENAC AVE. N.W.				I Individual				
	R LAND & IMPROVEMENTS	T	2	Residential	Taxable Total:	105,400	223,500	0	328,900



# 2022 Assessment Roll for 2023 Taxation

Assessment Year: 2022  
Tax Year: 2023

Roll	Legal Address					Land	Impr.	Other	Total
612180	7610001 12 9 SE-12-20-3-5 8,830 Sq. Feet 314 FRONTENAC AVE. N.W.				I Individual				
	R LAND & IMPROVEMENTS	T	2	Residential	Taxable Total:	125,500	234,400	0	359,900
612190	7610001 12 10 SE-12-20-3-5 6,140 Sq. Feet 312 FRONTENAC AVE. N.W.				I Individual				
	R LAND & IMPROVEMENTS	T	2	Residential	Taxable Total:	113,400	221,900	0	335,300
612200	7610001 12 11 SE-12-20-3-5 7,190 Sq. Feet 310 FRONTENAC AVE. N.W.				I Individual				
	R LAND & IMPROVEMENTS	T	2	Residential	Taxable Total:	118,100	231,500	0	349,600
612210	7610001 12 12 SE-12-20-3-5 7,200 Sq. Feet 308 FRONTENAC AVE. N.W.				I Individual				
	R LAND & IMPROVEMENTS	T	2	Residential	Taxable Total:	118,100	155,600	0	273,700
612220	7610001 12 13 SE-12-20-3-5 6,600 Sq. Feet 306 FRONTENAC AVE. N.W.				I Individual				
	R LAND & IMPROVEMENTS	T	2	Residential	Taxable Total:	115,400	188,900	0	304,300
612230	7610001 12 14 SE-12-20-3-5 8,400 Sq. Feet 304 FRONTENAC AVE. N.W.				I Individual				
	R LAND & IMPROVEMENTS	T	2	Residential	Taxable Total:	123,600	212,700	0	336,300
612240	7610001 12 15 SE-12-20-3-5 9,730 Sq. Feet 305 ROYAL AVE. N.W.				I Individual				
	R LAND & IMPROVEMENTS	T	2	Residential	Taxable Total:	129,600	239,000	0	368,600
612250	7610001 12 16 SE-12-20-3-5 8,062 Sq. Feet 307 ROYAL AVE. N.W.				I Individual				
	R LAND & IMPROVEMENTS	T	2	Residential	Taxable Total:	122,000	296,700	0	418,700
612260	7610001 12 17 SE-12-20-3-5 7,650 Sq. Feet 309 ROYAL AVE. N.W.				I Individual				
	R LAND & IMPROVEMENTS	T	2	Residential	Taxable Total:	120,200	178,700	0	298,900
612270	7610001 12 18 SE-12-20-3-5 8,340 Sq. Feet 311 ROYAL AVE. NW				I Individual				
	R LAND & IMPROVEMENTS	T	2	Residential	Taxable Total:	123,300	192,300	0	315,600
612280	7610001 12 19 SE-12-20-3-5 8,900 Sq. Feet 313 ROYAL AVE. N.W.				I Individual				
	R LAND & IMPROVEMENTS	T	2	Residential	Taxable Total:	125,800	188,100	0	313,900



## 2022 Assessment Roll for 2023 Taxation

Assessment Year: 2022  
Tax Year: 2023

Roll	Legal Address						Land	Impr.	Other	Total
612290	7610001 12 20 SE-12-20-3-5 8,340 Sq. Feet 315 ROYAL AVE. N.W.					I Individual				
	R LAND & IMPROVEMENTS	T	2	Residential	Taxable Total:		123,300	202,300	0	325,600
612300	7610001 12 21 SE-12-20-3-5 8,060 Sq. Feet 317 ROYAL AVE. N.W.					I Individual				
	R LAND & IMPROVEMENTS	T	2	Residential	Taxable Total:		122,000	167,500	0	289,500
612310	7610001 12 22 SE-12-20-3-5 8,930 Sq. Feet 319 ROYAL AVE. N.W.					I Individual				
	R LAND & IMPROVEMENTS	T	2	Residential	Taxable Total:		126,000	213,300	0	339,300
612320	7610001 12 23 SE-12-20-3-5 9,800 Sq. Feet 321 ROYAL AVE. N.W.					I Individual				
	R LAND & IMPROVEMENTS	T	2	Residential	Taxable Total:		129,900	189,400	0	319,300
612330	7610001 12 24 SE-12-20-3-5 10,230 Sq. Feet 401 ROYAL AVE. N.W.					I Individual				
	R LAND & IMPROVEMENTS	T	2	Residential	Taxable Total:		136,400	200,800	0	337,200
612340	7610001 12 25 SE-12-20-3-5 6,030 Sq. Feet 301 ROBERT ST. N.W.					I Individual				
	R LAND & IMPROVEMENTS	T	2	Residential	Taxable Total:		112,900	194,100	0	307,000
612350	7610001 12 26 SE-12-20-3-5 6,030 Sq. Feet 303 ROBERT ST. N.W.					I Individual				
	R LAND & IMPROVEMENTS	T	2	Residential	Taxable Total:		112,900	213,900	0	326,800
612360	7610001 12 27 SE-12-20-3-5 6,350 Sq. Feet 305 ROBERT ST. N.W.					I Individual				
	R LAND & IMPROVEMENTS	T	2	Residential	Taxable Total:		114,300	265,700	0	380,000
612370	7610001 12 28 SE-12-20-3-5 6,670 Sq. Feet 307 ROBERT ST. N.W.					I Individual				
	R LAND & IMPROVEMENTS	T	2	Residential	Taxable Total:		115,700	186,800	0	302,500
612380	7610001 12 29 SE-12-20-3-5 10,230 Sq. Feet 309 ROBERT ST. N.W.					I Individual				
	R LAND & IMPROVEMENTS	T	2	Residential	Taxable Total:		131,200	355,900	0	487,100
612390	7610001 12 30 SE-12-20-3-5 10,440 Sq. Feet 310 ROBERT STREET N.W.					I Individual				
	R LAND & IMPROVEMENTS	T	2	Residential	Taxable Total:		131,500	259,100	0	390,600



# 2022 Assessment Roll for 2023 Taxation

Assessment Year: 2022  
Tax Year: 2023

Roll	Legal Address					Land	Impr.	Other	Total
612400	7610001 12 31 SE-12-20-3-5 8,290 Sq. Feet 308 ROBERT ST. NW				I Individual				
	R LAND & IMPROVEMENTS	T	2	Residential	Taxable Total:	123,100	242,700	0	365,800
612410	7610001 12 32 SE-12-20-3-5 5,270 Sq. Feet 306 ROBERT ST. N.W.				I Individual				
	R LAND & IMPROVEMENTS	T	2	Residential	Taxable Total:	102,200	224,400	0	326,600
612420	7610001 12 33 SE-12-20-3-5 5,650 Sq. Feet 304 ROBERT ST. N.W.				I Individual				
	R LAND & IMPROVEMENTS	T	2	Residential	Taxable Total:	107,700	223,600	0	331,300
612430	7610001 12 34 SE-12-20-3-5 5,920 Sq. Feet 302 ROBERT ST. N.W.				I Individual				
	R LAND & IMPROVEMENTS	T	2	Residential	Taxable Total:	111,600	200,900	0	312,500
612440	7610003 12 R35 SE-12-20-3-5 2.33 Acres 420 Edgar Ave. NW				M Municipal				
	NR LAND	E	28	Municipal Reserve	Exempt Total:	259,700	0	0	259,700
613010	7556JK 13 8 SE-12-20-3-5 9,320 Sq. Feet 416 EDGAR AVE. N.W.				Play Ground M Municipal				
	NR LAND & IMPROVEMENTS	E	10	Municipal Public Lands-Exempt	Exempt Total:	127,700	49,900	0	177,600
613020	7556JK 13 7 SE-12-20-3-5 8,820 Sq. Feet 414 EDGAR AVE. N.W.				I Individual				
	R LAND & IMPROVEMENTS	T	2	Residential	Taxable Total:	125,500	161,100	0	286,600
613030	7556JK 13 6 SE-12-20-3-5 7,560 Sq. Feet 412 EDGAR AVE. N.W.				I Individual				
	R LAND & IMPROVEMENTS	T	2	Residential	Taxable Total:	119,800	152,900	0	272,700
613040	7556JK 13 5 SE-12-20-3-5 8,190 Sq. Feet 410 EDGAR AVE. N.W.				I Individual				
	R LAND & IMPROVEMENTS	T	2	Residential	Taxable Total:	122,600	209,300	0	331,900
613050	7556JK 13 4 SE-12-20-3-5 7,560 Sq. Feet 408 EDGAR AVE. N.W.				I Individual				
	R LAND & IMPROVEMENTS	T	2	Residential	Taxable Total:	119,800	187,200	0	307,000
613060	7556JK 13 3 SE-12-20-3-5 8,190 Sq. Feet 406 EDGAR AVE. N.W.				I Individual				
	R LAND & IMPROVEMENTS	T	2	Residential	Taxable Total:	122,600	180,600	0	303,200



# 2022 Assessment Roll for 2023 Taxation

Assessment Year: 2022  
Tax Year: 2023

Roll	Legal Address					Land	Impr.	Other	Total
613070	7556JK 13 1,2 SE-12-20-3-5 18,140 Sq. Feet 402 EDGAR AVE N.W.				I Individual				
	R LAND & IMPROVEMENTS	T	2	Residential	Taxable Total:	144,200	243,600	0	387,800
615010	1236FK 15 1 SE-12-20-3-5 12,000 Sq. Feet 302 FRONTENAC AVE. N.W.				I Individual				
	R LAND & IMPROVEMENTS	T	2	Residential	Taxable Total:	134,100	153,600	0	287,700
615020	1236FK 15 E14 SE-12-20-3-5 7,200 Sq. Feet 301 ROYAL AVE. N.W.				I Individual				
	R LAND & IMPROVEMENTS	T	2	Residential	Taxable Total:	118,100	120,600	0	238,700
615030	1236FK 15 W14 SE-12-20-3-5 7,200 Sq. Feet 303 ROYAL AVE. NW				I Individual				
	R LAND & IMPROVEMENTS	T	2	Residential	Taxable Total:	118,100	199,500	0	317,600
616010	2229EW 16 1 SE-12-20-3-5 6,000 Sq. Feet 202 FRONTENAC AVE. N.W.				I Individual				
	R LAND & IMPROVEMENTS	T	2	Residential	Taxable Total:	102,300	236,800	0	339,100
616020	3603FD 16 1A SE-12-20-3-5 7,250 Sq. Feet 204 FRONTENAC AVE. N.W.				I Individual				
	R LAND & IMPROVEMENTS	T	2	Residential	Taxable Total:	107,400	253,100	0	360,500
616030	3603FD 16 2,P3 SE-12-20-3-5 7,920 Sq. Feet 206 FRONTENAC AVE. N.W.				I Individual				
	R LAND & IMPROVEMENTS	T	2	Residential	Taxable Total:	110,200	175,900	0	286,100
616040	3603FD 16 P3 SE-12-20-3-5 5,040 Sq. Feet 208 FRONTENAC AVE. N.W.				I Individual				
	R LAND & IMPROVEMENTS	T	2	Residential	Taxable Total:	89,800	171,600	0	261,400
616050	3603FD 16 4 SE-12-20-3-5 6,000 Sq. Feet 210 FRONTENAC AVE. N.W.				I Individual				
	R LAND & IMPROVEMENTS	T	2	Residential	Taxable Total:	102,300	146,400	0	248,700
616060	3603FD 16 5 SE-12-20-3-5 6,000 Sq. Feet 212 FRONTENAC AVE. N.W.				I Individual				
	R LAND & IMPROVEMENTS	T	2	Residential	Taxable Total:	102,300	77,900	0	180,200
616070	3603FD 16 6 SE-12-20-3-5 6,000 Sq. Feet 214 FRONTENAC AVE. N.W.				I Individual				
	R LAND & IMPROVEMENTS	T	2	Residential	Taxable Total:	102,300	137,600	0	239,900



# 2022 Assessment Roll for 2023 Taxation

Assessment Year: 2022  
Tax Year: 2023

Roll	Legal Address					Land	Impr.	Other	Total
616080	3603FD 16 7 SE-12-20-3-5 6,000 Sq. Feet 216 FRONTENAC AVE. N.W.				I Individual				
	R LAND & IMPROVEMENTS	T	2	Residential	Taxable Total:	102,300	100,900	0	203,200
616090	3603FD 16 8 SE-12-20-3-5 6,000 Sq. Feet 218 FRONTENAC AVE. N.W.				I Individual				
	R LAND & IMPROVEMENTS	T	2	Residential	Taxable Total:	102,300	152,000	0	254,300
616100	3603FD 16 9 SE-12-20-3-5 6,000 Sq. Feet 220 FRONTENAC AVE. N.W.				I Individual				
	R LAND & IMPROVEMENTS	T	2	Residential	Taxable Total:	102,300	160,600	0	262,900
616110	3603FD 16 10 SE-12-20-3-5 6,000 Sq. Feet 222 FRONTENAC AVE. N.W.				I Individual				
	R LAND & IMPROVEMENTS	T	2	Residential	Taxable Total:	102,300	157,200	0	259,500
616115	3603FD 16 11 SE-12-20-3-5 5,400 Sq. Feet 224 FRONTENAC AVE. N.W.				I Individual				
	R LAND & IMPROVEMENTS	T	2	Residential	Taxable Total:	94,500	166,500	0	261,000
616120	3603FD 16 W11,12 SE-12-20-3-5 6,600 Sq. Feet 226 FRONTENAC AVE. N.W.				I Individual				
	R LAND & IMPROVEMENTS	T	2	Residential	Taxable Total:	104,700	192,600	0	297,300
616130	3603FD 16 13 SE-12-20-3-5 8,350 Sq. Feet 225 ROYAL AVE. N.W.				I Individual				
	R LAND & IMPROVEMENTS	T	2	Residential	Taxable Total:	111,900	143,800	0	255,700
616140	3603FD 16 14 SE-12-20-3-5 7,200 Sq. Feet 223 ROYAL AVE. N.W.				I Individual				
	R LAND & IMPROVEMENTS	T	2	Residential	Taxable Total:	107,200	97,600	0	204,800
616150	3603FD 16 15 SE-12-20-3-5 7,200 Sq. Feet 221 ROYAL AVE. N.W.				I Individual				
	R LAND & IMPROVEMENTS	T	2	Residential	Taxable Total:	107,200	154,400	0	261,600
616160	3603FD 16 16 SE-12-20-3-5 7,200 Sq. Feet 219 ROYAL AVE. N.W.				I Individual				
	R LAND & IMPROVEMENTS	T	2	Residential	Taxable Total:	107,200	108,800	0	216,000
616170	3603FD 16 17 SE-12-20-3-5 7,200 Sq. Feet 217 ROYAL AVE. N.W.				I Individual				
	R LAND & IMPROVEMENTS	T	2	Residential	Taxable Total:	107,200	232,800	0	340,000



## 2022 Assessment Roll for 2023 Taxation

Assessment Year: 2022  
Tax Year: 2023

Roll	Legal Address					Land	Impr.	Other	Total
616180	3603FD 16 18 SE-12-20-3-5 7,200 Sq. Feet 215 ROYAL AVE. N.W.				I Individual				
	R LAND & IMPROVEMENTS	T	2	Residential	Taxable Total:	107,200	105,000	0	212,200
616190	3603FD 16 19 SE-12-20-3-5 7,200 Sq. Feet 213 ROYAL AVE. N.W.				I Individual				
	R LAND & IMPROVEMENTS	T	2	Residential	Taxable Total:	107,200	176,600	0	283,800
616200	3603FD 16 20 SE-12-20-3-5 7,200 Sq. Feet 211 ROYAL AVE. N.W.				I Individual				
	R LAND & IMPROVEMENTS	T	2	Residential	Taxable Total:	107,200	270,800	0	378,000
616210	3603FD 16 21 SE-12-20-3-5 7,200 Sq. Feet 209 ROYAL AVE. N.W.				INFILL LOT MOVED ON BUNGALOW I Individual				
	R LAND & IMPROVEMENTS	T	2	Residential	Taxable Total:	107,200	238,000	0	345,200
616220	3603FD 16 22 SE-12-20-3-5 7,200 Sq. Feet 207 ROYAL AVE. N.W.				I Individual				
	R LAND & IMPROVEMENTS	T	2	Residential	Taxable Total:	107,200	231,900	0	339,100
616230	3603FD 16 23 SE-12-20-3-5 7,200 Sq. Feet 205 ROYAL AVE. N.W.				I Individual				
	R LAND & IMPROVEMENTS	T	2	Residential	Taxable Total:	107,200	123,900	0	231,100
616240	3603FD 16 24A SE-12-20-3-5 7,200 Sq. Feet 203 ROYAL AVE. N.W.				I Individual				
	R LAND & IMPROVEMENTS	T	2	Residential	Taxable Total:	107,200	330,800	0	438,000
616250	2229EW 16 24 SE-12-20-3-5 7,200 Sq. Feet 201 Royal Avenue N.W.				I Individual				
	R LAND & IMPROVEMENTS	T	2	Residential	Taxable Total:	107,200	385,900	0	493,100
617010	8054EK 17 1-3 SE-12-20-3-5 12,540 Sq. Feet 414 MAIN ST. N.W.				I Individual				
	NR LAND & IMPROVEMENTS	T	3	Commercial	Taxable Total:	0	0	625,400	625,400
617040	8054EK 17 4,5 SE-12-20-3-5 8,460 Sq. Feet 410 MAIN ST. N.W.				I Individual				
	NR LAND	T	3	Commercial	Taxable Total:	146,700	0	0	146,700
617060	8054EK 17 6,7 SE-12-20-3-5 6,000 Sq. Feet 406 MAIN ST. N.W.				I Individual				
	NR LAND & IMPROVEMENTS	T	3	Commercial	Taxable Total:	124,600	155,700	0	280,300




# 2022 Assessment Roll for 2023 Taxation

Assessment Year: 2022  
Tax Year: 2023

Roll	Legal Address					Land	Impr.	Other	Total
617080	8054EK 17 8,9 SE-12-20-3-5 6,000 Sq. Feet 104 ROYAL AVE. N.W.				I Individual				
	R LAND & IMPROVEMENTS	T	2	Residential	Taxable Total:	112,700	128,100	0	240,800
617100	8054EK 17 10,11 SE-12-20-3-5 2.65 Acres 114 ROYAL AVE. N.W.				TURNER VALLEY SCHOOL P Provincial				
	NR LAND & IMPROVEMENTS	E	25	School	Exempt Total:	278,900	3,138,700	0	3,417,600
617150	3779FC X SE-12-20-3-5 18,121 Sq. Feet 206 Royal Ave. N.W.				West of the School P Provincial				
	NR LAND	E	25	School	Exempt Total:	144,100	0	0	144,100
617200	3779FC Y SE-12-20-3-5 40,946 Sq. Feet				P Provincial				
	NR LAND	E	25	School	Exempt Total:	176,400	0	0	176,400
617250	SE-12-20-3-5 1.00 Acres 212 ROYAL AVE. N.W.				P Provincial				
	NR LAND	E	25	School	Exempt Total:	180,100	0	0	180,100
618010	2229EW 18 1,2 SE-12-20-3-5 9,000 Sq. Feet 512 MAIN ST. NW				PHOTOGRAPHY STUDIO FORMER OLD HOME I Individual				
	NR LAND & IMPROVEMENTS	T	3	Commercial	Taxable Total:	0	0	157,000	157,000
618030	2229EW 18 3 SE-12-20-3-5 6,000 Sq. Feet 508 MAIN ST. N.W.				I Individual				
	R LAND & IMPROVEMENTS	T	2	Residential	Taxable Total:	112,700	174,000	0	286,700
618040	2229EW 18 4 SE-12-20-3-5 6,000 Sq. Feet 506 MAIN ST. N.W.				I Individual				
	R LAND & IMPROVEMENTS	T	2	Residential	Taxable Total:	112,700	38,600	0	151,300
618050	2229EW 18 5 SE-12-20-3-5 6,000 Sq. Feet 504 MAIN ST. N.W.				I Individual				
	R LAND & IMPROVEMENTS	T	2	Residential	Taxable Total:	112,700	50,200	0	162,900
618060	2229EW 18 6 SE-12-20-3-5 6,000 Sq. Feet 502 MAIN ST. N.W.				I Individual				
	R LAND & IMPROVEMENTS	T	2	Residential	Taxable Total:	112,700	128,000	0	240,700
619010	2229EW 19 1,2 SE-12-20-3-5 10,080 Sq. Feet 622 MAIN ST. N.W.				I Individual				
	R LAND & IMPROVEMENTS	T	2	Residential	Taxable Total:	131,000	189,400	0	320,400





# 2022 Assessment Roll for 2023 Taxation

Assessment Year: 2022  
Tax Year: 2023

Roll	Legal Address					Land	Impr.	Other	Total
619030	2229EW 19 3 SE-12-20-3-5 5,400 Sq. Feet 620 MAIN ST. N.W.				I Individual				
	R LAND & IMPROVEMENTS	T	2	Residential	Taxable Total:	104,100	163,400	0	267,500
619040	2229EW 19 4,5 SE-12-20-3-5 10,800 Sq. Feet 618 MAIN ST. N.W.				I Individual				
	R LAND & IMPROVEMENTS	T	2	Residential	Taxable Total:	132,100	138,300	0	270,400
619060	2229EW 19 6 SE-12-20-3-5 6,000 Sq. Feet 614 MAIN ST. N.W.				I Individual				
	R LAND & IMPROVEMENTS	T	2	Residential	Taxable Total:	112,700	81,300	0	194,000
619070	2229EW 19 7 SE-12-20-3-5 6,000 Sq. Feet 612 MAIN ST. N.W.				I Individual				
	R LAND & IMPROVEMENTS	T	2	Residential	Taxable Total:	112,700	198,600	0	311,300
619080	2229EW 19 8 SE-12-20-3-5 6,000 Sq. Feet 610 MAIN ST. N.W.				I Individual				
	R LAND & IMPROVEMENTS	T	2	Residential	Taxable Total:	112,700	110,200	0	222,900
619090	2229EW 19 9 SE-12-20-3-5 6,000 Sq. Feet 608 MAIN ST. N.W.				I Individual				
	R LAND & IMPROVEMENTS	T	2	Residential	Taxable Total:	112,700	186,100	0	298,800
619100	2229EW 19 10 SE-12-20-3-5 6,360 Sq. Feet 606 MAIN ST. N.W.				I Individual				
	R LAND & IMPROVEMENTS	T	2	Residential	Taxable Total:	114,300	174,300	0	288,600
619110	2229EW 19 11 SE-12-20-3-5 4,800 Sq. Feet 604 MAIN ST. N.W.				I Individual				
	R LAND & IMPROVEMENTS	T	2	Residential	Taxable Total:	95,500	95,100	0	190,600
619120	2229EW 19 12 SE-12-20-3-5 6,000 Sq. Feet 602 Main Street NW				I Individual				
	R LAND & IMPROVEMENTS	T	2	Residential	Taxable Total:	112,700	151,900	0	264,600
620010	8211156 21 1,2 SE-12-20-3-5 8,800 Sq. Feet 618 ANDERSON CRES. N.W.				I Individual				
	R LAND & IMPROVEMENTS	T	2	Residential	Taxable Total:	125,400	231,400	0	356,800
620030	8211156 21 3 SE-12-20-3-5 7,820 Sq. Feet 614 ANDERSON CRES. N.W.				I Individual				
	R LAND & IMPROVEMENTS	T	2	Residential	Taxable Total:	120,900	273,800	0	394,700



## 2022 Assessment Roll for 2023 Taxation

Assessment Year: 2022  
Tax Year: 2023

Roll	Legal Address					Land	Impr.	Other	Total
620040	8211156 21 4 SE-12-20-3-5 4,400 Sq. Feet 612 Anderson Crescent NW				I Individual				
	R LAND & IMPROVEMENTS	T	2	Residential	Taxable Total:	107,700	215,700	0	323,400
620050	8211156 21 5 SE-12-20-3-5 4,400 Sq. Feet 610 ANDERSON CRES. N.W.				I Individual				
	R LAND & IMPROVEMENTS	T	2	Residential	Taxable Total:	89,700	303,200	0	392,900
620060	8211156 21 6 SE-12-20-3-5 4,580 Sq. Feet 608 ANDERSON CRES. N.W.				I Individual				
	R LAND & IMPROVEMENTS	T	2	Residential	Taxable Total:	92,300	268,800	0	361,100
620070	8211156 21 7 SE-12-20-3-5 7,326 Sq. Feet 611 ANDERSON CRES. N.W.				I Individual				
	R LAND & IMPROVEMENTS	T	2	Residential	Taxable Total:	136,500	224,500	0	361,000
620080	8211156 21 8MR SE-12-20-3-5 39,640 Sq. Feet 609 ANDERSON CRESCENT NW				M Municipal				
	NR LAND	E	28	Municipal Reserve	Exempt Total:	235,700	0	0	235,700
620090	8211156 21 9 SE-12-20-3-5 5,940 Sq. Feet 607 ANDERSON CRES. N.W.				I Individual				
	R LAND & IMPROVEMENTS	T	2	Residential	Taxable Total:	111,800	112,600	0	224,400
620100	8211156 21 10 SE-12-20-3-5 4,600 Sq. Feet 605 ANDERSON CRES. N.W.				I Individual				
	R LAND & IMPROVEMENTS	T	2	Residential	Taxable Total:	92,600	171,900	0	264,500
620110	8211156 21 11 SE-12-20-3-5 4,400 Sq. Feet 603 ANDERSON CRES. N.W.				I Individual				
	R LAND & IMPROVEMENTS	T	2	Residential	Taxable Total:	89,700	203,800	0	293,500
620120	8211156 21 12 SE-12-20-3-5 4,400 Sq. Feet 513 ANDERSON CRES. N.W.				I Individual				
	R LAND & IMPROVEMENTS	T	2	Residential	Taxable Total:	89,700	177,100	0	266,800
620130	8211156 21 13 SE-12-20-3-5 4,400 Sq. Feet 511 ANDERSON CRES. N.W.				I Individual				
	R LAND & IMPROVEMENTS	T	2	Residential	Taxable Total:	94,200	196,000	0	290,200
620140	8211156 21 14 SE-12-20-3-5 4,430 Sq. Feet 509 ANDERSON CRES. N.W.				I Individual				
	R LAND & IMPROVEMENTS	T	2	Residential	Taxable Total:	90,100	258,100	0	348,200



# 2022 Assessment Roll for 2023 Taxation

Assessment Year: 2022  
Tax Year: 2023

Roll	Legal Address					Land	Impr.	Other	Total
620150	8211156 21 15 SE-12-20-3-5 4,400 Sq. Feet 507 ANDERSON CRES. N.W.				I Individual				
	R LAND & IMPROVEMENTS	T	2	Residential	Taxable Total:	89,700	209,200	0	298,900
620160	8211156 21 16 SE-12-20-3-5 4,400 Sq. Feet 505 ANDERSON CRES. N.W.				I Individual				
	R LAND & IMPROVEMENTS	T	2	Residential	Taxable Total:	89,700	237,600	0	327,300
620170	8211156 21 17 SE-12-20-3-5 4,600 Sq. Feet 503 ANDERSON CRES. N.W.				I Individual				
	R LAND & IMPROVEMENTS	T	2	Residential	Taxable Total:	92,600	196,300	0	288,900
620180	8211156 21 E18 SE-12-20-3-5 18,936 Sq. Feet 124 EDWARD AVE. N.W.				I Individual				
	R LAND & IMPROVEMENTS	T	2	Residential	Taxable Total:	151,300	860,000	0	1,011,300
620190	8211156 21 W18 SE-12-20-3-5 14,400 Sq. Feet 150 EDWARD AVE. N.W.				I Individual				
	R LAND	T	1	Residential Vacant	Taxable Total:	191,400	0	0	191,400
620200	8211156 21 19 SE-12-20-3-5 1.30 Acres 515 MORRISON ST. N.W.				I Individual				
	R LAND	T	1	Residential Vacant	Taxable Total:	148,600	0	0	148,600
621000	8211156 22 1 SE-12-20-3-5 4,500 Sq. Feet 606 ANDERSON CRESCENT N.W.				I Individual				
	R LAND & IMPROVEMENTS	T	2	Residential	Taxable Total:	91,100	226,800	0	317,900
621010	8211156 22 2 SE-12-20-3-5 4,500 Sq. Feet 604 ANDERSON CRES. N.W.				I Individual				
	R LAND & IMPROVEMENTS	T	2	Residential	Taxable Total:	91,100	195,000	0	286,100
621020	8211156 22 3 SE-12-20-3-5 4,500 Sq. Feet 602 ANDERSON CRES. N.W.				I Individual				
	R LAND & IMPROVEMENTS	T	2	Residential	Taxable Total:	91,100	201,700	0	292,800
621040	8211156 22 4,5 SE-12-20-3-5 9,000 Sq. Feet 510 ANDERSON CRES. N.W.				I Individual				
	R LAND & IMPROVEMENTS	T	2	Residential	Taxable Total:	126,300	277,700	0	404,000
621050	8211156 22 6,7 SE-12-20-3-5 9,000 Sq. Feet 508 ANDERSON CRES. N.W.				I Individual				
	R LAND & IMPROVEMENTS	T	2	Residential	Taxable Total:	126,300	250,200	0	376,500



## 2022 Assessment Roll for 2023 Taxation

Assessment Year: 2022  
Tax Year: 2023

Roll	Legal Address					Land	Impr.	Other	Total
621070	8211156 22 8 SE-12-20-3-5 4,500 Sq. Feet 504 ANDERSON CRES. N.W.				I Individual				
	R LAND & IMPROVEMENTS	T	2	Residential	Taxable Total:	91,100	221,000	0	312,100
621080	8211156 22 9 SE-12-20-3-5 4,600 Sq. Feet 502 ANDERSON CRES. N.W.				I Individual				
	R LAND & IMPROVEMENTS	T	2	Residential	Taxable Total:	92,600	227,400	0	320,000
621090	8211156 22 10 SE-12-20-3-5 4,600 Sq. Feet 202 Edward Avenue NW				I Individual				
	R LAND & IMPROVEMENTS	T	2	Residential	Taxable Total:	92,600	190,700	0	283,300
621100	8211156 22 11 SE-12-20-3-5 4,600 Sq. Feet 204 Edward Avenue NW				I Individual				
	R LAND & IMPROVEMENTS	T	2	Residential	Taxable Total:	92,600	175,700	0	268,300
621110	8211156 22 12 SE-12-20-3-5 4,600 Sq. Feet 206 Edward Avenue NW				I Individual				
	R LAND & IMPROVEMENTS	T	2	Residential	Taxable Total:	92,600	183,300	0	275,900
621120	8211156 22 13 SE-12-20-3-5 4,840 Sq. Feet 509 ARCHIBALD WAY N.W.				I Individual				
	R LAND & IMPROVEMENTS	T	2	Residential	Taxable Total:	96,000	202,000	0	298,000
621130	8211156 22 14 SE-12-20-3-5 5,810 Sq. Feet 511 ARCHIBALD WAY N.W.				I Individual				
	R LAND & IMPROVEMENTS	T	2	Residential	Taxable Total:	110,000	174,600	0	284,600
621140	8211156 22 15 SE-12-20-3-5 5,490 Sq. Feet 513 ARCHIBALD WAY N.W.				I Individual				
	R LAND & IMPROVEMENTS	T	2	Residential	Taxable Total:	105,400	241,000	0	346,400
621150	8211156 22 16 SE-12-20-3-5 5,270 Sq. Feet 601 ARCHIBALD WAY N.W.				I Individual				
	R LAND & IMPROVEMENTS	T	2	Residential	Taxable Total:	102,200	198,100	0	300,300
621160	8211156 22 17,18 SE-12-20-3-5 8,960 Sq. Feet 603 ARCHIBALD WAY N.W.				I Individual				
	R LAND & IMPROVEMENTS	T	2	Residential	Taxable Total:	126,100	291,800	0	417,900
621300	8110560 20 6 SE-12-20-3-5 2.45 Acres 115 DUNHAM LANE N.W.				I Individual				
	R LAND & IMPROVEMENTS	T	2	Residential	Taxable Total:	266,900	333,100	0	600,000



# 2022 Assessment Roll for 2023 Taxation

Assessment Year: 2022  
Tax Year: 2023

Roll	Legal Address					Land	Impr.	Other	Total
621400	8110560 20 7 SE-12-20-3-5 2.19 Acres 211 DUNHAM LANE				I Individual				
	R LAND	T	1	Residential Vacant	Taxable Total:	314,200	0	0	314,200
622005	0911530 32 3 SE-12-20-3-5 5,450 Sq. Feet 620 ANDERSON CRESCENT NW				I Individual				
	R LAND & IMPROVEMENTS	T	2	Residential	Taxable Total:	123,900	394,000	0	517,900
622010	0911530 32 2 SE-12-20-3-5 5,735 Sq. Feet 622 ANDERSON CRESCENT NW				I Individual				
	R LAND & IMPROVEMENTS	T	2	Residential	Taxable Total:	128,500	390,200	0	518,700
622015	0911530 32 1 SE-12-20-3-5 7,113 Sq. Feet 624 ANDERSON CRESCENT NW				I Individual				
	R LAND & IMPROVEMENTS	T	2	Residential	Taxable Total:	138,500	326,800	0	465,300
622100	9511442 22 1 SE-12-20-3-5 2.72 Acres 600 ANDERSON CRESCENT N.W.				C Corporation				
	R LAND	T	1	Residential Vacant	Taxable Total:	283,000	0	0	283,000
622110	2010541 33 19PUL SE-12-20-3-5 22,689 Sq. Feet 102 Anderson Road NW				Blue Rock Heights M Municipal				
	NR LAND	E	28	Municipal Reserve	Exempt Total:	209,500	0	0	209,500
622190	9811867 22 19 SE-12-20-3-5 5,066 Sq. Feet 208 EDWARD AVENUE NW				I Individual				
	R LAND & IMPROVEMENTS	T	2	Residential	Taxable Total:	99,300	236,600	0	335,900
622200	9811867 22 20 SE-12-20-3-5 5,065 Sq. Feet 210 EDWARD AVENUE NW				I Individual				
	R LAND & IMPROVEMENTS	T	2	Residential	Taxable Total:	99,300	225,800	0	325,100
622210	9811867 22 21 SE-12-20-3-5 5,066 Sq. Feet 212 EDWARD AVENUE N.W.				I Individual				
	R LAND & IMPROVEMENTS	T	2	Residential	Taxable Total:	99,300	202,000	0	301,300
622220	9811867 22 22 SE-12-20-3-5 7,649 Sq. Feet 510 ARCHIBALD WAY NW				USED AS A GREEN STRIP BY #509 I Individual				
	R LAND	T	1	Residential Vacant	Taxable Total:	120,200	0	0	120,200
622230	9811867 22 23 SE-12-20-3-5 6,892 Sq. Feet 512 ARCHIBALD WAY NW				I Individual				
	R LAND & IMPROVEMENTS	T	2	Residential	Taxable Total:	116,800	294,700	0	411,500



# 2022 Assessment Roll for 2023 Taxation

Assessment Year: 2022  
Tax Year: 2023

Roll	Legal Address					Land	Impr.	Other	Total
622240	9811867 22 24 SE-12-20-3-5 5,714 Sq. Feet 600 ARCHIBALD WAY NW				I Individual				
	R LAND & IMPROVEMENTS	T	2	Residential	Taxable Total:	108,600	234,700	0	343,300
622250	9811867 22 25 SE-12-20-3-5 5,774 Sq. Feet 602 ARCHIBALD WAY NW				I Individual				
	R LAND & IMPROVEMENTS	T	2	Residential	Taxable Total:	109,500	203,000	0	312,500
622260	9811867 22 26 SE-12-20-3-5 6,237 Sq. Feet 604 ARCHIBALD WAY NW				I Individual				
	R LAND & IMPROVEMENTS	T	2	Residential	Taxable Total:	113,800	323,900	0	437,700
622270	0714405 1 2 SE-12-20-3-5 5,077 Sq. Feet 214 Edward Avenue N.W.				I Individual				
	R LAND & IMPROVEMENTS	T	2	Residential	Taxable Total:	107,300	374,300	0	481,600
622280	0714405 1 1 SE-12-20-3-5 5,160 Sq. Feet 216 Edward Avenue N.W.				I Individual				
	R LAND & IMPROVEMENTS	T	2	Residential	Taxable Total:	108,500	364,700	0	473,200
622290	0714405 2 5 SE-12-20-3-5 5,360 Sq. Feet 218 Edward Avenue N.W.				I Individual				
	R LAND & IMPROVEMENTS	T	2	Residential	Taxable Total:	111,400	401,200	0	512,600
622300	0714405 2 4 SE-12-20-3-5 5,349 Sq. Feet 220 Edward Avenue N.W.				I Individual				
	R LAND & IMPROVEMENTS	T	2	Residential	Taxable Total:	111,200	308,200	0	419,400
622310	0714405 2 3 SE-12-20-3-5 5,349 Sq. Feet 222 Edward Avenue N.W.				I Individual				
	R LAND & IMPROVEMENTS	T	2	Residential	Taxable Total:	111,200	316,600	0	427,800
622320	0714405 2 2 SE-12-20-3-5 5,349 Sq. Feet 224 Edward Avenue N.W.				I Individual				
	R LAND & IMPROVEMENTS	T	2	Residential	Taxable Total:	111,200	291,100	0	402,300
622330	0714405 2 1 SE-12-20-3-5 5,362 Sq. Feet 226 Edward Avenue N.W.				I Individual				
	R LAND & IMPROVEMENTS	T	2	Residential	Taxable Total:	111,400	301,500	0	412,900
622340	2010541 32 4 SE-12-20-3-5 6,240 Sq. Feet 655 Anderson Road NW				Blue Rock Heights I Individual				
	R LAND	T	1	Residential Vacant	Taxable Total:	158,300	0	0	158,300



# 2022 Assessment Roll for 2023 Taxation

Assessment Year: 2022  
Tax Year: 2023

Roll	Legal Address						Land	Impr.	Other	Total
622345	2010541 32 5 SE-12-20-3-5 5,674 Sq. Feet 657 Anderson Road NW					Blue Rock Heights C Corporation				
	R LAND & IMPROVEMENTS	T	2	Residential		Taxable Total:	162,300	331,100	0	493,400
622350	2010541 32 6 SE-12-20-3-5 5,507 Sq. Feet 659 Anderson Road NW					Blue Rock Heights I Individual				
	R LAND & IMPROVEMENTS	T	2	Residential		Taxable Total:	158,900	301,000	0	459,900
622355	2010541 32 7 SE-12-20-3-5 5,501 Sq. Feet 661 Anderson Road NW					Blue Rock Heights I Individual				
	R LAND & IMPROVEMENTS	T	2	Residential		Taxable Total:	158,800	254,400	0	413,200
622360	2010541 32 8 SE-12-20-3-5 5,500 Sq. Feet 663 Anderson Road MW					Blue Rock Heights C Corporation				
	R LAND & IMPROVEMENTS	T	2	Residential		Taxable Total:	147,400	414,700	0	562,100
622365	2010541 32 9 SE-12-20-3-5 5,486 Sq. Feet 665 Anderson Road NW					Blue Rock Heights I Individual				
	R LAND	T	1	Residential Vacant		Taxable Total:	147,200	0	0	147,200
622370	2010541 33 1 SE-12-20-3-5 5,829 Sq. Feet 668 Anderson Close NW					Blue Rock Heights I Individual				
	R LAND & IMPROVEMENTS	T	2	Residential		Taxable Total:	153,600	310,500	0	464,100
622375	2010541 33 2 SE-12-20-3-5 5,495 Sq. Feet 670 Anderson Close NW					Blue Rock Heights C Corporation				
	R LAND	T	1	Residential Vacant		Taxable Total:	147,300	0	0	147,300
622380	2010541 33 3 SE-12-20-3-5 5,495 Sq. Feet 672 Anderson Close NW					Blue Rock Heights I Individual				
	R LAND & IMPROVEMENTS	T	2	Residential		Taxable Total:	147,300	341,800	0	489,100
622385	2010541 33 4 SE-12-20-3-5 5,495 Sq. Feet 674 Anderson Close NW					Blue Rock Heights I Individual				
	R LAND & IMPROVEMENTS	T	2	Residential		Taxable Total:	147,300	38,900	0	186,200
622390	2010541 33 5 SE-12-20-3-5 6,237 Sq. Feet 676 Anderson Close NW					Blue Rock Heights I Individual				
	R LAND & IMPROVEMENTS	T	2	Residential		Taxable Total:	158,300	293,600	0	451,900
622395	2010541 33 6 SE-12-20-3-5 6,823 Sq. Feet 678 Anderson Close NW					Blue Rock Heights I Individual				
	R LAND & IMPROVEMENTS	T	2	Residential		Taxable Total:	168,100	285,700	0	453,800



# 2022 Assessment Roll for 2023 Taxation

Assessment Year: 2022  
Tax Year: 2023

Roll	Legal Address					Land	Impr.	Other	Total
622400	2010541 33 7 SE-12-20-3-5 6,146 Sq. Feet 680 Anderson Close NW					Blue Rock Heights C Corporation			
	R LAND	T	1	Residential Vacant	Taxable Total:	157,700	0	0	157,700
622405	2010541 33 8 SE-12-20-3-5 6,667 Sq. Feet 679 Anderson Close NW					Blue Rock Heights C Corporation			
	R LAND	T	1	Residential Vacant	Taxable Total:	160,900	0	0	160,900
622410	2010541 33 9 SE-12-20-3-5 7,503 Sq. Feet 677 Anderson Close NW					Blue Rock Heights I Individual			
	R LAND & IMPROVEMENTS	T	2	Residential	Taxable Total:	166,100	226,000	0	392,100
622415	2010541 33 10 SE-12-20-3-5 6,780 Sq. Feet 675 Anderson Close NW					Blue Rock Heights I Individual			
	R LAND	T	1	Residential Vacant	Taxable Total:	161,600	0	0	161,600
622420	2010541 33 11 SE-12-20-3-5 6,422 Sq. Feet 673 Anderson Close NW					Blue Rock Heights I Individual			
	R LAND	T	1	Residential Vacant	Taxable Total:	165,500	0	0	165,500
622425	2010541 33 12 SE-12-20-3-5 6,098 Sq. Feet 671 Anderson Close NW					Blue Rock Heights I Individual			
	R LAND	T	1	Residential Vacant	Taxable Total:	157,400	0	0	157,400
622430	2010541 33 13 SE-12-20-3-5 5,413 Sq. Feet 669 Anderson Close NW					Blue Rock Heights I Individual			
	R LAND & IMPROVEMENTS	T	2	Residential	Taxable Total:	145,800	317,300	0	463,100
622435	2010541 33 14 SE-12-20-3-5 6,161 Sq. Feet 667 Anderson Close NW					Blue Rock Heights I Individual			
	R LAND & IMPROVEMENTS	T	2	Residential	Taxable Total:	157,800	324,900	0	482,700
622440	2010541 33 16 SE-12-20-3-5 7,694 Sq. Feet 654 Anderson Road NW					Blue Rock Heights I Individual			
	R LAND & IMPROVEMENTS	T	2	Residential	Taxable Total:	167,200	354,500	0	521,700
622445	2010541 33 17 SE-12-20-3-5 6,099 Sq. Feet 652 Anderson Road NW					Blue Rock Heights I Individual			
	R LAND	T	1	Residential Vacant	Taxable Total:	157,400	0	0	157,400
622450	2010541 33 18 SE-12-20-3-5 5,561 Sq. Feet 650 Anderson Road NW					Blue Rock Heights I Individual			
	R LAND	T	1	Residential Vacant	Taxable Total:	148,600	0	0	148,600





## 2022 Assessment Roll for 2023 Taxation

Assessment Year: 2022  
Tax Year: 2023

Roll	Legal Address	Land	Impr.	Other	Total
622455	2010541 32 10MR SE-12-20-3-5 985 Sq. Feet 667 Anderson Road NW	Blue Rock Heights M Municipal			
	NR LAND E 28 Municipal Reserve	Exempt Total:	21,200	0	0
622460	2010541 33 15MR SE-12-20-3-5 16,689 Sq. Feet 682 Anderson Crescent NW	Blue Rock Heights M Municipal			
	NR LAND E 28 Municipal Reserve	Exempt Total:	37,800	0	0
622465	2010541 33 20PUL SE-12-20-3-5 32,796 Sq. Feet 681 Anderson Crescent NW	Blue Rock Heights M Municipal			
	NR LAND E 28 Municipal Reserve	Exempt Total:	87,900	0	0
623010	7810261 23 W1 SE-12-20-3-5 3,190 Sq. Feet 224B ROYAL AVE. N.W.	I Individual			
	R LAND & IMPROVEMENTS T 2 Residential	Taxable Total:	74,900	134,200	0
623015	7810261 23 E1 SE-12-20-3-5 3,190 Sq. Feet 224A ROYAL AVE. N.W.	I Individual			
	R LAND & IMPROVEMENTS T 2 Residential	Taxable Total:	74,900	142,300	0
623020	7810261 23 W2 SE-12-20-3-5 3,190 Sq. Feet 222B ROYAL AVE. N.W.	I Individual			
	R LAND & IMPROVEMENTS T 2 Residential	Taxable Total:	74,900	149,800	0
623025	7810261 23 E2 SE-12-20-3-5 3,190 Sq. Feet 222A ROYAL AVE. N.W.	I Individual			
	R LAND & IMPROVEMENTS T 2 Residential	Taxable Total:	74,900	149,800	0
623030	7810261 23 W3 SE-12-20-3-5 3,190 Sq. Feet 220B ROYAL AVE. N.W.	WEST HALF OF LOT 3. I Individual			
	R LAND & IMPROVEMENTS T 2 Residential	Taxable Total:	68,700	155,000	0
623035	7810261 23 E3 SE-12-20-3-5 3,190 Sq. Feet 220A ROYAL AVE. NW	EAST HALF OF LOT 3. I Individual			
	R LAND & IMPROVEMENTS T 2 Residential	Taxable Total:	68,700	142,600	0
623040	7810261 23 4 SE-12-20-3-5 6,380 Sq. Feet 218 ROYAL AVE. N.W.	I Individual			
	R LAND & IMPROVEMENTS T 2 Residential	Taxable Total:	114,400	208,800	0
623050	7810261 23 W5 SE-12-20-3-5 3,190 Sq. Feet 216B ROYAL AVE. N.W.	I Individual			
	R LAND & IMPROVEMENTS T 2 Residential	Taxable Total:	68,700	155,200	0



## 2022 Assessment Roll for 2023 Taxation

Assessment Year: 2022  
Tax Year: 2023

Roll	Legal Address					Land	Impr.	Other	Total
623055	7810261 23 E5 SE-12-20-3-5 3,190 Sq. Feet 216A ROYAL AVE. N.W.				I Individual				
	R LAND & IMPROVEMENTS	T	2	Residential	Taxable Total:	68,700	125,000	0	193,700
623060	7810261 23 6 SE-12-20-3-5 6,380 Sq. Feet 214 ROYAL AVE. N.W.				I Individual				
	R LAND & IMPROVEMENTS	T	2	Residential	Taxable Total:	114,400	211,100	0	325,500
623070	7810261 23 7 SE-12-20-3-5 1.24 Acres 240 EDWARD AVE. N.W.				NORTH END OF GEORGE STREET & EAST LANE I Individual				
	R LAND & IMPROVEMENTS	T	2	Residential	Taxable Total:	201,700	530,000	0	731,700
623180	0012787 24 18 SE-12-20-3-5 6,652 Sq. Feet 301 EDWARD AVENUE NW				I Individual				
	R LAND & IMPROVEMENTS	T	2	Residential	Taxable Total:	123,700	223,000	0	346,700
623190	0012787 24 19 SE-12-20-3-5 6,348 Sq. Feet 303 EDWARD AVENUE NORTH W				I Individual				
	R LAND & IMPROVEMENTS	T	2	Residential	Taxable Total:	122,300	192,500	0	314,800
623200	0012787 24 20 SE-12-20-3-5 6,135 Sq. Feet 305 EDWARD AVENUE NORTH W				I Individual				
	R LAND & IMPROVEMENTS	T	2	Residential	Taxable Total:	121,300	205,200	0	326,500
623210	0012787 24 21 SE-12-20-3-5 6,068 Sq. Feet 307 EDWARD AVENUE N.W.				I Individual				
	R LAND & IMPROVEMENTS	T	2	Residential	Taxable Total:	120,900	244,100	0	365,000
623220	0210242 24 33 SE-12-20-3-5 6,030 Sq. Feet 309 EDWARD AVENUE N.W.				I Individual				
	R LAND & IMPROVEMENTS	T	2	Residential	Taxable Total:	120,800	196,100	0	316,900
623230	0210242 24 32 SE-12-20-3-5 5,920 Sq. Feet 311 EDWARD AVENUE N.W.				I Individual				
	R LAND & IMPROVEMENTS	T	2	Residential	Taxable Total:	119,500	222,500	0	342,000
623240	0012787 24 24 SE-12-20-3-5 5,084 Sq. Feet 313 EDWARD AVENUE NORTH W				I Individual				
	R LAND & IMPROVEMENTS	T	2	Residential	Taxable Total:	107,400	202,300	0	309,700
623250	0012787 24 25 SE-12-20-3-5 5,084 Sq. Feet 315 EDWARD AVENUE NORTH W				I Individual				
	R LAND & IMPROVEMENTS	T	2	Residential	Taxable Total:	107,400	226,100	0	333,500



# 2022 Assessment Roll for 2023 Taxation

Assessment Year: 2022  
Tax Year: 2023

Roll	Legal Address					Land	Impr.	Other	Total
623260	0210242 24 31 SE-12-20-3-5 6,900 Sq. Feet 317 EDWARD AVENUE NW				I Individual				
	R LAND & IMPROVEMENTS	T	2	Residential	Taxable Total:	124,900	284,100	0	409,000
623270	0012787 24 27MR SE-12-20-3-5 862 Sq. Feet EDWARD AVENUE NORTH WEST				Reserve Lot M Municipal				
	NR LAND	E	28	Municipal Reserve	Exempt Total:	14,800	0	0	14,800
623280	0012787 24 28MR SE-12-20-3-5 13,939 Sq. Feet 319 EDWARD AVENUE NORTH W				M Municipal				
	NR LAND	E	28	Municipal Reserve	Exempt Total:	117,100	0	0	117,100
623290	0012787 24 29ER SE-12-20-3-5 13,068 Sq. Feet 321 EDWARD AVENUE NORTH W				M Municipal				
	NR LAND	E	28	Municipal Reserve	Exempt Total:	115,900	0	0	115,900
623300	0012787 24 30MR SE-12-20-3-5 12,632 Sq. Feet 323 EDWARD AVENUE NORTH W				M Municipal				
	NR LAND	E	28	Municipal Reserve	Exempt Total:	122,600	0	0	122,600
623310	0012787 26 1 SE-12-20-3-5 6,738 Sq. Feet 302 EDWARD CLOSE NW				I Individual				
	R LAND & IMPROVEMENTS	T	2	Residential	Taxable Total:	130,300	276,200	0	406,500
623320	0012787 26 2 SE-12-20-3-5 5,442 Sq. Feet 304 EDWARD CLOSE NW				I Individual				
	R LAND & IMPROVEMENTS	T	2	Residential	Taxable Total:	123,800	212,300	0	336,100
623330	0012787 26 3 SE-12-20-3-5 8,887 Sq. Feet 306 EDWARD CLOSE NW				I Individual				
	R LAND & IMPROVEMENTS	T	2	Residential	Taxable Total:	147,700	263,000	0	410,700
623340	0012787 26 4 SE-12-20-3-5 8,922 Sq. Feet 308 EDWARD CLOSE N.W.				I Individual				
	R LAND & IMPROVEMENTS	T	2	Residential	Taxable Total:	147,900	271,200	0	419,100
623350	0012787 26 5 SE-12-20-3-5 6,041 Sq. Feet 310 EDWARD CLOSE NW				I Individual				
	R LAND & IMPROVEMENTS	T	2	Residential	Taxable Total:	132,900	259,400	0	392,300
623360	0012787 26 6 SE-12-20-3-5 5,322 Sq. Feet 312 EDWARD CLOSE NW				I Individual				
	R LAND & IMPROVEMENTS	T	2	Residential	Taxable Total:	121,900	250,100	0	372,000



## 2022 Assessment Roll for 2023 Taxation

Assessment Year: 2022  
Tax Year: 2023

Roll	Legal Address					Land	Impr.	Other	Total
623370	0012787 26 7 SE-12-20-3-5 5,737 Sq. Feet 314 EDWARD CLOSE NW				I Individual				
	R LAND & IMPROVEMENTS	T	2	Residential	Taxable Total:	128,500	325,200	0	453,700
623380	0012787 26 8 SE-12-20-3-5 5,999 Sq. Feet 316 EDWARD CLOSE NW				I Individual				
	R LAND & IMPROVEMENTS	T	2	Residential	Taxable Total:	132,700	242,900	0	375,600
623390	0012787 26 9 SE-12-20-3-5 6,184 Sq. Feet 318 EDWARD CLOSE NW				I Individual				
	R LAND & IMPROVEMENTS	T	2	Residential	Taxable Total:	127,600	256,800	0	384,400
623400	0012787 26 10MR SE-12-20-3-5 14,375 Sq. Feet 320 EDWARD AVENUE NORTH W				M Municipal				
	NR LAND	E	28	Municipal Reserve	Exempt Total:	132,500	0	0	132,500
623410	0012787 26 11ER SE-12-20-3-5 27,878 Sq. Feet 322 EDWARD AVENUE NORTH W				M Municipal				
	NR LAND	E	28	Municipal Reserve	Exempt Total:	126,500	0	0	126,500
623420	0012787 26 12MR SE-12-20-3-5 1.51 Acres 324 EDWARD AVENUE NORTH W				M Municipal				
	NR LAND	E	28	Municipal Reserve	Exempt Total:	162,400	0	0	162,400
623430	0412056 29 21 SE-12-20-3-5 5,650 Sq. Feet 501 COUNTRY MEADOWS WAY				COUNTRY MEADOWS I Individual				
	R LAND & IMPROVEMENTS	T	2	Residential	Taxable Total:	127,100	261,800	0	388,900
623440	0412056 29 20 SE-12-20-3-5 7,323 Sq. Feet 503 COUNTRY MEADOWS WAY				COUNTRY MEADOWS I Individual				
	R LAND & IMPROVEMENTS	T	2	Residential	Taxable Total:	139,600	319,200	0	458,800
623450	0412056 29 19 SE-12-20-3-5 7,087 Sq. Feet 505 COUNTRY MEADOWS WAY				COUNTRY MEADOWS I Individual				
	R LAND & IMPROVEMENTS	T	2	Residential	Taxable Total:	138,300	360,000	0	498,300
623460	0714385 29 18 SE-12-20-3-5 4,950 Sq. Feet 507 Country Meadows Way N.W.				I Individual				
	R LAND & IMPROVEMENTS	T	2	Residential	Taxable Total:	116,000	316,300	0	432,300
623470	0714385 29 17 SE-12-20-3-5 5,102 Sq. Feet 509 Country Meadows Way N.W.				I Individual				
	R LAND & IMPROVEMENTS	T	2	Residential	Taxable Total:	118,400	334,800	0	453,200



## 2022 Assessment Roll for 2023 Taxation

Assessment Year: 2022  
Tax Year: 2023

Roll	Legal Address					Land	Impr.	Other	Total
623480	0714385 29 16 SE-12-20-3-5 5,129 Sq. Feet 511 Country Meadows Way N.W.				I Individual				
	R LAND & IMPROVEMENTS	T	2	Residential	Taxable Total:	118,900	335,000	0	453,900
623490	0714385 29 15 SE-12-20-3-5 5,156 Sq. Feet 513 Country Meadows Way N.W.				I Individual				
	R LAND & IMPROVEMENTS	T	2	Residential	Taxable Total:	119,300	333,200	0	452,500
623500	0714385 29 14 SE-12-20-3-5 5,202 Sq. Feet 515 Country Meadows Way N.W.				I Individual				
	R LAND & IMPROVEMENTS	T	2	Residential	Taxable Total:	120,000	356,400	0	476,400
623510	0714385 29 13 SE-12-20-3-5 5,776 Sq. Feet 517 Country Meadows Way N.W.				I Individual				
	R LAND & IMPROVEMENTS	T	2	Residential	Taxable Total:	129,100	315,100	0	444,200
623520	0714385 29 12 SE-12-20-3-5 6,496 Sq. Feet 519 Country Meadows Way N.W.				I Individual				
	R LAND & IMPROVEMENTS	T	2	Residential	Taxable Total:	135,300	317,200	0	452,500
623530	0714385 29 11 SE-12-20-3-5 6,970 Sq. Feet 521 Country Meadows Way N.W.				I Individual				
	R LAND & IMPROVEMENTS	T	2	Residential	Taxable Total:	137,700	299,900	0	437,600
623540	0714385 29 10 SE-12-20-3-5 6,099 Sq. Feet 523 Country Meadows Way N.W.				I Individual				
	R LAND & IMPROVEMENTS	T	2	Residential	Taxable Total:	133,200	333,200	0	466,400
623550	0714385 29 9 SE-12-20-3-5 7,308 Sq. Feet 525 Country Meadows Way N.W.				I Individual				
	R LAND & IMPROVEMENTS	T	2	Residential	Taxable Total:	139,500	296,500	0	436,000
623560	0714385 29 8 SE-12-20-3-5 7,220 Sq. Feet 527 Country Meadows Way N.W.				I Individual				
	R LAND & IMPROVEMENTS	T	2	Residential	Taxable Total:	135,200	415,700	0	550,900
623565	0412056 29 15MR SE-12-20-3-5 2,614 Sq. Feet 324 EDWARD AVENUE N.W.				COUNTRY MEADOWS M Municipal				
	NR LAND	E	28	Municipal Reserve	Exempt Total:	64,600	0	0	64,600
623566	0714385 29 22MR SE-12-20-3-5 2,690 Sq. Feet 324B Edward Avenue N.W.				M Municipal				
	NR LAND	E	28	Municipal Reserve	Exempt Total:	23,100	0	0	23,100



## 2022 Assessment Roll for 2023 Taxation

Assessment Year: 2022  
Tax Year: 2023

Roll	Legal Address					Land	Impr.	Other	Total
623570	0412056 29 7 SE-12-20-3-5 4,210 Sq. Feet 529 COUNTRY MEADOWS WAY					COUNTRY MEADOWS I Individual			
	R LAND & IMPROVEMENTS	T	2	Residential	Taxable Total:	102,400	244,000	0	346,400
623580	0412056 29 6 SE-12-20-3-5 4,300 Sq. Feet 531 COUNTRY MEADOWS WAY					COUNTRY MEADOWS I Individual			
	R LAND & IMPROVEMENTS	T	2	Residential	Taxable Total:	104,700	312,800	0	417,500
623590	0412056 29 5 SE-12-20-3-5 4,439 Sq. Feet 533 COUNTRY MEADOWS WAY					COUNTRY MEADOWS I Individual			
	R LAND & IMPROVEMENTS	T	2	Residential	Taxable Total:	107,900	265,600	0	373,500
623600	0412056 29 4 SE-12-20-3-5 4,439 Sq. Feet 535 COUNTRY MEADOWS WAY					COUNTRY MEADOWS I Individual			
	R LAND & IMPROVEMENTS	T	2	Residential	Taxable Total:	107,900	319,900	0	427,800
623610	0412056 29 3 SE-12-20-3-5 4,439 Sq. Feet 537 COUNTRY MEADOWS WAY					COUNTRY MEADOWS I Individual			
	R LAND & IMPROVEMENTS	T	2	Residential	Taxable Total:	107,900	280,900	0	388,800
623620	0412056 29 2 SE-12-20-3-5 4,439 Sq. Feet 539 COUNTRY MEADOWS WAY					COUNTRY MEADOWS I Individual			
	R LAND & IMPROVEMENTS	T	2	Residential	Taxable Total:	107,900	242,400	0	350,300
623630	0412056 29 1 SE-12-20-3-5 4,950 Sq. Feet 541 COUNTRY MEADOWS WAY					COUNTRY MEADOWS I Individual			
	R LAND & IMPROVEMENTS	T	2	Residential	Taxable Total:	116,000	265,100	0	381,100
623640	0412056 30 9 SE-12-20-3-5 5,840 Sq. Feet 532 COUNTRY MEADOWS WAY					COUNTRY MEADOWS I Individual			
	R LAND & IMPROVEMENTS	T	2	Residential	Taxable Total:	130,100	270,600	0	400,700
623650	0412056 30 8 SE-12-20-3-5 5,307 Sq. Feet 534 COUNTRY MEADOWS WAY					COUNTRY MEADOWS I Individual			
	R LAND & IMPROVEMENTS	T	2	Residential	Taxable Total:	121,700	285,500	0	407,200
623660	0412056 30 7 SE-12-20-3-5 4,210 Sq. Feet 536 COUNTRY MEADOWS WAY					COUNTRY MEADOWS I Individual			
	R LAND & IMPROVEMENTS	T	2	Residential	Taxable Total:	102,400	217,000	0	319,400
623670	0412056 30 6 SE-12-20-3-5 4,439 Sq. Feet 538 COUNTRY MEADOWS WAY					COUNTRY MEADOWS I Individual			
	R LAND & IMPROVEMENTS	T	2	Residential	Taxable Total:	107,900	280,300	0	388,200



## 2022 Assessment Roll for 2023 Taxation

Assessment Year: 2022  
Tax Year: 2023

Roll	Legal Address					Land	Impr.	Other	Total
623680	0412056 30 5 SE-12-20-3-5 4,952 Sq. Feet 540 COUNTRY MEADOWS WAY				COUNTRY MEADOWS I Individual				
	R LAND & IMPROVEMENTS	T	2	Residential	Taxable Total:	116,000	263,700	0	379,700
623690	0412056 30 4 SE-12-20-3-5 4,439 Sq. Feet 511 COUNTRY MEADOWS STREET				COUNTRY MEADOWS I Individual				
	R LAND & IMPROVEMENTS	T	2	Residential	Taxable Total:	107,900	277,900	0	385,800
623700	0412056 30 3 SE-12-20-3-5 4,439 Sq. Feet 509 COUNTRY MEADOWS STREET				COUNTRY MEADOWS I Individual				
	R LAND & IMPROVEMENTS	T	2	Residential	Taxable Total:	107,900	263,700	0	371,600
623710	0412056 30 2 SE-12-20-3-5 4,439 Sq. Feet 507 COUNTRY MEADOWS STREET				COUNTRY MEADOWS I Individual				
	R LAND & IMPROVEMENTS	T	2	Residential	Taxable Total:	107,900	256,400	0	364,300
623720	0412056 30 1 SE-12-20-3-5 4,430 Sq. Feet 505 COUNTRY MEADOWS STREET				COUNTRY MEADOWS I Individual				
	R LAND & IMPROVEMENTS	T	2	Residential	Taxable Total:	107,800	262,300	0	370,100
623725	0714385 30 10MR SE-12-20-3-5 4,020 Sq. Feet 530 Country Meadows Way N.W.				Municipal Reserve Lot M Municipal				
	NR LAND	E	28	Municipal Reserve	Exempt Total:	59,100	0	0	59,100
623730	0412056 28 1 SE-12-20-3-5 5,373 Sq. Feet 502 COUNTRY MEADOWS STREET				COUNTRY MEADOWS I Individual				
	R LAND & IMPROVEMENTS	T	2	Residential	Taxable Total:	122,700	184,900	0	307,600
623740	0412056 28 2 SE-12-20-3-5 4,679 Sq. Feet 504 COUNTRY MEADOWS STREET				COUNTRY MEADOWS I Individual				
	R LAND & IMPROVEMENTS	T	2	Residential	Taxable Total:	111,700	230,300	0	342,000
623750	0412056 28 3 SE-12-20-3-5 4,679 Sq. Feet 506 COUNTRY MEADOWS STREET				COUNTRY MEADOWS I Individual				
	R LAND & IMPROVEMENTS	T	2	Residential	Taxable Total:	111,700	255,600	0	367,300
623760	0412056 28 4 SE-12-20-3-5 4,679 Sq. Feet 508 COUNTRY MEADOWS STREET				COUNTRY MEADOWS I Individual				
	R LAND & IMPROVEMENTS	T	2	Residential	Taxable Total:	111,700	236,800	0	348,500
623770	0412056 28 5 SE-12-20-3-5 4,679 Sq. Feet 510 COUNTRY MEADOWS STREET				COUNTRY MEADOWS I Individual				
	R LAND & IMPROVEMENTS	T	2	Residential	Taxable Total:	111,700	258,100	0	369,800



## 2022 Assessment Roll for 2023 Taxation

Assessment Year: 2022  
Tax Year: 2023

Roll	Legal Address					Land	Impr.	Other	Total
623780	0412056 28 6 SE-12-20-3-5 4,679 Sq. Feet 512 COUNTRY MEADOWS STREET					COUNTRY MEADOWS I Individual			
	R LAND & IMPROVEMENTS	T	2	Residential	Taxable Total:	111,700	232,400	0	344,100
623790	0412056 28 7 SE-12-20-3-5 4,679 Sq. Feet 514 COUNTRY MEADOWS STREET					COUNTRY MEADOWS I Individual			
	R LAND & IMPROVEMENTS	T	2	Residential	Taxable Total:	111,700	282,700	0	394,400
623800	0412056 28 8 SE-12-20-3-5 4,679 Sq. Feet 516 COUNTRY MEADOWS STREET					COUNTRY MEADOWS I Individual			
	R LAND & IMPROVEMENTS	T	2	Residential	Taxable Total:	111,700	278,300	0	390,000
623810	0412056 28 9 SE-12-20-3-5 4,882 Sq. Feet 518 COUNTRY MEADOWS STREET					COUNTRY MEADOWS I Individual			
	R LAND & IMPROVEMENTS	T	2	Residential	Taxable Total:	114,900	235,500	0	350,400
623820	0412056 28 10 SE-12-20-3-5 4,762 Sq. Feet 520 COUNTRY MEADOWS STREET					COUNTRY MEADOWS I Individual			
	R LAND & IMPROVEMENTS	T	2	Residential	Taxable Total:	113,000	241,700	0	354,700
623830	1113431 32 40MR SE-12-20-3-5 13,504 Sq. Feet 522 COUNTRY MEADOWS STREET					COUNTRY MEADOWS (MUNICIPAL RESERVE) M Municipal			
	NR LAND	E	28	Municipal Reserve	Exempt Total:	145,700	0	0	145,700
623840	0412056 31 1 SE-12-20-3-5 2.99 Acres 405 Dunham Lane N.W.					I Individual			
	NR LAND & IMPROVEMENTS	E	22	Religious	Exempt Total:	284,100	2,306,900	0	2,591,000
623850	1113431 32 1 SE-12-20-3-5 4,612 Sq. Feet 401 Edward Avenue N.W.					Country Meadows I Individual			
	R LAND & IMPROVEMENTS	T	2	Residential	Taxable Total:	120,700	285,700	0	406,400
623860	1113431 32 2 SE-12-20-3-5 4,662 Sq. Feet 403 Edward Avenue N.W.					Country Meadows I Individual			
	R LAND & IMPROVEMENTS	T	2	Residential	Taxable Total:	121,600	252,800	0	374,400
623870	1113431 32 3 SE-12-20-3-5 4,662 Sq. Feet 405 Edward Avenue N.W.					Country Meadows I Individual			
	R LAND & IMPROVEMENTS	T	2	Residential	Taxable Total:	121,600	292,500	0	414,100
623880	1113431 32 4 SE-12-20-3-5 4,662 Sq. Feet 407 Edward Avenue N.W.					Country Meadows I Individual			
	R LAND & IMPROVEMENTS	T	2	Residential	Taxable Total:	121,600	263,600	0	385,200





## 2022 Assessment Roll for 2023 Taxation

Assessment Year: 2022  
Tax Year: 2023

Roll	Legal Address					Land	Impr.	Other	Total
623890	1113431 32 39 SE-12-20-3-5 5,017 Sq. Feet 601 Country Meadows Close N.W.				Country Meadows I Individual				
	R LAND & IMPROVEMENTS	T	2	Residential	Taxable Total:	122,400	343,100	0	465,500
623900	1113431 32 38 SE-12-20-3-5 4,458 Sq. Feet 603 Country Meadows Close N.W.				Country Meadows I Individual				
	R LAND & IMPROVEMENTS	T	2	Residential	Taxable Total:	113,100	288,000	0	401,100
623910	1113431 32 37 SE-12-20-3-5 4,458 Sq. Feet 605 Country Meadows Close N.W.				Country Meadows I Individual				
	R LAND & IMPROVEMENTS	T	2	Residential	Taxable Total:	113,100	287,900	0	401,000
623920	1113431 32 36 SE-12-20-3-5 4,458 Sq. Feet 607 Country Meadows Close N.W.				Country Meadows I Individual				
	R LAND & IMPROVEMENTS	T	2	Residential	Taxable Total:	113,100	298,200	0	411,300
623930	1413063 32 35 SE-12-20-3-5 4,458 Sq. Feet 609 Country Meadows Close N.W.				Country Meadows Phase 4-2 I Individual				
	R LAND & IMPROVEMENTS	T	2	Residential	Taxable Total:	113,100	272,300	0	385,400
623940	1413063 32 34 SE-12-20-3-5 4,458 Sq. Feet 611 Country Meadows Close N.W.				Country Meadows Phase 4-2 I Individual				
	R LAND & IMPROVEMENTS	T	2	Residential	Taxable Total:	113,100	228,600	0	341,700
623950	1413063 32 33 SE-12-20-3-5 4,458 Sq. Feet 613 Country Meadows Close N.W.				Country Meadows Phase 4-2 I Individual				
	R LAND & IMPROVEMENTS	T	2	Residential	Taxable Total:	113,100	268,600	0	381,700
623960	1413063 32 32 SE-12-20-3-5 4,458 Sq. Feet 615 Country Meadows Close N.W.				Country Meadows Phase 4-2 I Individual				
	R LAND & IMPROVEMENTS	T	2	Residential	Taxable Total:	113,100	264,200	0	377,300
623970	1413063 32 31 SE-12-20-3-5 4,440 Sq. Feet 617 Country Meadows Close N.W.				Country Meadows Phase 4-2 I Individual				
	R LAND & IMPROVEMENTS	T	2	Residential	Taxable Total:	112,800	271,700	0	384,500
623980	1413063 32 30 SE-12-20-3-5 4,538 Sq. Feet 619 Country Meadows Close N.W.				Country Meadows Phase 4-2 I Individual				
	R LAND & IMPROVEMENTS	T	2	Residential	Taxable Total:	114,500	249,800	0	364,300
623990	1113431 32 29MR SE-12-20-3-5 13,939 Sq. Feet 623 Country Meadows Close N.W.				Country Meadows M Municipal				
	NR LAND	E	28	Municipal Reserve	Exempt Total:	146,400	0	0	146,400



## 2022 Assessment Roll for 2023 Taxation

Assessment Year: 2022  
Tax Year: 2023

Roll	Legal Address					Land	Impr.	Other	Total
624000	1113431 33 1 SE-12-20-3-5 5,560 Sq. Feet 602 Country Meadows Close N.W.				Country Meadows I Individual				
	R LAND & IMPROVEMENTS	T	2	Residential	Taxable Total:	131,400	239,800	0	371,200
624010	1113431 33 2 SE-12-20-3-5 4,660 Sq. Feet 604 Country Meadows Close N.W.				Country Meadows I Individual				
	R LAND & IMPROVEMENTS	T	2	Residential	Taxable Total:	116,500	281,100	0	397,600
624020	1113431 33 3 SE-12-20-3-5 4,660 Sq. Feet 606 Country Meadows Close N.W.				Country Meadows I Individual				
	R LAND & IMPROVEMENTS	T	2	Residential	Taxable Total:	116,500	329,300	0	445,800
624030	1113431 33 4 SE-12-20-3-5 4,662 Sq. Feet 608 Country Meadows Close N.W.				Country Meadows I Individual				
	R LAND & IMPROVEMENTS	T	2	Residential	Taxable Total:	116,500	255,300	0	371,800
624040	1113431 33 18 SE-12-20-3-5 5,560 Sq. Feet 654 Country Meadows Close N.W.				Country Meadows I Individual				
	R LAND & IMPROVEMENTS	T	2	Residential	Taxable Total:	131,400	288,600	0	420,000
624050	1113431 33 17 SE-12-20-3-5 4,662 Sq. Feet 652 Country Meadows Close N.W.				Country Meadows I Individual				
	R LAND & IMPROVEMENTS	T	2	Residential	Taxable Total:	116,500	263,200	0	379,700
624060	1113431 33 16 SE-12-20-3-5 4,662 Sq. Feet 650 Country Meadows Close N.W.				Country Meadows I Individual				
	R LAND & IMPROVEMENTS	T	2	Residential	Taxable Total:	116,500	260,100	0	376,600
624070	1113431 33 15 SE-12-20-3-5 4,662 Sq. Feet 648 Country Meadows Close N.W.				Country Meadows I Individual				
	R LAND & IMPROVEMENTS	T	2	Residential	Taxable Total:	116,500	253,000	0	369,500
624080	1413063 33 5 SE-12-20-3-5 4,662 Sq. Feet 610 Country Meadows Close N.W.				Counrty Meadows Phase 4-2 I Individual				
	R LAND & IMPROVEMENTS	T	2	Residential	Taxable Total:	116,500	237,200	0	353,700
624090	1413063 33 6 SE-12-20-3-5 4,662 Sq. Feet 612 Country Meadows Close N.W.				Country Meadows Phase 4-2 I Individual				
	R LAND & IMPROVEMENTS	T	2	Residential	Taxable Total:	116,500	237,200	0	353,700
624100	1413063 33 7 SE-12-20-3-5 4,662 Sq. Feet 614 Country Meadows Close N.W.				Country Meadows Phase 4-2 I Individual				
	R LAND & IMPROVEMENTS	T	2	Residential	Taxable Total:	116,500	268,500	0	385,000



## 2022 Assessment Roll for 2023 Taxation

Assessment Year: 2022  
Tax Year: 2023

Roll	Legal Address					Land	Impr.	Other	Total
624110	1413063 33 8 SE-12-20-3-5 4,662 Sq. Feet 616 Country Meadows Close N.W.					Country Meadows Phase 4-2 I Individual			
	R LAND & IMPROVEMENTS	T	2	Residential	Taxable Total:	121,600	280,400	0	402,000
624120	1413063 33 9 SE-12-20-3-5 5,560 Sq. Feet 618 Country Meadows Close N.W.					Country Meadows Phase 4-2 I Individual			
	R LAND & IMPROVEMENTS	T	2	Residential	Taxable Total:	131,400	273,300	0	404,700
624130	1612123 32 13 SE-12-20-3-5 4,441 Sq. Feet 651 Country Meadows Close NW					Country Meadows I Individual			
	R LAND & IMPROVEMENTS	T	2	Residential	Taxable Total:	122,700	262,100	0	384,800
624140	1612123 32 12 SE-12-20-3-5 4,648 Sq. Feet 653 Country Meadows Close NW					Country Meadows I Individual			
	R LAND & IMPROVEMENTS	T	2	Residential	Taxable Total:	126,400	353,100	0	479,500
624150	1612123 32 11 SE-12-20-3-5 5,059 Sq. Feet 655 Country Meadows Close NW					Country Meadows I Individual			
	R LAND & IMPROVEMENTS	T	2	Residential	Taxable Total:	133,800	265,500	0	399,300
624400	1612123 32 5 SE-12-20-3-5 4,657 Sq. Feet 409 Edward Avenue NW					Country Meadows Phase 4 I Individual			
	R LAND & IMPROVEMENTS	T	2	Residential	Taxable Total:	121,500	292,100	0	413,600
624410	1612123 32 6 SE-12-20-3-5 4,632 Sq. Feet 411 Edward Ave NW					Country Meadows Phase 4 I Individual			
	R LAND & IMPROVEMENTS	T	2	Residential	Taxable Total:	121,100	311,500	0	432,600
624420	1612123 32 7 SE-12-20-3-5 4,380 Sq. Feet 413 Edward Ave NW					Country Meadows Phase 4 I Individual			
	R LAND & IMPROVEMENTS	T	2	Residential	Taxable Total:	116,500	275,000	0	391,500
624430	1612123 32 8 SE-12-20-3-5 5,253 Sq. Feet 415 Edward Ave NW					I Individual			
	R LAND & IMPROVEMENTS	T	2	Residential	Taxable Total:	131,800	255,500	0	387,300
624440	1612123 32 9 SE-12-20-3-5 6,954 Sq. Feet 417 Edward AVE NW					Country Meadows Phase 4 I Individual			
	R LAND & IMPROVEMENTS	T	2	Residential	Taxable Total:	156,400	422,800	0	579,200
624450	1612123 32 10 SE-12-20-3-5 4,393 Sq. Feet 419 Edward Ave NW					Country Meadows Phase 4 I Individual			
	R LAND & IMPROVEMENTS	T	2	Residential	Taxable Total:	121,800	303,600	0	425,400



## 2022 Assessment Roll for 2023 Taxation

Assessment Year: 2022  
Tax Year: 2023

Roll	Legal Address					Land	Impr.	Other	Total
690010	3603FD C E98' SE-12-20-3-5 5,100 Sq. Feet 101 WINDSOR AVE. N.W.				I Individual				
	R LAND & IMPROVEMENTS	T	2	Residential	Taxable Total:	90,500	112,500	0	203,000
690020	3603FD C SE-12-20-3-5 7,250 Sq. Feet 103 WINDSOR AVE. N.W.				I Individual				
	R LAND & IMPROVEMENTS	T	2	Residential	Taxable Total:	107,400	260,900	0	368,300
690030	3603FD C W130' SE-12-20-3-5 6,810 Sq. Feet 105 WINDSOR AVE. N.W.				I Individual				
	R LAND & IMPROVEMENTS	T	2	Residential	Taxable Total:	105,600	111,000	0	216,600
693020	1611506 33 14 SE-12-20-3-5 4,659 Sq. Feet 646 Country Meadows CL NW				Country Meadows Phase 4 I Individual				
	R LAND & IMPROVEMENTS	T	2	Residential	Taxable Total:	116,500	298,100	0	414,600
693030	1611506 33 13 SE-12-20-3-5 4,656 Sq. Feet 644 Country Meadows CL NW				Country Meadows Phase 4 I Individual				
	R LAND & IMPROVEMENTS	T	2	Residential	Taxable Total:	116,400	319,100	0	435,500
693040	1611506 33 12 SE-12-20-3-5 4,658 Sq. Feet 642 Country Meadows CL NW				Country Meadows Phase 4 I Individual				
	R LAND & IMPROVEMENTS	T	2	Residential	Taxable Total:	116,400	332,000	0	448,400
693050	1611506 33 11 SE-12-20-3-5 4,658 Sq. Feet 640 Country Meadows CL NW				Country Meadows Phase 4 I Individual				
	R LAND & IMPROVEMENTS	T	2	Residential	Taxable Total:	121,500	316,900	0	438,400
693060	1611506 33 10 SE-12-20-3-5 5,556 Sq. Feet 638 Country Meadows CL NW				Country Meadows Phase 4 I Individual				
	R LAND & IMPROVEMENTS	T	2	Residential	Taxable Total:	137,000	384,300	0	521,300
693070	1611506 32 14 SE-12-20-3-5 4,632 Sq. Feet 649 Country Meadows CL NW				Country Meadows Phase 4 I Individual				
	R LAND & IMPROVEMENTS	T	2	Residential	Taxable Total:	126,100	263,500	0	389,600
693080	1611506 32 15 SE-12-20-3-5 4,632 Sq. Feet 647 Country Meadows CL NW				Country Meadows Phase 4 I Individual				
	R LAND & IMPROVEMENTS	T	2	Residential	Taxable Total:	126,100	368,800	0	494,900
693090	1611506 32 16 SE-12-20-3-5 4,429 Sq. Feet 645 Country Meadows CL NW				Country Meadows Phase 4 I Individual				
	R LAND & IMPROVEMENTS	T	2	Residential	Taxable Total:	122,400	332,500	0	454,900



## 2022 Assessment Roll for 2023 Taxation

Assessment Year: 2022  
Tax Year: 2023

Roll	Legal Address					Land	Impr.	Other	Total
694000	1612096 32 1 SE-12-20-3-5 2.64 Acres 305 DUNHAM LANE NW				I Individual				
	NR LAND	E	29	Non Profit	Exempt Total:	284,000	0	0	284,000
694010	1611506 32 17 SE-12-20-3-5 4,625 Sq. Feet 643 Country Meadows CL NW				I Individual				
	R LAND & IMPROVEMENTS	T	2	Residential	Taxable Total:	126,000	291,700	0	417,700
694020	1611506 32 18 SE-12-20-3-5 4,622 Sq. Feet 641 Country Meadows Close NW				Country Meadows Phase 4 I Individual				
	R LAND & IMPROVEMENTS	T	2	Residential	Taxable Total:	125,900	306,900	0	432,800
694030	1611506 32 19 SE-12-20-3-5 4,437 Sq. Feet 639 Country Meadows CL NW				Country Meadows Phase 4 I Individual				
	R LAND & IMPROVEMENTS	T	2	Residential	Taxable Total:	122,600	355,900	0	478,500
694040	1512671 32 20 SE-12-20-3-5 4,413 Sq. Feet 637 Country Meadows Close NW				Country Meadows Phase 4-3 I Individual				
	R LAND & IMPROVEMENTS	T	2	Residential	Taxable Total:	122,200	284,300	0	406,500
694060	1512671 32 21 SE-12-20-3-5 6,889 Sq. Feet 635 Country Meadows Close NW				Country Meadows Phase 4-3 I Individual				
	R LAND & IMPROVEMENTS	T	2	Residential	Taxable Total:	156,000	387,700	0	543,700
694070	1512671 32 22 SE-12-20-3-5 4,628 Sq. Feet 633 Country Meadows Close NW				Country Meadows Phase 4-3 I Individual				
	R LAND & IMPROVEMENTS	T	2	Residential	Taxable Total:	126,000	247,400	0	373,400
694080	1512671 32 23 SE-12-20-3-5 4,413 Sq. Feet 631 Country Meadows Close NW				Country Meadows Phase 4-3 I Individual				
	R LAND & IMPROVEMENTS	T	2	Residential	Taxable Total:	122,200	263,400	0	385,600
694090	1512671 32 24 SE-12-20-3-5 4,628 Sq. Feet 629 Country Meadows Close NW				Country Meadows Phase 4-3 I Individual				
	R LAND & IMPROVEMENTS	T	2	Residential	Taxable Total:	126,000	260,000	0	386,000
694100	1512671 32 25 SE-12-20-3-5 4,628 Sq. Feet 627 Country Meadows Close NW				Country Meadows Phase 4-3 I Individual				
	R LAND & IMPROVEMENTS	T	2	Residential	Taxable Total:	126,000	303,900	0	429,900
694110	1512671 32 26 SE-12-20-3-5 4,628 Sq. Feet 625 Country Meadows Close NW				Country Meadows Phase 4-3 I Individual				
	R LAND & IMPROVEMENTS	T	2	Residential	Taxable Total:	126,000	278,000	0	404,000



## 2022 Assessment Roll for 2023 Taxation

Assessment Year: 2022  
Tax Year: 2023

Roll	Legal Address	Land	Impr.	Other	Total
694120	1512671 32 27 SE-12-20-3-5 4,628 Sq. Feet 623 Country Meadows Close NW	Country Meadows Phase 4-3 I Individual			
	R LAND & IMPROVEMENTS T 2 Residential	Taxable Total:	126,000	378,900	0
694130	1512671 32 28 SE-12-20-3-5 4,198 Sq. Feet 621 Country Meadows Close NW	Country Meadows Phase 4-3 I Individual			504,900
	R LAND & IMPROVEMENTS T 2 Residential	Taxable Total:	116,000	251,800	0
695010	2211064 34 1 SE-12-20-3-5 6,300 Sq. Feet 2 Country Meadows Cove NW	Country Meadows Phase 5 C Corporation			367,800
	R LAND T 1 Residential Vacant	Taxable Total:	152,500	0	0
695020	2211064 34 2 SE-12-20-3-5 5,276 Sq. Feet 4 Country Meadows Cove NW	Country Meadows Phase 5 C Corporation			152,500
	R LAND T 1 Residential Vacant	Taxable Total:	137,700	0	0
695030	2211064 34 3 SE-12-20-3-5 5,046 Sq. Feet 6 Country Meadows Cove NW	Country Meadows Phase 5 C Corporation			137,700
	R LAND T 1 Residential Vacant	Taxable Total:	133,600	0	0
695040	2211064 34 4 SE-12-20-3-5 4,989 Sq. Feet 8 Country Meadows Cove NW	Country Meadows Phase 5 C Corporation			133,600
	R LAND T 1 Residential Vacant	Taxable Total:	132,500	0	0
695050	2211064 34 5 SE-12-20-3-5 8,604 Sq. Feet 10 Country Meadows Cove NW	Country Meadows Phase 5 C Corporation			132,500
	R LAND T 1 Residential Vacant	Taxable Total:	166,200	0	0
695060	2211064 34 6 SE-12-20-3-5 7,193 Sq. Feet 12 Country Meadows Cove NW	Country Meadows Phase 5 C Corporation			166,200
	R LAND T 1 Residential Vacant	Taxable Total:	157,800	0	0
695070	2211064 34 7 SE-12-20-3-5 9,644 Sq. Feet 14 Country Meadows Cove NW	Country Meadows Phase 5 C Corporation			157,800
	R LAND T 1 Residential Vacant	Taxable Total:	172,400	0	0
695080	2211064 34 8 SE-12-20-3-5 5,638 Sq. Feet 16 Country Meadows Cove NW	Country Meadows Phase 5 C Corporation			172,400
	R LAND T 1 Residential Vacant	Taxable Total:	144,200	0	0
695090	2211064 34 9 SE-12-20-3-5 5,875 Sq. Feet 18 Country Meadows Cove NW	Country Meadows Phase 5 C Corporation			144,200
	R LAND T 1 Residential Vacant	Taxable Total:	148,500	0	0
					148,500



## 2022 Assessment Roll for 2023 Taxation

Assessment Year: 2022  
Tax Year: 2023

Roll	Legal Address	Land	Impr.	Other	Total
695100	2211064 34 10 SE-12-20-3-5 5,272 Sq. Feet 20 Country Meadows Cove NW	Country Meadows Phase 5 C Corporation			
	R LAND T 1 Residential Vacant	Taxable Total: 137,600	0	0	137,600
695110	2211064 34 11 SE-12-20-3-5 5,264 Sq. Feet 22 Country Meadows Cove NW	Country Meadows Phase 5 C Corporation			
	R LAND T 1 Residential Vacant	Taxable Total: 137,500	0	0	137,500
695120	2211064 34 12MR SE-12-20-3-5 871 Sq. Feet 24 Country Meadows Close NW	Country Meadows Phase 5 M Municipal			
	NR LAND E 28 Municipal Reserve	Exempt Total: 18,700	0	0	18,700
695130	2211064 34 13MR SE-12-20-3-5 871 Sq. Feet 26 Counrty Meadows Close NW	Country Meadows Phase 5 M Municipal			
	NR LAND E 28 Municipal Reserve	Exempt Total: 18,700	0	0	18,700
698000	SE-12-20-3-5 3.78 Acres 415 ROYAL AVE. N.W.	WEST END OF ROYAL AVENUE N.W. I Individual			
	R LAND & IMPROVEMENTS T 2 Residential	Taxable Total: 415,800	432,800	0	848,600
699000	9210468 24 1 SE-12-20-3-5 11,500 Sq. Feet 302 ROYAL AVE. N.W.	I Individual			
	R LAND & IMPROVEMENTS T 2 Residential	Taxable Total: 133,300	139,800	0	273,100
699500	9210468 24 2 SE-12-20-3-5 43,124 Sq. Feet 402 ROYAL AVE. N.W.	I Individual			
	R LAND T 1 Residential Vacant	Taxable Total: 143,500	0	0	143,500
699510	9311984 24 3 SE-12-20-3-5 6,903 Sq. Feet 304 ROYAL AVE. N.W.	I Individual			
	R LAND & IMPROVEMENTS T 2 Residential	Taxable Total: 125,000	275,900	0	400,900
699520	9311984 24 4 SE-12-20-3-5 6,903 Sq. Feet 306 ROYAL AVE. N.W.	I Individual			
	R LAND & IMPROVEMENTS T 2 Residential	Taxable Total: 125,000	208,100	0	333,100
699530	9311984 24 5 SE-12-20-3-5 6,903 Sq. Feet 308 ROYAL AVE. N.W.	I Individual			
	R LAND & IMPROVEMENTS T 2 Residential	Taxable Total: 128,500	278,300	0	406,800
699540	9311984 24 6 SE-12-20-3-5 6,903 Sq. Feet 310 ROYAL AVE. N.W.	I Individual			
	R LAND & IMPROVEMENTS T 2 Residential	Taxable Total: 122,600	212,500	0	335,100



# 2022 Assessment Roll for 2023 Taxation

Assessment Year: 2022  
Tax Year: 2023

Roll	Legal Address					Land	Impr.	Other	Total
699550	9311984 24 7 SE-12-20-3-5 7,722 Sq. Feet 312 ROYAL AVE. N.W.				I Individual				
	R LAND & IMPROVEMENTS	T	2	Residential	Taxable Total:	132,600	183,100	0	315,700
699560	9311984 24 8 SE-12-20-3-5 7,340 Sq. Feet 314 ROYAL AVE. N.W.				I Individual				
	R LAND & IMPROVEMENTS	T	2	Residential	Taxable Total:	130,700	232,100	0	362,800
699570	9311984 24 9 SE-12-20-3-5 6,518 Sq. Feet 316 ROYAL AVE. N.W.				I Individual				
	R LAND & IMPROVEMENTS	T	2	Residential	Taxable Total:	126,600	209,500	0	336,100
699580	9311984 24 10 SE-12-20-3-5 5,590 Sq. Feet 318 ROYAL AVE. N.W.				I Individual				
	R LAND & IMPROVEMENTS	T	2	Residential	Taxable Total:	117,500	204,300	0	321,800
699590	9311984 24 11 SE-12-20-3-5 6,005 Sq. Feet 320 ROYAL AVE. N.W.				I Individual				
	R LAND & IMPROVEMENTS	T	2	Residential	Taxable Total:	124,000	272,700	0	396,700
699600	9311984 24 12 SE-12-20-3-5 6,652 Sq. Feet 322 ROYAL AVE. N.W.				I Individual				
	R LAND & IMPROVEMENTS	T	2	Residential	Taxable Total:	127,200	192,200	0	319,400
699610	9311984 24 13 SE-12-20-3-5 5,819 Sq. Feet 324 ROYAL AVE. N.W.				I Individual				
	R LAND & IMPROVEMENTS	T	2	Residential	Taxable Total:	121,100	273,500	0	394,600
699620	9311984 24 14ER SE-12-20-3-5 5,227 Sq. Feet 326 ROYAL AVE. N.W.				M Municipal				
	NR LAND	E	28	Municipal Reserve	Exempt Total:	101,600	0	0	101,600
699630	9311984 24 15MR SE-12-20-3-5 6,534 Sq. Feet 328 ROYAL AVE. N.W.				M Municipal				
	NR LAND	E	28	Municipal Reserve	Exempt Total:	115,100	0	0	115,100
699640	9311984 24 16ER SE-12-20-3-5 4,791 Sq. Feet 330 ROYAL AVE. N.W.				M Municipal				
	NR LAND	E	28	Municipal Reserve	Exempt Total:	95,300	0	0	95,300
699650	9311984 24 17MR SE-12-20-3-5 7,405 Sq. Feet 332 ROYAL AVE. N.W.				M Municipal				
	NR LAND	E	28	Municipal Reserve	Exempt Total:	119,100	0	0	119,100





# 2022 Assessment Roll for 2023 Taxation

Assessment Year: 2022  
Tax Year: 2023

Roll	Legal Address					Land	Impr.	Other	Total
700000	954GV 7 SW-7-20-2-5 7.72 Acres 207 MAIN ST. N.E.					LIBRARY & RECREATION FACILITIES M Municipal			
	NR LAND & IMPROVEMENTS	E	10	Municipal Public Lands-Exempt		0	1,012,800	0	1,012,800
	NR	E	31	Library		849,500	2,284,200	0	3,133,700
					Exempt Total:	849,500	3,297,000	0	4,146,500
701000	5287HO B PARCEL SW-7-20-2-5 18.90 Acres 201 Seclusion Valley Drive N.E.					I Individual			
	R LAND	T	1	Residential Vacant	Taxable Total:	320,600	0	0	320,600
701020	0715826 1 1 SW-7-20-2-5 2.57 Acres 207 Seclusion Valley Drive N.W.					Mel Chorney Residence I Individual			
	R LAND & IMPROVEMENTS	T	2	Residential	Taxable Total:	252,900	233,700	0	486,600
701030	0815098 1 1 SW-7-20-2-5 12,282 Sq. Feet 300 Herron Point NE					Seclusion Valley Estates I Individual			
	R LAND & IMPROVEMENTS	T	2	Residential	Taxable Total:	172,300	315,900	0	488,200
701040	9910377 4MR SW-7-20-2-5 4.52 Acres 205 Seclusion Valley Drive NE					M Municipal			
	NR LAND	E	28	Municipal Reserve	Exempt Total:	355,000	0	0	355,000
701045	0815098 1 2 SW-7-20-2-5 10,796 Sq. Feet 302 Herron Point NE					Seclusion Valley Estates I Individual			
	R LAND & IMPROVEMENTS	T	2	Residential	Taxable Total:	169,200	424,100	0	593,300
701050	0815098 1 3 SW-7-20-2-5 8,456 Sq. Feet 304 Herron Point NE					Seclusion Valley Estates I Individual			
	R LAND & IMPROVEMENTS	T	2	Residential	Taxable Total:	158,700	299,600	0	458,300
701055	0815098 1 4 SW-7-20-2-5 11,253 Sq. Feet 306 Herron Point NE					Seclusion Valley Estates I Individual			
	R LAND & IMPROVEMENTS	T	2	Residential	Taxable Total:	177,300	353,000	0	530,300
701060	0815098 1 5 SW-7-20-2-5 16,603 Sq. Feet 308 Herron Point NE					Seclusion Valley Estates I Individual			
	R LAND & IMPROVEMENTS	T	2	Residential	Taxable Total:	181,200	404,500	0	585,700
701065	0815098 1 6 SW-7-20-2-5 13,930 Sq. Feet 307 Herron Point NE					Seclusion Valley Estates I Individual			
	R LAND & IMPROVEMENTS	T	2	Residential	Taxable Total:	190,300	363,900	0	554,200



## 2022 Assessment Roll for 2023 Taxation

Assessment Year: 2022  
Tax Year: 2023

Roll	Legal Address					Land	Impr.	Other	Total
701070	0815098 1 7 SW-7-20-2-5 10,796 Sq. Feet 305 Herron Point NE					Seclusion Valley Estates I Individual			
	R LAND & IMPROVEMENTS	T	2	Residential	Taxable Total:	169,200	372,800	0	542,000
701075	0815098 1 8 SW-7-20-2-5 8,740 Sq. Feet 303 Herron Point NE					Seclusion Valley Estates I Individual			
	R LAND & IMPROVEMENTS	T	2	Residential	Taxable Total:	160,300	332,400	0	492,700
701080	0815098 1 9 SW-7-20-2-5 9,757 Sq. Feet 301 Herron Point NE					Seclusion Valley Estates I Individual			
	R LAND & IMPROVEMENTS	T	2	Residential	Taxable Total:	166,100	373,900	0	540,000
701085	0815098 1 10 SW-7-20-2-5 8,855 Sq. Feet 309 Seclusion Valley Drive NE					Seclusion Valley Estates I Individual			
	R LAND & IMPROVEMENTS	T	2	Residential	Taxable Total:	161,000	383,300	0	544,300
701090	0815098 1 11 SW-7-20-2-5 9,176 Sq. Feet 311 Seclusion Valley Drive NE					Seclusion Valley Estates I Individual			
	R LAND & IMPROVEMENTS	T	2	Residential	Taxable Total:	162,800	426,500	0	589,300
701095	0815098 1 12 SW-7-20-2-5 9,176 Sq. Feet 313 Seclusion Valley Drive NE					Seclusion Valley Estates I Individual			
	R LAND & IMPROVEMENTS	T	2	Residential	Taxable Total:	162,800	330,800	0	493,600
701100	0815098 1 13 SW-7-20-2-5 9,176 Sq. Feet 401 Seclusion Valley Drive NE					Seclusion Valley Drive NE I Individual			
	R LAND & IMPROVEMENTS	T	2	Residential	Taxable Total:	162,800	373,400	0	536,200
701105	0815098 1 14 SW-7-20-2-5 9,176 Sq. Feet 403 Seclusion Valley Drive NE					Seclusion Valley Estates I Individual			
	R LAND & IMPROVEMENTS	T	2	Residential	Taxable Total:	162,800	342,300	0	505,100
701110	0815098 1 15 SW-7-20-2-5 10,942 Sq. Feet 405 Seclusion Valley Drive NE					Seclusion Valley Estates I Individual			
	R LAND & IMPROVEMENTS	T	2	Residential	Taxable Total:	169,500	574,800	0	744,300
701115	0815098 1 16PUL SW-7-20-2-5 15,600 Sq. Feet 407 Seclusion Valley Drive NE					Seclusion Valley Estates M Municipal			
	NR LAND	E	28	Municipal Reserve	Exempt Total:	179,100	0	0	179,100
701120	0815098 1 17 SW-7-20-2-5 8,388 Sq. Feet 410 Blakeman Point NE					Seclusion Valley Estates I Individual			
	R LAND & IMPROVEMENTS	T	2	Residential	Taxable Total:	158,300	357,400	0	515,700



# 2022 Assessment Roll for 2023 Taxation

Assessment Year: 2022  
Tax Year: 2023

Roll	Legal Address					Land	Impr.	Other	Total
701125	0815098 1 18 SW-7-20-2-5 412 Blakeman Point NE	8,590 Sq. Feet				Seclusion Valley Estates I Individual			
	R LAND & IMPROVEMENTS		T	2	Residential	Taxable Total:	166,100	385,300	0
701130	0815098 1 19 SW-7-20-2-5 414 Blakeman Point NE	7,712 Sq. Feet				Seclusion Valley Estates I Individual			551,400
	R LAND & IMPROVEMENTS		T	2	Residential	Taxable Total:	160,900	479,700	0
701135	0815098 1 20 SW-7-20-2-5 416 Blakeman Point NE	12,562 Sq. Feet				Seclusion Valley Estates I Individual			640,600
	R LAND & IMPROVEMENTS		T	2	Residential	Taxable Total:	187,300	469,900	0
701140	0815098 1 21 SW-7-20-2-5 418 Blakeman Point NE	17,609 Sq. Feet				Seclusion Valley Estates I Individual			657,200
	R LAND & IMPROVEMENTS		T	2	Residential	Taxable Total:	213,800	434,300	0
701145	0815098 1 22 SW-7-20-2-5 420 Blakeman Point NE	14,491 Sq. Feet				Seclusion Valley Estates I Individual			648,100
	R LAND & IMPROVEMENTS		T	2	Residential	Taxable Total:	199,000	615,200	0
701150	0815098 1 23 SW-7-20-2-5 421 Blakeman Point NE	13,185 Sq. Feet				Seclusion Valley Estates I Individual			814,200
	R LAND & IMPROVEMENTS		T	2	Residential	Taxable Total:	195,900	598,600	0
701155	0815098 1 24 SW-7-20-2-5 423 Blakeman Point NE	17,607 Sq. Feet				Seclusion Valley Estates I Individual			794,500
	R LAND & IMPROVEMENTS		T	2	Residential	Taxable Total:	198,600	348,200	0
701160	0815098 1 25 SW-7-20-2-5 425 Blakeman Point NE	10,024 Sq. Feet				Seclusion Valley Estates I Individual			546,800
	R LAND & IMPROVEMENTS		T	2	Residential	Taxable Total:	181,600	471,800	0
701165	0815098 1 26 SW-7-20-2-5 427 Blakeman Point NE	9,517 Sq. Feet				Seclusion Valley Estates I Individual			653,400
	R LAND & IMPROVEMENTS		T	2	Residential	Taxable Total:	178,500	476,600	0
701170	0815098 1 27 SW-7-20-2-5 429 Blakeman Point NE	9,003 Sq. Feet				Seclusion Valley Estates I Individual			655,100
	R LAND & IMPROVEMENTS		T	2	Residential	Taxable Total:	168,600	336,800	0
701175	0815098 1 28 SW-7-20-2-5 431 Seclusion Valley Drive NE	16,417 Sq. Feet				Seclusion Valley Estates I Individual			505,400
	R LAND & IMPROVEMENTS		T	2	Residential	Taxable Total:	180,800	419,700	0
									600,500



## 2022 Assessment Roll for 2023 Taxation

Assessment Year: 2022  
Tax Year: 2023

Roll	Legal Address					Land	Impr.	Other	Total
701180	0815098 1 29 SW-7-20-2-5 433 Seclusion Valley Drive NE	11,514 Sq. Feet				Seclusion Valley Estates I Individual			
	R LAND & IMPROVEMENTS	T	2	Residential	Taxable Total:	170,700	534,500	0	705,200
701185	0815098 1 30 SW-7-20-2-5 435 Seclusion Valley Drive NE	9,301 Sq. Feet				Seclusion Valley Estates I Individual			
	R LAND & IMPROVEMENTS	T	2	Residential	Taxable Total:	163,500	317,400	0	480,900
701190	0815098 1 31 SW-7-20-2-5 437 Seclusion Valley Drive NE	6,273 Sq. Feet				Seclusion Valley Estates I Individual			
	R LAND & IMPROVEMENTS	T	2	Residential	Taxable Total:	146,300	317,900	0	464,200
701195	0815098 1 32 SW-7-20-2-5 439 Seclusion Valley Drive NE	5,522 Sq. Feet				Seclusion Valley Estates I Individual			
	R LAND & IMPROVEMENTS	T	2	Residential	Taxable Total:	136,500	327,900	0	464,400
701200	0815098 1 33 SW-7-20-2-5 441 Seclusion Valley Drive NE	5,522 Sq. Feet				Seclusion Valley Estates I Individual			
	R LAND & IMPROVEMENTS	T	2	Residential	Taxable Total:	136,500	327,800	0	464,300
701205	0815098 1 34 SW-7-20-2-5 443 Seclusion Valley Drive NE	5,941 Sq. Feet				Seclusion Valley Estates I Individual			
	R LAND & IMPROVEMENTS	T	2	Residential	Taxable Total:	143,700	335,900	0	479,600
701210	0815098 1 35 SW-7-20-2-5 445 Seclusion Valley Estates	5,941 Sq. Feet				Seclusion Valley Estates I Individual			
	R LAND & IMPROVEMENTS	T	2	Residential	Taxable Total:	143,700	329,600	0	473,300
701215	0815098 1 36 SW-7-20-2-5 447 Seclusion Valley Drive NE	5,522 Sq. Feet				Seclusion Valley Estates I Individual			
	R LAND & IMPROVEMENTS	T	2	Residential	Taxable Total:	136,500	353,000	0	489,500
701220	0815098 1 37 SW-7-20-2-5 449 Seclusion Valley Drive NE	5,522 Sq. Feet				Seclusion Valley Estates I Individual			
	R LAND & IMPROVEMENTS	T	2	Residential	Taxable Total:	136,500	380,900	0	517,400
701225	0815098 1 38 SW-7-20-2-5 451 Seclusion Valley Drive NE	6,473 Sq. Feet				Seclusion Valley Estates I Individual			
	R LAND & IMPROVEMENTS	T	2	Residential	Taxable Total:	147,400	333,300	0	480,700
701230	0815098 1 39 SW-20-20-2-5 453 Seclusion Valley Drive NE	8,317 Sq. Feet				Seclusion Valley Estates I Individual			
	R LAND & IMPROVEMENTS	T	2	Residential	Taxable Total:	157,900	352,300	0	510,200



## 2022 Assessment Roll for 2023 Taxation

Assessment Year: 2022  
Tax Year: 2023

Roll	Legal Address					Land	Impr.	Other	Total
701235	0815098 1 40 SW-7-20-2-5 454 Seclusion Valley Drive NE	8,549 Sq. Feet				Seclusion Valley Estates I Individual			
	R LAND & IMPROVEMENTS		T	2	Residential	Taxable Total:	159,200	329,600	0
701240	0815098 1 41 SW-7-20-2-5 456 Seclusion Valley Drive NE	6,568 Sq. Feet				Seclusion Valley Estates I Individual			488,800
	R LAND & IMPROVEMENTS		T	2	Residential	Taxable Total:	148,000	399,800	0
701245	0815098 1 42 SW-7-20-2-5 458 Seclusion Valley Drive NE	6,605 Sq. Feet				Seclusion Valley Estates I Individual			547,800
	R LAND & IMPROVEMENTS		T	2	Residential	Taxable Total:	148,200	311,100	0
701250	0815098 1 43 SW-7-20-2-5 460 Seclusion Valley Drive NE	6,605 Sq. Feet				Seclusion Valley Estates I Individual			459,300
	R LAND & IMPROVEMENTS		T	2	Residential	Taxable Total:	148,200	255,100	0
701255	0815098 1 44 SW-7-20-2-5 462 Seclusion Valley Drive NE	6,605 Sq. Feet				Seclusion Valley Estates I Individual			403,300
	R LAND & IMPROVEMENTS		T	2	Residential	Taxable Total:	148,200	299,800	0
701260	0815098 1 45 SW-7-20-2-5 464 Seclusion Valley Drive NE	6,605 Sq. Feet				Seclusion Valley Estates I Individual			448,000
	R LAND & IMPROVEMENTS		T	2	Residential	Taxable Total:	148,200	414,900	0
701265	0815098 1 46 SW-7-20-2-5 466 Seclusion Valley Drive NE	6,605 Sq. Feet				Seclusion Valley Estates I Individual			563,100
	R LAND & IMPROVEMENTS		T	2	Residential	Taxable Total:	148,200	340,800	0
701270	0815098 1 47 SW-7-20-2-5 468 Seclusion Valley Estates NE	6,605 Sq. Feet				Seclusion Valley Estates I Individual			489,000
	R LAND & IMPROVEMENTS		T	2	Residential	Taxable Total:	148,200	290,500	0
701275	0815098 1 48 SW-7-20-2-5 470 Seclusion Valley Drive NE	6,280 Sq. Feet				Seclusion Valley Estates I Individual			438,700
	R LAND & IMPROVEMENTS		T	2	Residential	Taxable Total:	146,300	432,000	0
701280	0815098 1 49 SW-7-20-2-5 472 Seclusion Valley Drive NE	6,605 Sq. Feet				Seclusion Valley Estates I Individual			578,300
	R LAND & IMPROVEMENTS		T	2	Residential	Taxable Total:	148,200	464,300	0
701285	0815098 1 50 SW-7-20-2-5 474 Seclusion Valley Drive NE	6,172 Sq. Feet				Seclusion Valley Estates I Individual			612,500
	R LAND & IMPROVEMENTS		T	2	Residential	Taxable Total:	145,700	436,900	0
									582,600



## 2022 Assessment Roll for 2023 Taxation

Assessment Year: 2022  
Tax Year: 2023

Roll	Legal Address					Land	Impr.	Other	Total
701290	0815098 1 51 SW-7-20-2-5 476 Seclusion Valley Drive NE	5,721 Sq. Feet				Seclusion Valley Estates I Individual			
	R LAND & IMPROVEMENTS		T	2	Residential	Taxable Total:	139,900	395,300	0
701295	0815098 1 52 SW-7-20-2-5 478 Seclusion Valley Drive NE	5,521 Sq. Feet				Seclusion Valley Estates I Individual			535,200
	R LAND & IMPROVEMENTS		T	2	Residential	Taxable Total:	136,400	419,300	0
701300	0815098 1 53 SW-7-20-2-5 480 Seclusion Valley Drive NE	14,421 Sq. Feet				Seclusion Valley Estates I Individual			555,700
	R LAND & IMPROVEMENTS		T	2	Residential	Taxable Total:	169,400	297,100	0
701305	0815098 2 1 SW-7-20-2-5 469 Seclusion Valley Drive NE	9,854 Sq. Feet				Seclusion Valley Estates I Individual			466,500
	R LAND & IMPROVEMENTS		T	2	Residential	Taxable Total:	166,700	384,600	0
701310	0815098 2 2 SW-7-20-2-5 467 Seclusion Valley Drive NE	6,424 Sq. Feet				Seclusion Valley Estates I Individual			551,300
	R LAND & IMPROVEMENTS		T	2	Residential	Taxable Total:	147,100	352,800	0
701315	0815098 2 3 SW-7-20-2-5 465 Seclusion Valley Drive NE	6,452 Sq. Feet				Seclusion Valley Estates I Individual			499,900
	R LAND & IMPROVEMENTS		T	2	Residential	Taxable Total:	147,300	413,200	0
701320	0815098 2 4 SW-7-20-2-5 463 Seclusion Valley Drive NE	6,452 Sq. Feet				Seclusion Valley Estates I Individual			560,500
	R LAND & IMPROVEMENTS		T	2	Residential	Taxable Total:	147,300	395,300	0
701325	0815098 2 5 SW-7-20-2-5 461 Seclusion Valley Estates	6,452 Sq. Feet				Seclusion Valley Estates I Individual			542,600
	R LAND & IMPROVEMENTS		T	2	Residential	Taxable Total:	147,300	435,500	0
701330	0815098 2 6 SW-7-20-2-5 459 Seclusion Valley Drive NE	6,452 Sq. Feet				Seclusion Valley Estates I Individual			582,800
	R LAND & IMPROVEMENTS		T	2	Residential	Taxable Total:	147,300	349,100	0
701335	0815098 2 7 SW-7-20-2-5 457 Seclusion Valley Drive NE	6,487 Sq. Feet				Seclusion Valley Estates I Individual			496,400
	R LAND & IMPROVEMENTS		T	2	Residential	Taxable Total:	147,500	261,000	0
701340	0815098 2 8 SW-7-20-2-5 455 Seclusion Valley Drive NE	7,471 Sq. Feet				Seclusion Valley Estates I Individual			408,500
	R LAND & IMPROVEMENTS		T	2	Residential	Taxable Total:	153,100	373,000	0
									526,100



# 2022 Assessment Roll for 2023 Taxation

Assessment Year: 2022  
Tax Year: 2023

Roll	Legal Address					Land	Impr.	Other	Total
701345	0815098 2 9 SW-7-20-2-5 7,281 Sq. Feet 444 Seclusion Valley Drive NE					Seclusion Valley Estates I Individual			
	R LAND & IMPROVEMENTS	T	2	Residential	Taxable Total:	152,000	435,400	0	587,400
701350	0815098 2 10 SW-7-20-2-5 6,996 Sq. Feet 442 Seclusion Valley Drive NE					Seclusion Valley Estates I Individual			
	R LAND & IMPROVEMENTS	T	2	Residential	Taxable Total:	150,400	326,500	0	476,900
701355	0815098 2 11 SW-7-20-2-5 6,996 Sq. Feet 440 Seclusion Valley Drive NE					Seclusion Valley Estates I Individual			
	R LAND & IMPROVEMENTS	T	2	Residential	Taxable Total:	150,400	350,000	0	500,400
701360	0815098 2 12 SW-7-20-2-5 8,057 Sq. Feet 438 Seclusion Valley Drive NE					Seclusion Valley Estates I Individual			
	R LAND & IMPROVEMENTS	T	2	Residential	Taxable Total:	156,400	357,500	0	513,900
701365	0815098 2 13 SW-7-20-2-5 9,541 Sq. Feet 408 Seclusion Valley Drive NE					Seclusion Valley Estates I Individual			
	R LAND & IMPROVEMENTS	T	2	Residential	Taxable Total:	164,900	266,800	0	431,700
701370	0815098 2 14 SW-7-20-2-5 11,535 Sq. Feet 406 Seclusion Valley Drive NE					Seclusion Valley Estates I Individual			
	R LAND & IMPROVEMENTS	T	2	Residential	Taxable Total:	170,800	307,700	0	478,500
701375	0815098 2 15 SW-7-20-2-5 7,444 Sq. Feet 404 Seclusion Valley Drive NE					Seclusion Valley Estates I Individual			
	R LAND & IMPROVEMENTS	T	2	Residential	Taxable Total:	152,900	320,600	0	473,500
701380	0815098 2 16 SW-7-20-2-5 9,860 Sq. Feet 402 Seclusion Valley Drive NE					Seclusion Valley Estates I Individual			
	R LAND & IMPROVEMENTS	T	2	Residential	Taxable Total:	159,700	278,200	0	437,900
705000	1210468 1 2 SW-7-20-2-5 33,401 Sq. Feet 223 MAIN ST. N.E.					COURTHOUSE P Provincial			
	NR LAND & IMPROVEMENTS	X	9	Provincial GIL	Mun. Only Total:	267,300	824,600	0	1,091,900
705020	1210468 1 1 SW-7-20-2-5 29,098 Sq. Feet 227 Main Street North					Court House Parking Lot P Provincial			
	NR LAND	X	9	Provincial GIL	Mun. Only Total:	256,700	0	0	256,700
705050	8810788 1 SW-7-20-2-5 1.37 Acres 307 MAIN ST. N.E.					RCMP DETACHMENT F Federal			
	NR LAND & IMPROVEMENTS	G	17	Federal GIL	Grant-In-Lieu Total:	332,600	1,132,400	0	1,465,000



## 2022 Assessment Roll for 2023 Taxation

Assessment Year: 2022  
Tax Year: 2023

Roll	Legal Address					Land	Impr.	Other	Total
705100	1412156 1 4 SW-7-20-2-5 32,508 Sq. Feet 102 ROYAL AVENUE N.E.					FIRE HALL & RECYCLE BUILDING M Municipal			
	NR LAND & IMPROVEMENTS	E	10	Municipal Public Lands-Exempt	Exempt Total:	265,100	855,800	0	1,120,900
705110	1412156 1 3 SW-7-20-2-5 1.12 Acres 415 Main Street NE					Vacant Commercial Lot I Individual			
	NR LAND	T	12	Commercial Recreation	Taxable Total:	331,000	0	0	331,000
706000	SW-7-20-2-5 83.27 Acres 151 MADISON STREET N.E.					FOOTHILLS COUNTRY MARKET C Corporation			
	NR LAND & IMPROVEMENTS	T	3	Commercial	Taxable Total:	508,500	247,800	0	756,300
707000	4323GY 1 1 SW-7-20-2-5 33,890 Sq. Feet 401 Valley Road NE					HWY 22 ACREAGE ALONG WAY TO BLACK DIAMON I Individual			
	R LAND & IMPROVEMENTS	T	2	Residential	Taxable Total:	151,500	135,000	0	286,500
707500	4323GY 1 2 SW-7-20-2-5 37,767 Sq. Feet 407 Valley Road NE					AGREAGE ALONG HIGHWAY TO BLACK DIAMOND I Individual			
	R LAND & IMPROVEMENTS	T	2	Residential	Taxable Total:	156,300	309,200	0	465,500
800000	8610274 1 SE-7-20-2-5 2.50 Acres 620 N. ROYALITE WAY N.E.					P Provincial			
	R LAND	X	19	2013 Flood Crown Property	Mun. Only Total:	236,600	0	0	236,600
800500	8610274 5 SE-7-20-2-5 2.09 Acres 684 N. ROYALITE WAY N.E.					P Provincial			
	R LAND	X	19	2013 Flood Crown Property	Mun. Only Total:	224,500	0	0	224,500
800550	0913094 1 7 SE-7-20-2-5 13.69 Acres 640 NORTH ROYALITE WAY N.E.					UNSERVICED LOT ON A FLOOD PLAIN I Individual			
	R LAND	T	1	Residential Vacant	Taxable Total:	157,800	0	0	157,800
800600	8610274 6ER SE-7-20-2-5 6,447 Sq. Feet ROYALITE WAY NE					M Municipal			
	NR LAND	E	28	Municipal Reserve	Exempt Total:	108,600	0	0	108,600
801000	4332GB 2 SE-7-20-2-5 1.91 Acres 652 N. ROYALITE WAY N.E.					I Individual			
	R LAND & IMPROVEMENTS	T	2	Residential	Taxable Total:	219,100	277,000	0	496,100
801050	4332GB 3 SE-7-20-2-5 1.85 Acres 662 NORTH ROYALITE WAY N.E.					I Individual			
	R LAND & IMPROVEMENTS	T	2	Residential	Taxable Total:	217,400	516,000	0	733,400





# 2022 Assessment Roll for 2023 Taxation

Assessment Year: 2022  
Tax Year: 2023

Roll	Legal Address					Land	Impr.	Other	Total
802000	4332GB 4 SE-7-20-2-5 1.57 Acres 674 N. ROYALITE WAY N.E.				I Individual				
	R LAND & IMPROVEMENTS	T	2	Residential	Taxable Total:	209,100	199,500	0	408,600
803000	SE-7-20-2-5 2.50 Acres 705 N. ROYALITE WAY N.E.				I Individual				
	R LAND & IMPROVEMENTS	T	2	Residential	Taxable Total:	242,900	147,500	0	390,400
804000	SE-7-20-2-5 11.88 Acres 210 8th Street N.E.				TURNER VALLEY GOLF COURSE I Individual				
	NR LAND	T	12	Commercial Recreation	Taxable Total:	351,900	0	0	351,900
805000	SE-7-20-2-5 23.50 Acres 150 8TH ST. N.E.				TURNER VALLEY GOLF COURSE I Individual				
	NR LAND	T	12	Commercial Recreation	Taxable Total:	564,300	0	0	564,300
805006	SE-7-20-2-5 3.70 Acres 820 IMPERIAL DR. SE				Clubhouse Parcel and Main Shop I Individual				
	NR LAND & IMPROVEMENTS	T	12	Commercial Recreation	Taxable Total:	202,400	1,453,000	0	1,655,400
805100	PT-7-20-2-5 15,684 Sq. Feet 824 Imperial Drive SE				East of Club House Ptn. Road Allowance I Individual				
	NR LAND	T	3	Commercial	Taxable Total:	29,900	0	0	29,900
900000	NE-9-20-2-5 150.98 Acres 2020 Annexation				East of Town, South of HWY #7 C Corporation				
	F LAND	T	7	Farmland	Taxable Total:	31,100	0	0	31,100
900010	6095EB 1 NW-1-20-3-5 6,250 Sq. Feet 501 SUNSET BLVD. S.W.				I Individual				
	R LAND & IMPROVEMENTS	T	2	Residential	Taxable Total:	113,900	130,900	0	244,800
900020	6095EB 2,E3 NW-1-20-3-5 9,380 Sq. Feet 503 SUNSET BLVD. S.W.				I Individual				
	R LAND & IMPROVEMENTS	T	2	Residential	Taxable Total:	128,000	114,800	0	242,800
900030	6095EB W3,4 NW-1-20-3-5 9,380 Sq. Feet 505 SUNSET BLVD. S.W.				I Individual				
	R LAND & IMPROVEMENTS	T	2	Residential	Taxable Total:	128,000	85,400	0	213,400
900060	6095EB 5,6 NW-1-20-3-5 12,500 Sq. Feet 511 SUNSET BLVD. S.W.				I Individual				
	R LAND & IMPROVEMENTS	T	2	Residential	Taxable Total:	134,900	247,900	0	382,800



## 2022 Assessment Roll for 2023 Taxation

Assessment Year: 2022  
Tax Year: 2023

Roll	Legal Address					Land	Impr.	Other	Total
900070	6095EB 7 NW-1-20-3-5 6,250 Sq. Feet 513 SUNSET BLVD. S.W.				I Individual				
	R LAND & IMPROVEMENTS	T	2	Residential	Taxable Total:	113,900	227,000	0	340,900
900080	6095EB 8 NW-1-20-3-5 6,250 Sq. Feet 515 SUNSET BLVD. S.W.				I Individual				
	R LAND & IMPROVEMENTS	T	2	Residential	Taxable Total:	108,200	163,200	0	271,400
900090	6095EB E9 NW-1-20-3-5 3,130 Sq. Feet 517A SUNSET BLVD. S.W.				I Individual				
	R LAND & IMPROVEMENTS	T	2	Residential	Taxable Total:	91,600	167,900	0	259,500
900095	6095EB W9 NW-1-20-3-5 3,130 Sq. Feet 517B SUNSET BLVD. S.W.				I Individual				
	R LAND & IMPROVEMENTS	T	2	Residential	Taxable Total:	91,600	171,500	0	263,100
900100	6095EB E10 NW-1-20-3-5 3,130 Sq. Feet 519A SUNSET BLVD. S.W.				I Individual				
	R LAND & IMPROVEMENTS	T	2	Residential	Taxable Total:	91,600	179,500	0	271,100
900105	6095EB PT10 NW-1-20-3-5 3,130 Sq. Feet 519B SUNSET BLVD. S.W.				I Individual				
	R LAND & IMPROVEMENTS	T	2	Residential	Taxable Total:	91,600	167,900	0	259,500
900110	6095EB 11 NW-1-20-3-5 6,250 Sq. Feet 521 SUNSET BLVD. S.W.				I Individual				
	R LAND & IMPROVEMENTS	T	2	Residential	Taxable Total:	113,900	73,200	0	187,100
900120	6095EB 12 NW-1-20-3-5 6,250 Sq. Feet 523 SUNSET BLVD. S.W.				I Individual				
	R LAND & IMPROVEMENTS	T	2	Residential	Taxable Total:	113,900	161,900	0	275,800
900130	6095EB 13 NW-1-20-3-5 6,250 Sq. Feet 525 SUNSET BLVD. S.W.				I Individual				
	R LAND & IMPROVEMENTS	T	2	Residential	Taxable Total:	113,900	179,800	0	293,700
901000	SE-9-20-2-5 150.49 Acres 2020 Annexation				S.E. of Town C Corporation				
	F LAND	T	7	Farmland	Taxable Total:	30,900	0	0	30,900
902000	SW-9-20-2-5 146.85 Acres 2020 Annexation				C Corporation				
	R LAND & IMPROVEMENTS	T	2	Residential		222,500	191,700	0	414,200



Roll	Legal Address					Land	Impr.	Other	Total
	F		T	7	Farmland	23,000	0	0	23,000
903000	SW-9-20-2-5 2020 Annexation	10.30 Acres				Taxable Total: 245,500	191,700	0	437,200
						Lilyfer Poultry Farms East of HWY #22 C Corporation			
	R LAND & IMPROVEMENTS		T	2	Residential	261,000	250,500	0	511,500
	F		T	7	Farmland	1,700	0	0	1,700
						Taxable Total: 262,700	250,500	0	513,200
904000	NE-5-20-2-5 2020 Annexation	150.23 Acres				I Individual			
	R LAND & IMPROVEMENTS		T	2	Residential	251,400	69,700	0	321,100
	F		T	7	Farmland	31,000	0	0	31,000
						Taxable Total: 282,400	69,700	0	352,100
905000	475LK NE-5-20-2-5 2020 Annexation	5.74 Acres				Volker Stevin Maintenance Yard Site C Corporation			
	NR LAND & IMPROVEMENTS		T	3	Commercial	Taxable Total: 267,000	880,600	0	1,147,600
906000	SW-8-20-2-5 2020 Annexation	87.24 Acres				S.E. of Sheep River C Corporation			
	F LAND		T	7	Farmland	Taxable Total: 4,500	0	0	4,500
907000	8010142 1 SW-8-20-2-5 2020 Annexation	25.41 Acres				N.W. of Sheep River Old Water Plant Site M Municipal			
	NR LAND		E	28	Municipal Reserve	Exempt Total: 345,500	0	0	345,500
908000	1113505 2 1 SW-8-20-2-5 2020 Annexation	14.16 Acres				Driving Range C Corporation			
	NR LAND & IMPROVEMENTS		T	3	Commercial	Taxable Total: 373,200	408,700	0	781,900
909000	NW-8-20-2-5 2020 Annexation	1.20 Acres				South of the Sheep River M Municipal			
	NR LAND		E	28	Municipal Reserve	Exempt Total: 4,400	0	0	4,400
910000	SE-8-20-2-5 2020 Annexation	5.80 Acres				Conservancy Property C Corporation			
	R LAND		T	1	Residential Vacant	Taxable Total: 17,200	0	0	17,200
911000	NE-8-20-2-5 2020 Annexation	15.80 Acres				Conservancy Property West of Sheep River C Corporation			
	R LAND		T	1	Residential Vacant	Taxable Total: 44,800	0	0	44,800



# 2022 Assessment Roll for 2023 Taxation

Assessment Year: 2022  
Tax Year: 2023

Roll	Legal Address	Land	Impr.	Other	Total
912000	NE-8-20-2-5 8.70 Acres 2020 Annexation	South East of Sheep River M Municipal			
	NR LAND E 28 Municipal Reserve	Exempt Total: 458,800	0	0	458,800
1000010	7211DR 1-3 NE-1-20-3-5 7,810 Sq. Feet 101 SUNSET BLVD. S.W.	TEAM REALTY/LAW OFFICE/SUBWAY I Individual			
	NR LAND & IMPROVEMENTS T 3 Commercial	Taxable Total: 0	0	554,600	554,600
1000035	7211DR 3-6 NE-1-20-3-5 10,940 Sq. Feet 105 SUNSET BLVD. S.W.	I Individual			
	NR LAND & IMPROVEMENTS T 3 Commercial	Taxable Total: 0	0	175,500	175,500
1000080	7211DR 7-9 NE-1-20-3-5 9,375 Sq. Feet 113 SUNSET BLVD. S.W.	I Individual			
	NR LAND & IMPROVEMENTS T 3 Commercial	Taxable Total: 0	0	760,800	760,800
1000100	7211DR 10-12 NE-1-20-3-5 9,380 Sq. Feet 117 SUNSET BLVD. S.W.	I Individual			
	NR LAND & IMPROVEMENTS T 3 Commercial	Taxable Total: 0	0	389,000	389,000
1000130	7211DR 13,14 NE-1-20-3-5 6,250 Sq. Feet 123 SUNSET BLVD. S.W.	Sulzer Chemtech Canada Inc. I Individual			
	NR LAND & IMPROVEMENTS T 3 Commercial	Taxable Total: 0	0	295,700	295,700
1000150	7211DR 15-20 NE-1-20-3-5 28,135 Sq. Feet 133 SUNSET BLVD. S.W.	Valley Neighbours Club I Individual			
	NR LAND & IMPROVEMENTS E 29 Non Profit	Exempt Total: 0	0	818,100	818,100
1000210	7211DR 21 NE-1-20-3-5 3,130 Sq. Feet 139 SUNSET BLVD. S.W.	I Individual			
	R LAND & IMPROVEMENTS T 2 Residential	Taxable Total: 55,400	68,500	0	123,900
1000220	7211DR 22 NE-1-20-3-5 4,630 Sq. Feet 141 SUNSET BLVD. S.W.	I Individual			
	R LAND & IMPROVEMENTS T 2 Residential	Taxable Total: 84,400	103,400	0	187,800
1000300	954GV 2 1 NE-1-20-3-5 6.92 Acres 206 & 208 MAIN ST. S.W.	I Individual			
	R LAND & IMPROVEMENTS T 2 Residential	121,380	158,400	0	279,780
	NR T 3 Commercial	364,120	549,900	0	914,020
		Taxable Total: 485,500	708,300	0	1,193,800



## 2022 Assessment Roll for 2023 Taxation

Assessment Year: 2022  
Tax Year: 2023

Roll	Legal Address					Land	Impr.	Other	Total
1000400	954GV 2 2 NE-1-20-3-5 26,005 Sq. Feet 200 MAIN ST. S.W.					ST. GEORGE'S ANGLICAN CHURCH / HALL I Individual			
	NR LAND & IMPROVEMENTS	E	22	Religious		Exempt Total:	141,600	379,500	521,100
1000450	954GV 2 3 NE-1-20-3-5 8,060 Sq. Feet 208 MAIN ST. S.W.					Anglican Church Parking Lot I Individual			
	NR LAND	E	22	Religious		Exempt Total:	110,700	0	110,700
1000460	954GV 2 4 NE-1-20-3-5 13,500 Sq. Feet 212 MAIN ST. S.W.					ARCHRIB QUONSET WAREHOUSE I Individual			
	R LAND & IMPROVEMENTS	T	2	Residential		Taxable Total:	169,600	88,900	258,500
1000470	954GV 2 5 NE-1-20-3-5 28,350 Sq. Feet 300 MAIN ST. S.W.					OLD VALLEY GAS COMPANY OFFICE I Individual			
	NR LAND & IMPROVEMENTS	T	3	Commercial		Taxable Total:	0	0	208,000
1000480	954GV 2 6 NE-1-20-3-5 9,380 Sq. Feet 304 MAIN ST. S.W.					I Individual			
	R LAND & IMPROVEMENTS	T	2	Residential		Taxable Total:	133,600	261,900	395,500
1000490	954GV 2 7 NE-1-20-3-5 11,050 Sq. Feet 308 MAIN ST. S.W.					I Individual			
	R LAND & IMPROVEMENTS	T	2	Residential		Taxable Total:	120,300	60,900	181,200
1000500	1810LK 2 8 NE-1-20-3-5 12,500 Sq. Feet 201 SUNSET BLVD. S.W.					I Individual			
	R LAND & IMPROVEMENTS	T	2	Residential		Taxable Total:	122,400	167,800	290,200
1000510	1810LK 2 9 NE-1-20-3-5 8,630 Sq. Feet 205 SUNSET BLVD. S.W.					I Individual			
	R LAND & IMPROVEMENTS	T	2	Residential		Taxable Total:	113,100	59,200	172,300
1000520	1810LK 2 10 NE-1-20-3-5 10,000 Sq. Feet 207 SUNSET BLVD. S.W.					I Individual			
	R LAND & IMPROVEMENTS	T	2	Residential		Taxable Total:	118,700	121,500	240,200
1000600	9710601 3 1 NE-1-20-3-5 23,087 Sq. Feet 600 MAIN ST. S.W.					1997 Split I Individual			
	R LAND & IMPROVEMENTS	T	2	Residential		Taxable Total:	138,000	123,800	261,800
1000610	9710601 3 2 NE-1-20-3-5 23,087 Sq. Feet 700 MAIN ST. S.W.					1997 Split I Individual			
	R LAND & IMPROVEMENTS	T	2	Residential		Taxable Total:	138,000	134,600	272,600



# 2022 Assessment Roll for 2023 Taxation

Assessment Year: 2022  
Tax Year: 2023


Roll	Legal Address					Land	Impr.	Other	Total
1000700	954GV 4 1 NE-1-20-3-5 7,838 Sq. Feet 213 SUNSET BLVD. S.W.				I Individual				
	R LAND & IMPROVEMENTS	T	2	Residential	Taxable Total:	109,800	128,200	0	238,000
1000710	954GV 4 2 NE-1-20-3-5 8,190 Sq. Feet 215 SUNSET BLVD. S.W.				I Individual				
	R LAND & IMPROVEMENTS	T	2	Residential	Taxable Total:	111,300	99,200	0	210,500
1000720	954GV 4 3 NE-1-20-3-5 7,500 Sq. Feet 217 SUNSET BLVD. S.W.				I Individual				
	R LAND & IMPROVEMENTS	T	2	Residential	Taxable Total:	108,400	142,200	0	250,600
1000730	954GV 4 4 NE-1-20-3-5 7,500 Sq. Feet 219 SUNSET BLVD. S.W.				I Individual				
	R LAND & IMPROVEMENTS	T	2	Residential	Taxable Total:	108,400	127,900	0	236,300
1000800	7910682 5 9 NE-1-20-3-5 13,500 Sq. Feet 319 SUNSET BLVD. S.W.				I Individual				
	R LAND & IMPROVEMENTS	T	2	Residential	Taxable Total:	136,600	180,300	0	316,900
1000830	5184JK 5 W60'1 NE-1-20-3-5 7,388 Sq. Feet 323 SUNSET BLVD. S.W.				I Individual				
	R LAND & IMPROVEMENTS	T	2	Residential	Taxable Total:	119,000	198,200	0	317,200
1000850	7910682 5 10 NE-1-20-3-5 6,250 Sq. Feet 317 SUNSET BLVD. SW				I Individual				
	R LAND & IMPROVEMENTS	T	2	Residential	Taxable Total:	113,900	250,100	0	364,000
1000860	7910682 5 11 NE-1-20-3-5 7,690 Sq. Feet 315 SUNSET BLVD. S.W.				I Individual				
	R LAND & IMPROVEMENTS	T	2	Residential	Taxable Total:	120,400	220,700	0	341,100
1000870	5184JK 5 E3,4 NE-1-20-3-5 13,440 Sq. Feet 311 SUNSET BLVD. S.W.				I Individual				
	R LAND & IMPROVEMENTS	T	2	Residential	Taxable Total:	141,900	189,800	0	331,700
1000880	5184JK 5 W5 NE-1-20-3-5 3,440 Sq. Feet 307B SUNSET BLVD. S.W.				I Individual				
	R LAND & IMPROVEMENTS	T	2	Residential	Taxable Total:	74,900	143,800	0	218,700
1000890	5184JK 5 E5 NE-1-20-3-5 3,440 Sq. Feet 307A SUNSET BLVD. N.W.				I Individual				
	R LAND & IMPROVEMENTS	T	2	Residential	Taxable Total:	74,900	143,800	0	218,700



## 2022 Assessment Roll for 2023 Taxation

Assessment Year: 2022  
Tax Year: 2023

Roll	Legal Address					Land	Impr.	Other	Total
1000900	5184JK 5 6 NE-1-20-3-5 8,130 Sq. Feet 305 SUNSET BLVD. S.W.				I Individual				
	R LAND & IMPROVEMENTS	T	2	Residential	Taxable Total:	122,300	189,700	0	312,000
1000905	1413263 5 13 NW-1-20-3-5 4,063 Sq. Feet 303B Sunset Blvd. S.W.				1/2 of a Duplex I Individual				
	R LAND & IMPROVEMENTS	T	2	Residential	Taxable Total:	90,300	215,300	0	305,600
1000910	1413263 5 12 NE-1-20-3-5 4,063 Sq. Feet 303A SUNSET BLVD. S.W.				1/2 of a Duplex I Individual				
	R LAND & IMPROVEMENTS	T	2	Residential	Taxable Total:	90,300	230,500	0	320,800
1000920	5184JK 5 8 NE-1-20-3-5 8,130 Sq. Feet 301 SUNSET BLVD. S.W.				I Individual				
	R LAND & IMPROVEMENTS	T	2	Residential	Taxable Total:	122,300	190,700	0	313,000
1001000	954GV 6 1 NE-1-20-3-5 6,250 Sq. Feet 401 SUNSET BLVD. S.W.				I Individual				
	R LAND & IMPROVEMENTS	T	2	Residential	Taxable Total:	113,900	187,300	0	301,200
1001010	954GV 6 E80'2 NE-1-20-3-5 10,000 Sq. Feet 403 SUNSET BLVD. S.W.				I Individual				
	R LAND & IMPROVEMENTS	T	2	Residential	Taxable Total:	130,800	185,500	0	316,300
1001020	954GV 6 2 NE-1-20-3-5 8,750 Sq. Feet 405 SUNSET BLVD. S.W.				I Individual				
	R LAND & IMPROVEMENTS	T	2	Residential	Taxable Total:	125,200	194,000	0	319,200
1001030	0411894 6 17 NE-1-20-3-5 5,000 Sq. Feet 407A SUNSET BOULEVARD S.W.				1/2 Duplex on 2004 subdivided lot. I Individual				
	R LAND & IMPROVEMENTS	T	2	Residential	Taxable Total:	98,300	160,200	0	258,500
1001035	0411894 6 18 NE-1-20-3-5 5,000 Sq. Feet 407B SUNSET BOULEVARD S.W.				1/2 duplex on 2004 subdivided lot. I Individual				
	R LAND & IMPROVEMENTS	T	2	Residential	Taxable Total:	98,300	163,400	0	261,700
1001040	0411894 6 19 NE-1-20-3-5 8,725 Sq. Feet 409 SUNSET BLVD. S.W.				2004 subdivision N/C I Individual				
	R LAND & IMPROVEMENTS	T	2	Residential	Taxable Total:	125,000	232,500	0	357,500
1001050	8210332 6 A NE-1-20-3-5 6,250 Sq. Feet 411 SUNSET BLVD. S.W.				I Individual				
	R LAND & IMPROVEMENTS	T	2	Residential	Taxable Total:	113,900	152,500	0	266,400



# 2022 Assessment Roll for 2023 Taxation

Assessment Year: 2022  
Tax Year: 2023

Roll	Legal Address					Land	Impr.	Other	Total
1001060	8210332 6 B NE-1-20-3-5 6,250 Sq. Feet 413 SUNSET BLVD. S.W.				I Individual				
	R LAND & IMPROVEMENTS	T	2	Residential	Taxable Total:	113,900	172,100	0	286,000
1001070	8210332 6 C NE-1-20-3-5 11,000 Sq. Feet 415 SUNSET BLVD. S.W.				I Individual				
	R LAND & IMPROVEMENTS	T	2	Residential	Taxable Total:	132,500	212,500	0	345,000
1001080	8210332 6 C NE-1-20-3-5 10,310 Sq. Feet 105 JOHN ST. S.W.				I Individual				
	R LAND & IMPROVEMENTS	T	2	Residential	Taxable Total:	136,600	218,000	0	354,600
1001100	5662GA D PARCEL NE-1-20-3-5 8,750 Sq. Feet 209 SUNSET BLVD. S.W.				I Individual				
	R LAND & IMPROVEMENTS	T	2	Residential	Taxable Total:	113,600	87,600	0	201,200
1001110	5662GA PT.D PARCEL NE-1-20-3-5 10,000 Sq. Feet 211 SUNSET BLVD. S.W.				w80'pcl d. I Individual				
	R LAND & IMPROVEMENTS	T	2	Residential	Taxable Total:	118,700	112,000	0	230,700
1001200	NE-1-20-3-5 5.37 Acres 791 OKALTA RD. S.W.				I Individual				
	R LAND & IMPROVEMENTS	T	2	Residential	Taxable Total:	287,100	190,100	0	477,200
1001300	1112685 3 44ER NE-1-20-3-5 2.42 Acres 610 Robert Street SW				M Municipal				
	NR LAND	E	28	Municipal Reserve	Exempt Total:	308,200	0	0	308,200
1001400	1311726 1 1 NE-1-20-3-5 39.21 Acres 460 MAIN ST. S.W.				SOUTH END OF MAIN STREET I Individual				
	R LAND	T	1	Residential Vacant	Taxable Total:	1,109,900	0	0	1,109,900
1001410	0811870 1 1 NE-1-20-3-5 5,418 Sq. Feet 230 REGENT ROAD SW				EVERWOOD ESTATES I Individual				
	R LAND & IMPROVEMENTS	T	2	Residential	Taxable Total:	112,200	321,500	0	433,700
1001420	0811870 1 2 NE-1-20-3-5 4,939 Sq. Feet 228 REGENT ROAD SW				EVERWOOD ESTATES I Individual				
	R LAND & IMPROVEMENTS	T	2	Residential	Taxable Total:	105,300	301,200	0	406,500
1001430	0811870 1 3 NE-1-20-3-5 4,939 Sq. Feet 226 REGENT ROAD SW				EVERWOOD ESTATES I Individual				
	R LAND & IMPROVEMENTS	T	2	Residential	Taxable Total:	105,300	347,800	0	453,100





## 2022 Assessment Roll for 2023 Taxation

Assessment Year: 2022  
Tax Year: 2023

Roll	Legal Address					Land	Impr.	Other	Total
1001440	0811870 1 4 NE-1-20-3-5 4,939 Sq. Feet 224 REGENT ROAD SW					EVERWOOD ESTATES I Individual			
	R LAND & IMPROVEMENTS	T	2	Residential	Taxable Total:	105,300	315,100	0	420,400
1001450	0811870 1 5 NE-1-20-3-5 4,922 Sq. Feet 222 REGENT ROAD SW					EVERWOOD ESTATES I Individual			
	R LAND & IMPROVEMENTS	T	2	Residential	Taxable Total:	105,100	270,700	0	375,800
1001460	0811870 1 6 NE-1-20-3-5 5,329 Sq. Feet 220 REGENT ROAD SW					EVERWOOD ESTATES I Individual			
	R LAND & IMPROVEMENTS	T	2	Residential	Taxable Total:	110,900	277,200	0	388,100
1001470	0811870 1 7 NE-1-20-3-5 7,942 Sq. Feet 218 REGENT ROAD SW					EVERWOOD ESTATES I Individual			
	R LAND & IMPROVEMENTS	T	2	Residential	Taxable Total:	129,800	300,300	0	430,100
1001480	0811870 1 8 NE-1-20-3-5 9,800 Sq. Feet 216 REGENT ROAD SW					EVERWOOD ESTATES I Individual			
	R LAND & IMPROVEMENTS	T	2	Residential	Taxable Total:	145,600	407,800	0	553,400
1001490	0811870 1 9 NE-1-20-3-5 4,895 Sq. Feet 215 REGENT ROAD SW					EVERWOOD ESTATES I Individual			
	R LAND & IMPROVEMENTS	T	2	Residential	Taxable Total:	104,700	356,400	0	461,100
1001500	0811870 1 10 NE-1-20-3-5 4,896 Sq. Feet 213 REGENT ROAD SW					EVERWOOD ESTATES I Individual			
	R LAND & IMPROVEMENTS	T	2	Residential	Taxable Total:	104,700	267,700	0	372,400
1001510	0811870 1 11 NE-1-20-3-5 5,058 Sq. Feet 211 REGENT ROAD SW					EVERWOOD ESTATES I Individual			
	R LAND & IMPROVEMENTS	T	2	Residential	Taxable Total:	107,000	347,700	0	454,700
1001520	0811870 1 12 NE-1-20-3-5 5,660 Sq. Feet 209 REGENT ROAD SW					EVERWOOD ESTATES I Individual			
	R LAND & IMPROVEMENTS	T	2	Residential	Taxable Total:	115,700	275,700	0	391,400
1001530	0811870 1 13 NE-1-20-3-5 5,660 Sq. Feet 207 REGENT ROAD SW					EVERWOOD ESTATES I Individual			
	R LAND & IMPROVEMENTS	T	2	Residential	Taxable Total:	115,700	311,400	0	427,100
1001540	0811870 1 14 NE-1-20-3-5 5,660 Sq. Feet 205 REGENT ROAD SW					EVERWOOD ESTATES I Individual			
	R LAND & IMPROVEMENTS	T	2	Residential	Taxable Total:	115,700	277,500	0	393,200



# 2022 Assessment Roll for 2023 Taxation

Assessment Year: 2022  
Tax Year: 2023

Roll	Legal Address					Land	Impr.	Other	Total
1001550	0811870 1 15 NE-1-20-3-5 5,660 Sq. Feet 203 REGENT ROAD SW					EVERWOOD ESTATES I Individual			
	R LAND & IMPROVEMENTS	T	2	Residential	Taxable Total:	115,700	293,000	0	408,700
1001560	0811870 1 16 NE-1-20-3-5 6,300 Sq. Feet 201 REGENT ROAD SW					EVERWOOD ESTATES I Individual			
	R LAND & IMPROVEMENTS	T	2	Residential	Taxable Total:	122,000	314,700	0	436,700
1001570	0811870 4 10 NE-1-20-3-5 8,450 Sq. Feet 202 REGENT ROAD SW					EVERWOOD ESTATES I Individual			
	R LAND & IMPROVEMENTS	T	2	Residential	Taxable Total:	132,200	354,600	0	486,800
1001580	0811870 4 11 NE-1-20-3-5 6,442 Sq. Feet 204 REGENT ROAD SW					EVERWOOD ESTATES I Individual			
	R LAND & IMPROVEMENTS	T	2	Residential	Taxable Total:	122,700	454,500	0	577,200
1001590	0811870 4 12 NE-1-20-3-5 6,410 Sq. Feet 206 REGENT ROAD SW					EVERWOOD ESTATES I Individual			
	R LAND & IMPROVEMENTS	T	2	Residential	Taxable Total:	122,600	287,100	0	409,700
1001600	0811870 4 13 NE-1-20-3-5 6,410 Sq. Feet 208 REGENT ROAD SW					EVERWOOD ESTATES I Individual			
	R LAND & IMPROVEMENTS	T	2	Residential	Taxable Total:	122,600	258,700	0	381,300
1001610	0811870 4 14 NE-1-20-3-5 6,410 Sq. Feet 210 REGENT ROAD SW					EVERWOOD ESTATES I Individual			
	R LAND & IMPROVEMENTS	T	2	Residential	Taxable Total:	122,600	281,900	0	404,500
1001620	0811870 4 15 NE-1-20-3-5 6,410 Sq. Feet 212 REGENT ROAD SW					EVERWOOD ESTATES I Individual			
	R LAND & IMPROVEMENTS	T	2	Residential	Taxable Total:	122,600	330,900	0	453,500
1001630	0811870 4 16 NE-1-20-3-5 6,880 Sq. Feet 214 REGENT ROAD SW					EVERWOOD ESTATES I Individual			
	R LAND & IMPROVEMENTS	T	2	Residential	Taxable Total:	124,800	321,200	0	446,000
1001640	0811870 4 1 NE-1-20-3-5 6,158 Sq. Feet 201 GEORGE STREET SW					EVERWOOD ESTATES I Individual			
	R LAND & IMPROVEMENTS	T	2	Residential	Taxable Total:	121,400	345,500	0	466,900
1001650	0811870 4 2 NE-1-20-3-5 5,685 Sq. Feet 203 GEORGE STREET SW					EVERWOOD ESTATES I Individual			
	R LAND & IMPROVEMENTS	T	2	Residential	Taxable Total:	116,100	293,800	0	409,900



## 2022 Assessment Roll for 2023 Taxation

Assessment Year: 2022  
Tax Year: 2023

Roll	Legal Address					Land	Impr.	Other	Total
1001660	0811870 4 3 NE-1-20-3-5 5,685 Sq. Feet 205 GEORGE STREET SW					EVERWOOD ESTATES I Individual			
	R LAND & IMPROVEMENTS	T	2	Residential	Taxable Total:	116,100	260,100	0	376,200
1001670	0811870 4 4 NE-1-20-3-5 5,685 Sq. Feet 207 GEORGE STREET SW					EVERWOOD ESTATES I Individual			
	R LAND & IMPROVEMENTS	T	2	Residential	Taxable Total:	116,100	241,500	0	357,600
1001680	0811870 4 5 NE-1-20-3-5 5,685 Sq. Feet 209 GEORGE STREET SW					EVERWOOD ESTATES I Individual			
	R LAND & IMPROVEMENTS	T	2	Residential	Taxable Total:	116,100	252,400	0	368,500
1001690	0811870 4 6 NE-1-20-3-5 5,447 Sq. Feet 211 GEORGE STREET SW					EVERWOOD ESTATES I Individual			
	R LAND & IMPROVEMENTS	T	2	Residential	Taxable Total:	112,600	255,300	0	367,900
1001700	0811870 4 7 NE-1-20-2-5 4,586 Sq. Feet 213 GEORGE STREET SW					EVERWOOD ESTATES I Individual			
	R LAND & IMPROVEMENTS	T	2	Residential	Taxable Total:	100,200	331,400	0	431,600
1001710	0811870 4 8 NE-1-20-3-5 5,703 Sq. Feet 215 GOERGE STREET SW					EVERWOOD ESTATES I Individual			
	R LAND & IMPROVEMENTS	T	2	Residential	Taxable Total:	116,300	281,400	0	397,700
1001720	0811870 4 9 NE-1-20-3-5 6,781 Sq. Feet 217 GEORGE STREET SW					EVERWOOD ESTATES I Individual			
	R LAND & IMPROVEMENTS	T	2	Residential	Taxable Total:	124,300	404,600	0	528,900
1001730	0811870 3 16 NE-1-20-3-5 1.87 Acres 302 GEORGE STREET SW					EVERWOOD ESTATES I Individual			
	R LAND	T	1	Residential Vacant	Taxable Total:	211,200	0	0	211,200
1001740	0811870 3 1 NE-1-20-3-5 5,843 Sq. Feet 301 MCLEOD CRESCENT SW					EVERWOOD ESTATES I Individual			
	R LAND & IMPROVEMENTS	T	2	Residential	Taxable Total:	118,300	277,200	0	395,500
1001750	0811870 3 2 NE-1-20-3-5 5,660 Sq. Feet 303 MCLEOD CRESCENT SW					EVERWOOD ESTATES I Individual			
	R LAND & IMPROVEMENTS	T	2	Residential	Taxable Total:	115,700	354,600	0	470,300
1001760	0811870 3 3 NE-1-20-3-5 5,660 Sq. Feet 305 MCLEOD CRESCENT SW					EVERWOOD ESTATES I Individual			
	R LAND & IMPROVEMENTS	T	2	Residential	Taxable Total:	115,700	329,700	0	445,400



# 2022 Assessment Roll for 2023 Taxation

Assessment Year: 2022  
Tax Year: 2023

Roll	Legal Address	Land	Impr.	Other	Total
1001770	0811870 3 4 NE-1-20-3-5 5,660 Sq. Feet 307 MCLEOD CRESCENT SW	EVERWOOD ESTATES I Individual			
	R LAND & IMPROVEMENTS T 2 Residential	Taxable Total: 115,700	304,900	0	420,600
1001780	0811870 3 5 NE-1-20-3-5 5,660 Sq. Feet 309 MCLEOD CRESCENT SW	EVERWOOD ESTATES I Individual			
	R LAND & IMPROVEMENTS T 2 Residential	Taxable Total: 115,700	253,100	0	368,800
1001790	0811870 3 6 NE-1-20-3-5 5,660 Sq. Feet 311 MCLEOD CRESCENT SW	EVERWOOD ESTATES I Individual			
	R LAND & IMPROVEMENTS T 2 Residential	Taxable Total: 115,700	283,200	0	398,900
1001800	0811870 3 7 NE-1-20-3-5 5,880 Sq. Feet 313 MCLEOD CRESCENT SW	EVERWOOD ESTATES I Individual			
	R LAND & IMPROVEMENTS T 2 Residential	Taxable Total: 118,900	280,100	0	399,000
1001810	0811870 2 1 NE-1-20-3-5 7,415 Sq. Feet 302 MCLEOD CRESCENT SW	EVERWOOD ESTATES I Individual			
	R LAND & IMPROVEMENTS T 2 Residential	Taxable Total: 127,300	353,200	0	480,500
1001820	0811870 2 2 NE-1-20-3-5 6,306 Sq. Feet 304 MCLEOD CRESCENT SW	EVERWOOD ESTATES I Individual			
	R LAND & IMPROVEMENTS T 2 Residential	Taxable Total: 122,100	327,900	0	450,000
1001830	0811870 2 3 NE-1-20-3-5 5,192 Sq. Feet 306 MCLEOD CRESCENT SW	EVERWOOD ESTATES I Individual			
	R LAND & IMPROVEMENTS T 2 Residential	Taxable Total: 109,000	333,000	0	442,000
1001840	0811870 2 4 NE-1-20-3-5 5,192 Sq. Feet 308 MCLEOD CRESCENT SW	EVERWOOD ESTATES I Individual			
	R LAND & IMPROVEMENTS T 2 Residential	Taxable Total: 109,000	292,800	0	401,800
1001850	0811870 2 5 NE-1-20-3-5 5,192 Sq. Feet 310 MCLEOD CRESCENT SW	EVERWOOD ESTATES I Individual			
	R LAND & IMPROVEMENTS T 2 Residential	Taxable Total: 109,000	338,700	0	447,700
1001860	0811870 2 6 NE-1-20-3-5 5,192 Sq. Feet 312 MCLEOD CRESCENT SW	EVERWOOD ESTATES I Individual			
	R LAND & IMPROVEMENTS T 2 Residential	Taxable Total: 109,000	274,900	0	383,900
1001870	0811870 2 7 NE-1-20-3-5 4,896 Sq. Feet 314 MCLEOD CRESCENT SW	EVERWOOD ESTATES I Individual			
	R LAND & IMPROVEMENTS T 2 Residential	Taxable Total: 104,700	277,400	0	382,100



## 2022 Assessment Roll for 2023 Taxation

Assessment Year: 2022  
Tax Year: 2023

Roll	Legal Address					Land	Impr.	Other	Total
1001875	0814709 2 8 NE-1-20-3-5 5,209 Sq. Feet 316 McLeod Crescent SW					Everwood Estates Phase 1C I Individual			
	R LAND & IMPROVEMENTS	T	2	Residential	Taxable Total:	109,200	302,600	0	411,800
1001880	0811870 3 8 NE-1-20-3-5 5,471 Sq. Feet 317 MCLEOD CRESCENT SW					EVERWOOD ESTATES I Individual			
	R LAND & IMPROVEMENTS	T	2	Residential	Taxable Total:	113,000	274,700	0	387,700
1001890	0811870 3 9 NE-1-20-3-5 5,432 Sq. Feet 319 MCLEOD CRESCENT SW					EVERWOOD ESTATES I Individual			
	R LAND & IMPROVEMENTS	T	2	Residential	Taxable Total:	112,400	264,600	0	377,000
1001900	0811870 3 10 NE-1-20-3-5 5,432 Sq. Feet 321 MCLEOD CRESCENT SW					EVERWOOD ESTATES I Individual			
	R LAND & IMPROVEMENTS	T	2	Residential	Taxable Total:	112,400	304,700	0	417,100
1001910	0811870 3 11 NE-1-20-3-5 5,432 Sq. Feet 323 MCLEOD CRESCENT SW					EVERWOOD ESTATES I Individual			
	R LAND & IMPROVEMENTS	T	2	Residential	Taxable Total:	112,400	246,200	0	358,600
1001920	0811870 3 12 NE-1-20-3-5 5,432 Sq. Feet 325 MCLEOD CRESCENT SW					EVERWOOD ESTATES I Individual			
	R LAND & IMPROVEMENTS	T	2	Residential	Taxable Total:	112,400	312,000	0	424,400
1001930	0811870 3 13 NE-1-20-3-5 5,432 Sq. Feet 327 MCLEOD CRESCENT SW					EVERWOOD ESTATES I Individual			
	R LAND & IMPROVEMENTS	T	2	Residential	Taxable Total:	112,400	299,300	0	411,700
1001940	0811870 3 14 NE-1-20-3-5 5,432 Sq. Feet 329 MCLEOD CRESCENT SW					EVERWOOD ESTATES I Individual			
	R LAND & IMPROVEMENTS	T	2	Residential	Taxable Total:	112,400	305,800	0	418,200
1001950	0811870 3 15 NE-1-20-3-5 6,048 Sq. Feet 331 MCLEOD CRESCENT SW					EVERWOOD ESTATES I Individual			
	R LAND & IMPROVEMENTS	T	2	Residential	Taxable Total:	120,800	381,800	0	502,600
1001960	0814709 2 19 NE-1-20-3-5 3,493 Sq. Feet 330A McLeod Crescent SW					Everwood Estates Phase 1C I Individual			
	R LAND & IMPROVEMENTS	T	2	Residential	Taxable Total:	83,700	244,200	0	327,900
1001965	0814709 2 20 NE-1-20-3-5 3,493 Sq. Feet 330B McLeod Crescent SW					Everwood Estates Phase 1C I Individual			
	R LAND & IMPROVEMENTS	T	2	Residential	Taxable Total:	83,700	225,700	0	309,400



# 2022 Assessment Roll for 2023 Taxation

Assessment Year: 2022  
Tax Year: 2023


Roll	Legal Address					Land	Impr.	Other	Total
1001970	0910014 2 25 NE-1-20-3-5 5,650 Sq. Feet 333 MCLEOD CRESCENT SW				I Individual				
	R LAND	T	1	Residential Vacant	Taxable Total:	115,600	0	0	115,600
1001980	0910014 2 26 NE-1-20-3-5 6,357 Sq. Feet 335 MCLEOD CRESCENT SW				I Individual				
	R LAND & IMPROVEMENTS	T	2	Residential	Taxable Total:	122,300	300,000	0	422,300
1001990	0910014 2 27 NE-1-20-3-5 6,212 Sq. Feet 337 MCLEOD CRESCENT SW				I Individual				
	R LAND	T	1	Residential Vacant	Taxable Total:	121,600	0	0	121,600
1002000	0910014 2 28 NE-1-20-3-5 6,322 Sq. Feet 339 MCLEOD CRESCENT SW				I Individual				
	R LAND & IMPROVEMENTS	T	2	Residential	Taxable Total:	122,100	276,800	0	398,900
1002020	0910014 2 29PUL NE-1-20-3-5 17,642 Sq. Feet 343 MCLEOD CRESCENT SW				PLAYGROUND M Municipal				
	NR LAND	E	28	Municipal Reserve	Exempt Total:	152,800	0	0	152,800
1002040	0910014 2 30 NE-1-20-3-5 7,069 Sq. Feet 347 MCLEOD CRESCENT SW				I Individual				
	R LAND & IMPROVEMENTS	T	2	Residential	Taxable Total:	125,700	356,800	0	482,500
1002050	0910014 2 31 NE-1-20-3-5 7,280 Sq. Feet 349 MCLEOD CRESCENT SW				I Individual				
	R LAND & IMPROVEMENTS	T	2	Residential	Taxable Total:	126,700	305,500	0	432,200
1002060	1013499 2 38 NE-1-20-3-5 3,494 Sq. Feet 410 McLeod Crescent SW				Everwood Estates P Provincial				
	R LAND & IMPROVEMENTS	T	2	Residential	Taxable Total:	83,800	191,900	0	275,700
1002070	1013499 2 37 NE-1-20-3-5 3,494 Sq. Feet 420 McLeod Crescent SW				Everwood Estates P Provincial				
	R LAND & IMPROVEMENTS	T	2	Residential	Taxable Total:	83,800	191,900	0	275,700
1002080	1013499 2 36 NE-1-20-3-5 3,494 Sq. Feet 430 McLeod Crescent SW				Everwood Estates P Provincial				
	R LAND & IMPROVEMENTS	T	2	Residential	Taxable Total:	83,800	196,400	0	280,200
1002090	1013499 2 35 NE-1-20-3-5 3,494 Sq. Feet 440 McLeod Crescent SW				Everwood Estates P Provincial				
	R LAND & IMPROVEMENTS	T	2	Residential	Taxable Total:	83,800	196,400	0	280,200



## 2022 Assessment Roll for 2023 Taxation

Assessment Year: 2022  
Tax Year: 2023

Roll	Legal Address					Land	Impr.	Other	Total
1003000	1013499 2 34 NE-1-20-3-5 3,461 Sq. Feet 450 McLeod Crescent SW				Everwood Estates P Provincial				
	R LAND & IMPROVEMENTS	T	2	Residential	Taxable Total:	82,900	203,100	0	286,000
1003010	1013499 2 33 NE-1-20-3-5 3,357 Sq. Feet 460 McLeod Crescent SW				Everwood Estates P Provincial				
	R LAND & IMPROVEMENTS	T	2	Residential	Taxable Total:	80,200	203,100	0	283,300
1003020	1013499 2 32 NE-1-20-3-5 4,856 Sq. Feet 470 McLeod Crescent SW				Everwood Estates P Provincial				
	R LAND & IMPROVEMENTS	T	2	Residential	Taxable Total:	104,100	211,500	0	315,600
1006000	1311726 1 1 NE-1-20-3-5 27.18 Acres 800 Oakalta Road S.W.				Future MR for Town Ball Diamonds M Municipal				
	NR LAND	E	28	Municipal Reserve	Exempt Total:	436,700	0	0	436,700
1006010	7910635 1 N1 NE-1-20-3-5 4,020 Sq. Feet 201 JOHN ST. S.W.				I Individual				
	R LAND & IMPROVEMENTS	T	2	Residential	Taxable Total:	101,400	150,400	0	251,800
1006015	7910635 1 S1 NE-1-20-3-5 4,020 Sq. Feet 203 JOHN ST. S.W.				I Individual				
	R LAND & IMPROVEMENTS	T	2	Residential	Taxable Total:	101,400	131,200	0	232,600
1006020	7910635 1 N2 NE-1-20-3-5 3,575 Sq. Feet 205 JOHN ST. S.W.				I Individual				
	R LAND & IMPROVEMENTS	T	2	Residential	Taxable Total:	92,400	179,800	0	272,200
1006025	7910635 1 S2 NE-1-20-3-5 3,300 Sq. Feet 207 JOHN ST. S.W.				I Individual				
	R LAND & IMPROVEMENTS	T	2	Residential	Taxable Total:	84,400	159,500	0	243,900
1006030	7910635 1 S3 NE-1-20-3-5 3,580 Sq. Feet 211 JOHN ST. S.W.				I Individual				
	R LAND & IMPROVEMENTS	T	2	Residential	Taxable Total:	89,000	143,100	0	232,100
1006035	7910635 1 3 NE-1-20-3-5 3,580 Sq. Feet 209 JOHN ST. S.W.				I Individual				
	R LAND & IMPROVEMENTS	T	2	Residential	Taxable Total:	89,000	147,000	0	236,000
1006040	0412155 1 4A NE-1-20-3-5 3,575 Sq. Feet 213 JOHN STREET S.W.				1/2 Duplex on 2004 subdivided lot. I Individual				
	R LAND & IMPROVEMENTS	T	2	Residential	Taxable Total:	88,900	175,400	0	264,300



## 2022 Assessment Roll for 2023 Taxation

Assessment Year: 2022  
Tax Year: 2023

Roll	Legal Address	Land	Impr.	Other	Total
1006045	0412155 1 4B NE-1-20-3-5 3,575 Sq. Feet 215 JOHN STREET S.W.	1/2 Duplex on 2004 Subdivision I Individual			
	R LAND & IMPROVEMENTS T 2 Residential	Taxable Total:	88,900	186,700	0
1006050	7910635 1 N5 NE-1-20-3-5 3,580 Sq. Feet 217 JOHN ST. S.W.	I Individual			275,600
	R LAND & IMPROVEMENTS T 2 Residential	Taxable Total:	89,000	139,000	0
1006055	7910635 1 S5 NE-1-20-3-5 3,580 Sq. Feet 219 JOHN ST. SW	I Individual			228,000
	R LAND & IMPROVEMENTS T 2 Residential	Taxable Total:	89,000	149,200	0
1006060	7910635 1 6 NE-1-20-3-5 7,150 Sq. Feet 221 JOHN ST. S.W.	I Individual			238,200
	R LAND & IMPROVEMENTS T 2 Residential	Taxable Total:	117,900	206,700	0
1006070	7910635 1 7 NE-1-20-3-5 7,210 Sq. Feet 213 RAYMOND CLOSE S.W.	I Individual			324,600
	R LAND & IMPROVEMENTS T 2 Residential	Taxable Total:	118,200	237,300	0
1006080	7910635 1 8 NE-1-20-3-5 11,630 Sq. Feet 211 RAYMOND CLOSE S.W.	I Individual			355,500
	R LAND & IMPROVEMENTS T 2 Residential	Taxable Total:	133,500	221,200	0
1006090	7910635 1 9 NE-1-20-3-5 6,030 Sq. Feet 209 RAYMOND CLOSE S.W.	I Individual			354,700
	R LAND & IMPROVEMENTS T 2 Residential	Taxable Total:	112,900	213,800	0
1006100	7910635 1 10 NE-1-20-3-5 5,720 Sq. Feet 207 RAYMOND CLOSE S.W.	I Individual			326,700
	R LAND & IMPROVEMENTS T 2 Residential	Taxable Total:	108,700	227,900	0
1006110	7910635 1 11 NE-1-20-3-5 6,900 Sq. Feet 205 RAYMOND CLOSE S.W.	I Individual			336,600
	R LAND & IMPROVEMENTS T 2 Residential	Taxable Total:	116,800	203,800	0
1006120	7910635 1 12 NE-1-20-3-5 6,670 Sq. Feet 203 RAYMOND CLOSE S.W.	I Individual			320,600
	R LAND & IMPROVEMENTS T 2 Residential	Taxable Total:	115,700	220,700	0
1006130	7910635 1 13 NE-1-20-3-5 6,900 Sq. Feet 201 RAYMOND CLOSE S.W.	I Individual			336,400
	R LAND & IMPROVEMENTS T 2 Residential	Taxable Total:	116,800	230,700	0





## 2022 Assessment Roll for 2023 Taxation

Assessment Year: 2022  
Tax Year: 2023

Roll	Legal Address					Land	Impr.	Other	Total
1006140	7910635 1 14 NE-1-20-3-5 6,900 Sq. Feet 102 ROWLEY CLOSE S.W.				I Individual				
	R LAND & IMPROVEMENTS	T	2	Residential	Taxable Total:	116,800	264,900	0	381,700
1006150	7910635 1 15 NE-1-20-3-5 5,980 Sq. Feet 104 ROWLEY CLOSE S.W.				I Individual				
	R LAND & IMPROVEMENTS	T	2	Residential	Taxable Total:	112,400	184,300	0	296,700
1006160	7910635 1 16 NE-1-20-3-5 5,930 Sq. Feet 106 ROWLEY CLOSE S.W.				I Individual				
	R LAND & IMPROVEMENTS	T	2	Residential	Taxable Total:	111,700	206,100	0	317,800
1006170	7910635 1 17 NE-1-20-3-5 7,750 Sq. Feet 108 ROWLEY CLOSE S.W.				I Individual				
	R LAND & IMPROVEMENTS	T	2	Residential	Taxable Total:	120,600	180,600	0	301,200
1006180	7910635 1 18 NE-1-20-3-5 5,810 Sq. Feet 110 ROWLEY CLOSE S.W.				I Individual				
	R LAND & IMPROVEMENTS	T	2	Residential	Taxable Total:	110,000	190,000	0	300,000
1006190	7910635 1 19 NE-1-20-3-5 10,760 Sq. Feet 112 ROWLEY CLOSE S.W.				I Individual				
	R LAND & IMPROVEMENTS	T	2	Residential	Taxable Total:	132,100	293,300	0	425,400
1006200	7910635 1 20 NE-1-20-3-5 10,010 Sq. Feet 113 ROWLEY CLOSE S.W.				I Individual				
	R LAND & IMPROVEMENTS	T	2	Residential	Taxable Total:	130,800	268,000	0	398,800
1006210	7910635 1 21 NE-1-20-3-5 10,230 Sq. Feet 111 ROWLEY CLOSE S.W.				I Individual				
	R LAND & IMPROVEMENTS	T	2	Residential	Taxable Total:	131,200	241,900	0	373,100
1006220	7910635 1 22 NE-1-20-3-5 5,600 Sq. Feet 109 ROWLEY CLOSE S.W.				I Individual				
	R LAND & IMPROVEMENTS	T	2	Residential	Taxable Total:	107,000	182,800	0	289,800
1006230	7910635 1 23 NE-1-20-3-5 7,530 Sq. Feet 107 ROWLEY CLOSE S.W.				I Individual				
	R LAND & IMPROVEMENTS	T	2	Residential	Taxable Total:	119,600	229,900	0	349,500
1006240	7910635 1 24 NE-1-20-3-5 5,930 Sq. Feet 105 ROWLEY CLOSE S.W.				I Individual				
	R LAND & IMPROVEMENTS	T	2	Residential	Taxable Total:	111,700	169,000	0	280,700



## 2022 Assessment Roll for 2023 Taxation

Assessment Year: 2022  
Tax Year: 2023

Roll	Legal Address					Land	Impr.	Other	Total
1006250	7910635 1 25 NE-1-20-3-5 5,980 Sq. Feet 103 ROWLEY CLOSE S.W.				I Individual				
	R LAND & IMPROVEMENTS	T	2	Residential	Taxable Total:	112,400	168,000	0	280,400
1006260	7910635 1 26 NE-1-20-3-5 6,900 Sq. Feet 101 ROWLEY CLOSE S.W.				I Individual				
	R LAND & IMPROVEMENTS	T	2	Residential	Taxable Total:	116,800	260,200	0	377,000
1006270	7910635 2 1 NE-1-20-3-5 5,720 Sq. Feet 101 ROBERT ST. S.W.				I Individual				
	R LAND & IMPROVEMENTS	T	2	Residential	Taxable Total:	108,700	174,300	0	283,000
1006280	7910635 2 2 NE-1-20-3-5 5,500 Sq. Feet 103 ROBERT ST. S.W.				I Individual				
	R LAND & IMPROVEMENTS	T	2	Residential	Taxable Total:	105,500	201,100	0	306,600
1006290	7910635 2 3 NE-1-20-3-5 5,500 Sq. Feet 105 ROBERT ST. S.W.				I Individual				
	R LAND & IMPROVEMENTS	T	2	Residential	Taxable Total:	105,500	196,900	0	302,400
1006300	7910635 2 4 NE-1-20-3-5 5,500 Sq. Feet 201 ROBERT ST. S.W.				I Individual				
	R LAND & IMPROVEMENTS	T	2	Residential	Taxable Total:	105,500	193,800	0	299,300
1006310	7910635 2 5 NE-1-20-3-5 5,500 Sq. Feet 203 ROBERT ST. S.W.				I Individual				
	R LAND & IMPROVEMENTS	T	2	Residential	Taxable Total:	105,500	196,000	0	301,500
1006320	7910635 2 6 NE-1-20-3-5 5,720 Sq. Feet 205 ROBERT ST. S.W.				I Individual				
	R LAND & IMPROVEMENTS	T	2	Residential	Taxable Total:	108,700	196,100	0	304,800
1006330	7910635 2 7 NE-1-20-3-5 5,720 Sq. Feet 207 ROBERT ST. S.W.				I Individual				
	R LAND & IMPROVEMENTS	T	2	Residential	Taxable Total:	108,700	200,500	0	309,200
1006340	7910635 2 8 NE-1-20-3-5 5,720 Sq. Feet 209 ROBERT ST. S.W.				I Individual				
	R LAND & IMPROVEMENTS	T	2	Residential	Taxable Total:	108,700	190,600	0	299,300
1006350	7910635 2 9 NE-1-20-3-5 6,270 Sq. Feet 211 ROBERT ST. S.W.				I Individual				
	R LAND & IMPROVEMENTS	T	2	Residential	Taxable Total:	113,900	166,800	0	280,700



## 2022 Assessment Roll for 2023 Taxation

Assessment Year: 2022  
Tax Year: 2023

Roll	Legal Address	Land	Impr.	Other	Total
1006360	0814709 2 9 NE-1-20-3-5 8,568 Sq. Feet 318 McLeod Crescent SW	Everwood Estates Phase 1C I Individual			
	R LAND & IMPROVEMENTS T 2 Residential	Taxable Total: 132,800	356,800	0	489,600
1006365	0814709 2 10 NE-1-20-3-5 6,202 Sq. Feet 320 McLeod Crescent SW	Everwood Estates Phase 1C I Individual			
	R LAND & IMPROVEMENTS T 2 Residential	Taxable Total: 121,600	286,600	0	408,200
1006370	0814709 2 11 NE-1-20-3-5 3,572 Sq. Feet 322A McLeod Crescent SW	Everwood Estates Phase 1C I Individual			
	R LAND & IMPROVEMENTS T 2 Residential	Taxable Total: 85,800	239,100	0	324,900
1006375	0814709 2 12 NE-1-20-3-5 3,808 Sq. Feet 322B McLeod Crescent SW	Everwood Estates Phase 1C I Individual			
	R LAND & IMPROVEMENTS T 2 Residential	Taxable Total: 91,900	251,300	0	343,200
1006380	0814709 2 13 NE-1-20-3-5 3,493 Sq. Feet 324A McLeod Crescent SW	Everwood Estates Phase 1C I Individual			
	R LAND & IMPROVEMENTS T 2 Residential	Taxable Total: 83,700	238,400	0	322,100
1006385	0814709 2 14 NE-1-20-3-5 3,493 Sq. Feet 324B McLeod Crescent SW	Everwood Estates Phase 1C I Individual			
	R LAND & IMPROVEMENTS T 2 Residential	Taxable Total: 83,700	238,400	0	322,100
1006390	0814709 2 15 NE-1-20-3-5 3,493 Sq. Feet 326A McLeod Crescent SW	Everwood Estates Phase 1C I Individual			
	R LAND & IMPROVEMENTS T 2 Residential	Taxable Total: 83,700	254,400	0	338,100
1006395	0814709 2 16 NE-1-20-3-5 3,493 Sq. Feet 326B McLeod Crescent SW	Everwood Estates Phase 1C I Individual			
	R LAND & IMPROVEMENTS T 2 Residential	Taxable Total: 83,700	247,600	0	331,300
1006400	0814709 2 17 NE-1-20-3-5 3,493 Sq. Feet 328A McLeod Crescent SW	Everwood Estates Phase 1C I Individual			
	R LAND & IMPROVEMENTS T 2 Residential	Taxable Total: 83,700	258,800	0	342,500
1006405	0814709 2 18 NE-1-20-3-5 3,493 Sq. Feet 328B McLeod Crescent SW	Everwood Estates Phase 1C I Individual			
	R LAND & IMPROVEMENTS T 2 Residential	Taxable Total: 83,700	223,200	0	306,900
1006410	0112321 2 11 NE-1-20-3-5 5,920 Sq. Feet 301 ROBERT STREET S.W.	Schmaus Meadows I Individual			
	R LAND & IMPROVEMENTS T 2 Residential	Taxable Total: 111,600	209,700	0	321,300



# 2022 Assessment Roll for 2023 Taxation

Assessment Year: 2022  
Tax Year: 2023

Roll	Legal Address					Land	Impr.	Other	Total
1006420	0112321 2 12 NE-1-20-3-5 5,920 Sq. Feet 303 ROBERT STREET S.W.				Schmaus Meadows I Individual				
	R LAND & IMPROVEMENTS	T	2	Residential	Taxable Total:	111,600	262,100	0	373,700
1006430	0112321 2 13 NE-1-20-3-5 5,920 Sq. Feet 305 ROBERT STREET S.W.				Schmaus Meadows I Individual				
	R LAND & IMPROVEMENTS	T	2	Residential	Taxable Total:	111,600	266,300	0	377,900
1006440	0112321 2 14 NE-1-20-3-5 5,920 Sq. Feet 307 ROBERT STREET S.W.				Schmaus Meadows I Individual				
	R LAND & IMPROVEMENTS	T	2	Residential	Taxable Total:	111,600	269,500	0	381,100
1006450	0112321 2 15 NE-1-20-3-5 5,920 Sq. Feet 309 ROBERT STREET S.W.				Schmaus Meadows I Individual				
	R LAND & IMPROVEMENTS	T	2	Residential	Taxable Total:	111,600	293,800	0	405,400
1006460	0112321 2 16 NE-1-20-3-5 5,920 Sq. Feet 311 ROBERT STREET S.W.				Schmaus Meadows I Individual				
	R LAND & IMPROVEMENTS	T	2	Residential	Taxable Total:	111,600	259,100	0	370,700
1006470	0112321 1 27 NE-1-20-3-5 5,718 Sq. Feet 302 ROBERT STREET S.W.				Schmaus Meadows I Individual				
	R LAND & IMPROVEMENTS	T	2	Residential	Taxable Total:	108,600	262,700	0	371,300
1006480	0112321 1 28 NE-1-20-3-5 5,827 Sq. Feet 304 ROBERT STREET S.W.				Schmaus Meadows I Individual				
	R LAND & IMPROVEMENTS	T	2	Residential	Taxable Total:	110,200	278,400	0	388,600
1006490	0112321 1 29 NE-1-20-3-5 5,827 Sq. Feet 306 ROBERT STREET S.W.				Schmaus Meadows I Individual				
	R LAND & IMPROVEMENTS	T	2	Residential	Taxable Total:	110,200	241,600	0	351,800
1006500	0112321 1 30 NE-1-20-3-5 5,827 Sq. Feet 308 ROBERT STREET S.W.				Schmaus Meadows I Individual				
	R LAND & IMPROVEMENTS	T	2	Residential	Taxable Total:	110,200	271,600	0	381,800
1006510	0112321 1 31 NE-1-20-3-5 5,827 Sq. Feet 310 ROBERT STREET S.W.				Schmaus Meadows I Individual				
	R LAND & IMPROVEMENTS	T	2	Residential	Taxable Total:	110,200	266,200	0	376,400
1006520	0112321 1 32 NE-1-20-3-5 5,827 Sq. Feet 312 ROBERT STREET S.W.				Schmaus Meadows I Individual				
	R LAND & IMPROVEMENTS	T	2	Residential	Taxable Total:	110,200	269,500	0	379,700



## 2022 Assessment Roll for 2023 Taxation

Assessment Year: 2022  
Tax Year: 2023

Roll	Legal Address						Land	Impr.	Other	Total
1006530	0112321 1 33 NE-1-20-3-5 301 RAYMOND CLOSE S.W.	6,113 Sq. Feet				Schmaus Meadows I Individual				
	R LAND & IMPROVEMENTS		T	2	Residential	Taxable Total:	113,200	288,800	0	402,000
1006540	0112321 1 34 NE-1-20-3-5 303 RAYMOND CLOSE S.W.	5,992 Sq. Feet				Schmaus Meadows I Individual				
	R LAND & IMPROVEMENTS		T	2	Residential	Taxable Total:	112,600	247,700	0	360,300
1006550	0112321 1 35 NE-1-20-3-5 305 RAYMOND CLOSE S.W.	5,992 Sq. Feet				Schmaus Meadows I Individual				
	R LAND & IMPROVEMENTS		T	2	Residential	Taxable Total:	112,600	219,700	0	332,300
1006560	0112321 1 36 NE-1-20-3-5 307 RAYMOND CLOSE S.W.	5,938 Sq. Feet				Schmaus Meadows I Individual				
	R LAND & IMPROVEMENTS		T	2	Residential	Taxable Total:	111,800	327,000	0	438,800
1006570	0112321 1 37 NE-1-20-3-5 309 RAYMOND CLOSE S.W.	5,533 Sq. Feet				Schmaus Meadows I Individual				
	R LAND & IMPROVEMENTS		T	2	Residential	Taxable Total:	106,000	247,200	0	353,200
1006580	0112321 1 38 NE-1-20-3-5 311 RAYMOND CLOSE S.W.	10,510 Sq. Feet				Schmaus Meadows I Individual				
	R LAND & IMPROVEMENTS		T	2	Residential	Taxable Total:	131,700	358,200	0	489,900
1006590	0112321 1 39 NE-1-20-3-5 313 RAYMOND CLOSE S.W.	10,764 Sq. Feet				Schmaus Meadows I Individual				
	R LAND & IMPROVEMENTS		T	2	Residential	Taxable Total:	132,100	343,900	0	476,000
1006600	0112321 1 40 NE-1-20-3-5 315 RAYMOND CLOSE S.W.	8,477 Sq. Feet				Schmaus Meadows I Individual				
	R LAND & IMPROVEMENTS		T	2	Residential	Taxable Total:	123,900	325,800	0	449,700
1006610	0112321 1 41 NE-1-20-3-5 317 RAYMOND CLOSE S.W.	8,181 Sq. Feet				Schmaus Meadows I Individual				
	R LAND & IMPROVEMENTS		T	2	Residential	Taxable Total:	122,600	252,600	0	375,200
1006620	0112321 1 42 NE-1-20-3-5 319 RAYMOND CLOSE S.W.	5,533 Sq. Feet				Schmaus Meadows I Individual				
	R LAND & IMPROVEMENTS		T	2	Residential	Taxable Total:	106,000	291,300	0	397,300
1006630	0112321 1 43 NE-1-20-3-5 321 RAYMOND CLOSE S.W.	5,954 Sq. Feet				Schmaus Meadows I Individual				
	R LAND & IMPROVEMENTS		T	2	Residential	Taxable Total:	112,000	246,500	0	358,500



# 2022 Assessment Roll for 2023 Taxation

Assessment Year: 2022  
Tax Year: 2023

Roll	Legal Address					Land	Impr.	Other	Total
1006640	0112321 1 44 NE-1-20-3-5 5,997 Sq. Feet 323 RAYMOND CLOSE S.W.				Schmaus Meadows I Individual				
	R LAND & IMPROVEMENTS	T	2	Residential	Taxable Total:	112,700	261,900	0	374,600
1006650	0112321 1 45 NE-1-20-3-5 5,997 Sq. Feet 325 RAYMOND CLOSE S.W.				Schmaus Meadows I Individual				
	R LAND & IMPROVEMENTS	T	2	Residential	Taxable Total:	112,700	260,200	0	372,900
1006660	0112321 1 46 NE-1-20-3-5 5,973 Sq. Feet 327 RAYMOND CLOSE S.W.				Schmaus Meadows I Individual				
	R LAND & IMPROVEMENTS	T	2	Residential	Taxable Total:	112,300	267,900	0	380,200
1006670	0112321 1 47 NE-1-20-3-5 5,511 Sq. Feet 301 JOHN STREET S.W.				Schmaus Meadows I Individual				
	R LAND & IMPROVEMENTS	T	2	Residential	Taxable Total:	105,700	236,900	0	342,600
1006680	0112321 1 48 NE-1-20-3-5 5,497 Sq. Feet 303 JOHN STREET S.W.				Schmaus Meadows I Individual				
	R LAND & IMPROVEMENTS	T	2	Residential	Taxable Total:	105,500	265,500	0	371,000
1006690	0112321 1 49 NE-1-20-3-5 5,497 Sq. Feet 305 JOHN STREET S.W.				Schmaus Meadows I Individual				
	R LAND & IMPROVEMENTS	T	2	Residential	Taxable Total:	105,500	283,900	0	389,400
1006700	0112321 1 50 NE-1-20-3-5 5,497 Sq. Feet 307 JOHN STREET S.W.				Schmaus Meadows I Individual				
	R LAND & IMPROVEMENTS	T	2	Residential	Taxable Total:	105,500	313,000	0	418,500
1006710	0112321 1 51 NE-1-20-3-5 5,497 Sq. Feet 309 JOHN STREET S.W.				Schmaus Meadows I Individual				
	R LAND & IMPROVEMENTS	T	2	Residential	Taxable Total:	105,500	303,400	0	408,900
1006720	0112321 1 52 NE-1-20-3-5 5,497 Sq. Feet 311 JOHN STREET S.W.				Schmaus Meadows I Individual				
	R LAND & IMPROVEMENTS	T	2	Residential	Taxable Total:	105,500	301,500	0	407,000
1006730	0312990 1 53 NE-1-20-3-5 6,831 Sq. Feet 313 John Street S.W.				Schmaus Meadows I Individual				
	R LAND & IMPROVEMENTS	T	2	Residential	Taxable Total:	116,500	335,400	0	451,900
1006740	0312990 1 54 NE-1-20-3-5 4,810 Sq. Feet 315 John Street SW				Schmaus Meadows I Individual				
	R LAND & IMPROVEMENTS	T	2	Residential	Taxable Total:	95,600	306,300	0	401,900



## 2022 Assessment Roll for 2023 Taxation

Assessment Year: 2022  
Tax Year: 2023

Roll	Legal Address					Land	Impr.	Other	Total
1006750	0312990 1 55 NE-1-20-3-5 4,864 Sq. Feet 317 John Street SW				Schmaus Meadows I Individual				
	R LAND & IMPROVEMENTS	T	2	Residential	Taxable Total:	96,400	275,400	0	371,800
1006760	0312990 1 56 NE-1-20-3-5 4,679 Sq. Feet 319 John Street SW				Schmaus Meadows I Individual				
	R LAND & IMPROVEMENTS	T	2	Residential	Taxable Total:	103,100	277,100	0	380,200
1006770	0312990 1 57 NE-1-20-3-5 4,782 Sq. Feet 320 John Street SW				Schmaus Meadows I Individual				
	R LAND & IMPROVEMENTS	T	2	Residential	Taxable Total:	95,200	279,800	0	375,000
1006780	0312990 1 58 NE-1-20-3-5 4,885 Sq. Feet 322 John Street SW				Schmaus Meadows I Individual				
	R LAND & IMPROVEMENTS	T	2	Residential	Taxable Total:	96,700	293,000	0	389,700
1006790	0312990 1 59 NE-1-20-3-5 5,624 Sq. Feet 324 John Street SW				Schmaus Meadows I Individual				
	R LAND & IMPROVEMENTS	T	2	Residential	Taxable Total:	107,300	263,900	0	371,200
1006800	0312990 1 60 NE-1-20-3-5 5,460 Sq. Feet 326 John Street SW				Schmaus Meadows I Individual				
	R LAND & IMPROVEMENTS	T	2	Residential	Taxable Total:	104,900	292,600	0	397,500
1006810	0312990 1 61MR NE-1-20-3-5 26,050 Sq. Feet 318 John Street SW				Schmaus Meadows (Play Ground) M Municipal				
1006820	NR LAND 0312990 1 62 NE-1-20-3-5 6,165 Sq. Feet 316 Robert Street SW	E	28	Municipal Reserve	Exempt Total:	156,000	0	0	156,000
	R LAND & IMPROVEMENTS	T	2	Residential	Taxable Total:	113,500	245,600	0	359,100
1006830	0312990 1 63 NE-1-20-3-5 5,827 Sq. Feet 314 Robert Street SW				Schmaus Meadows I Individual				
	R LAND & IMPROVEMENTS	T	2	Residential	Taxable Total:	110,200	263,700	0	373,900
1006840	0312990 2 17 NE-1-20-3-5 7,090 Sq. Feet 313 Robert Street SW				Schmaus Meadows I Individual				
	R LAND & IMPROVEMENTS	T	2	Residential	Taxable Total:	117,600	285,100	0	402,700
1006850	0312990 2 18 NE-1-20-3-5 7,199 Sq. Feet 315 Robert Street SW				Schmaus Meadows I Individual				
	R LAND & IMPROVEMENTS	T	2	Residential	Taxable Total:	118,100	267,000	0	385,100



# 2022 Assessment Roll for 2023 Taxation

Assessment Year: 2022  
Tax Year: 2023

Roll	Legal Address					Land	Impr.	Other	Total
1006860	0312990 2 19 NE-1-20-3-5 7,199 Sq. Feet 317 Robert Street SW				Schmaus Meadows I Individual				
	R LAND & IMPROVEMENTS	T	2	Residential	Taxable Total:	118,100	252,600	0	370,700
1006870	0312990 2 20 NE-1-20-3-5 7,090 Sq. Feet 319 Robert Street SW				Schmaus Meadows I Individual				
	R LAND & IMPROVEMENTS	T	2	Residential	Taxable Total:	117,600	285,600	0	403,200
1006880	0312990 4 6 NE-1-20-3-5 5,634 Sq. Feet 411 John Street SW				Schmaus Meadows I Individual				
	R LAND & IMPROVEMENTS	T	2	Residential	Taxable Total:	107,400	251,900	0	359,300
1006890	0312990 4 5 NE-1-20-3-5 5,742 Sq. Feet 409 John Street SW				Schmaus Meadows I Individual				
	R LAND & IMPROVEMENTS	T	2	Residential	Taxable Total:	109,000	278,600	0	387,600
1006900	0312990 4 4 NE-1-20-3-5 5,742 Sq. Feet 407 John Street SW				Schmaus Meadows I Individual				
	R LAND & IMPROVEMENTS	T	2	Residential	Taxable Total:	109,000	232,000	0	341,000
1006910	0312990 4 3 NE-1-20-3-5 5,742 Sq. Feet 405 John Street SW				Schmaus Meadows I Individual				
	R LAND & IMPROVEMENTS	T	2	Residential	Taxable Total:	109,000	243,100	0	352,100
1006920	0312990 4 2 NE-1-20-3-5 5,742 Sq. Feet 403 John Street SW				Schmaus Meadows I Individual				
	R LAND & IMPROVEMENTS	T	2	Residential	Taxable Total:	109,000	245,200	0	354,200
1006930	0312990 4 1 NE-1-20-3-5 7,120 Sq. Feet 401 John Street SW				Schmaus Meadows I Individual				
	R LAND & IMPROVEMENTS	T	2	Residential	Taxable Total:	117,800	269,100	0	386,900
1006940	0312990 5 1 NE-1-20-3-5 7,970 Sq. Feet 323 John Street SW				Schmaus Meadows I Individual				
	R LAND & IMPROVEMENTS	T	2	Residential	Taxable Total:	121,600	272,100	0	393,700
1006945	1112685 5 18 NE-1-20-3-5 16,733 Sq. Feet 321 John Street SW				East of Robert Street I Individual				
	R LAND	T	1	Residential Vacant	Taxable Total:	151,200	0	0	151,200
1006950	0312990 2 21 NE-1-20-3-5 33,498 Sq. Feet 328 John Street SW				Schmaus Meadows M Municipal				
	NR LAND	E	10	Municipal Public Lands-Exempt	Exempt Total:	165,400	0	0	165,400





## 2022 Assessment Roll for 2023 Taxation

Assessment Year: 2022  
Tax Year: 2023

Roll	Legal Address					Land	Impr.	Other	Total
1006960	0312990 5 5 NE-1-20-3-5 10,629 Sq. Feet 403 Robert Street SW				Schmaus Meadows I Individual				
	R LAND & IMPROVEMENTS	T	2	Residential	Taxable Total:	131,900	277,200	0	409,100
1006970	0312990 5 6 NE-1-20-3-5 8,380 Sq. Feet 405 Robert Street SW				Schmaus Meadows I Individual				
	R LAND & IMPROVEMENTS	T	2	Residential	Taxable Total:	123,500	284,700	0	408,200
1006980	0312990 5 7 NE-1-20-3-5 7,229 Sq. Feet 407 Robert Street SW				Schmaus Meadows I Individual				
	R LAND & IMPROVEMENTS	T	2	Residential	Taxable Total:	130,100	350,400	0	480,500
1006990	0312990 5 8 NE-1-20-3-5 7,263 Sq. Feet 409 Robert Street SW				Schmaus Meadows I Individual				
	R LAND & IMPROVEMENTS	T	2	Residential	Taxable Total:	126,700	354,900	0	481,600
1007000	0312990 3 1 NE-1-20-3-5 10,470 Sq. Feet 402 Sunrise Hill SW				Schmaus Meadows I Individual				
	R LAND & IMPROVEMENTS	T	2	Residential	Taxable Total:	131,600	274,500	0	406,100
1007010	0312990 3 2 NE-1-20-3-5 5,903 Sq. Feet 404 Sunrise Hill SW				Schmaus Meadows I Individual				
	R LAND & IMPROVEMENTS	T	2	Residential	Taxable Total:	111,300	284,700	0	396,000
1007020	0312990 3 3 NE-1-20-3-5 5,544 Sq. Feet 406 Sunrise Hill SW				Schmaus Meadows I Individual				
	R LAND & IMPROVEMENTS	T	2	Residential	Taxable Total:	106,100	293,700	0	399,800
1007030	0312990 4 7 NE-1-20-3-5 6,085 Sq. Feet 403 Sunrise Hill SW				Schmaus Meadows I Individual				
	R LAND & IMPROVEMENTS	T	2	Residential	Taxable Total:	113,100	258,300	0	371,400
1007040	0312990 4 8 NE-1-20-3-5 5,495 Sq. Feet 405 Sunrise Hill SW				Schmaus Meadows I Individual				
	R LAND & IMPROVEMENTS	T	2	Residential	Taxable Total:	105,400	291,400	0	396,800
1007050	0614733 3 4 NE-1-20-3-5 5,491 Sq. Feet 408 SUNRISE HILL S.W.				SCHMAUS MEADOWS PHASE 4 I Individual				
	R LAND & IMPROVEMENTS	T	2	Residential	Taxable Total:	113,300	293,700	0	407,000
1007060	0614733 4 9 NE-1-20-3-5 5,496 Sq. Feet 407 SUNRISE HILL S.W.				SCHMAUS MEADOWS PHASE 4 I Individual				
	R LAND & IMPROVEMENTS	T	2	Residential	Taxable Total:	113,300	252,000	0	365,300



## 2022 Assessment Roll for 2023 Taxation

Assessment Year: 2022  
Tax Year: 2023

Roll	Legal Address				Land	Impr.	Other	Total
1007070	0614733 3 5 NE-1-20-3-5 5,496 Sq. Feet 410 SUNRISE HILL S.W.				SCHMAUS MEADOWS PHASE 4 I Individual			
	R LAND & IMPROVEMENTS	T	2	Residential	Taxable Total:	113,300	316,900	0 430,200
1007080	0614733 4 10 NE-1-20-3-5 5,496 Sq. Feet 409 SUNRISE HILL S.W.				SCHMAUS MEADOWS PHASE 4 I Individual			
	R LAND & IMPROVEMENTS	T	2	Residential	Taxable Total:	113,300	259,500	0 372,800
1007090	0614733 3 6 NE-1-20-3-5 5,496 Sq. Feet 412 SUNRISE HILL S.W.				SCHMAUS MEADOWS PHASE 4 I Individual			
	R LAND & IMPROVEMENTS	T	2	Residential	Taxable Total:	113,300	276,100	0 389,400
1007100	0614733 4 11 NE-1-20-3-5 5,496 Sq. Feet 411 SUNRISE HILL S.W.				SCHMAUS MEADOWS PHASE 4 I Individual			
	R LAND & IMPROVEMENTS	T	2	Residential	Taxable Total:	113,300	256,400	0 369,700
1007110	0614733 3 7 NE-1-20-3-5 8,243 Sq. Feet 414 SUNRISE HILL S.W.				SCHMAUS MEADOWS PHASE 4 I Individual			
	R LAND & IMPROVEMENTS	T	2	Residential	Taxable Total:	131,200	318,800	0 450,000
1007120	0614733 4 12 NE-1-20-3-5 5,496 Sq. Feet 413 SUNRISE HILL S.W.				SCHMAUS MEADOWS PHASE 4 I Individual			
	R LAND & IMPROVEMENTS	T	2	Residential	Taxable Total:	113,300	265,000	0 378,300
1007140	0614733 4 13 NE-1-20-3-5 5,496 Sq. Feet 415 SUNRISE HILL S.W.				SCHMAUS MEADOWS PHASE 4 I Individual			
	R LAND & IMPROVEMENTS	T	2	Residential	Taxable Total:	113,300	280,300	0 393,600
1007150	0614733 3 8 NE-1-20-3-5 8,243 Sq. Feet 418 SUNRISE HILL S.W.				SCHMAUS MEADOWS PHASE 4 I Individual			
	R LAND & IMPROVEMENTS	T	2	Residential	Taxable Total:	131,200	315,700	0 446,900
1007160	0614733 4 14 NE-1-20-3-5 5,496 Sq. Feet 417 SUNRISE HILL S.W.				SCHMAUS MEADOWS PHASE 4 I Individual			
	R LAND & IMPROVEMENTS	T	2	Residential	Taxable Total:	113,300	284,600	0 397,900
1007170	0614733 3 9 NE-1-20-3-5 5,496 Sq. Feet 420 SUNRISE HILL S.W.				SCHMAUS MEADOWS PHASE 4 I Individual			
	R LAND & IMPROVEMENTS	T	2	Residential	Taxable Total:	113,300	282,000	0 395,300
1007180	0614733 4 15 NE-1-20-3-5 5,496 Sq. Feet 419 SUNRISE HILL S.W.				SCHMAUS MEADOWS PHASE 4 I Individual			
	R LAND & IMPROVEMENTS	T	2	Residential	Taxable Total:	113,300	288,500	0 401,800



## 2022 Assessment Roll for 2023 Taxation

Assessment Year: 2022  
Tax Year: 2023

Roll	Legal Address	Land	Impr.	Other	Total
1007190	0614733 3 10 NE-1-20-3-5 5,496 Sq. Feet 422 SUNRISE HILL S.W.	SCHMAUS MEADOWS PHASE 4 I Individual			
	R LAND & IMPROVEMENTS T 2 Residential	Taxable Total: 113,300	323,200	0	436,500
1007200	0614733 4 16 NE-1-20-3-5 5,496 Sq. Feet 421 SUNRISE HILL S.W.	SCHMAUS MEADOWS PHASE 4 I Individual			
	R LAND & IMPROVEMENTS T 2 Residential	Taxable Total: 113,300	277,300	0	390,600
1007210	0614733 3 11 NE-1-20-3-5 5,496 Sq. Feet 424 SUNRISE HILL S.W.	SCHMAUS MEADOWS PHASE 4 I Individual			
	R LAND & IMPROVEMENTS T 2 Residential	Taxable Total: 113,300	321,600	0	434,900
1007220	0614733 4 17 NE-1-20-3-5 5,366 Sq. Feet 423 SUNRISE HILL S.W.	SCHMAUS MEADOWS PHASE 4 I Individual			
	R LAND & IMPROVEMENTS T 2 Residential	Taxable Total: 111,500	328,400	0	439,900
1007230	0614733 3 12 NE-1-20-3-5 5,496 Sq. Feet 502 SUNRISE HILL S.W.	SCHMAUS MEADOWS PHASE 4 I Individual			
	R LAND & IMPROVEMENTS T 2 Residential	Taxable Total: 113,300	292,300	0	405,600
1007240	0614733 3 13 NE-1-20-3-5 5,496 Sq. Feet 504 SUNRISE HILL S.W.	SCHMAUS MEADOWS PHASE 4 I Individual			
	R LAND & IMPROVEMENTS T 2 Residential	Taxable Total: 113,300	293,500	0	406,800
1007250	0614733 3 43 NE-1-20-3-5 5,370 Sq. Feet 501 SUNRISE HILL S.W.	SCHMAUS MEADOWS PHASE 4 I Individual			
	R LAND & IMPROVEMENTS T 2 Residential	Taxable Total: 117,100	326,300	0	443,400
1007260	0614733 3 14 NE-1-20-3-5 5,496 Sq. Feet 506 SUNRISE HILL S.W.	SCHMAUS MEADOWS PHASE 4 I Individual			
	R LAND & IMPROVEMENTS T 2 Residential	Taxable Total: 113,300	300,100	0	413,400
1007270	0614733 3 42 NE-1-20-3-5 5,481 Sq. Feet 503 SUNRISE HILL S.W.	SCHMAUS MEADOWS PHASE 4 I Individual			
	R LAND & IMPROVEMENTS T 2 Residential	Taxable Total: 124,400	366,500	0	490,900
1007280	0614733 3 15 NE-1-20-3-5 5,496 Sq. Feet 508 SUNRISE HILL S.W.	SCHMAUS MEADOWS PHASE 4 I Individual			
	R LAND & IMPROVEMENTS T 2 Residential	Taxable Total: 113,300	329,300	0	442,600
1007290	0614733 3 41 NE-1-20-3-5 5,481 Sq. Feet 505 SUNRISE HILL S.W.	SCHMAUS MEADOWS PHASE 4 I Individual			
	R LAND & IMPROVEMENTS T 2 Residential	Taxable Total: 130,100	369,800	0	499,900



# 2022 Assessment Roll for 2023 Taxation

Assessment Year: 2022  
Tax Year: 2023

Roll	Legal Address	Land	Impr.	Other	Total
1007300	0614733 3 16 NE-1-20-3-5 5,496 Sq. Feet 510 SUNRISE HILL S.W.	SCHMAUS MEADOWS PHASE 4 I Individual			
	R LAND & IMPROVEMENTS T 2 Residential	Taxable Total: 113,300	312,400	0	425,700
1007310	0614733 3 40 NE-1-20-3-5 5,481 Sq. Feet 507 SUNRISE HILL S.W.	SCHMAUS MEADOWS PHASE 4 I Individual			
	R LAND & IMPROVEMENTS T 2 Residential	Taxable Total: 124,400	275,900	0	400,300
1007320	0614733 3 17 NE-1-20-3-5 5,496 Sq. Feet 512 SUNRISE HILL S.W.	SCHMAUS MEADOWS PHASE 4 I Individual			
	R LAND & IMPROVEMENTS T 2 Residential	Taxable Total: 113,300	338,300	0	451,600
1007330	0614733 3 39 NE-1-20-3-5 5,370 Sq. Feet 509 SUNRISE HILL S.W.	SCHMAUS MEADOWS PHASE 4 I Individual			
	R LAND & IMPROVEMENTS T 2 Residential	Taxable Total: 117,100	352,900	0	470,000
1007340	0614733 3 18 NE-1-20-3-5 5,496 Sq. Feet 514 SUNRISE HILL S.W.	SCHMAUS MEADOWS PHASE 4 I Individual			
	R LAND & IMPROVEMENTS T 2 Residential	Taxable Total: 113,300	292,100	0	405,400
1007350	0614733 3 38 NE-1-20-3-5 8,320 Sq. Feet 615 SUNRISE CLOSE S.W.	SCHMAUS MEADOWS PHASE 4 I Individual			
	R LAND & IMPROVEMENTS T 2 Residential	Taxable Total: 131,600	344,900	0	476,500
1007360	0614733 3 19 NE-1-20-3-5 5,496 Sq. Feet 516 SUNRISE HILL S.W.	SCHMAUS MEADOWS PHASE 4 I Individual			
	R LAND & IMPROVEMENTS T 2 Residential	Taxable Total: 113,300	319,300	0	432,600
1007370	0614733 3 37 NE-1-20-3-5 10,220 Sq. Feet 613 SUNRISE CLOSE S.W.	SCHMAUS MEADOWS PHASE 4 I Individual			
	R LAND & IMPROVEMENTS T 2 Residential	Taxable Total: 154,000	323,200	0	477,200
1007380	0614733 3 20 NE-1-20-3-5 5,496 Sq. Feet 602 SUNRISE HILL S.W.	SCHMAUS MEADOWS PHASE 4 I Individual			
	R LAND & IMPROVEMENTS T 2 Residential	Taxable Total: 113,300	381,900	0	495,200
1007390	0614733 3 36 NE-1-20-3-5 6,230 Sq. Feet 611 SUNRISE CLOSE S.W.	SCHMAUS MEADOWS PHASE 4 I Individual			
	R LAND & IMPROVEMENTS T 2 Residential	Taxable Total: 146,000	408,700	0	554,700
1007400	0614733 3 21 NE-1-20-3-5 5,496 Sq. Feet 604 SUNRISE HILL S.W.	SCHMAUS MEADOWS PHASE 4 I Individual			
	R LAND & IMPROVEMENTS T 2 Residential	Taxable Total: 113,300	299,300	0	412,600



## 2022 Assessment Roll for 2023 Taxation

Assessment Year: 2022  
Tax Year: 2023

Roll	Legal Address	Land	Impr.	Other	Total
1007410	0614733 3 35 NE-1-20-3-5 9,452 Sq. Feet 609 SUNRISE CLOSE S.W.	SCHMAUS MEADOWS PHASE 4 I Individual			
	R LAND & IMPROVEMENTS T 2 Residential	Taxable Total: 137,000	391,200	0	528,200
1007420	0614733 3 34 NE-1-20-3-5 9,370 Sq. Feet 607 SUNRISE CLOSE S.W.	SCHMAUS MEADOWS PHASE 4 I Individual			
	R LAND & IMPROVEMENTS T 2 Residential	Taxable Total: 163,900	344,800	0	508,700
1007430	0614733 3 33 NE-1-20-3-5 8,150 Sq. Feet 605 SUNRISE CLOSE S.W.	SCHMAUS MEADOWS PHASE 4 I Individual			
	R LAND & IMPROVEMENTS T 2 Residential	Taxable Total: 130,800	368,000	0	498,800
1007440	0614733 3 32 NE-1-20-3-5 6,700 Sq. Feet 603 SUNRISE CLOSE S.W.	SCHMAUS MEADOWS PHASE 4 I Individual			
	R LAND & IMPROVEMENTS T 2 Residential	Taxable Total: 123,900	420,100	0	544,000
1007450	0614733 3 22 NE-1-20-3-5 5,496 Sq. Feet 606 Sunrise Hill S.W.	SCHMAUS MEADOWS PHASE 4 I Individual			
	R LAND & IMPROVEMENTS T 2 Residential	Taxable Total: 113,300	366,600	0	479,900
1007460	0614733 3 31 NE-1-20-3-5 6,205 Sq. Feet 624 SUNRISE HILL S.W.	SCHMAUS MEADOWS PHASE 4 I Individual			
	R LAND & IMPROVEMENTS T 2 Residential	Taxable Total: 121,600	381,300	0	502,900
1007470	0614733 3 23 NE-1-20-3-5 5,496 Sq. Feet 608 SUNRISE HILL S.W.	SCHMAUS MEADOWS PHASE 4 I Individual			
	R LAND & IMPROVEMENTS T 2 Residential	Taxable Total: 113,300	376,600	0	489,900
1007480	0614733 3 30 NE-1-20-3-5 10,570 Sq. Feet 622 SUNRISE HILL S.W.	SCHMAUS MEADOWS PHASE 4 I Individual			
	R LAND & IMPROVEMENTS T 2 Residential	Taxable Total: 168,800	415,600	0	584,400
1007490	0614733 3 24 NE-1-20-3-5 5,496 Sq. Feet 610 SUNRISE HILL S.W.	SCHMAUS MEADOWS PHASE 4 I Individual			
	R LAND & IMPROVEMENTS T 2 Residential	Taxable Total: 113,300	312,600	0	425,900
1007500	0614733 3 29 NE-1-20-3-5 9,958 Sq. Feet 620 SUNRISE HILL S.W.	SCHMAUS MEADOWS PHASE 4 I Individual			
	R LAND & IMPROVEMENTS T 2 Residential	Taxable Total: 167,200	439,500	0	606,700
1007510	0614733 3 25 NE-1-20-3-5 7,744 Sq. Feet 612 SUNRISE HILL S.W.	SCHMAUS MEADOWS PHASE 4 I Individual			
	R LAND & IMPROVEMENTS T 2 Residential	Taxable Total: 141,800	389,500	0	531,300



## 2022 Assessment Roll for 2023 Taxation

Assessment Year: 2022  
Tax Year: 2023

Roll	Legal Address	Land	Impr.	Other	Total
1007520	0614733 3 28 NE-1-20-3-5 11,169 Sq. Feet 618 SUNRISE HILL S.W.	SCHMAUS MEADOWS PHASE 4 I Individual			
	R LAND & IMPROVEMENTS T 2 Residential	Taxable Total: 177,100	385,500	0	562,600
1007530	0614733 3 26 NE-1-20-3-5 14,780 Sq. Feet 614 SUNRISE HILL S.W.	SCHMAUS MEADOWS PHASE 4 I Individual			
	R LAND & IMPROVEMENTS T 2 Residential	Taxable Total: 177,500	404,600	0	582,100
1007540	0614733 3 27 NE-1-20-3-5 11,886 Sq. Feet 616 SUNRISE HILL S.W.	SCHMAUS MEADOWS PHASE 4 I Individual			
	R LAND & IMPROVEMENTS T 2 Residential	Taxable Total: 171,500	384,400	0	555,900
1007550	0610785 6 16 NE-1-20-3-5 6,120 Sq. Feet 526 Sunrise Way S.W.	Schmaus Meadows Phase 3B I Individual			
	R LAND & IMPROVEMENTS T 2 Residential	Taxable Total: 127,200	313,500	0	440,700
1007560	0610785 6 15 NE-1-20-3-5 6,159 Sq. Feet 528 Sunrise Way S.W.	Schmaus Meadows Phase 3B I Individual			
	R LAND & IMPROVEMENTS T 2 Residential	Taxable Total: 121,400	360,000	0	481,400
1007570	0610785 6 14 NE-1-20-3-5 7,110 Sq. Feet 530 Sunrise Way S.W.	Schmaus Meadows Phase 3B I Individual			
	R LAND & IMPROVEMENTS T 2 Residential	Taxable Total: 125,900	268,500	0	394,400
1007580	0610785 6 13 NE-1-20-3-5 7,545 Sq. Feet 532 Sunrise Way S.W.	Schmaus Meadows Phase 3B I Individual			
	R LAND & IMPROVEMENTS T 2 Residential	Taxable Total: 127,900	292,800	0	420,700
1007590	0510162 6 12 NE-1-20-3-5 6,160 Sq. Feet 534 SUNRISE WAY S.W.	SCHMAUS MEADOWS PHASE 3 I Individual			
	R LAND & IMPROVEMENTS T 2 Residential	Taxable Total: 113,400	291,800	0	405,200
1007600	0510162 4 18 NE-1-20-3-5 5,362 Sq. Feet 524 SUNRISE WAY S.W.	SCHMAUS MEADOWS PHASE 3 I Individual			
	R LAND & IMPROVEMENTS T 2 Residential	Taxable Total: 103,500	306,500	0	410,000
1007610	0510162 6 11 NE-1-20-3-5 5,331 Sq. Feet 536 SUNRISE WAY S.W.	SCHMAUS MEADOWS PHASE 3 I Individual			
	R LAND & IMPROVEMENTS T 2 Residential	Taxable Total: 103,100	267,200	0	370,300
1007620	0510162 4 19 NE-1-20-3-5 5,497 Sq. Feet 522 SUNRISE WAY S.W.	SCHMAUS MEADOWS PHASE 3 I Individual			
	R LAND & IMPROVEMENTS T 2 Residential	Taxable Total: 105,500	230,500	0	336,000



## 2022 Assessment Roll for 2023 Taxation

Assessment Year: 2022  
Tax Year: 2023

Roll	Legal Address	Land	Impr.	Other	Total
1007630	0510162 6 10 NE-1-20-3-5 5,496 Sq. Feet 538 SUNRISE WAY S.W.	SCHMAUS MEADOWS PHASE 3 I Individual			
	R LAND & IMPROVEMENTS T 2 Residential	Taxable Total: 105,500	271,100	0	376,600
1007640	0510162 4 20 NE-1-20-3-5 5,497 Sq. Feet 520 SUNRISE WAY S.W.	SCHMAUS MEADOWS PHASE 3 I Individual			
	R LAND & IMPROVEMENTS T 2 Residential	Taxable Total: 105,500	293,900	0	399,400
1007650	0510162 6 9 NE-1-20-3-5 5,496 Sq. Feet 540 SUNRISE WAY S.W.	SCHMAUS MEADOWS PHASE 3 I Individual			
	R LAND & IMPROVEMENTS T 2 Residential	Taxable Total: 105,500	287,600	0	393,100
1007660	0510162 4 21 NE-1-20-3-5 5,497 Sq. Feet 518 SUNRISE WAY S.W.	SCHMAUS MEADOW PHASE 3 I Individual			
	R LAND & IMPROVEMENTS T 2 Residential	Taxable Total: 105,500	263,800	0	369,300
1007670	0510162 6 8 NE-1-20-3-5 5,496 Sq. Feet 542 SUNRISE WAY S.W.	SCHMAUS MEADOWS PHASE 3 I Individual			
	R LAND & IMPROVEMENTS T 2 Residential	Taxable Total: 105,500	251,400	0	356,900
1007680	0510162 4 22 NE-1-20-3-5 5,331 Sq. Feet 516 SUNRISE WAY S.W.	SCHMAUS MEADOWS PHASE 3 I Individual			
	R LAND & IMPROVEMENTS T 2 Residential	Taxable Total: 103,100	295,800	0	398,900
1007690	0510162 6 7 NE-1-20-3-5 5,386 Sq. Feet 544 SUNRISE WAY S.W.	SCHMAUS MEADOWS PHASE 3 I Individual			
	R LAND & IMPROVEMENTS T 2 Residential	Taxable Total: 103,900	298,200	0	402,100
1007700	0510162 4 23 NE-1-20-3-5 5,512 Sq. Feet 514 SUNRISE WAY S.W.	SCHMAUS MEADOWS PHASE 3 I Individual			
	R LAND & IMPROVEMENTS T 2 Residential	Taxable Total: 105,700	254,800	0	360,500
1007710	0510162 4 24 NE-1-20-3-5 9,562 Sq. Feet 512 SUNRISE WAY S.W.	SCHMAUS MEADOWS PHASE 3 I Individual			
	R LAND & IMPROVEMENTS T 2 Residential	Taxable Total: 128,800	360,500	0	489,300
1007720	0510162 4 25 NE-1-20-3-5 7,424 Sq. Feet 510 SUNRISE WAY S.W.	SCHMAUS MEADOWS PHASE 3 I Individual			
	R LAND & IMPROVEMENTS T 2 Residential	Taxable Total: 119,200	292,500	0	411,700
1007730	0510162 4 26 NE-1-20-3-5 5,430 Sq. Feet 508 SUNRISE WAY S.W.	SCHMAUS MEADOWS PHASE 3 I Individual			
	R LAND & IMPROVEMENTS T 2 Residential	Taxable Total: 104,500	263,300	0	367,800



# 2022 Assessment Roll for 2023 Taxation

Assessment Year: 2022  
Tax Year: 2023

Roll	Legal Address	Land	Impr.	Other	Total
1007740	0510162 4 27 NE-1-20-3-5 5,739 Sq. Feet 506 SUNRISE WAY S.W.	SCHMAUS MEADOWS PHASE 3 I Individual			
	R LAND & IMPROVEMENTS T 2 Residential	Taxable Total: 108,900	267,700	0	376,600
1007750	0510162 4 28 NE-1-20-3-5 5,970 Sq. Feet 504 SUNRISE WAY S.W.	SCHMAUS MEADOWS PHASE 3 I Individual			
	R LAND & IMPROVEMENTS T 2 Residential	Taxable Total: 112,300	271,400	0	383,700
1007760	0510162 4 29 NE-1-20-3-5 7,600 Sq. Feet 502 SUNRISE WAY S.W.	SCHMAUS MEADOWS PHASE 3 I Individual			
	R LAND & IMPROVEMENTS T 2 Residential	Taxable Total: 120,000	263,100	0	383,100
1007770	0510162 6 6 NE-1-20-3-5 5,274 Sq. Feet 502 ROBERT STREET S.W.	SCHMAUS MEADOWS PHASE 3 I Individual			
	R LAND & IMPROVEMENTS T 2 Residential	Taxable Total: 102,300	291,400	0	393,700
1007780	0510162 6 5 NE-1-20-3-5 5,496 Sq. Feet 504 ROBERT STREET S.W.	SCHMAUS MEADOWS PHASE 3 I Individual			
	R LAND & IMPROVEMENTS T 2 Residential	Taxable Total: 105,500	285,600	0	391,100
1007790	0510162 5 9 NE-1-20-3-5 7,528 Sq. Feet 501 ROBERT STREET S.W.	SCHMAUS MEADOWS PHASE 3 I Individual			
	R LAND & IMPROVEMENTS T 2 Residential	Taxable Total: 131,600	346,100	0	477,700
1007800	0510162 5 10 NE-1-20-3-5 7,807 Sq. Feet 503 ROBERT STREET S.W.	SCHMAUS MEADOWS PHASE 3 I Individual			
	R LAND & IMPROVEMENTS T 2 Residential	Taxable Total: 120,900	337,100	0	458,000
1007810	0510162 6 4 NE-1-20-3-5 5,496 Sq. Feet 506 ROBERT STREET S.W.	SCHMAUS MEADOWS PHASE 3 I Individual			
	R LAND & IMPROVEMENTS T 2 Residential	Taxable Total: 105,500	274,300	0	379,800
1007820	0510162 5 11 NE-1-20-3-5 7,528 Sq. Feet 505 ROBERT STREET S.W.	SCHMAUS MEADOWS PHASE 3 I Individual			
	R LAND & IMPROVEMENTS T 2 Residential	Taxable Total: 119,600	345,000	0	464,600
1007830	0510162 6 3 NE-1-20-3-5 5,496 Sq. Feet 508 ROBERT STREET S.W.	SCHMAUS MEADOWS PHASE 3 I Individual			
	R LAND & IMPROVEMENTS T 2 Residential	Taxable Total: 105,500	250,900	0	356,400
1007840	0510162 5 12 NE-1-20-3-5 7,807 Sq. Feet 507 ROBERT STREET S.W.	SCHMAUS MEADOWS PHASE 3 I Individual			
	R LAND & IMPROVEMENTS T 2 Residential	Taxable Total: 120,900	332,500	0	453,400





## 2022 Assessment Roll for 2023 Taxation

Assessment Year: 2022  
Tax Year: 2023

Roll	Legal Address					Land	Impr.	Other	Total
1007850	0510162 6 2 NE-1-20-3-5 5,496 Sq. Feet 510 ROBERT STREET S.W.					SCHMAUS MEADOWS PHASE 3 I Individual			
	R LAND & IMPROVEMENTS	T	2	Residential	Taxable Total:	105,500	262,500	0	368,000
1007860	0510162 5 13 NE-1-20-3-5 7,532 Sq. Feet 509 ROBERT STREET S.W.					SCHMAUS MEADOWS PHASE 3 I Individual			
	R LAND & IMPROVEMENTS	T	2	Residential	Taxable Total:	119,600	309,600	0	429,200
1007870	0510162 6 1 NE-1-20-3-5 5,429 Sq. Feet 512 ROBERT STREET S.W.					SCHMAUS MEADOWS PHASE 3 I Individual			
	R LAND & IMPROVEMENTS	T	2	Residential	Taxable Total:	109,700	293,500	0	403,200
1007880	0510162 5 14 NE-1-20-3-5 8,669 Sq. Feet 511 ROBERT STREET S.W.					SCHMAUS MEADOWS PHASE 3 I Individual			
	R LAND & IMPROVEMENTS	T	2	Residential	Taxable Total:	124,800	349,000	0	473,800
1007890	0610785 6 17 NE-1-20-3-5 6,087 Sq. Feet 514 Robert Street S.W.					Schmaus Meadows Phase 3B I Individual			
	R LAND & IMPROVEMENTS	T	2	Residential	Taxable Total:	121,000	362,400	0	483,400
1007900	0510162 5 15PUL NE-1-20-3-5 2.03 Acres 605 ROBERT STREET S.W.					SCHMAUS MEADOWS PHASE 3 M Municipal			
	NR LAND	E	28	Municipal Reserve	Exempt Total:	241,800	0	0	241,800
1007910	0610785 6 18 NE-1-20-3-5 5,750 Sq. Feet 516 Robert Street S.W.					Schmaus Meadows Phase 3B I Individual			
	R LAND & IMPROVEMENTS	T	2	Residential	Taxable Total:	117,000	223,400	0	340,400
1007920	0610785 6 19 NE-1-20-3-5 5,742 Sq. Feet 518 Robert Street S.W.					Schmaus Meadows Phase 3B I Individual			
	R LAND & IMPROVEMENTS	T	2	Residential	Taxable Total:	116,900	264,300	0	381,200
1007930	0610785 6 20 NE-1-20-3-5 5,774 Sq. Feet 520 Robert Street S.W.					Schmaus Meadows Phase 3B I Individual			
	R LAND & IMPROVEMENTS	T	2	Residential	Taxable Total:	117,400	245,400	0	362,800
1007940	0614733 6 22 NE-1-20-3-5 5,090 Sq. Feet 522 Robert Street S.W.					Schmaus Meadows Phase 3B I Individual			
	R LAND & IMPROVEMENTS	T	2	Residential	Taxable Total:	107,500	313,000	0	420,500
1007960	0614733 5 16ER NE-1-20-3-5 1.04 Acres 609 ROBERT STREET S.W.					SCHMAUS MEADOWS PHASE 4 M Municipal			
	NR LAND	E	28	Municipal Reserve	Exempt Total:	192,200	0	0	192,200



# 2022 Assessment Roll for 2023 Taxation

Assessment Year: 2022  
Tax Year: 2023

Roll	Legal Address					Land	Impr.	Other	Total
1007980	0614733 5 17MR NE-1-20-3-5 1.01 Acres 613 ROBERT STREET S.W.				SCHMAUS MEADOWS PHASE 4 M Municipal				
	NR LAND	E	28	Municipal Reserve	Exempt Total:	191,600	0	0	191,600
1100010	954GV 1 1 NW-6-20-2-5 13,600 Sq. Feet 205 SUNSET BLVD. S.E.				C Corporation				
	NR LAND & IMPROVEMENTS	T	4	Industrial Improved	Taxable Total:	169,800	204,000	0	373,800
1100020	954GV 1 2 NW-6-20-2-5 13,600 Sq. Feet 201 SUNSET BLVD. S.E.				I Individual				
	R LAND & IMPROVEMENTS	T	2	Residential	Taxable Total:	124,100	122,800	0	246,900
1100030	954GV 1 3 NW-6-20-2-5 1.07 Acres 121 SUNSET BLVD. S.E.				Legion Hall P Provincial				
	NR LAND & IMPROVEMENTS	T	3	Commercial		25,010	16,480	0	41,490
	NR	E	30	Legion		225,090	148,320	0	373,410
					Totals:	250,100	164,800	0	414,900
1100040	954GV 1 4 NW-6-20-2-5 16,000 Sq. Feet 117 SUNSET BLVD. S.E.				I Individual				
	NR LAND & IMPROVEMENTS	T	3	Commercial	Taxable Total:	158,000	349,100	0	507,100
1100050	954GV 1 5 NW-6-20-2-5 16,000 Sq. Feet 113 SUNSET BLVD. S.E.				I Individual				
	R LAND & IMPROVEMENTS	T	2	Residential	Taxable Total:	158,000	227,500	0	385,500
1100060	954GV 1 6 NW-6-20-2-5 20,000 Sq. Feet 109 SUNSET BLVD. S.E.				I Individual				
	R LAND & IMPROVEMENTS	T	2	Residential		112,520	173,200	0	285,720
	NR	T	3	Commercial		60,580	121,800	0	182,380
					Taxable Total:	173,100	295,000	0	468,100
1100070	954GV 1 7 NW-6-20-2-5 18,000 Sq. Feet 105 SUNSET BLVD. S.E.				Chinook Cafe I Individual				
	NR LAND & IMPROVEMENTS	T	3	Commercial	Taxable Total:	0	0	299,500	299,500
1100080	954GV 1 8 NW-6-20-2-5 21,450 Sq. Feet 101 SUNSET BLVD. S.E.				ESSO STATION, STORE, STRIP MALL C Corporation				
	NR LAND & IMPROVEMENTS	T	3	Commercial	Taxable Total:	0	0	1,140,200	1,140,200
1100500	4242FU A PARCEL N -6-20-2-5 12.91 Acres 425 SUNSET BLVD. S.E.				OLD GAS PLANT / EXEMPT P Provincial				
	NR LAND & IMPROVEMENTS	E	18	Crown Land	Exempt Total:	200,200	370,310	0	570,510



# 2022 Assessment Roll for 2023 Taxation

Assessment Year: 2022  
Tax Year: 2023

Roll	Legal Address					Land	Impr.	Other	Total
1101000	7891GM B PARCEL NW-6-20-2-5 2.09 Acres 435 Sunset Blvd. S.E.				P Provincial				
	NR LAND & IMPROVEMENTS	E	18	Crown Land	Exempt Total:	152,790	307,900	0	460,690
1102100	8110166 1 1 NW-6-20-2-5 8,820 Sq. Feet 105 KENNEDY DRIVE S.E.				SUPER NET BUILDING & FENCE I Individual				
	R LAND & IMPROVEMENTS	T	2	Residential		0	14,400	0	14,400
	NR	T	3	Commercial		132,900	38,300	0	171,200
					Taxable Total:	132,900	52,700	0	185,600
1102150	8110166 2 2 NW-6-20-2-5 20,430 Sq. Feet 111 KENNEDY DRIVE S.E.				I Individual				
	NR LAND & IMPROVEMENTS	T	3	Commercial	Taxable Total:	0	0	730,000	730,000
1102200	8110166 3 3 NW-6-20-2-5 20,430 Sq. Feet 117 KENNEDY DRIVE S.E.				I Individual				
	NR LAND & IMPROVEMENTS	T	3	Commercial	Taxable Total:	174,800	13,700	0	188,500
1102250	8110166 4 4 NW-6-20-2-5 22,564 Sq. Feet 123 KENNEDY DRIVE S.E.				I Individual				
	NR LAND & IMPROVEMENTS	T	3	Commercial	Taxable Total:	0	0	432,900	432,900
1102300	8110166 5 5 NW-6-20-2-5 18,295 Sq. Feet 218 KENNEDY DRIVE S.E.				I Individual				
	NR LAND & IMPROVEMENTS	T	3	Commercial	Taxable Total:	0	0	272,100	272,100
1102350	8110166 6 6 NW-6-20-2-5 24,742 Sq. Feet 212 KENNEDY DRIVE S.E.				I Individual				
	NR LAND & IMPROVEMENTS	T	3	Commercial	Taxable Total:	0	0	405,800	405,800
1102400	8110166 7 7 NW-6-20-2-5 23,653 Sq. Feet 206 KENNEDY DRIVE S.E.				I Individual				
	NR LAND & IMPROVEMENTS	T	3	Commercial	Taxable Total:	0	0	389,600	389,600
1102450	8110166 8 8 NW-6-20-2-5 21,519 Sq. Feet 136 KENNEDY DRIVE S.E.				I Individual				
	NR LAND & IMPROVEMENTS	T	3	Commercial	Taxable Total:	0	0	231,900	231,900
1102500	8110166 9 9 NW-6-20-2-5 13,939 Sq. Feet 130 KENNEDY DRIVE SE				FIRED UP AUTOMOTIVE SERVICE I Individual				
	NR LAND & IMPROVEMENTS	T	3	Commercial	Taxable Total:	0	0	232,300	232,300



# 2022 Assessment Roll for 2023 Taxation

Assessment Year: 2022  
Tax Year: 2023

Roll	Legal Address					Land	Impr.	Other	Total
1102600	8110166 10-13 NW-6-20-2-5 1.31 Acres 112 KENNEDY DRIVE S.E.					TURNER VALLEY HOTEL & RENEGADES BAR I Individual			
	NR LAND & IMPROVEMENTS	T	3	Commercial	Taxable Total:	0	0	884,500	884,500
1103000	6355GR F PT-6-20-2-5 47.41 Acres 301 Sunset Blvd. S.E.					Transmission Lines Area C Corporation			
	NR LAND	T	8	Industrial Vacant	Taxable Total:	404,100	0	0	404,100
1103002	6355GR F NW-6-20-2-5 1.01 Acres 240 SUNSET BLVD. N.E.					Public Works Shop M Municipal			
	NR LAND & IMPROVEMENTS	E	10	Municipal Public Lands-Exempt	Exempt Total:	148,100	1,287,000	0	1,435,100
1103004	9012035 1 NW-6-20-2-5 20.66 Acres 445 Sunset Blvd. S.E.					Original Plant Site P Provincial			
	NR LAND & IMPROVEMENTS	E	18	Crown Land	Exempt Total:	234,150	634,600	0	868,750
1103005	9010616 19MR NW-6-20-2-5 4.41 Acres 108 Decalta Road SE					E. of Main St. S. of Decalta Rd. M Municipal			
	NR LAND	E	28	Municipal Reserve	Exempt Total:	275,600	0	0	275,600
1103007	2210878 3 1 NW-6-20-2-5 5.00 Acres 100 Decalta Road South					East of Main St. South of Decalta Rd. C Corporation			
	NR LAND	T	3	Commercial	Taxable Total:	604,300	0	0	604,300
1104000	7710307 H NW-6-20-2-5 5.18 Acres 490 SUNSET BLVD. N.E.					Sewage Treatment Plant and Bone Yard M Municipal			
	NR LAND & IMPROVEMENTS	E	10	Municipal Public Lands-Exempt	Exempt Total:	380,600	350,000	0	730,600
1104500	7711272 1 NW-6-20-2-5 1.93 Acres 202 SUNSET BLVD. N.E.					I Individual			
	R LAND & IMPROVEMENTS	T	2	Residential		194,480	244,200	0	438,680
	NR	T	3	Commercial		64,820	127,500	0	192,320
					Taxable Total:	259,300	371,700	0	631,000
1105000	6057GY J NW-6-20-2-5 1.24 Acres 209 SUNSET BLVD. S.E.					I Individual			
	R LAND & IMPROVEMENTS	T	2	Residential		132,450	274,100	0	406,550
	NR	T	3	Commercial		44,150	106,700	0	150,850
					Taxable Total:	176,600	380,800	0	557,400
1105050	7710307 R1 NW-6-20-2-5 13,086 Sq. Feet 490 Sunset Blvd. S.E.					Town Lift Station M Municipal			
	NR LAND & IMPROVEMENTS	E	10	Municipal Public Lands-Exempt	Exempt Total:	134,600	315,300	0	449,900



# 2022 Assessment Roll for 2023 Taxation

Assessment Year: 2022  
Tax Year: 2023

Roll	Legal Address					Land	Impr.	Other	Total
1106005	9210475 2 NW-6-20-2-5 7.93 Acres 885 DECALTA ROAD SOUTH EAST					ACREAGE SOUTH OF OLD GAS PLANT I Individual			
	R LAND & IMPROVEMENTS	T	2	Residential	Taxable Total:	353,200	150,300	0	503,500
1106010	9210475 3 ER NW-6-20-2-5 5.53 Acres					M Municipal			
	NR LAND	E	28	Municipal Reserve	Exempt Total:	362,600	0	0	362,600
1109010	9610728 UNIT 1 NW-6-20-2-5 5,382 Sq. Feet 1 825 IMPERIAL DRIVE S.E.					Diamond Valley Villas I Individual			
	R LAND & IMPROVEMENTS	T	2	Residential	Taxable Total:	156,500	239,300	0	395,800
1109020	9610728 UNIT 2 NW-6-20-2-5 4,316 Sq. Feet 2 825 IMPERIAL DRIVE S.E.					Diamond Valley Villas I Individual			
	R LAND & IMPROVEMENTS	T	2	Residential	Taxable Total:	150,600	231,400	0	382,000
1109030	9610728 UNIT 3 NW-6-20-2-5 3,649 Sq. Feet 3 825 IMPERIAL DRIVE S.E.					Diamond Valley Villas I Individual			
	R LAND & IMPROVEMENTS	T	2	Residential	Taxable Total:	124,800	243,000	0	367,800
1109040	9610728 UNIT 4 NW-6-20-2-5 3,466 Sq. Feet 4 825 IMPERIAL DRIVE S.E.					Diamond Valley Villas I Individual			
	R LAND & IMPROVEMENTS	T	2	Residential	Taxable Total:	117,700	217,300	0	335,000
1109050	9610728 UNIT 5 NW-6-20-2-5 3,617 Sq. Feet 5 825 IMPERIAL DRIVE S.E.					Diamond Valley Villas I Individual			
	R LAND & IMPROVEMENTS	T	2	Residential	Taxable Total:	123,600	230,300	0	353,900
1109060	9610728 UNIT 6 NW-6-20-2-5 3,714 Sq. Feet 6 825 IMPERIAL DRIVE S.E.					Diamond Valley Villas I Individual			
	R LAND & IMPROVEMENTS	T	2	Residential	Taxable Total:	127,300	236,700	0	364,000
1109070	9610728 UNIT 7 NW-6-20-2-5 3,671 Sq. Feet 7 825 IMPERIAL DRIVE S.E.					Diamond Valley Villas I Individual			
	R LAND & IMPROVEMENTS	T	2	Residential	Taxable Total:	125,700	230,700	0	356,400
1109080	9610728 UNIT 8 NW-6-20-2-5 3,767 Sq. Feet 8 825 IMPERIAL DRIVE S.E.					Diamond Valley Villas I Individual			
	R LAND & IMPROVEMENTS	T	2	Residential	Taxable Total:	129,400	238,100	0	367,500
1109090	9610728 UNIT 9 NW-6-20-2-5 4,090 Sq. Feet 9 825 IMPERIAL DRIVE S.E.					Diamond Valley Villas I Individual			
	R LAND & IMPROVEMENTS	T	2	Residential	Taxable Total:	141,900	226,900	0	368,800



## 2022 Assessment Roll for 2023 Taxation

Assessment Year: 2022  
Tax Year: 2023

Roll	Legal Address					Land	Impr.	Other	Total
1109100	9610728 UNIT 10 NW-6-20-2-5 6,577 Sq. Feet 10 825 IMPERIAL DRIVE S.E					Diamond Valley Villas I Individual			
	R LAND & IMPROVEMENTS	T	2	Residential	Taxable Total:	179,900	245,800	0	425,700
1109110	9610728 UNIT 11 NW-6-20-2-5 5,608 Sq. Feet 11 825 IMPERIAL DRIVE S.E					Diamond Valley Villas I Individual			
	R LAND & IMPROVEMENTS	T	2	Residential	Taxable Total:	167,000	243,000	0	410,000
1109120	9610728 UNIT 12 NW-6-20-2-5 4,069 Sq. Feet 12 825 IMPERIAL DRIVE S.E					Diamond Valley Villas I Individual			
	R LAND & IMPROVEMENTS	T	2	Residential	Taxable Total:	141,100	228,400	0	369,500
1109130	9610728 UNIT 13 NW-6-20-2-5 3,800 Sq. Feet 13 825 IMPERIAL DRIVE S.E					Diamond Valley Villas I Individual			
	R LAND & IMPROVEMENTS	T	2	Residential	Taxable Total:	134,600	235,600	0	370,200
1109140	9610728 UNIT 14 NW-6-20-2-5 3,681 Sq. Feet 14 825 IMPERIAL DRIVE S.E					Diamond Valley Villas I Individual			
	R LAND & IMPROVEMENTS	T	2	Residential	Taxable Total:	126,100	229,000	0	355,100
1109150	9610728 UNIT 15 NW-6-20-2-5 3,618 Sq. Feet 15 825 IMPERIAL DRIVE S.E					Diamond Valley Villas I Individual			
	R LAND & IMPROVEMENTS	T	2	Residential	Taxable Total:	123,600	211,800	0	335,400
1109160	9610728 UNIT 16 NW-6-20-2-5 3,423 Sq. Feet 16 825 IMPERIAL DRIVE S.E					Diamond Valley Villas I Individual			
	R LAND & IMPROVEMENTS	T	2	Residential	Taxable Total:	116,100	215,000	0	331,100
1109170	9610728 UNIT 17 NW-6-20-2-5 3,703 Sq. Feet 17 825 IMPERIAL DRIVE S.E					Diamond Valley Villas I Individual			
	R LAND & IMPROVEMENTS	T	2	Residential	Taxable Total:	126,900	207,900	0	334,800
1109180	9610728 UNIT 18 NW-6-20-2-5 4,360 Sq. Feet 18 825 IMPERIAL DRIVE S.E					Diamond Valley Villas I Individual			
	R LAND & IMPROVEMENTS	T	2	Residential	Taxable Total:	152,300	238,100	0	390,400
1109190	9610728 UNIT 19 NW-6-20-2-5 4,187 Sq. Feet 19 825 IMPERIAL DRIVE S.E					Diamond Valley Villas I Individual			
	R LAND & IMPROVEMENTS	T	2	Residential	Taxable Total:	145,600	229,700	0	375,300
1109200	9610728 UNIT 20 NW-6-20-2-5 3,628 Sq. Feet 20 825 IMPERIAL DRIVE S.E					Diamond Valley Villas I Individual			
	R LAND & IMPROVEMENTS	T	2	Residential	Taxable Total:	124,000	211,300	0	335,300



# 2022 Assessment Roll for 2023 Taxation

Assessment Year: 2022  
Tax Year: 2023

Roll	Legal Address					Land	Impr.	Other	Total
1109210	9610728 UNIT 21 NW-6-20-2-5 3,757 Sq. Feet 21 825 IMPERIAL DRIVE S.E					Diamond Valley Villas I Individual			
	R LAND & IMPROVEMENTS	T	2	Residential	Taxable Total:	132,900	246,700	0	379,600
1109220	9610728 UNIT 22 NW-6-20-2-5 4,177 Sq. Feet 22 825 IMPERIAL DRIVE S.E					Diamond Valley Villas I Individual			
	R LAND & IMPROVEMENTS	T	2	Residential	Taxable Total:	145,300	237,100	0	382,400
1109230	9610728 UNIT 23 NW-6-20-2-5 3,864 Sq. Feet 23 825 IMPERIAL DRIVE S.E					Diamond Valley Villas I Individual			
	R LAND & IMPROVEMENTS	T	2	Residential	Taxable Total:	133,100	226,800	0	359,900
1109240	9610728 UNIT 24 NW-6-20-2-5 3,671 Sq. Feet 24 825 IMPERIAL DRIVE S.E					Diamond Valley Villas I Individual			
	R LAND & IMPROVEMENTS	T	2	Residential	Taxable Total:	125,700	232,500	0	358,200
1109250	9610728 UNIT 25 NW-6-20-2-5 4,123 Sq. Feet 25 825 IMPERIAL DRIVE S.E					Diamond Valley Villas I Individual			
	R LAND & IMPROVEMENTS	T	2	Residential	Taxable Total:	143,200	236,900	0	380,100
1109260	9610728 UNIT 26 NW-6-20-2-5 4,360 Sq. Feet 26 825 IMPERIAL DRIVE S.E					Diamond Valley Villas I Individual			
	R LAND & IMPROVEMENTS	T	2	Residential	Taxable Total:	152,300	204,800	0	357,100
1109270	9610728 UNIT 27 NW-6-20-2-5 9,408 Sq. Feet 27 825 IMPERIAL DRIVE S.E					Diamond Valley Villas I Individual			
	R LAND	T	1	Residential Vacant	Taxable Total:	1,300	0	0	1,300
1109280	9610728 UNIT 28 NW-6-20-2-5 1.36 Acres 28 825 IMPERIAL DRIVE S.E					Diamond Valley Villas I Individual			
	R LAND	T	1	Residential Vacant	Taxable Total:	1,900	0	0	1,900
1200000	7611163 C 1 NE-6-20-2-5 18,450 Sq. Feet 300 ROYALITE WAY S.E.					I Individual			
	R LAND & IMPROVEMENTS	T	2	Residential	Taxable Total:	203,100	128,600	0	331,700
1200020	7611163 C 2 NE-6-20-2-5 19,500 Sq. Feet 308 ROYALITE WAY S.E.					I Individual			
	R LAND & IMPROVEMENTS	T	2	Residential	Taxable Total:	205,600	245,800	0	451,400
1200040	7611163 C 53 NE-6-20-2-5 10,200 Sq. Feet 416 ROYALITE WAY S.E.					I Individual			
	R LAND & IMPROVEMENTS	T	2	Residential	Taxable Total:	184,100	308,900	0	493,000



# 2022 Assessment Roll for 2023 Taxation

Assessment Year: 2022  
Tax Year: 2023

Roll	Legal Address					Land	Impr.	Other	Total
1200050	7611163 C NE NE-6-20-2-5 7,950 Sq. Feet 412 ROYALITE WAY S.E.				I Individual				
	R LAND & IMPROVEMENTS	T	2	Residential	Taxable Total:	175,300	212,400	0	387,700
1200060	7611163 C 4 NE-6-20-2-5 18,750 Sq. Feet 424 ROYALITE WAY S.E.				I Individual				
	R LAND & IMPROVEMENTS	T	2	Residential	Taxable Total:	203,800	280,200	0	484,000
1200100	7611163 D 1 NE-6-20-2-5 15,750 Sq. Feet 301 ROYALITE WAY S.E.				I Individual				
	R LAND & IMPROVEMENTS	T	2	Residential	Taxable Total:	196,900	223,700	0	420,600
1200120	7611163 D 2 NE-6-20-2-5 15,150 Sq. Feet 309 ROYALITE WAY S.E.				I Individual				
	R LAND & IMPROVEMENTS	T	2	Residential	Taxable Total:	195,500	451,700	0	647,200
1200140	7611163 D 3 NE-6-20-2-5 18,450 Sq. Feet 317 ROYALITE WAY S.E.				I Individual				
	R LAND & IMPROVEMENTS	T	2	Residential	Taxable Total:	203,100	160,800	0	363,900
1200160	7611163 D 4 NE-6-20-2-5 19,350 Sq. Feet 417 ROYALITE WAY S.E.				I Individual				
	R LAND & IMPROVEMENTS	T	2	Residential	Taxable Total:	205,200	172,500	0	377,700
1200180	7611163 D 5 NE-6-20-2-5 14,400 Sq. Feet 425 ROYALITE WAY S.E.				I Individual				
	R LAND & IMPROVEMENTS	T	2	Residential	Taxable Total:	193,800	200,600	0	394,400
1200200	7611163 D 6 NE-6-20-2-5 11,250 Sq. Feet 433 ROYALITE WAY S.E.				I Individual				
	R LAND & IMPROVEMENTS	T	2	Residential	Taxable Total:	186,500	134,100	0	320,600
1200300	7611163 E 1 NE-6-20-2-5 18,150 Sq. Feet 520 ROYALITE WAY S.E.				I Individual				
	R LAND & IMPROVEMENTS	T	2	Residential	Taxable Total:	202,400	116,800	0	319,200
1200320	7611163 E 2 NE-6-20-2-5 15,600 Sq. Feet 528 ROYALITE WAY S.E.				I Individual				
	R LAND & IMPROVEMENTS	T	2	Residential	Taxable Total:	196,600	173,700	0	370,300
1200340	7611163 E 3 NE-6-20-2-5 18,300 Sq. Feet 536 ROYALITE WAY S.E.				I Individual				
	R LAND & IMPROVEMENTS	T	2	Residential	Taxable Total:	202,800	196,100	0	398,900





# 2022 Assessment Roll for 2023 Taxation

Assessment Year: 2022  
Tax Year: 2023

Roll	Legal Address					Land	Impr.	Other	Total
1200360	7611163 E 4 NE-6-20-2-5 14,700 Sq. Feet 656 ROYALITE WAY S.E.				I Individual				
	R LAND & IMPROVEMENTS	T	2	Residential	Taxable Total:	194,500	205,400	0	399,900
1200380	7611163 E 5 NE-6-20-2-5 15,150 Sq. Feet 664 ROYALITE WAY S.E.				I Individual				
	R LAND & IMPROVEMENTS	T	2	Residential	Taxable Total:	195,500	170,700	0	366,200
1200400	0510576 E 15 NE-6-20-2-5 11,409 Sq. Feet 672 ROYALITE WAY S.E.				I Individual				
	R LAND & IMPROVEMENTS	T	2	Residential	Taxable Total:	186,900	541,200	0	728,100
1200420	0510576 E 16 NE-6-20-2-5 11,194 Sq. Feet 680 ROYALITE WAY S.E.				I Individual				
	R LAND & IMPROVEMENTS	T	2	Residential	Taxable Total:	205,500	490,200	0	695,700
1200440	7611163 E 8 NE-6-20-2-5 16,800 Sq. Feet 695 ROYALITE WAY S.E.				I Individual				
	R LAND & IMPROVEMENTS	T	2	Residential	Taxable Total:	199,300	313,200	0	512,500
1200460	7611163 E 9 NE-6-20-2-5 15,300 Sq. Feet 687 ROYALITE WAY S.E.				I Individual				
	R LAND & IMPROVEMENTS	T	2	Residential	Taxable Total:	203,100	238,800	0	441,900
1200480	7611163 E 10 NE-6-20-2-5 14,700 Sq. Feet 679 ROYALITE WAY S.E.				I Individual				
	R LAND & IMPROVEMENTS	T	2	Residential	Taxable Total:	194,500	216,100	0	410,600
1200500	7611163 E 11 NE-6-20-2-5 15,600 Sq. Feet 671 ROYALITE WAY S.E.				I Individual				
	R LAND & IMPROVEMENTS	T	2	Residential	Taxable Total:	196,600	196,300	0	392,900
1200520	7611163 E 12 NE-6-20-2-5 15,825 Sq. Feet 537 ROYALITE WAY S.E.				I Individual				
	R LAND & IMPROVEMENTS	T	2	Residential	Taxable Total:	197,100	232,100	0	429,200
1200540	7611163 E 13 NE-6-20-2-5 15,150 Sq. Feet 529 ROYALITE WAY S.E.				I Individual				
	R LAND & IMPROVEMENTS	T	2	Residential	Taxable Total:	195,500	264,300	0	459,800
1200560	7611163 E 14 NE-6-20-2-5 11,250 Sq. Feet 521 ROYALITE WAY S.E.				I Individual				
	R LAND & IMPROVEMENTS	T	2	Residential	Taxable Total:	186,500	557,200	0	743,700



# 2022 Assessment Roll for 2023 Taxation

Assessment Year: 2022  
Tax Year: 2023

Roll	Legal Address					Land	Impr.	Other	Total
1201010	9011446 1 NE-6-20-2-5 28,314 Sq. Feet 100 DINGMAN CLOSE S.E.				I Individual				
	R LAND & IMPROVEMENTS	T	2	Residential	Taxable Total:	157,600	81,300	0	238,900
1201020	9011446 2 NE-6-20-2-5 37,462 Sq. Feet 101 DINGMAN CLOSE S.E.				I Individual				
	R LAND & IMPROVEMENTS	T	2	Residential	Taxable Total:	214,200	338,500	0	552,700
1201030	9011446 3 NE-6-20-2-5 11,326 Sq. Feet 201 DINGMAN CLOSE S.E.				I Individual				
	R LAND & IMPROVEMENTS	T	2	Residential	Taxable Total:	131,900	61,300	0	193,200
1201040	9011446 4 NE-6-20-2-5 35,840 Sq. Feet 205 DINGMAN CLOSE S.E.				I Individual				
	R LAND & IMPROVEMENTS	T	2	Residential	Taxable Total:	177,400	157,300	0	334,700
1201050	9011446 5 NE-6-20-2-5 33,977 Sq. Feet 209 DINGMAN CLOSE S.E.				I Individual				
	R LAND & IMPROVEMENTS	T	2	Residential	Taxable Total:	199,300	281,000	0	480,300
1201060	9011446 6 NE-6-20-2-5 25,265 Sq. Feet 208 DINGMAN CLOSE S.E.				I Individual				
	R LAND & IMPROVEMENTS	T	2	Residential	Taxable Total:	153,000	296,400	0	449,400
1201070	9011446 7MR NE-6-20-2-5 27,443 Sq. Feet DINGMAN CLOSE SE				M Municipal				
	NR LAND	E	28	Municipal Reserve	Exempt Total:	156,300	0	0	156,300
1201080	9011446 8ER NE-6-20-2-5 13,504 Sq. Feet DINGMAN CLOSE SE				M Municipal				
	NR LAND	E	28	Municipal Reserve	Exempt Total:	135,200	0	0	135,200
1202000	7611150 G NE-6-20-2-5 26.77 Acres 700 IMPERIAL DR. S.E.				N. of Imperial Drive, W. of Clubhouse I Individual				
	NR LAND & IMPROVEMENTS	T	12	Commercial Recreation	Taxable Total:	624,000	4,800	0	628,800
1202001	8711281 A NE-6-20-2-5 4.13 Acres 100 ROYALITE WAY SE				TURNER VALLEY GOLF COURSE I Individual				
	NR LAND	T	12	Commercial Recreation	Taxable Total:	210,300	0	0	210,300
1202002	2110601 1 5 E -6-20-2-5 100.51 Acres 800 IMPERIAL DRIVE SE				TURNER VALLEY GOLF COURSE C Corporation				
	NR LAND	T	12	Commercial Recreation	Taxable Total:	1,971,700	0	0	1,971,700



# 2022 Assessment Roll for 2023 Taxation

Assessment Year: 2022  
Tax Year: 2023

Roll	Legal Address					Land	Impr.	Other	Total
1202003	9511407 10 NE-6-20-2-5 40,510 Sq. Feet 650 IMPERIAL DRIVE SE					TURNER VALLEY GOLF COURSE I Individual			
	NR LAND	T	12	Commercial Recreation	Taxable Total:	149,500	0	0	149,500
1202004	9511407 11ER NE-6-20-2-5 8.06 Acres EAST OF RIVER BANK					M Municipal			
	NR LAND	E	28	Municipal Reserve	Exempt Total:	141,000	0	0	141,000
1202005	9511407 12MR NE-6-20-2-5 39,640 Sq. Feet EAST OF RIVER BANK					M Municipal			
	NR LAND	E	28	Municipal Reserve	Exempt Total:	74,200	0	0	74,200
1202006	8711281 B NE-6-20-2-5 2.05 Acres 100 Royalite Way SE					North West of Royalite Way SE (SideHill) I Individual			
	NR LAND	T	12	Commercial Recreation	Taxable Total:	172,300	0	0	172,300
1300010	1351JK 1 SE-1-20-3-5 10.57 Acres 1205 OKALTA RD. S.W.					I Individual			
	R LAND & IMPROVEMENTS	T	2	Residential		150,560	207,830	0	358,390
	NR	E	22	Religious		602,240	946,470	0	1,548,710
					Totals:	752,800	1,154,300	0	1,907,100
1300100	7022ED Y SW-1-20-3-5 4.60 Acres 1300 OKALTA RD. S.W.					I Individual			
	R LAND & IMPROVEMENTS	T	2	Residential	Taxable Total:	435,100	110,500	0	545,600
1400100	9610504 1MR SE-1-20-3-5 31,842 Sq. Feet 110 Cuffling Flat Close S.W.					Municipal Reserve Lot M Municipal			
	NR LAND	E	28	Municipal Reserve	Exempt Total:	163,900	0	0	163,900
1400200	9610504 2 SE-1-20-3-5 1.53 Acres 140 Cuffling Flat Close S.W.					I Individual			
	R LAND & IMPROVEMENTS	T	2	Residential	Taxable Total:	211,800	248,000	0	459,800
1400225	0914432 1 1 SE-1-20-3-5 29,055 Sq. Feet 140 CUFFLING FLAT CLOSE SW					ACCESS FROM 16TH AVENUE I Individual			
	R LAND	T	1	Residential Vacant	Taxable Total:	128,100	0	0	128,100
1400300	9610504 3 SE-1-20-3-5 1.36 Acres 150 Cuffling Flat Close S.W.					I Individual			
	R LAND & IMPROVEMENTS	T	2	Residential	Taxable Total:	201,700	117,400	0	319,100



# 2022 Assessment Roll for 2023 Taxation

Assessment Year: 2022  
Tax Year: 2023

Roll	Legal Address					Land	Impr.	Other	Total
1400400	9610504 4 SE-1-20-3-5 1.56 Acres 160 CUFFING FLAT CLOSE S.W.				I Individual				
	R LAND & IMPROVEMENTS	T	2	Residential	Taxable Total:	213,600	76,000	0	289,600
1400500	9610504 5 SE-1-20-3-5 1.50 Acres 170 Cuffling Flat Close S.W.				I Individual				
	R LAND & IMPROVEMENTS	T	2	Residential	Taxable Total:	168,000	215,300	0	383,300
1400600	9610504 6ER SE-1-20-3-5 2.00 Acres 16 AVE. S.W.				Environmental Reserve M Municipal				
	NR LAND	E	28	Municipal Reserve	Exempt Total:	240,000	0	0	240,000
1401000	0111322 A 2 SE-1-20-3-5 3.91 Acres 190 16 AVE. S.W.				South of River I Individual				
	R LAND & IMPROVEMENTS	T	2	Residential	Taxable Total:	283,400	237,800	0	521,200
1401010	0111322 A 1 SE-1-20-3-5 1.75 Acres 180 16 AVE. S.W.				I Individual				
	R LAND & IMPROVEMENTS	T	2	Residential	Taxable Total:	225,000	355,200	0	580,200
1401030	0111322 A 3ER SE-1-20-3-5 1.28 Acres 112 16 AVE. S.W.				Environmental Reserve on River M Municipal				
	NR LAND	E	28	Municipal Reserve	Exempt Total:	157,500	0	0	157,500
1402000	5284FV B SE-1-20-3-5 9.80 Acres 200 16 AVE. S.W.				I Individual				
	R LAND & IMPROVEMENTS	T	2	Residential		329,800	134,500	0	464,300
	F	T	7	Farmland		1,200	0	0	1,200
					Taxable Total:	331,000	134,500	0	465,500
1403000	5284FV C SE-1-20-3-5 2.34 Acres 240 16 AVE. S.W.				I Individual				
	R LAND & IMPROVEMENTS	T	2	Residential	Taxable Total:	286,300	302,900	0	589,200
1404000	SE-1-20-3-5 29.50 Acres 370 16 AVE. S.W.				Sheep River Along North Boundary I Individual				
	R LAND & IMPROVEMENTS	T	2	Residential		299,800	233,600	0	533,400
	F	T	7	Farmland		3,500	0	0	3,500
					Taxable Total:	303,300	233,600	0	536,900
1405000	1511356 4 1 SE-1-20-3-5 33.90 Acres 835 OKALTA RD. S.W.				New Water Lagoons for Town M Municipal				
	NR LAND & IMPROVEMENTS	E	10	Municipal Public Lands-Exempt	Exempt Total:	1,302,700	20,200	0	1,322,900



# 2022 Assessment Roll for 2023 Taxation

Assessment Year: 2022  
Tax Year: 2023

Roll	Legal Address					Land	Impr.	Other	Total
1405010	MR SE-1-20-3-5 11.60 Acres 350 Turner Drive SW				M Municipal				
	NR LAND	E	28	Municipal Reserve	Exempt Total:	804,000	0	0	804,000
1405500	PT-1-20-3-5 1.51 Acres 850 OKALTA RD. S.W.				I Individual				
	R LAND & IMPROVEMENTS	T	2	Residential	Taxable Total:	231,700	406,400	0	638,100
1406000	8910825 2 1 8.33 Acres 1155 OKALTA RD. S.W.				I Individual				
	R LAND & IMPROVEMENTS	T	2	Residential	Taxable Total:	433,100	283,800	0	716,900
1406010	9611013 2 1 SE-1-20-2-5 32,670 Sq. Feet 1075 OKALTA ROAD S.W.				I Individual				
	R LAND & IMPROVEMENTS	T	2	Residential	Taxable Total:	198,000	373,600	0	571,600
1406020	9611013 2 2 SE-1-20-2-5 42,689 Sq. Feet 1035 OKALTA ROAD S.W.				I Individual				
	R LAND & IMPROVEMENTS	T	2	Residential	Taxable Total:	214,500	291,600	0	506,100
1406030	9611013 2 3 SE-1-20-2-5 1.30 Acres 1105 TURNER GATE S.W.				I Individual				
	R LAND & IMPROVEMENTS	T	2	Residential	Taxable Total:	247,600	446,900	0	694,500
1406040	9611013 2 4 SE-1-20-2-5 1.09 Acres 1109 TURNER GATE S.W.				I Individual				
	R LAND & IMPROVEMENTS	T	2	Residential	Taxable Total:	222,600	490,100	0	712,700
1406050	9611013 2 5 SE-1-20-2-5 40,946 Sq. Feet 1113 TURNER GATE S.W.				I Individual				
	R LAND & IMPROVEMENTS	T	2	Residential	Taxable Total:	220,500	430,500	0	651,000
1406060	9611013 2 6 SE-1-20-2-5 40,946 Sq. Feet 350 TURNER DRIVE S.W.				I Individual				
	R LAND & IMPROVEMENTS	T	2	Residential	Taxable Total:	176,400	416,800	0	593,200
1406070	9611013 2 7 SE-1-20-2-5 1.16 Acres 355 TURNER DRIVE S.W.				I Individual				
	R LAND & IMPROVEMENTS	T	2	Residential	Taxable Total:	246,600	345,400	0	592,000
1406080	9611013 2 8 SE-1-20-2-5 1.00 Acres 351 TURNER DRIVE S.W.				I Individual				
	R LAND & IMPROVEMENTS	T	2	Residential	Taxable Total:	234,200	304,700	0	538,900



# 2022 Assessment Roll for 2023 Taxation

Assessment Year: 2022  
Tax Year: 2023

Roll	Legal Address					Land	Impr.	Other	Total
1406090	9611013 2 9MR SE-1-20-2-5 21,780 Sq. Feet 347 TURNER DRIVE S.W.				M Municipal				
	NR LAND	E	28	Municipal Reserve	Exempt Total:	195,200	0	0	195,200
1407000	9310679 2 2 2.03 Acres 1000 OKALTA ROAD S.W.				I Individual				
	R LAND & IMPROVEMENTS	T	2	Residential	Taxable Total:	302,200	409,200	0	711,400
1407250	9312616 2 2 1.45 Acres 1040 OKALTA ROAD S.W.				I Individual				
	R LAND & IMPROVEMENTS	T	2	Residential	Taxable Total:	207,000	255,100	0	462,100
1407500	9312616 2 1 SE-1-20-3-5 1.48 Acres 1080 OKALTA RD. S.W.				I Individual				
	R LAND & IMPROVEMENTS	T	2	Residential	Taxable Total:	208,800	259,500	0	468,300
1408000	9111448 1 8.16 Acres 1100 OKALTA ROAD. S.W.				I Individual				
	R LAND & IMPROVEMENTS	T	2	Residential		299,800	272,600	0	572,400
	F	T	7	Farmland		700	0	0	700
					Taxable Total:	300,500	272,600	0	573,100
1409000	2211531 3 1 SE-1-20-3-5 3.97 Acres 1200 OKALTA ROAD. S.W.				.12 Acre Water Line Parcel Added I Individual				
	R LAND & IMPROVEMENTS	T	2	Residential		299,800	295,600	0	595,400
	F	T	7	Farmland		100	0	0	100
					Taxable Total:	299,900	295,600	0	595,500
1500010	7610939 H 1 SW-6-20-2-5 11,090 Sq. Feet 1450 DECALTA DR. S.E.				I Individual				
	R LAND & IMPROVEMENTS	T	2	Residential	Taxable Total:	128,700	140,200	0	268,900
1500020	7610939 H 2 SW-6-20-2-5 7,240 Sq. Feet 1454 DECALTA DR. S.E.				I Individual				
	R LAND & IMPROVEMENTS	T	2	Residential	Taxable Total:	114,900	105,500	0	220,400
1500030	7610939 H 3 SW-6-20-2-5 7,150 Sq. Feet 1502 DECALTA DR. S.E.				I Individual				
	R LAND & IMPROVEMENTS	T	2	Residential	Taxable Total:	114,500	148,700	0	263,200
1500040	7610939 H 4 SW-6-20-2-5 7,150 Sq. Feet 1504 DECALTA DR. S.E.				I Individual				
	R LAND & IMPROVEMENTS	T	2	Residential	Taxable Total:	114,500	269,000	0	383,500



## 2022 Assessment Roll for 2023 Taxation

Assessment Year: 2022  
Tax Year: 2023

Roll	Legal Address					Land	Impr.	Other	Total
1500050	7610939 H 5 SW-6-20-2-5 7,150 Sq. Feet 1506 DECALTA DR. S.E.				I Individual				
	R LAND & IMPROVEMENTS	T	2	Residential	Taxable Total:	114,500	164,400	0	278,900
1500060	7610939 H 6 SW-6-20-2-5 7,150 Sq. Feet 1510 DECALTA DR. S.E.				I Individual				
	R LAND & IMPROVEMENTS	T	2	Residential	Taxable Total:	114,500	167,700	0	282,200
1500070	8311884 H 7A SW-6-20-2-5 7,080 Sq. Feet 1514 DECALTA DR. S.E.				I Individual				
	R LAND & IMPROVEMENTS	T	2	Residential	Taxable Total:	114,200	270,300	0	384,500
1500080	8311884 H 7B SW-6-20-2-5 7,170 Sq. Feet 1518 DECALTA DR. S.E.				I Individual				
	R LAND & IMPROVEMENTS	T	2	Residential	Taxable Total:	114,600	252,600	0	367,200
1500090	8311884 H 7C SW-6-20-2-5 7,150 Sq. Feet 1520 DECALTA DR. S.W.				I Individual				
	R LAND & IMPROVEMENTS	T	2	Residential	Taxable Total:	114,500	254,500	0	369,000
1500100	7610939 H 8 SW-6-20-2-5 7,200 Sq. Feet 1526 DECALTA DR. S.E.				Raised Bungalow on Bailey Ridge I Individual				
	R LAND & IMPROVEMENTS	T	2	Residential	Taxable Total:	114,700	136,800	0	251,500
1500110	7610939 H 9 SW-6-20-2-5 7,200 Sq. Feet 1604 DECALTA DR. S.E.				I Individual				
	R LAND & IMPROVEMENTS	T	2	Residential	Taxable Total:	114,700	143,200	0	257,900
1500120	7610939 H 10 SW-6-20-2-5 7,200 Sq. Feet 1608 DECALTA ROAD SE				I Individual				
	R LAND & IMPROVEMENTS	T	2	Residential	Taxable Total:	114,700	157,100	0	271,800
1500130	7610939 H 11 SW-6-20-2-5 7,060 Sq. Feet 1612 DECALTA ROAD S.E.				I Individual				
	R LAND & IMPROVEMENTS	T	2	Residential	Taxable Total:	114,100	144,500	0	258,600
1500140	7610939 H 12 SW-6-20-2-5 7,060 Sq. Feet 1616 DECALTA DR. S.E.				I Individual				
	R LAND & IMPROVEMENTS	T	2	Residential	Taxable Total:	114,100	149,900	0	264,000
1500150	7610939 H 13 SW-6-20-2-5 7,340 Sq. Feet 1620 DECALTA DR. S.E.				I Individual				
	R LAND & IMPROVEMENTS	T	2	Residential	Taxable Total:	121,100	201,500	0	322,600



## 2022 Assessment Roll for 2023 Taxation

Assessment Year: 2022  
Tax Year: 2023

Roll	Legal Address					Land	Impr.	Other	Total
1500160	7610939 H 14 SW-6-20-2-5 9,280 Sq. Feet 1624 DECALTA DR. S.E.				I Individual				
	R LAND & IMPROVEMENTS	T	2	Residential	Taxable Total:	123,800	208,600	0	332,400
1500170	7610939 H 15 SW-6-20-2-5 8,760 Sq. Feet 1629 SOUTHWOOD RD. S.E.				I Individual				
	R LAND & IMPROVEMENTS	T	2	Residential	Taxable Total:	121,600	152,300	0	273,900
1500180	7610939 H 16 SW-6-20-2-5 7,640 Sq. Feet 1625 SOUTHWOOD RD. S.E.				I Individual				
	R LAND & IMPROVEMENTS	T	2	Residential	Taxable Total:	116,600	118,500	0	235,100
1500190	7610939 H 17 SW-6-20-2-5 7,350 Sq. Feet 1621 SOUTHWOOD RD. S.E.				I Individual				
	R LAND & IMPROVEMENTS	T	2	Residential	Taxable Total:	115,400	163,200	0	278,600
1500200	7610939 H 18 SW-6-20-2-5 7,350 Sq. Feet 1617 SOUTHWOOD RD. S.E.				I Individual				
	R LAND & IMPROVEMENTS	T	2	Residential	Taxable Total:	115,400	160,900	0	276,300
1500210	7610939 H 19 SW-6-20-2-5 7,640 Sq. Feet 1613 SOUTHWOOD RD. S.E.				I Individual				
	R LAND & IMPROVEMENTS	T	2	Residential	Taxable Total:	116,600	160,800	0	277,400
1500215	9310228 H 26 SW-6-20-2-5 7,138 Sq. Feet 1607 SOUTHWOOD RD. S.E.				I Individual				
	R LAND & IMPROVEMENTS	T	2	Residential	Taxable Total:	114,400	148,700	0	263,100
1500220	9310228 H 27 SW-6-20-2-5 7,166 Sq. Feet 1605 SOUTHWOOD RD. S.E.				I Individual				
	R LAND & IMPROVEMENTS	T	2	Residential	Taxable Total:	114,600	159,000	0	273,600
1500240	7610939 H 21 SW-6-20-2-5 7,250 Sq. Feet 1519 SOUTHWOOD RD. S.E.				I Individual				
	R LAND & IMPROVEMENTS	T	2	Residential	Taxable Total:	114,900	110,800	0	225,700
1500250	7610939 H 22 SW-6-20-2-5 7,550 Sq. Feet 1515 SOUTHWOOD RD. S.E.				I Individual				
	R LAND & IMPROVEMENTS	T	2	Residential	Taxable Total:	116,300	116,200	0	232,500
1500260	7610939 H 23 SW-6-20-2-5 7,750 Sq. Feet 1511 SOUTHWOOD RD. S.E.				I Individual				
	R LAND & IMPROVEMENTS	T	2	Residential	Taxable Total:	117,100	250,300	0	367,400





## 2022 Assessment Roll for 2023 Taxation

Assessment Year: 2022  
Tax Year: 2023

Roll	Legal Address					Land	Impr.	Other	Total
1500270	7610939 H 24 SW-6-20-2-5 7,950 Sq. Feet 1507 SOUTHWOOD RD. S.E.				I Individual				
	R LAND & IMPROVEMENTS	T	2	Residential	Taxable Total:	118,000	112,000	0	230,000
1500280	7610939 H 25 SW-6-20-2-5 10,230 Sq. Feet 1503 SOUTHWOOD RD. S.E.				I Individual				
	R LAND & IMPROVEMENTS	T	2	Residential	Taxable Total:	136,400	157,500	0	293,900
1500310	0011986 1 SW-6-20-2-5 5,589 Sq. Feet 101 BAILEY RIDGE PLACE S.E.				I Individual				
	R LAND & IMPROVEMENTS	T	2	Residential	Taxable Total:	114,700	259,900	0	374,600
1500320	0011986 2 SW-6-20-2-5 6,028 Sq. Feet 103 BAILEY RIDGE PLACE S.E.				I Individual				
	R LAND & IMPROVEMENTS	T	2	Residential	Taxable Total:	120,700	330,200	0	450,900
1500330	0011986 3 SW-6-20-2-5 6,028 Sq. Feet 105 BAILEY RIDGE PLACE S.E.				I Individual				
	R LAND & IMPROVEMENTS	T	2	Residential	Taxable Total:	120,700	291,700	0	412,400
1500340	0011986 4 SW-6-20-2-5 6,028 Sq. Feet 107 BAILEY RIDGE PLACE S.E.				I Individual				
	R LAND & IMPROVEMENTS	T	2	Residential	Taxable Total:	120,700	292,700	0	413,400
1500350	0011986 5 SW-6-20-2-5 6,028 Sq. Feet 109 BAILEY RIDGE PLACE S.E.				I Individual				
	R LAND & IMPROVEMENTS	T	2	Residential	Taxable Total:	120,700	269,000	0	389,700
1500360	0011986 6 SW-6-20-2-5 6,028 Sq. Feet 111 BAILEY RIDGE PLACE S.E.				I Individual				
	R LAND & IMPROVEMENTS	T	2	Residential	Taxable Total:	120,700	274,100	0	394,800
1500370	0011986 7 SW-6-20-2-5 6,028 Sq. Feet 113 BAILEY RIDGE PLACE S.E.				I Individual				
	R LAND & IMPROVEMENTS	T	2	Residential	Taxable Total:	120,700	277,900	0	398,600
1500380	0011986 8 SW-6-20-2-5 6,028 Sq. Feet 115 BAILEY RIDGE PLACE S.E.				I Individual				
	R LAND & IMPROVEMENTS	T	2	Residential	Taxable Total:	120,700	266,100	0	386,800
1500390	0011986 9 SW-6-20-2-5 6,028 Sq. Feet 117 BAILEY RIDGE PLACE S.E.				I Individual				
	R LAND & IMPROVEMENTS	T	2	Residential	Taxable Total:	120,700	314,900	0	435,600



# 2022 Assessment Roll for 2023 Taxation

Assessment Year: 2022  
Tax Year: 2023

Roll	Legal Address					Land	Impr.	Other	Total
1500400	0011986 10 SW-6-20-2-5 6,025 Sq. Feet 119 BAILEY RIDGE PLACE S.E.				I Individual				
	R LAND & IMPROVEMENTS	T	2	Residential	Taxable Total:	120,700	301,700	0	422,400
1500410	0011986 11 SW-6-20-2-5 7,543 Sq. Feet 121 BAILEY RIDGE PLACE S.E.				I Individual				
	R LAND & IMPROVEMENTS	T	2	Residential	Taxable Total:	127,900	308,100	0	436,000
1500420	0011986 12 SW-6-20-2-5 9,207 Sq. Feet 123 BAILEY RIDGE PLACE S.E.				I Individual				
	R LAND & IMPROVEMENTS	T	2	Residential	Taxable Total:	149,400	343,000	0	492,400
1500430	0011986 13 SW-6-20-2-5 7,629 Sq. Feet 125 BAILEY RIDGE PLACE S.E.				I Individual				
	R LAND & IMPROVEMENTS	T	2	Residential	Taxable Total:	141,200	324,600	0	465,800
1500440	0011986 14 SW-6-20-2-5 6,410 Sq. Feet 116 BAILEY RIDGE PLACE S.E.				I Individual				
	R LAND & IMPROVEMENTS	T	2	Residential	Taxable Total:	134,800	271,300	0	406,100
1500450	0011986 15 SW-6-20-2-5 6,607 Sq. Feet 114 BAILEY RIDGE PLACE S.E.				I Individual				
	R LAND & IMPROVEMENTS	T	2	Residential	Taxable Total:	135,800	275,000	0	410,800
1500460	0011986 16 SW-6-20-2-5 6,886 Sq. Feet 112 BAILEY RIDGE PLACE S.E.				I Individual				
	R LAND & IMPROVEMENTS	T	2	Residential	Taxable Total:	137,300	265,600	0	402,900
1500470	0011986 17 SW-6-20-2-5 6,884 Sq. Feet 118 BAILEY RIDGE CLOSE S.E.				I Individual				
	R LAND & IMPROVEMENTS	T	2	Residential	Taxable Total:	137,300	276,100	0	413,400
1500480	0011986 18 SW-6-20-2-5 6,586 Sq. Feet 116 BAILEY RIDGE CLOSE S.E.				I Individual				
	R LAND & IMPROVEMENTS	T	2	Residential	Taxable Total:	135,700	279,100	0	414,800
1500490	0011986 19 SW-6-20-2-5 6,351 Sq. Feet 114 BAILEY RIDGE CLOSE S.E.				I Individual				
	R LAND & IMPROVEMENTS	T	2	Residential	Taxable Total:	134,500	309,000	0	443,500
1500500	0011986 20 SW-6-20-2-5 7,965 Sq. Feet 112 BAILEY RIDGE CLOSE S.E.				I Individual				
	R LAND & IMPROVEMENTS	T	2	Residential	Taxable Total:	142,900	284,600	0	427,500



# 2022 Assessment Roll for 2023 Taxation

Assessment Year: 2022  
Tax Year: 2023

Roll	Legal Address					Land	Impr.	Other	Total
1500510	0011986 21 SW-6-20-2-5 6,570 Sq. Feet 110 BAILEY RIDGE CLOSE S.E.				I Individual				
	R LAND & IMPROVEMENTS	T	2	Residential	Taxable Total:	141,800	376,000	0	517,800
1500520	0011986 22 SW-6-20-2-5 7,965 Sq. Feet 108 BAILEY RIDGE CLOSE S.E.				I Individual				
	R LAND & IMPROVEMENTS	T	2	Residential	Taxable Total:	136,400	382,800	0	519,200
1500530	0011986 23 SW-6-20-2-5 6,637 Sq. Feet 106 BAILEY RIDGE CLOSE S.E.				I Individual				
	R LAND & IMPROVEMENTS	T	2	Residential	Taxable Total:	123,600	273,300	0	396,900
1500540	0011986 24 SW-6-20-2-5 6,324 Sq. Feet 104 BAILEY RIDGE CLOSE S.E.				I Individual				
	R LAND & IMPROVEMENTS	T	2	Residential	Taxable Total:	122,100	250,100	0	372,200
1500550	0011986 25 SW-6-20-2-5 6,727 Sq. Feet 102 BAILEY RIDGE CLOSE S.E.				I Individual				
	R LAND & IMPROVEMENTS	T	2	Residential	Taxable Total:	124,100	272,000	0	396,100
1500560	0011979 1ER SW-6-20-2-5 6.94 Acres 118 BAILEY RIDGE PLACE S.E.				M Municipal				
	NR LAND	E	28	Municipal Reserve	Exempt Total:	294,300	0	0	294,300
1500570	0011979 5PUL SW-6-20-2-5 2,691 Sq. Feet 1512 SOUTHWOOD ROAD S.E				M Municipal				
	NR LAND	E	28	Municipal Reserve	Exempt Total:	46,200	0	0	46,200
1500580	0011979 4MR SW-6-20-2-5 9,418 Sq. Feet 1516 SOUTHWOOD ROAD S.E				M Municipal				
	NR LAND	E	28	Municipal Reserve	Exempt Total:	116,300	0	0	116,300
1500590	0011979 3MR SW-6-20-2-5 7.17 Acres 910 DECALTA ROAD S.E				M Municipal				
	NR LAND	E	28	Municipal Reserve	Exempt Total:	299,100	0	0	299,100
1501000	8011291 2 W1 30,928 Sq. Feet 103 CALKINS PLACE S.E.				I Individual				
	R LAND & IMPROVEMENTS	T	2	Residential	Taxable Total:	161,500	226,400	0	387,900
1501005	8011291 2 E1 1.00 Acres 107 CALKINS PLACE S.E.				I Individual				
	R LAND & IMPROVEMENTS	T	2	Residential	Taxable Total:	198,700	139,800	0	338,500



# 2022 Assessment Roll for 2023 Taxation

Assessment Year: 2022  
Tax Year: 2023

Roll	Legal Address					Land	Impr.	Other	Total
1501010	8011291 2 2 1.81 Acres 626 CALKINS PLACE S.E.				I Individual				
	R LAND & IMPROVEMENTS	T	2	Residential	Taxable Total:	168,100	133,000	0	301,100
1501015	9511646 2 9 NW-6-20-2-5 23,868 Sq. Feet 708 CAULKINS PLACE S.E				1995 Subdivision I Individual				
	R LAND & IMPROVEMENTS	T	2	Residential	Taxable Total:	150,900	373,100	0	524,000
1501020	9511646 2 8 NW-6-20-2-5 23,868 Sq. Feet 702 CALKINS PLACE S.E.				I Individual				
	R LAND & IMPROVEMENTS	T	2	Residential	Taxable Total:	150,900	74,700	0	225,600
1501030	8011291 2 4 NW-6-20-2-5 1.15 Acres 802 CALKINS PLACE S.E.				I Individual				
	R LAND & IMPROVEMENTS	T	2	Residential	Taxable Total:	218,500	116,900	0	335,400
1501040	8011291 2 5 W -6-20-2-5 1.05 Acres 822 CALKINS PLACE S.E.				I Individual				
	R LAND & IMPROVEMENTS	T	2	Residential	Taxable Total:	215,200	192,700	0	407,900
1501050	8011291 2 6 33,454 Sq. Feet 844 CALKINS PLACE S.E.				I Individual				
	R LAND & IMPROVEMENTS	T	2	Residential	Taxable Total:	165,300	240,000	0	405,300
1501060	8910678 2 19 18,295 Sq. Feet 906 CALKINS PLACE S.E.				I Individual				
	R LAND & IMPROVEMENTS	T	2	Residential	Taxable Total:	142,400	190,400	0	332,800
1501065	8910678 2 20 29,185 Sq. Feet 1010 CALKINS PLACE S.E				I Individual				
	R LAND & IMPROVEMENTS	T	2	Residential	Taxable Total:	166,800	270,100	0	436,900
1501070	8011291 1 8 1.04 Acres 1065 CALKINS PLACE S.E.				I Individual				
	R LAND & IMPROVEMENTS	T	2	Residential	Taxable Total:	279,300	194,400	0	473,700
1501080	8011291 1 9 34,761 Sq. Feet 1047 CALKINS PLACE S.E.				I Individual				
	R LAND & IMPROVEMENTS	T	2	Residential	Taxable Total:	217,500	584,900	0	802,400
1501090	8011291 1 10 27,007 Sq. Feet 1025 CALKINS PLACE S.E.				River Frontage I Individual				
	R LAND & IMPROVEMENTS	T	2	Residential	Taxable Total:	210,100	360,000	0	570,100



# 2022 Assessment Roll for 2023 Taxation

Assessment Year: 2022  
Tax Year: 2023

Roll	Legal Address					Land	Impr.	Other	Total
1501100	8011291 1 11 SW-6-20-2-5 1.05 Acres 1003 CALKINS PLACE S.E.				I Individual				
	R LAND & IMPROVEMENTS	T	2	Residential	Taxable Total:	279,700	246,000	0	525,700
1501110	8011291 1 12 SW-6-20-2-5 1.03 Acres 883 CALKINS PLACE S.E.				I Individual				
	R LAND & IMPROVEMENTS	T	2	Residential	Taxable Total:	278,900	192,400	0	471,300
1501140	8011291 1 13 SW-6-20-2-5 42,602 Sq. Feet 865 CALKINS PLACE S.E.				I Individual				
	R LAND & IMPROVEMENTS	T	2	Residential	Taxable Total:	223,900	237,000	0	460,900
1501150	8011291 1 14 SW-6-20-2-5 1.02 Acres 843 CALKINS PLACE S.E.				I Individual				
	R LAND & IMPROVEMENTS	T	2	Residential	Taxable Total:	267,700	106,500	0	374,200
1501160	8011291 1 15 SW-6-20-2-5 40,467 Sq. Feet 725 CALKINS PLACE S.E.				I Individual				
	R LAND & IMPROVEMENTS	T	2	Residential	Taxable Total:	211,100	202,200	0	413,300
1501170	8011291 1 16 SW-6-20-2-5 1.25 Acres 701 CALKINS PLACE S.E.				I Individual				
	R LAND & IMPROVEMENTS	T	2	Residential	Taxable Total:	243,900	210,500	0	454,400
1501180	1511355 1 19MR SW-6-20-2-5 3.10 Acres 1105 CALKINS PLACE S.E				Water Treatment Plant M Municipal				
1501185	NR LAND & IMPROVEMENTS 8011291 1 17MR W-6-20-2-5 1.35 Acres 1105A Calkins Place SE	E	28	Municipal Reserve	Exempt Total:	316,500	10,300,000	0	10,616,500
	NR LAND	E	28	Municipal Reserve	Exempt Total:	95,100	0	0	95,100
1501190	8011291 1 18ER SW-6-20-2-5 7.30 Acres 625 Calkins Place S.E.				Lift Station in Calkins Place M Municipal				
	NR LAND & IMPROVEMENTS	E	28	Municipal Reserve	Exempt Total:	420,800	48,300	0	469,100
1502000	9412513 PTN2 SW-6-20-2-5 69.72 Acres 900 DECALTA ROAD SOUTH S.E				SE of Sheep River - NW of Bailey Ridge I Individual				
	R LAND	T	1	Residential Vacant	Taxable Total:	1,409,000	0	0	1,409,000
1503000	9412513 PTN2 W -6-20-2-5 54.57 Acres 1525 DECALTA ROAD S.E.				I Individual				
	F LAND	T	7	Farmland	Taxable Total:	18,700	0	0	18,700



# 2022 Assessment Roll for 2023 Taxation

Assessment Year: 2022  
Tax Year: 2023

Roll	Legal Address					Land	Impr.	Other	Total
1503020	0112061 UNIT 2 S -6-20-2-5 3,873 Sq. Feet 2 925 IMPERIAL DRIVE S.E.				Gateway Villas I Individual				
	R LAND & IMPROVEMENTS	T	2	Residential	Taxable Total:	117,300	279,200	0	396,500
1503030	0112061 UNIT 3 S -6-20-2-5 4,210 Sq. Feet 3 925 IMPERIAL DRIVE S.E.				Gateway Villas I Individual				
	R LAND & IMPROVEMENTS	T	2	Residential	Taxable Total:	128,800	261,700	0	390,500
1503040	0112061 UNIT 4 S -6-20-2-5 4,304 Sq. Feet 4 925 IMPERIAL DRIVE S.E.				Gateway Villas I Individual				
	R LAND & IMPROVEMENTS	T	2	Residential	Taxable Total:	132,000	295,800	0	427,800
1503050	0112061 UNIT 5 S -6-20-2-5 4,263 Sq. Feet 5 925 IMPERIAL DRIVE S.E.				Gateway Villas I Individual				
	R LAND & IMPROVEMENTS	T	2	Residential	Taxable Total:	130,600	288,800	0	419,400
1503060	0112061 UNIT 6 S -6-20-2-5 4,263 Sq. Feet 6 925 IMPERIAL DRIVE S.E.				Gateway Villas I Individual				
	R LAND & IMPROVEMENTS	T	2	Residential	Taxable Total:	130,600	291,100	0	421,700
1503070	0112061 UNIT 7 S -6-20-2-5 4,263 Sq. Feet 7 925 IMPERIAL DRIVE S.E.				Gateway Villas I Individual				
	R LAND & IMPROVEMENTS	T	2	Residential	Taxable Total:	130,600	284,500	0	415,100
1503080	0112061 UNIT 8 S -6-20-2-5 4,263 Sq. Feet 8 925 IMPERIAL DRIVE S.E.				Gateway Villas I Individual				
	R LAND & IMPROVEMENTS	T	2	Residential	Taxable Total:	130,600	264,800	0	395,400
1503090	0112061 UNIT 9 S -6-20-2-5 4,263 Sq. Feet 9 925 IMPERIAL DRIVE S.E.				Gateway Villas I Individual				
	R LAND & IMPROVEMENTS	T	2	Residential	Taxable Total:	130,600	262,900	0	393,500
1503100	0112061 UNIT 10 S -6-20-2-5 4,220 Sq. Feet 10 925 IMPERIAL DRIVE S.E.				Gateway Villas I Individual				
	R LAND & IMPROVEMENTS	T	2	Residential	Taxable Total:	129,100	297,600	0	426,700
1503110	0112061 UNIT 11 S -6-20-2-5 5,017 Sq. Feet 11 925 IMPERIAL DRIVE S.E.				Gateway Villas I Individual				
	R LAND & IMPROVEMENTS	T	2	Residential	Taxable Total:	148,600	317,700	0	466,300
1503120	0112061 UNIT 12 S -6-20-2-5 4,871 Sq. Feet 12 925 IMPERIAL DRIVE S.E.				Gateway Villas I Individual				
	R LAND & IMPROVEMENTS	T	2	Residential	Taxable Total:	145,500	309,300	0	454,800



# 2022 Assessment Roll for 2023 Taxation

Assessment Year: 2022  
Tax Year: 2023

Roll	Legal Address						Land	Impr.	Other	Total
1503130	0112061 UNIT 13 S -6-20-2-5 4,507 Sq. Feet 13 925 IMPERIAL DRIVE S.E					Gateway Villas I Individual				
	R LAND & IMPROVEMENTS	T	2	Residential		Taxable Total:	137,600	308,000	0	445,600
1503140	0112061 UNIT 14 S -6-20-2-5 4,553 Sq. Feet 14 925 IMPERIAL DRIVE S.E					Gateway Villas I Individual				
	R LAND & IMPROVEMENTS	T	2	Residential		Taxable Total:	138,600	313,100	0	451,700
1503150	0112061 UNIT 15 S -6-20-2-5 4,788 Sq. Feet 15 925 IMPERIAL DRIVE S.E					Gateway Villas I Individual				
	R LAND & IMPROVEMENTS	T	2	Residential		Taxable Total:	143,700	282,900	0	426,600
1503160	0112061 UNIT 16 S -6-20-2-5 4,223 Sq. Feet 16 925 IMPERIAL DRIVE S.E					Gateway Villas I Individual				
	R LAND & IMPROVEMENTS	T	2	Residential		Taxable Total:	129,200	298,900	0	428,100
1503170	0112061 UNIT 17 S -6-20-2-5 4,223 Sq. Feet 17 925 IMPERIAL DRIVE S.E					Gateway Villas I Individual				
	R LAND & IMPROVEMENTS	T	2	Residential		Taxable Total:	129,200	290,900	0	420,100
1503180	0112061 UNIT 18 S -6-20-2-5 4,223 Sq. Feet 18 925 IMPERIAL DRIVE S.E					Gateway Villas I Individual				
	R LAND & IMPROVEMENTS	T	2	Residential		Taxable Total:	124,800	295,700	0	420,500
1503190	0112061 UNIT 19 S -6-20-2-5 4,197 Sq. Feet 19 925 IMPERIAL DRIVE S.E					Gateway Villas I Individual				
	R LAND & IMPROVEMENTS	T	2	Residential		Taxable Total:	128,300	302,400	0	430,700
1503200	0112061 UNIT 20 S -6-20-2-5 4,197 Sq. Feet 20 925 IMPERIAL DRIVE S.E					Gateway Villas I Individual				
	R LAND & IMPROVEMENTS	T	2	Residential		Taxable Total:	128,300	268,200	0	396,500
1503210	0112061 UNIT 21 S -6-20-2-5 4,452 Sq. Feet 21 925 IMPERIAL DRIVE S.E					Gateway Villas I Individual				
	R LAND & IMPROVEMENTS	T	2	Residential		Taxable Total:	136,400	292,400	0	428,800
1503220	0112061 UNIT 22 S -6-20-2-5 4,596 Sq. Feet 22 925 IMPERIAL DRIVE S.E					Gateway Villas I Individual				
	R LAND & IMPROVEMENTS	T	2	Residential		Taxable Total:	139,500	317,100	0	456,600
1503230	0112061 UNIT 23 S -6-20-2-5 4,472 Sq. Feet 23 925 IMPERIAL DRIVE S.E					Gateway Villas I Individual				
	R LAND & IMPROVEMENTS	T	2	Residential		Taxable Total:	136,800	302,000	0	438,800



# 2022 Assessment Roll for 2023 Taxation

Assessment Year: 2022  
Tax Year: 2023

Roll	Legal Address						Land	Impr.	Other	Total
1503240	0112061 UNIT 24 S -6-20-2-5 24 925 IMPERIAL DRIVE S.E	9,052 Sq. Feet				Gateway Villas I Individual				
	R LAND & IMPROVEMENTS		T	2	Residential	Taxable Total:	190,700	295,700	0	486,400
1503250	0112061 UNIT 25 S -6-20-2-5 25 925 IMPERIAL DRIVE S.E	8,913 Sq. Feet				Gateway Villas I Individual				
	R LAND & IMPROVEMENTS		T	2	Residential	Taxable Total:	189,800	297,400	0	487,200
1503260	0112061 UNIT 26 S -6-20-2-5 26 925 IMPERIAL DRIVE S.E	4,280 Sq. Feet				Gateway Condos I Individual				
	R LAND & IMPROVEMENTS		T	2	Residential	Taxable Total:	131,200	304,200	0	435,400
1503270	0112061 UNIT 27 S -6-20-2-5 27 925 IMPERIAL DRIVE S.E	4,174 Sq. Feet				Gateway Villas I Individual				
	R LAND & IMPROVEMENTS		T	2	Residential	Taxable Total:	127,500	306,200	0	433,700
1503280	0112061 UNIT 28 S -6-20-2-5 28 925 IMPERIAL DRIVE S.E	4,174 Sq. Feet				Gateway Villas I Individual				
	R LAND & IMPROVEMENTS		T	2	Residential	Taxable Total:	127,500	313,300	0	440,800
1503290	0112061 UNIT 29 S -6-20-2-5 29 925 IMPERIAL DRIVE S.E	4,175 Sq. Feet				Gateway Villas I Individual				
	R LAND & IMPROVEMENTS		T	2	Residential	Taxable Total:	127,600	290,500	0	418,100
1503300	0112061 UNIT 30 S -6-20-2-5 30 925 IMPERIAL DRIVE S.E	4,176 Sq. Feet				Gateway Villas I Individual				
	R LAND & IMPROVEMENTS		T	2	Residential	Taxable Total:	127,600	308,700	0	436,300
1503310	0112061 UNIT 31 S -6-20-2-5 31 925 IMPERIAL DRIVE S.E	4,176 Sq. Feet				Gateway Villas I Individual				
	R LAND & IMPROVEMENTS		T	2	Residential	Taxable Total:	127,600	273,200	0	400,800
1503320	0112061 UNIT 32 S -6-20-2-5 32 925 IMPERIAL DRIVE S.E	4,177 Sq. Feet				Gateway Villas I Individual				
	R LAND & IMPROVEMENTS		T	2	Residential	Taxable Total:	127,600	280,700	0	408,300
1503330	0112061 UNIT 33 S -6-20-2-5 33 925 IMPERIAL DRIVE S.E	4,177 Sq. Feet				Gateway Villas I Individual				
	R LAND & IMPROVEMENTS		T	2	Residential	Taxable Total:	127,600	310,000	0	437,600
1503340	0112061 UNIT 34 S -6-20-2-5 34 925 IMPERIAL DRIVE S.E	4,178 Sq. Feet				Gateway Villas I Individual				
	R LAND & IMPROVEMENTS		T	2	Residential	Taxable Total:	127,700	262,600	0	390,300





# 2022 Assessment Roll for 2023 Taxation

Assessment Year: 2022  
Tax Year: 2023

Roll	Legal Address						Land	Impr.	Other	Total
1503350	0112061 UNIT 35 S -6-20-2-5 4,520 Sq. Feet 35 925 IMPERIAL DRIVE S.E					Gateway Villas I Individual				
	R LAND & IMPROVEMENTS	T	2	Residential		Taxable Total:	137,900	296,700	0	434,600
1503360	0112061 UNIT 36 S -6-20-2-5 4,661 Sq. Feet 36 925 IMPERIAL DRIVE S.E					Gateway Villas I Individual				
	R LAND & IMPROVEMENTS	T	2	Residential		Taxable Total:	140,900	317,700	0	458,600
1503370	0112061 UNIT 37 S -6-20-2-5 6,675 Sq. Feet 37 925 IMPERIAL DRIVE S.E					Gateway Villas I Individual				
	R LAND & IMPROVEMENTS	T	2	Residential		Taxable Total:	174,600	292,500	0	467,100
1503380	0112061 UNIT 38 S -6-20-2-5 3,994 Sq. Feet 38 925 IMPERIAL DRIVE S.E					Gateway Villas I Individual				
	R LAND & IMPROVEMENTS	T	2	Residential		Taxable Total:	121,400	320,000	0	441,400
1503390	0112061 UNIT 39 S -6-20-2-5 4,334 Sq. Feet 39 925 IMPERIAL DRIVE S.E					Gateway Villas I Individual				
	R LAND & IMPROVEMENTS	T	2	Residential		Taxable Total:	133,000	316,100	0	449,100
1503400	0112061 UNIT 40 S -6-20-2-5 4,334 Sq. Feet 40 925 IMPERIAL DRIVE S.E					Gateway Villas I Individual				
	R LAND & IMPROVEMENTS	T	2	Residential		Taxable Total:	114,600	286,100	0	400,700
1503410	0112061 UNIT 41 S -6-20-2-5 4,334 Sq. Feet 41 925 IMPERIAL DRIVE S.E					Gateway Villas I Individual				
	R LAND & IMPROVEMENTS	T	2	Residential		Taxable Total:	114,600	335,000	0	449,600
1503420	0112061 UNIT 42 S -6-20-2-5 4,334 Sq. Feet 42 925 IMPERIAL DRIVE S.E					Gateway Villas I Individual				
	R LAND & IMPROVEMENTS	T	2	Residential		Taxable Total:	114,600	297,800	0	412,400
1503430	0112061 UNIT 43 S -6-20-2-5 3,808 Sq. Feet 43 925 IMPERIAL DRIVE S.E					Gateway Villas I Individual				
	R LAND & IMPROVEMENTS	T	2	Residential		Taxable Total:	99,200	260,400	0	359,600
1503440	0112061 UNIT 44MR S -6-20-2-5 15,377 Sq. Feet 44 925 IMPERIAL DRIVE S.E					Gateway Villas Municipal Reserve M Municipal				
	NR LAND	E	28	Municipal Reserve		Exempt Total:	21,800	0	0	21,800
1503450	0112061 UNIT 45MR S -6-20-2-5 1,621 Sq. Feet 45 925 IMPERIAL DRIVE S.E					Gateway Villas Municipal Reserve M Municipal				
	NR LAND	E	28	Municipal Reserve		Exempt Total:	6,500	0	0	6,500



## 2022 Assessment Roll for 2023 Taxation

Assessment Year: 2022  
Tax Year: 2023

Roll	Legal Address					Land	Impr.	Other	Total
1503460	0112061 UNIT 46PUL S -6-20-2-5 1,553 Sq. Feet 46 925 IMPERIAL DRIVE S.E					Gateway Villas Public Utility Lot M Municipal			
	NR LAND	E	28	Municipal Reserve	Exempt Total:	9,400	0	0	9,400
1504000	0614048 1 1 SE-6-20-2-5 26.08 Acres 500 16TH AVENUE S.E.				I Individual				
	F LAND	T	7	Farmland	Taxable Total:	8,900	0	0	8,900
1600000	0812833 1 3 E-6-20-2-5 78.54 Acres 700 16TH AVENUE S.E.				C Corporation				
	F LAND	T	7	Farmland	Taxable Total:	26,900	0	0	26,900
1600010	0910078 1 4 E -6-20-2-5 36.15 Acres 600 16TH AVENUE S.E.				I Individual				
	F LAND	T	7	Farmland	Taxable Total:	12,400	0	0	12,400