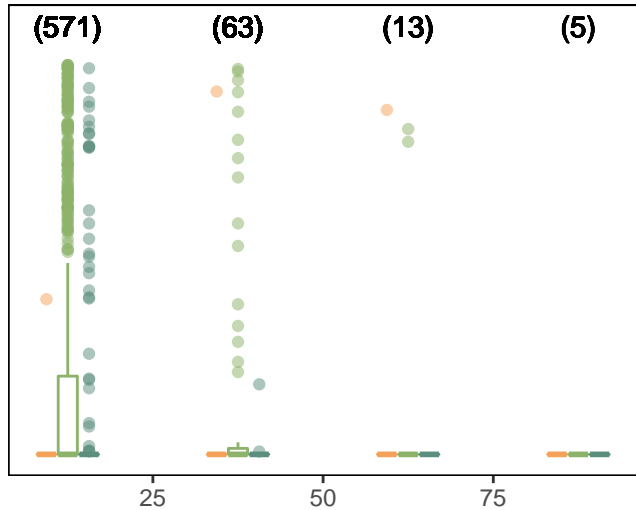
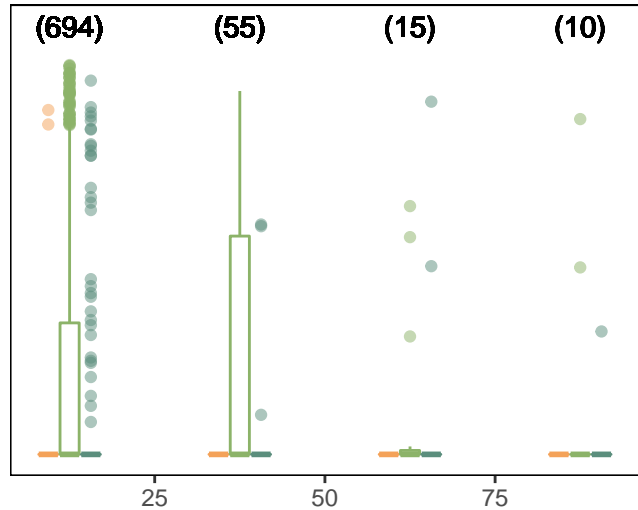
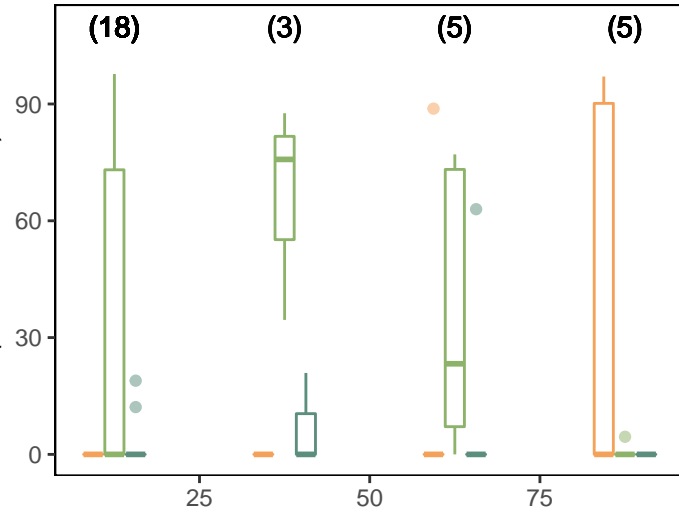


% plot area covered by disturbance  
(Senf estimation)

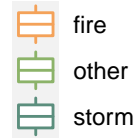
### Fire disturbance

### Other disturbance

### Storm disturbance



Senf\_type



Disturbance intensity (%)

(NFI field estimation)