

## **Legal Notices for 2019 Precinct Changes**

### **Precinct divisions, redvisions, alteration, formation, or consolidation**

1. **Public Notice of Election Day Precinct Boundary Modification** The Columbia County Board of Elections does hereby provide notice, as required in O.C.G.A. §§ 21-2-262(a) and 21-2-262(c), of a change of precinct boundaries involving the 020-Harlem Branch Library, 025-Bessie Thomas Community Ctr., and 026-Philadelphia Methodist Church precincts. In order to account for splitting precinct 020-Harlem Branch Library into three precincts, the proposed boundary modification will adjust the boundary lines for 020-Harlem Branch Library, 025-Bessie Thomas Community Ctr., and 026-Philadelphia Methodist Church precincts to evenly distribute the voters and adjust for the two new precincts 022-Harlem Senior Center and 024-Second Mount Moriah Baptist Church. Precinct boundary maps are currently on file in the Board of Elections Office, 500 Faircloth Drive, Building E, Evans, GA 30809, and any affected or interested citizens are encouraged and invited to view the maps at that office. The available maps will depict the current precinct boundaries as well as the proposed boundaries. This change in the above-mentioned boundaries will be considered and may become final on August 6, 2019. Any person objecting to these modifications must file his or her objections with the Director prior to such date. Should you have any questions regarding these precinct boundary modifications, please call the Board of Elections at 706-868-3355.
2. **Public Notice of Election Day Precinct Formation** The Columbia County Board of Elections does hereby provide notice, as required in O.C.G.A. §§ 21-2-262(a) and 21-2-262(c), of a division of precinct 020-Harlem Branch Library and formation of precincts 022-Harlem Senior Center and 024-Second Mount Moriah Baptist Church. In order to account for growth and to accommodate past and future annexation, precinct 020-Harlem Branch Library will be divided into three precincts. The two new precincts, 022-Harlem Senior Center and 024-Second Mount Moriah Baptist Church, will have boundary lines that evenly distribute voters. Precinct boundary maps are currently on file in the Board of Elections Office, 500 Faircloth Drive, Building E, Evans, GA 30809, and any affected or interested citizens are encouraged and invited to view the maps at that office. The available maps will depict the current precinct boundaries as well as the proposed boundaries. This change in the above-mentioned boundaries will be considered and may become final on August 6, 2019. Any person objecting to these modifications must file his or her objections with the Director prior to such date. Should you have any questions regarding these precinct boundary modifications, please call the Board of Elections at 706-868-3355.
3. **Public Notice of Election Day Precinct Consolidation and Boundary Modification** The Columbia County Board of Elections does hereby provide notice, as required in O.C.G.A. §§ 21-2-262(a) and 21-2-262(c), of a consolidation involving precincts

070-Blanchard Park and 074-MTZ.-Col. Fire Dept. #4 and of a change of precinct boundaries involving the 070-Blanchard Park and 085-Trinity Baptist Church precincts. In order to resolve ongoing issues with precinct 074-MTZ.-Col. Fire Dept. #4, the consolidation of precincts 070-Blanchard Park and 074-MTZ.-Col. Fire Dept. #4 is necessary. In order to account for the consolidation of precincts 070-Blanchard Park and 074-MTZ.-Col. Fire Dept. #4, the proposed boundary modification will re-align the 070-Blanchard Park and 085-Trinity Baptist Church precinct boundary to evenly distribute voters. Precinct boundary maps are currently on file in the Board of Elections Office, 500 Faircloth Drive, Building E, Evans, GA 30809, and any affected or interested citizens are encouraged and invited to view the maps at that office. The available maps will depict the current precinct boundaries as well as the proposed boundaries. This change in the above-mentioned boundaries will be considered and may become final on August 6, 2019. Any person objecting to these modifications must file his or her objections with the Director prior to such date. Should you have any questions regarding these precinct boundary modifications, please call the Board of Elections at 706-868-3355.

#### Precinct facility changes

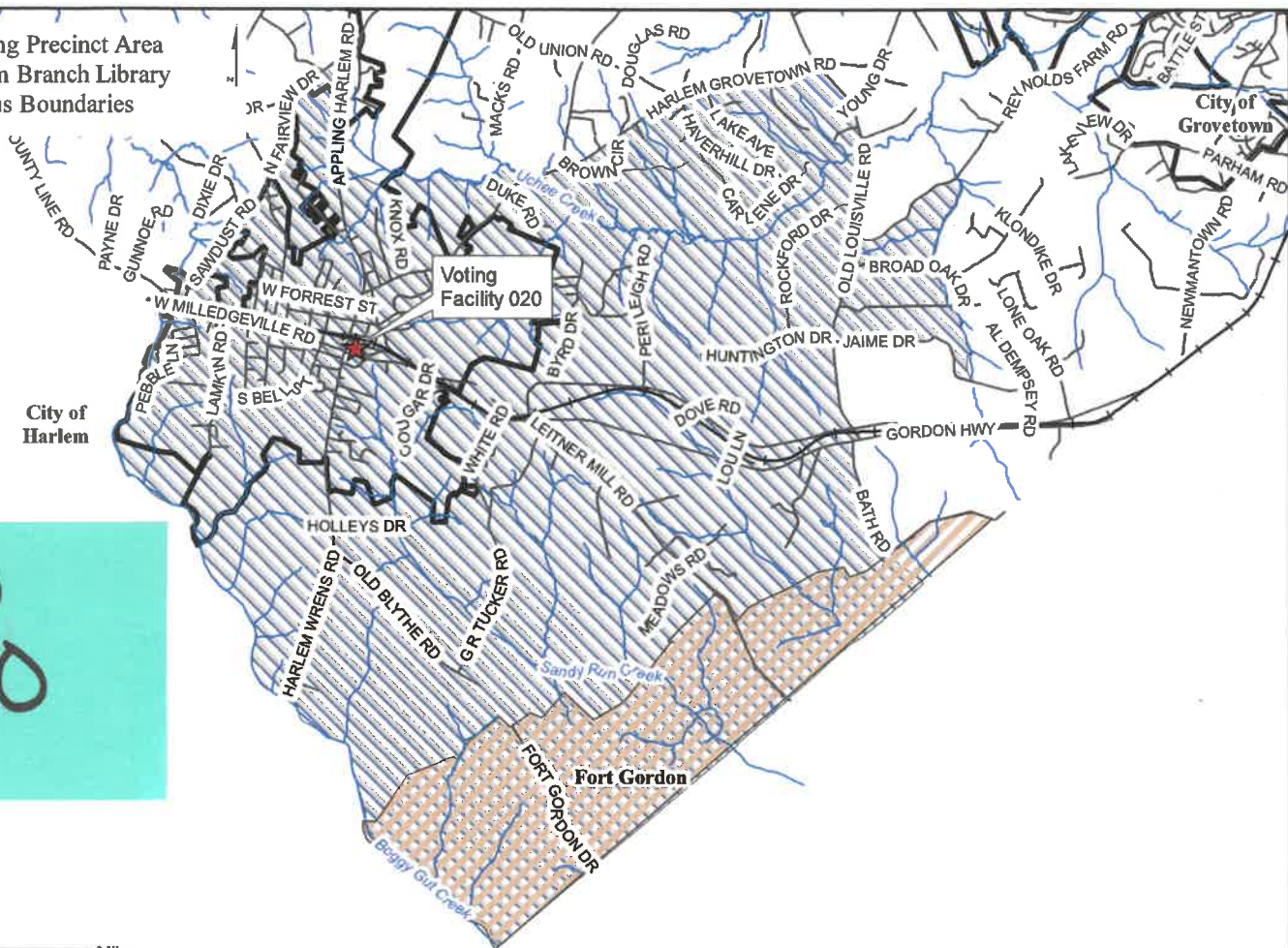
1. NOTICE OF ELECTION DAY POLLING PLACE CHANGE COLUMBIA COUNTY, GEORGIA Pursuant to O.C.G.A. 21-2-265, you are hereby notified of a change in the Election Day polling location for the voters in Precinct 062 – Redeemer Presbyterian Church. The Board of Elections will vote on relocating the voters of this precinct for the next scheduled election. Redeemer Presbyterian Church is no longer available as a polling location. The Board of Elections will relocate the voters of this precinct effective for the next scheduled election on November 5, 2019. The proposed change is as follows: Old Voting Location Redeemer Presbyterian Church 2540 William Few Parkway, Evans, Georgia 30809 New Voting Location Parkway Baptist Church 2543 William Few Parkway, Evans, Georgia 30809. The change will be effective immediately after approval by the Board of Elections. If you have any questions concerning this polling location change or your voter registration status, please call the Board of Elections at 706-868-3355. Your voter registration status may also be checked online at [www.mvp.sos.ga.gov](http://www.mvp.sos.ga.gov) or by using the free mobile app GA SOS.
2. NOTICE OF ELECTION DAY POLLING PLACE CHANGE COLUMBIA COUNTY, GEORGIA Pursuant to O.C.G.A. 21-2-265, you are hereby notified of a change in the Election Day polling location for the voters in Precinct 063 – Riverside Elementary School. The Board of Elections will vote on relocating the voters of this precinct for the next scheduled election. The proposed change is as follows: Old Voting Location Riverside Elementary School 4431 Hardy McManus Road, Evans, Georgia 30809 New Voting Location Riverview Church 1244 Furys Ferry Road, Evans, Georgia 30809. The change will be effective immediately after approval by the Board of Elections. If you have any questions concerning this polling location

change or your voter registration status, please call the Board of Elections at 706-868-3355. Your voter registration status may also be checked online at [www.mvp.sos.ga.gov](http://www.mvp.sos.ga.gov) or by using the free mobile app GA SOS.

3. NOTICE OF ELECTION DAY POLLING PLACE CHANGE COLUMBIA COUNTY, GEORGIA Pursuant to O.C.G.A. 21-2-265, you are hereby notified of a change in the Election Day polling location for the voters in Precinct 105 – Stevens Creek Elementary School. The Board of Elections will vote on relocating the voters of this precinct for the next scheduled election. The proposed change is as follows: Old Voting Location Stevens Creek Elementary School 3780 Evans to Locks Road, Evans, Georgia 30907 New Voting Location The Claiborne at West Lake 557 Furrys Ferry Road, Evans, Georgia 30907. The change will be effective immediately after approval by the Board of Elections. If you have any questions concerning this polling location change or your voter registration status, please call the Board of Elections at 706-868-3355. Your voter registration status may also be checked online at [www.mvp.sos.ga.gov](http://www.mvp.sos.ga.gov) or by using the free mobile app GA SOS.

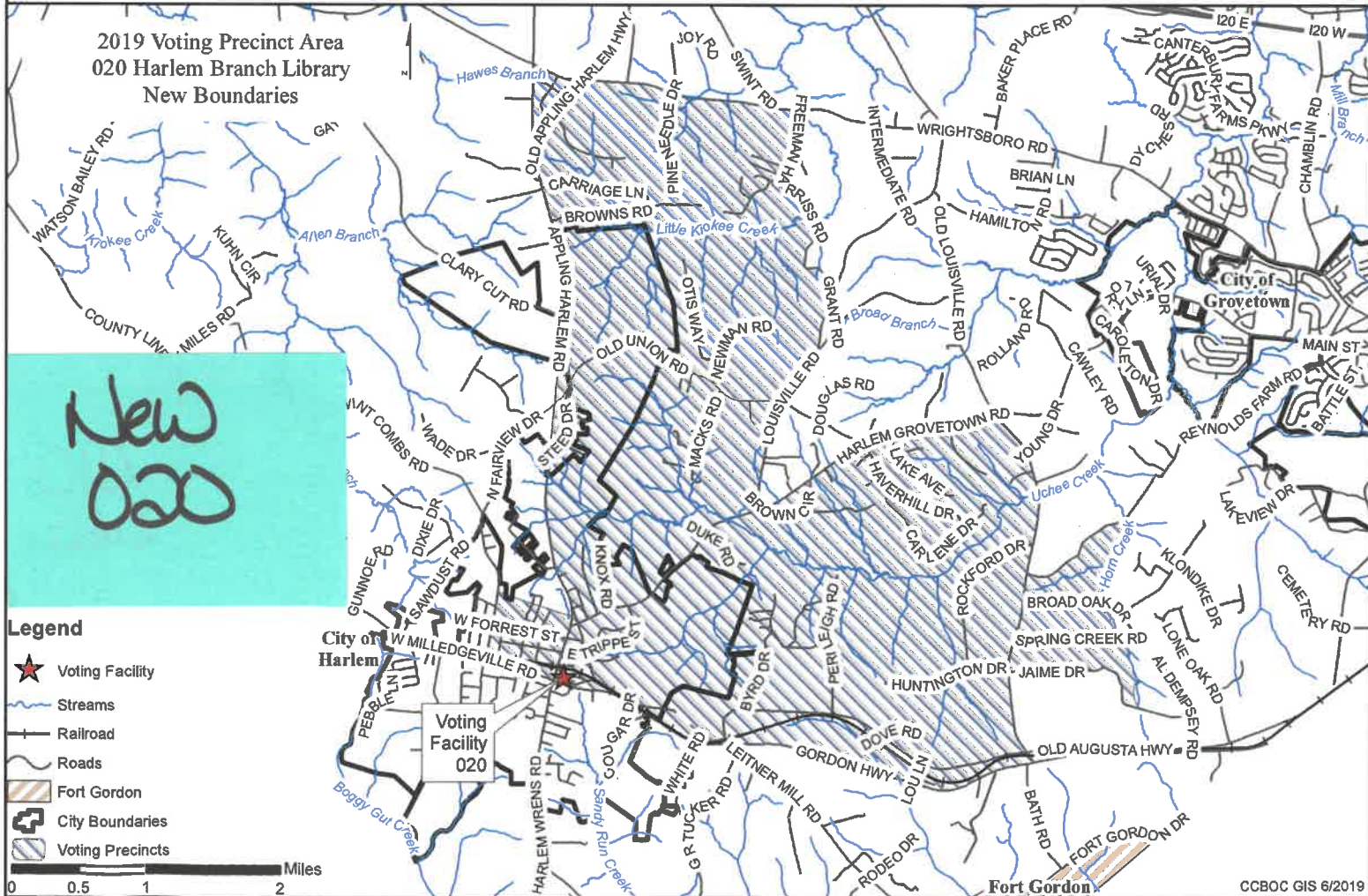


2019 Voting Precinct Area  
020 Harlem Branch Library  
Previous Boundaries



Old  
020

2019 Voting Precinct Area  
020 Harlem Branch Library  
New Boundaries



New  
020

Legend

- ★ Voting Facility
- Streams
- Railroad
- Roads
- Fort Gordon
- City Boundaries
- Voting Precincts

0 0.5 1 2 Miles



2019 Voting Precinct Area  
Area to be Divided from  
020 Harlem Branch Library  
Previous Boundaries

OLD  
020

0 0.4 0.8 1.6 Miles

2019 Voting Precinct Area  
022 Harlem Senior Center  
New Boundaries

Voting  
Facility 022

New  
022  
Senior Center

# Legend

-  Voting Facility
-  Streams
-  Railroad
-  Roads
-  Fort Gordon
-  City Boundaries
-  073022
-  073020

0 0.4 0.8 1.6 Miles



2019 Voting Precinct Area  
Area to be Divided from  
020 Harlem Branch Library and  
025 Bessie Thomas Community Ctr.  
Previous Boundaries

OLD  
020/025

0 0.375 0.75 1.5 Miles



2019 Voting Precinct Area  
024 Second Mount Moriah  
Baptist Church  
New Boundaries

NEW  
024/025

# Legend

- ★ Voting Facility
- Streams
- Railroad
- Roads
- City Boundaries
- 073024
- 073020
- 073025

0 0.375 0.75 1.5 Miles



2019 Voting Precinct Area  
025 Bessie Thomas Community Ctr.  
Previous Boundaries

Old  
025

0 0.5 1 2 Miles

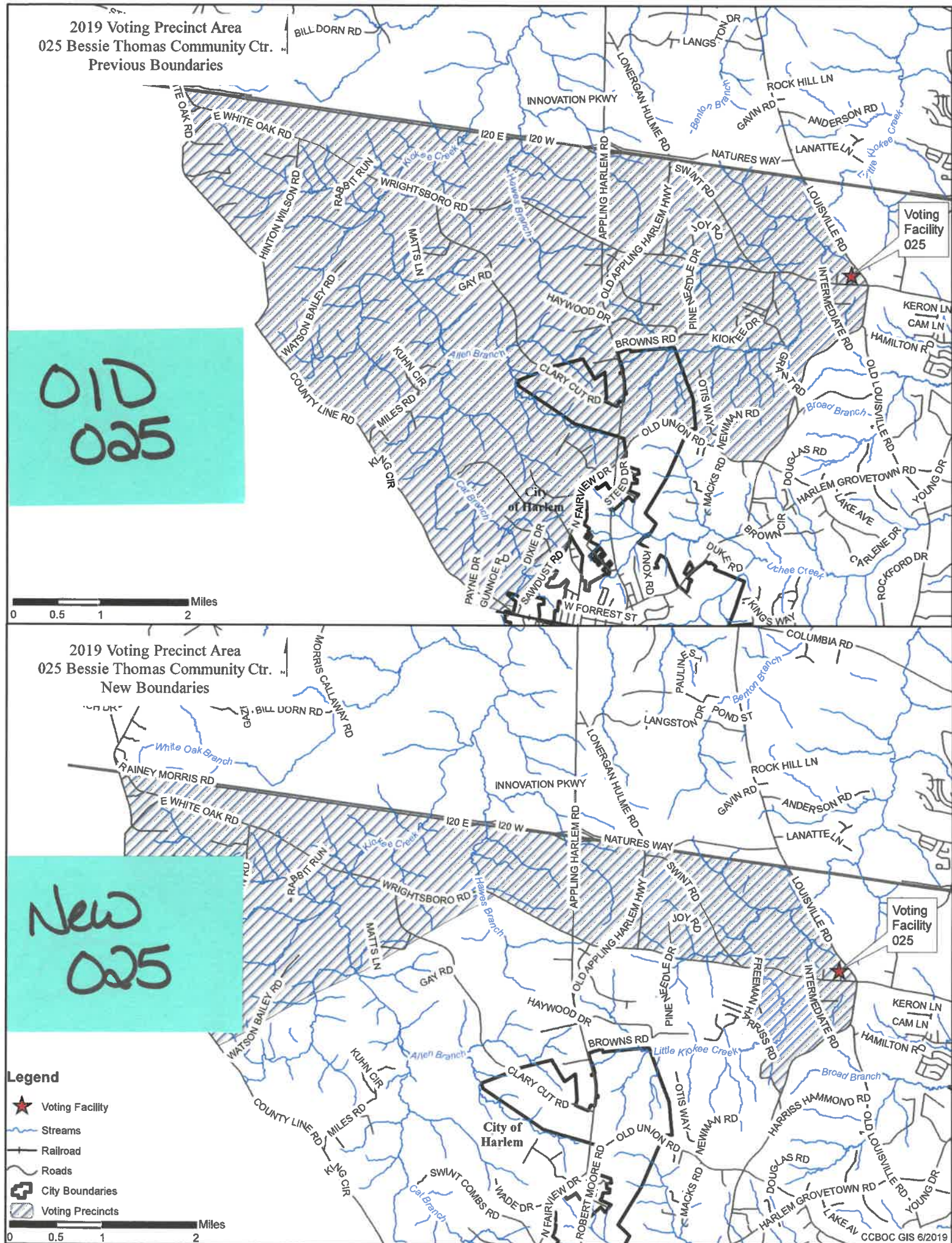
2019 Voting Precinct Area  
025 Bessie Thomas Community Ctr.  
New Boundaries

New  
025

Legend

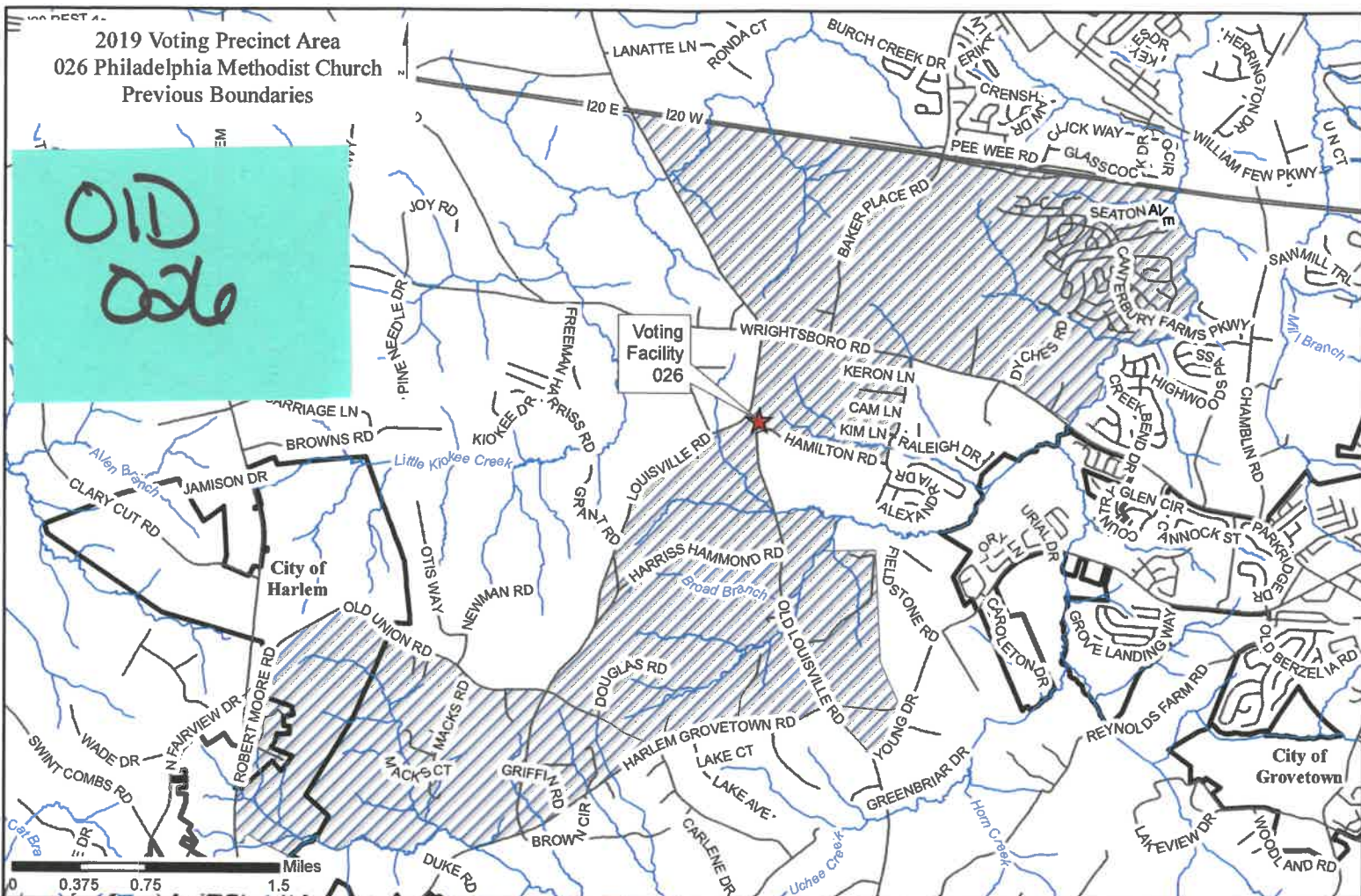
- ★ Voting Facility
- Streams
- Railroad
- Roads
- City Boundaries
- Voting Precincts

0 0.5 1 2 Miles

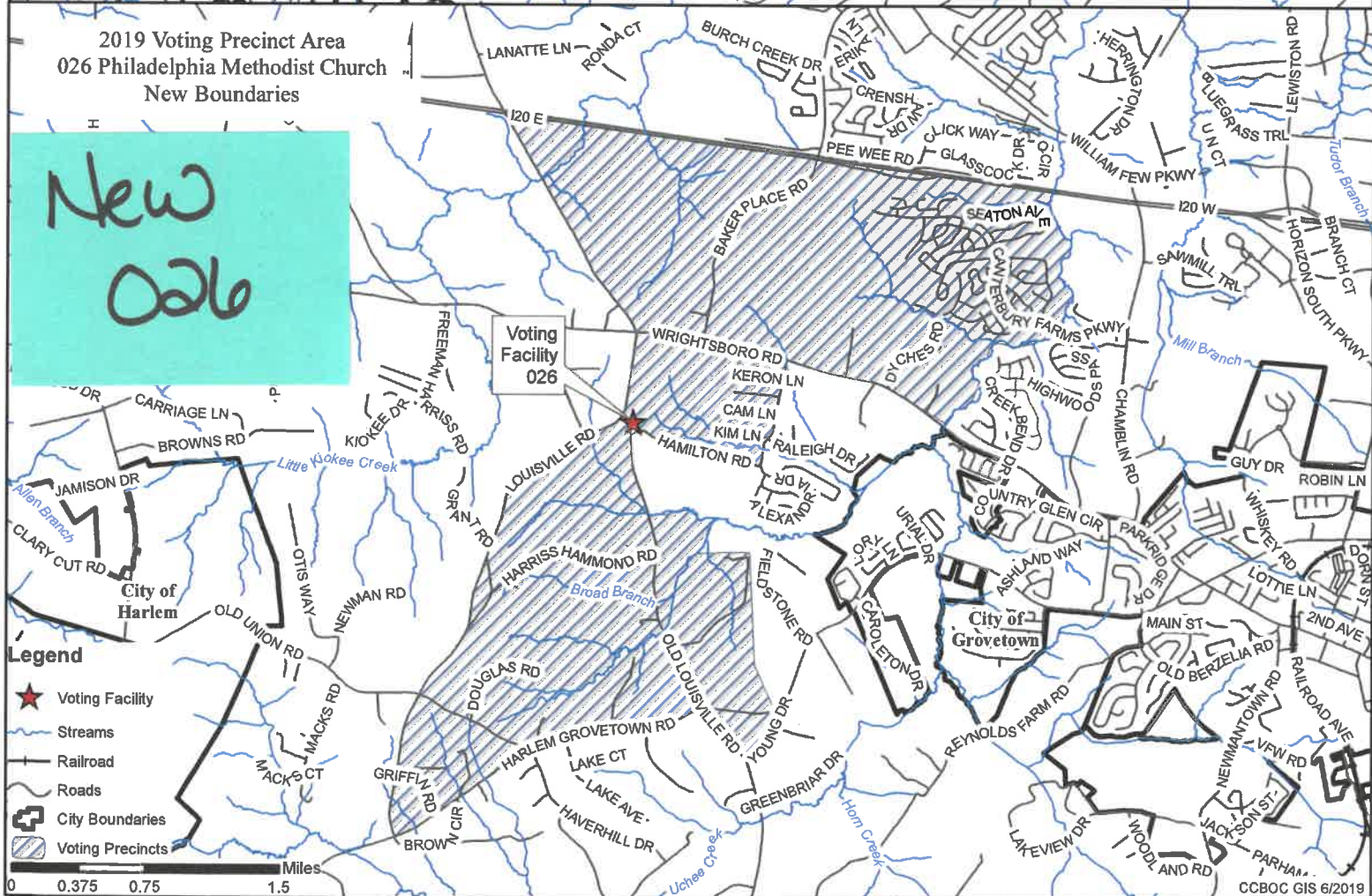




2019 Voting Precinct Area  
026 Philadelphia Methodist Church  
Previous Boundaries



2019 Voting Precinct Area  
026 Philadelphia Methodist Church  
New Boundaries





## **Legal Notices for 2019 Precinct Changes**

### **Precinct facility changes**

1. NOTICE OF ELECTION DAY POLLING PLACE CHANGE COLUMBIA COUNTY, GEORGIA Pursuant to O.C.G.A. 21-2-265, you are hereby notified of a change in the Election Day polling location for the voters in Precinct 033 – Grovetown Middle School. The Board of Elections will vote on relocating the voters of this precinct for the next scheduled election. The proposed change is as follows: Old Voting Location Grovetown Middle School 5463 Harlem Grovetown Road, Grovetown, Georgia 30813 New Voting Location Grovetown Public Safety Department #2 Station 5555 Harlem Grovetown Road, Grovetown, Georgia 30813. The change will be effective immediately after approval by the Board of Elections. If you have any questions concerning this polling location change or your voter registration status, please call the Board of Elections at 706-868-3355. Your voter registration status may also be checked online at [www.mvp.sos.ga.gov](http://www.mvp.sos.ga.gov) or by using the free mobile app GA SOS.
2. NOTICE OF ELECTION DAY POLLING PLACE CHANGE COLUMBIA COUNTY, GEORGIA Pursuant to O.C.G.A. 21-2-265, you are hereby notified of a change in the Election Day polling location for the voters in Precinct 034 – Warren Baptist Church. The Board of Elections will vote on relocating the voters of this precinct for the next scheduled election. The proposed change is as follows: Old Voting Location Warren Baptist Church 777 Horizon S Parkway, Grovetown, Georgia 30813 New Voting Location Grove First Baptist Church 108 W. Robinson Ave, Grovetown, Georgia 30813. The change will be effective immediately after approval by the Board of Elections. If you have any questions concerning this polling location change or your voter registration status, please call the Board of Elections at 706-868-3355. Your voter registration status may also be checked online at [www.mvp.sos.ga.gov](http://www.mvp.sos.ga.gov) or by using the free mobile app GA SOS.