

# BALLOT COUNT REPORT

SEL 904

rev 01/14  
ORS 254.074(3)



This information must be submitted for **each** election.



**DUE** | At the time of certification please submit a record of the following items to the Elections Division.

Wasco County

COUNTY

November 8, 2016

ELECTION DATE

1 Number of ballot envelopes received

12,754

2 Number of ballot envelopes accepted

12,171

3 Number of ballot envelopes not accepted


102

4 Number of ballot envelopes rejected

4

5 Number of tallied ballots

12,171



Signed

*Liza Gambel*

County Elections Official

11/23/16

Date

County: WASCO  
User Name : Gambee, Lisa

## Ballots Received by Precinct

Date : 11/23/2016 2:26:58 PM  
Report No. : BP-014

Elections : 11/08/2016 - General Election Presidential 2016

Precinct	Accepted	Unaccepted	Unprocessed	Undeliverable	Total Ballots Received
01	1731	17	0	89	1837
02	2028	15	0	86	2129
03	1626	19	0	80	1725
04	1388	10	0	39	1437
05	1502	9	0	41	1552
06	324	5	0	18	347
07	840	5	0	19	864
08	273	3	0	6	282
09	570	2	0	43	615
10	633	3	0	25	661
11	311	5	0	7	323
12	641	5	0	15	661
13	127	4	0	6	137
14	177	0	0	7	184
<b>Grand Total :</b>	<b>12171</b>	<b>102</b>	<b>0</b>	<b>481</b>	<b>12754</b>

## SUMMARY REPORT

Wasco County, Oregon  
General Election  
November 8, 2016

(Final Results)

Run Date:11/23/16 02:42 PM

	VOTES	PERCENT
PRECINCTS COUNTED (OF 14)	14	100.00
REGISTERED VOTERS - TOTAL	15,632	
BALLOTS CAST - TOTAL	12,167	
VOTER TURNOUT - TOTAL		77.83
US President and Vice President		
Vote for 1		
Donald J Trump/Mike Pence (REP)	5,833	48.75
Hillary Clinton/Tim Kaine (DEM)	4,781	39.96
Jill Stein/Ajamu Baraka (PCG)	239	2.00
Gary Johnson/Bill Weld (LBT)	689	5.76
WRITE-IN	422	3.53
Over Votes	12	
Under Votes	191	

## US Senator FEDERAL

Vote for 1		
Steven C Reynolds (IND)	429	3.65
Ron Wyden (DEM)	6,512	55.47
Mark Callahan (REP)	4,124	35.13
Eric Navickas (PCG)	155	1.32
Jim Lindsay (LBT)	175	1.49
Shanti S Lewallen (WFP)	335	2.85
WRITE-IN	10	.09
Over Votes	12	
Under Votes	415	

## US Representative, 2nd District

Vote for 1		
Greg Walden (REP)	8,004	68.92
James (Jim) Crary (DEM)	3,565	30.70
WRITE-IN	45	.39
Over Votes	11	
Under Votes	542	

## Governor

Vote for 1		
James Foster (LBT)	314	2.69
Kate Brown (DEM)	5,057	43.24
Cliff Thomason (IND)	285	2.44
Aaron Donald Auer (CON)	150	1.28
Bud Pierce (REP)	5,874	50.23
WRITE-IN	14	.12
Over Votes	8	
Under Votes	465	

## Secretary of State

Vote for 1		
Sharon L Durbin (LBT)	397	3.54
Dennis Richardson (REP)	6,003	53.59
Paul Damian Wells (IND)	491	4.38
Brad Avakian (DEM)	3,967	35.41
Alan Zundel (PCG)	193	1.72
Michael Marsh (CON)	132	1.18
WRITE-IN	19	.17
Over Votes	16	
Under Votes	949	

## State Treasurer

Vote for 1		
Chris Henry (PRO)	470	4.29
Tobias Read (DEM)	4,071	37.19
Jeff Gudman (REP)	5,130	46.86
Chris Telfer (IND)	1,262	11.53
WRITE-IN	14	.13
Over Votes	4	
Under Votes	1,216	

## Attorney General

Vote for 1		
Lars D H Hedbor (LBT)	409	3.74
Ellen Rosenblum (DEM)	5,181	47.42
Daniel Zene Crowe (REP)	5,317	48.67
WRITE-IN	18	.16
Over Votes	3	
Under Votes	1,239	

## State Senator, 29th District

Vote for 1		
Barbara E Dickerson (IND)	229	22.13
Bill Hansell (REP)	801	77.39
WRITE-IN	5	.48
Over Votes	0	
Under Votes	221	

## State Senator, 30th District


Vote for 1		
Ted Ferrioli (REP)	5,937	60.49
W Mark Stringer (DEM)	3,856	39.29
WRITE-IN	22	.22
Over Votes	2	
Under Votes	1,094	

I, Lisa Gambee, Wasco County Clerk, do hereby certify that the votes recorded on this report correctly summarize the tally of votes cast at the November 8, 2016 General Election.

Dated this 23<sup>rd</sup> day of November 2016.

*Lisa Gambee*

Lisa Gambee  
Wasco County Clerk



## SUMMARY REPORT

Wasco County, Oregon  
General Election  
November 8, 2016

(Final Results)

Run Date:11/23/16 02:42 PM

VOTES PERCENT

State Representative, 57th District

Vote for 1

Greg Smith (REP) . . . . .	889	98.78
WRITE-IN. . . . .	11	1.22
Over Votes . . . . .	0	
Under Votes . . . . .	356	

State Representative, 59th District

Vote for 1

John E Huffman (REP). . . . .	6,613	67.62
Tyler J Gabriel (DEM) . . . . .	3,138	32.09
WRITE-IN. . . . .	29	.30
Over Votes . . . . .	3	
Under Votes . . . . .	1,128	

Judge of the Supreme Court, Position 6

Vote for 1

Lynn R Nakamoto . . . . .	7,201	98.19
WRITE-IN. . . . .	133	1.81
Over Votes . . . . .	0	
Under Votes . . . . .	4,833	

Judge of the Court of Appeals, Pos. 5

Vote for 1

Scott Shorr. . . . .	6,931	98.66
WRITE-IN. . . . .	94	1.34
Over Votes . . . . .	5	
Under Votes . . . . .	5,137	

Judge of the Court of Appeals, Pos. 8

Vote for 1

Roger J DeHoog. . . . .	6,529	98.74
WRITE-IN. . . . .	83	1.26
Over Votes . . . . .	0	
Under Votes . . . . .	5,555	

Sheriff

Vote for 1

Lane Magill. . . . .	8,371	98.26
WRITE-IN. . . . .	148	1.74
Over Votes . . . . .	2	
Under Votes . . . . .	3,646	

Clerk

Vote for 1

Lisa C Gambee . . . . .	7,241	99.18
WRITE-IN. . . . .	60	.82
Over Votes . . . . .	2	
Under Votes . . . . .	4,864	

Treasurer

Vote for 1

Elijah Preston. . . . .	7,043	98.82
WRITE-IN. . . . .	84	1.18
Over Votes . . . . .	1	
Under Votes . . . . .	5,039	

Director At Large #1 SOIL & WATER CONSERVATION DISTRICT

Vote for 1

William E Hammel . . . . .	7,278	99.24
WRITE-IN. . . . .	56	.76
Over Votes . . . . .	4	
Under Votes . . . . .	4,829	

Director Zone #1 SOIL & WATER CONSERVATION DISTRICT

Vote for 1

Ken Bailey . . . . .	7,222	99.22
WRITE-IN. . . . .	57	.78
Over Votes . . . . .	0	
Under Votes . . . . .	4,888	

Director Zone #3 SOIL & WATER CONSERVATION DISTRICT

Vote for 1

Charlie Ernst . . . . .	6,793	99.10
WRITE-IN. . . . .	62	.90
Over Votes . . . . .	2	
Under Votes . . . . .	5,310	

Director Zone #5 SOIL & WATER CONSERVATION DISTRICT

Vote for 1

Robert Krein . . . . .	6,901	99.14
WRITE-IN. . . . .	60	.86
Over Votes . . . . .	2	
Under Votes . . . . .	5,204	

Director, Subdivision #1  
CHENOWITH WATER PUD SUBDIVISION #1

Vote for 1

Marla Skroch . . . . .	235	98.74
WRITE-IN. . . . .	3	1.26
Over Votes . . . . .	0	
Under Votes . . . . .	178	

Director, Subdivision #3  
CHENOWITH WATER PUD SUBDIVISION #3

Vote for 1

NO CANDIDATE FILED . . . . .	0	
WRITE-IN. . . . .	47	100.00
Over Votes . . . . .	0	
Under Votes . . . . .	182	

## SUMMARY REPORT

Wasco County, Oregon  
General Election  
November 8, 2016

(Final Results)

Run Date:11/23/16 02:42 PM

VOTES PERCENT			VOTES PERCENT		
Director, Subdivision #5 CHENOWITH WATER PUD SUBDIVISION #5			Councilor, Position #4 CITY OF THE DALLES		
Vote for 1			Vote for 1		
NO CANDIDATE FILED . . . . .	0		Linda Cael Miller. . . . .	3,762	97.84
WRITE-IN. . . . .	40	100.00	WRITE-IN. . . . .	83	2.16
Over Votes . . . . .	0		Over Votes . . . . .	4	
Under Votes . . . . .	435		Under Votes . . . . .	2,920	
Director, Subdivision #1 N W CO PUD SUBDIVISION #1			Mayor CITY OF DUFUR		
Vote for 1			Vote for 1		
Roger Howe . . . . .	734	56.07	Merle Keys . . . . .	175	60.14
Scott Mengis . . . . .	571	43.62	WRITE-IN. . . . .	116	39.86
WRITE-IN. . . . .	4	.31	Over Votes . . . . .	1	
Over Votes . . . . .	1		Under Votes . . . . .	70	
Under Votes . . . . .	496		Councilor CITY OF DUFUR		
Director, Subdivision #2 N W CO PUD SUBDIVISION #2			Vote for 3		
Vote for 1			Richard C Lyon. . . . .		
Dan Williams . . . . .	1,136	98.78	WRITE-IN. . . . .	229	56.27
WRITE-IN. . . . .	14	1.22	Over Votes . . . . .	178	43.73
Over Votes . . . . .	0		Under Votes . . . . .	18	
Under Votes . . . . .	735		Under Votes . . . . .	661	
Mayor CITY OF THE DALLES			Council CITY OF SHANIKO		
Vote for 1			Vote for 3		
Susan Barr Harris. . . . .	2,417	40.22	Sharon Rose Kintrea . . . . .	14	41.18
Solea Kabakov . . . . .	605	10.07	Shirley J Stevens. . . . .	12	35.29
Steve Lawrence. . . . .	2,939	48.91	WRITE-IN. . . . .	8	23.53
WRITE-IN. . . . .	48	.80	Over Votes . . . . .	0	
Over Votes . . . . .	6		Under Votes . . . . .	14	
Under Votes . . . . .	754		Council CITY OF SHANIKO		
Councilor, At Large CITY OF THE DALLES			Vote for 2		
Vote for 1			Louis F McKenzie . . . . .		
Taner Elliott . . . . .	3,481	66.19	WRITE-IN. . . . .	10	52.63
Andretta Schellinger. . . . .	1,741	33.11	Over Votes . . . . .	9	47.37
WRITE-IN. . . . .	37	.70	Under Votes . . . . .	0	
Over Votes . . . . .	5		Under Votes . . . . .	13	
Under Votes . . . . .	1,505		Mayor CITY OF ANTELOPE		
Councilor, Position #2 CITY OF THE DALLES			Vote for 1		
Vote for 1			Jim Reser . . . . .		
Darcy Long-Curtiss . . . . .	2,260	49.38	Larry Smith. . . . .	5	15.15
Clay Johnson . . . . .	1,621	35.42	WRITE-IN. . . . .	15	45.45
Dana L Journey. . . . .	667	14.57	Over Votes . . . . .	13	39.39
WRITE-IN. . . . .	29	.63	Under Votes . . . . .	0	
Over Votes . . . . .	5		Under Votes . . . . .	1	
Under Votes . . . . .	2,187		Council Seat #1 CITY OF ANTELOPE		
			Vote for 1		
			Bill Taylor. . . . .		
			WRITE-IN. . . . .		
			Over Votes . . . . .		
			Under Votes . . . . .		

## SUMMARY REPORT

Wasco County, Oregon  
General Election  
November 8, 2016

(Final Results)

Run Date:11/23/16 02:42 PM

VOTES PERCENT

Council Seat #2 CITY OF ANTELOPE

Vote for 1

Tara Reser . . . . .	17	54.84
WRITE-IN. . . . .	14	45.16
Over Votes . . . . .	0	
Under Votes . . . . .	3	

Mayor CITY OF MAUPIN

Vote for 1

Kathie Richey . . . . .	84	30.00
Lynn Ewing . . . . .	191	68.21
WRITE-IN. . . . .	5	1.79
Over Votes . . . . .	0	
Under Votes . . . . .	9	

Councilor CITY OF MAUPIN

Vote for 3

Karen DuPuis . . . . .	109	13.66
Jon Helquist . . . . .	125	15.66
Dennis Ross. . . . .	118	14.79
Mike Foreaker . . . . .	118	14.79
Thomas Lee Troutman . . . . .	142	17.79
Shirley Tolentino. . . . .	55	6.89
Suzanne Knapp . . . . .	122	15.29
WRITE-IN. . . . .	9	1.13
Over Votes . . . . .	3	
Under Votes . . . . .	66	

Mayor CITY OF MOSIER

Vote for 1

Arlene Chester Burns. . . . .	152	89.41
WRITE-IN. . . . .	18	10.59
Over Votes . . . . .	0	
Under Votes . . . . .	54	

Councilor, Position #2 CITY OF MOSIER

Vote for 1

Acasia Berry . . . . .	149	98.68
WRITE-IN. . . . .	2	1.32
Over Votes . . . . .	0	
Under Votes . . . . .	73	

Councilor, Postion #3 CITY OF MOSIER

Vote for 1

NO CANDIDATE FILED . . . . .	0	
WRITE-IN. . . . .	21	100.00
Over Votes . . . . .	0	
Under Votes . . . . .	203	

Councilor, Position #4 CITY OF MOSIER

Vote for 1

Emily Reed . . . . .	152	98.06
WRITE-IN. . . . .	3	1.94
Over Votes . . . . .	0	
Under Votes . . . . .	69	

Councilor, Position #5 CITY OF MOSIER

Vote for 1

NO CANDIDATE FILED . . . . .	0	
WRITE-IN. . . . .	20	100.00
Over Votes . . . . .	0	
Under Votes . . . . .	204	

Councilor, Position #6 CITY OF MOSIER

Vote for 1

Lacy Gries . . . . .	140	99.29
WRITE-IN. . . . .	1	.71
Over Votes . . . . .	0	
Under Votes . . . . .	83	

Director SOUTH WASCO PARK & RECREATION

Vote for 5

Joe E Holub. . . . .	659	20.02
Bill Brackman . . . . .	629	19.11
Frank Veenker . . . . .	639	19.41
Brian Manning . . . . .	654	19.87
Valerie L Manning. . . . .	663	20.14
WRITE-IN. . . . .	48	1.46
Over Votes . . . . .	10	
Under Votes . . . . .	3,473	

State Measure 94

Vote for 1

Yes . . . . .	3,656	32.16
No. . . . .	7,711	67.84
Over Votes . . . . .	21	
Under Votes . . . . .	779	

State Measure 95

Vote for 1

Yes . . . . .	7,502	68.24
No. . . . .	3,492	31.76
Over Votes . . . . .	10	
Under Votes . . . . .	1,163	

State Measure 96

Vote for 1

Yes . . . . .	9,768	84.56
No. . . . .	1,783	15.44
Over Votes . . . . .	6	
Under Votes . . . . .	610	

## SUMMARY REPORT

Wasco County, Oregon  
General Election  
November 8, 2016

(Final Results)

Run Date:11/23/16 02:42 PM

	VOTES	PERCENT
State Measure 97		
Vote for 1		
Yes . . . . .	3,879	32.81
No. . . . .	7,943	67.19
Over Votes . . . . .	19	
Under Votes . . . . .	326	

	VOTES	PERCENT
State Measure 98		
Vote for 1		
Yes . . . . .	7,332	64.28
No. . . . .	4,075	35.72
Over Votes . . . . .	6	
Under Votes . . . . .	754	

	VOTES	PERCENT
State Measure 99		
Vote for 1		
Yes . . . . .	7,184	62.24
No. . . . .	4,358	37.76
Over Votes . . . . .	9	
Under Votes . . . . .	616	

	VOTES	PERCENT
State Measure 100		
Vote for 1		
Yes . . . . .	6,853	61.20
No. . . . .	4,345	38.80
Over Votes . . . . .	17	
Under Votes . . . . .	952	

	VOTES	PERCENT
33-86 City of Maupin		
Vote for 1		
Yes . . . . .	147	51.58
No. . . . .	138	48.42
Over Votes . . . . .	1	
Under Votes . . . . .	3	

	VOTES	PERCENT
33-87 City of Maupin		
Vote for 1		
Yes . . . . .	164	57.54
No. . . . .	121	42.46
Over Votes . . . . .	1	
Under Votes . . . . .	3	

	VOTES	PERCENT
33-91 City of Mosier		
Vote for 1		
Yes . . . . .	174	80.56
No. . . . .	42	19.44
Over Votes . . . . .	0	
Under Votes . . . . .	8	

	VOTES	PERCENT
33-90 City of Shaniko		
Vote for 1		
Yes . . . . .	12	75.00
No. . . . .	4	25.00
Over Votes . . . . .	0	
Under Votes . . . . .	0	

	VOTES	PERCENT
33-92 City of Shaniko		
Vote for 1		
Yes . . . . .	14	87.50
No. . . . .	2	12.50
Over Votes . . . . .	0	
Under Votes . . . . .	0	

	VOTES	PERCENT
33-89 City of The Dalles		
Vote for 1		
Yes . . . . .	4,840	74.26
No. . . . .	1,678	25.74
Over Votes . . . . .	3	
Under Votes . . . . .	248	

	VOTES	PERCENT
33-88 Mid Columbia Fire and Rescue		
Vote for 1		
Yes . . . . .	4,439	51.92
No. . . . .	4,111	48.08
Over Votes . . . . .	9	
Under Votes . . . . .	620	

## PRECINCT REPORT

Wasco County, Oregon  
General Election  
November 8, 2016

(Final Results)

Run Date:11/23/16 02:39 PM

0001 01

	VOTES	PERCENT
REGISTERED VOTERS - TOTAL . . . . .	2388	
BALLOTS CAST - TOTAL . . . . .	1730	
VOTER TURNOUT - TOTAL . . . . .		72.45

## US President and Vice President

	VOTES	PERCENT
Vote for 1		
Donald J Trump/Mike Pence (REP) . . . . .	825	48.62
Hillary Clinton/Tim Kaine (DEM) . . . . .	680	40.07
Jill Stein/Ajamu Baraka (PCG) . . . . .	32	1.89
Gary Johnson/Bill Weld (LBT) . . . . .	95	5.60
WRITE-IN. . . . .	65	3.83
Over Votes . . . . .	6	
Under Votes . . . . .	27	

## US Senator FEDERAL

	VOTES	PERCENT
Vote for 1		
Steven C Reynolds (IND) . . . . .	58	3.48
Ron Wyden (DEM) . . . . .	973	58.37
Mark Callahan (REP) . . . . .	531	31.85
Eric Navickas (PCG) . . . . .	15	.90
Jim Lindsay (LBT) . . . . .	31	1.86
Shanti S Lewallen (WFP) . . . . .	57	3.42
WRITE-IN. . . . .	2	.12
Over Votes . . . . .	2	
Under Votes . . . . .	61	

## US Representative, 2nd District

	VOTES	PERCENT
Vote for 1		
Greg Walden (REP) . . . . .	1125	68.31
James (Jim) Crary (DEM) . . . . .	516	31.33
WRITE-IN. . . . .	6	.36
Over Votes . . . . .	2	
Under Votes . . . . .	81	

## Governor

	VOTES	PERCENT
Vote for 1		
James Foster (LBT) . . . . .	53	3.19
Kate Brown (DEM) . . . . .	782	47.08
Cliff Thomason (IND) . . . . .	39	2.35
Aaron Donald Auer (CON) . . . . .	20	1.20
Bud Pierce (REP) . . . . .	763	45.94
WRITE-IN. . . . .	4	.24
Over Votes . . . . .	2	
Under Votes . . . . .	67	

I, Lisa Gambee, Wasco County Clerk, do hereby certify that the votes recorded on this report correctly summarize the tally of votes cast at the November 8, 2016 General Election.

Dated this 23<sup>rd</sup> day of November 2016.

*Lisa Gambee*

Lisa Gambee  
Wasco County Clerk

## Secretary of State

	VOTES	PERCENT
Vote for 1		
Sharon L Durbin (LBT) . . . . .	75	4.76
Dennis Richardson (REP) . . . . .	792	50.22
Paul Damian Wells (IND) . . . . .	64	4.06
Brad Avakian (DEM) . . . . .	584	37.03
Alan Zundel (PCG) . . . . .	20	1.27
Michael Marsh (CON) . . . . .	38	2.41
WRITE-IN. . . . .	4	.25
Over Votes . . . . .	2	
Under Votes . . . . .	151	

## State Treasurer

	VOTES	PERCENT
Vote for 1		
Chris Henry (PRO) . . . . .	71	4.61
Tobias Read (DEM) . . . . .	600	38.94
Jeff Gudman (REP) . . . . .	675	43.80
Chris Telfer (IND) . . . . .	190	12.33
WRITE-IN. . . . .	5	.32
Over Votes . . . . .	0	
Under Votes . . . . .	189	

## Attorney General


	VOTES	PERCENT
Vote for 1		
Lars D H Hedbor (LBT) . . . . .	61	3.97
Ellen Rosenblum (DEM) . . . . .	765	49.77
Daniel Zene Crowe (REP) . . . . .	707	46.00
WRITE-IN. . . . .	4	.26
Over Votes . . . . .	1	
Under Votes . . . . .	192	

## State Senator, 30th District

	VOTES	PERCENT
Vote for 1		
Ted Ferrioli (REP) . . . . .	909	58.91
W Mark Stringer (DEM) . . . . .	629	40.76
WRITE-IN. . . . .	5	.32
Over Votes . . . . .	0	
Under Votes . . . . .	187	

## State Representative, 59th District

	VOTES	PERCENT
Vote for 1		
John E Huffman (REP) . . . . .	1035	67.21
Tyler J Gabriel (DEM) . . . . .	493	32.01
WRITE-IN. . . . .	12	.78
Over Votes . . . . .	1	
Under Votes . . . . .	189	





## PRECINCT REPORT

Wasco County, Oregon  
General Election  
November 8, 2016

(Final Results)

Run Date:11/23/16 02:39 PM

0001 01

VOTES PERCENT

VOTES PERCENT

## Judge of the Supreme Court, Position 6

## Vote for 1

Lynn R Nakamoto . . . . .	1070	97.72
WRITE-IN. . . . .	25	2.28
Over Votes . . . . .	0	
Under Votes . . . . .	635	

## Judge of the Court of Appeals, Pos. 5

## Vote for 1

Scott Shorr. . . . .	1047	98.49
WRITE-IN. . . . .	16	1.51
Over Votes . . . . .	1	
Under Votes . . . . .	666	

## Judge of the Court of Appeals, Pos. 8

## Vote for 1

Roger J DeHoog. . . . .	988	98.50
WRITE-IN. . . . .	15	1.50
Over Votes . . . . .	0	
Under Votes . . . . .	727	

## Sheriff

## Vote for 1

Lane Magill. . . . .	1206	98.53
WRITE-IN. . . . .	18	1.47
Over Votes . . . . .	0	
Under Votes . . . . .	506	

## Clerk

## Vote for 1

Lisa C Gambee . . . . .	1066	98.98
WRITE-IN. . . . .	11	1.02
Over Votes . . . . .	0	
Under Votes . . . . .	653	

## Treasurer

## Vote for 1

Elijah Preston. . . . .	1042	98.58
WRITE-IN. . . . .	15	1.42
Over Votes . . . . .	0	
Under Votes . . . . .	673	

## Director At Large #1 SOIL &amp; WATER CONSERVATION DISTRICT

## Vote for 1

William E Hammel . . . . .	1067	99.07
WRITE-IN. . . . .	10	.93
Over Votes . . . . .	0	
Under Votes . . . . .	653	

## Director Zone #1 SOIL &amp; WATER CONSERVATION DISTRICT

## Vote for 1

Ken Bailey . . . . .	1071	98.98
WRITE-IN. . . . .	11	1.02
Over Votes . . . . .	0	
Under Votes . . . . .	648	

## Director Zone #3 SOIL &amp; WATER CONSERVATION DISTRICT

## Vote for 1

Charlie Ernst . . . . .	1002	98.82
WRITE-IN. . . . .	12	1.18
Over Votes . . . . .	0	
Under Votes . . . . .	716	

## Director Zone #5 SOIL &amp; WATER CONSERVATION DISTRICT

## Vote for 1

Robert Krein . . . . .	1004	98.82
WRITE-IN. . . . .	12	1.18
Over Votes . . . . .	0	
Under Votes . . . . .	714	

## Director, Subdivision #1

## CHENOWITH WATER PUD SUBDIVISION #1

## Vote for 1

Marla Skroch . . . . .	147	99.32
WRITE-IN. . . . .	1	.68
Over Votes . . . . .	0	
Under Votes . . . . .	122	

## Director, Subdivision #5

## CHENOWITH WATER PUD SUBDIVISION #5

## Vote for 1

NO CANDIDATE FILED . . . . .	0	
WRITE-IN. . . . .	20	100.00
Over Votes . . . . .	0	
Under Votes . . . . .	284	

## Director, Subdivision #1 N W CO PUD SUBDIVISION #1

## Vote for 1

Roger Howe . . . . .	263	56.68
Scott Mengis . . . . .	200	43.10
WRITE-IN. . . . .	1	.22
Over Votes . . . . .	1	
Under Votes . . . . .	195	

## Director, Subdivision #2 N W CO PUD SUBDIVISION #2

## Vote for 1

Dan Williams . . . . .	36	100.00
WRITE-IN. . . . .	0	
Over Votes . . . . .	0	
Under Votes . . . . .	22	

## PRECINCT REPORT

Wasco County, Oregon  
General Election  
November 8, 2016

(Final Results)

Run Date:11/23/16 02:39 PM

0001 01

VOTES PERCENT

VOTES PERCENT

## Mayor CITY OF THE DALLES

## Vote for 1

Susan Barr Harris. . . . .	612	41.02
Sofea Kabakov . . . . .	115	7.71
Steve Lawrence. . . . .	754	50.54
WRITE-IN. . . . .	11	.74
Over Votes . . . . .	2	
Under Votes . . . . .	236	

## Councilor, At Large CITY OF THE DALLES

## Vote for 1

Taner Elliott . . . . .	827	64.41
Andretta Schellinger. . . . .	442	34.42
WRITE-IN. . . . .	15	1.17
Over Votes . . . . .	1	
Under Votes . . . . .	445	

## Councilor, Position #2 CITY OF THE DALLES

## Vote for 1

Darcy Long-Curtiss . . . . .	477	41.30
Clay Johnson . . . . .	474	41.04
Dana L Journey. . . . .	198	17.14
WRITE-IN. . . . .	6	.52
Over Votes . . . . .	3	
Under Votes . . . . .	572	

## Councilor, Position #4 CITY OF THE DALLES

## Vote for 1

Linda Cael Miller. . . . .	993	98.71
WRITE-IN. . . . .	13	1.29
Over Votes . . . . .	1	
Under Votes . . . . .	723	

## State Measure 94

## Vote for 1

Yes . . . . .	512	32.06
No. . . . .	1085	67.94
Over Votes . . . . .	2	
Under Votes . . . . .	131	

## State Measure 95

## Vote for 1

Yes . . . . .	1100	70.79
No. . . . .	454	29.21
Over Votes . . . . .	2	
Under Votes . . . . .	174	

## State Measure 96

## Vote for 1

Yes . . . . .	1435	87.61
No. . . . .	203	12.39
Over Votes . . . . .	1	
Under Votes . . . . .	91	

## State Measure 97

## Vote for 1

Yes . . . . .	540	32.20
No. . . . .	1137	67.80
Over Votes . . . . .	3	
Under Votes . . . . .	50	

## State Measure 98

## Vote for 1

Yes . . . . .	1087	67.64
No. . . . .	520	32.36
Over Votes . . . . .	0	
Under Votes . . . . .	123	

## State Measure 99

## Vote for 1

Yes . . . . .	1026	62.83
No. . . . .	607	37.17
Over Votes . . . . .	2	
Under Votes . . . . .	95	

## State Measure 100

## Vote for 1

Yes . . . . .	993	63.37
No. . . . .	574	36.63
Over Votes . . . . .	0	
Under Votes . . . . .	163	

## 33-89 City of The Dalles

## Vote for 1

Yes . . . . .	1190	71.95
No. . . . .	464	28.05
Over Votes . . . . .	1	
Under Votes . . . . .	75	

## 33-88 Mid Columbia Fire and Rescue

## Vote for 1

Yes . . . . .	833	52.39
No. . . . .	757	47.61
Over Votes . . . . .	2	
Under Votes . . . . .	138	

## PRECINCT REPORT

Wasco County, Oregon  
General Election  
November 8, 2016

(Final Results)

Run Date:11/23/16 02:39 PM

0002 02

	VOTES	PERCENT
REGISTERED VOTERS - TOTAL . . . . .	2568	
BALLOTS CAST - TOTAL . . . . .	2026	
VOTER TURNOUT - TOTAL . . . . .		78.89

## US President and Vice President

	VOTES	PERCENT
Vote for 1		
Donald J Trump/Mike Pence (REP) . . . . .	829	41.49
Hillary Clinton/Tim Kaine (DEM) . . . . .	905	45.30
Jill Stein/Ajamu Baraka (PCG) . . . . .	39	1.95
Gary Johnson/Bill Weld (LBT) . . . . .	136	6.81
WRITE-IN. . . . .	89	4.45
Over Votes . . . . .	0	
Under Votes . . . . .	28	

## US Senator FEDERAL

	VOTES	PERCENT
Vote for 1		
Steven C Reynolds (IND) . . . . .	74	3.82
Ron Wyden (DEM) . . . . .	1135	58.60
Mark Callahan (REP) . . . . .	600	30.98
Eric Navickas (PCG) . . . . .	36	1.86
Jim Lindsay (LBT) . . . . .	32	1.65
Shanti S Lewallen (WFP) . . . . .	59	3.05
WRITE-IN. . . . .	1	.05
Over Votes . . . . .	4	
Under Votes . . . . .	85	

## US Representative, 2nd District

	VOTES	PERCENT
Vote for 1		
Greg Walden (REP) . . . . .	1218	63.64
James (Jim) Crary (DEM) . . . . .	688	35.95
WRITE-IN. . . . .	8	.42
Over Votes . . . . .	3	
Under Votes . . . . .	109	

## Governor

	VOTES	PERCENT
Vote for 1		
James Foster (LBT) . . . . .	59	3.09
Kate Brown (DEM) . . . . .	905	47.33
Cliff Thomason (IND) . . . . .	43	2.25
Aaron Donald Auer (CON) . . . . .	24	1.26
Bud Pierce (REP) . . . . .	880	46.03
WRITE-IN. . . . .	1	.05
Over Votes . . . . .	1	
Under Votes . . . . .	113	

## Secretary of State

	VOTES	PERCENT
Vote for 1		
Sharon L Durbin (LBT) . . . . .	78	4.26
Dennis Richardson (REP) . . . . .	883	48.25
Paul Damian Wells (IND) . . . . .	89	4.86
Brad Avakian (DEM) . . . . .	732	40.00
Alan Zundel (PCG) . . . . .	30	1.64
Michael Marsh (CON) . . . . .	18	.98
WRITE-IN. . . . .	0	
Over Votes . . . . .	7	
Under Votes . . . . .	189	

## State Treasurer

	VOTES	PERCENT
Vote for 1		
Chris Henry (PRO) . . . . .	79	4.41
Tobias Read (DEM) . . . . .	743	41.51
Jeff Gudman (REP) . . . . .	769	42.96
Chris Telfer (IND) . . . . .	198	11.06
WRITE-IN. . . . .	1	.06
Over Votes . . . . .	1	
Under Votes . . . . .	235	

## Attorney General

	VOTES	PERCENT
Vote for 1		
Lars D H Hedbor (LBT) . . . . .	77	4.31
Ellen Rosenblum (DEM) . . . . .	918	51.43
Daniel Zene Crowe (REP) . . . . .	787	44.09
WRITE-IN. . . . .	3	.17
Over Votes . . . . .	2	
Under Votes . . . . .	239	

## State Senator, 30th District

	VOTES	PERCENT
Vote for 1		
Ted Ferrioli (REP) . . . . .	1062	59.33
W Mark Stringer (DEM) . . . . .	725	40.50
WRITE-IN. . . . .	3	.17
Over Votes . . . . .	1	
Under Votes . . . . .	235	

## State Representative, 59th District

	VOTES	PERCENT
Vote for 1		
John E Huffman (REP) . . . . .	1179	65.46
Tyler J Gabriel (DEM) . . . . .	620	34.43
WRITE-IN. . . . .	2	.11
Over Votes . . . . .	0	
Under Votes . . . . .	225	

## Judge of the Supreme Court, Position 6

	VOTES	PERCENT
Vote for 1		
Lynn R Nakamoto . . . . .	1213	98.62
WRITE-IN. . . . .	17	1.38
Over Votes . . . . .	0	
Under Votes . . . . .	796	

## PRECINCT REPORT

Wasco County, Oregon  
General Election  
November 8, 2016

(Final Results)

Run Date:11/23/16 02:39 PM

0002 02

VOTES PERCENT

VOTES PERCENT

## Judge of the Court of Appeals, Pos. 5

## Vote for 1

Scott Shorr. . . . .	1160	98.98
WRITE-IN. . . . .	12	1.02
Over Votes . . . . .	1	
Under Votes . . . . .	853	

## Judge of the Court of Appeals, Pos. 8

## Vote for 1

Roger J DeHoog. . . . .	1090	99.00
WRITE-IN. . . . .	11	1.00
Over Votes . . . . .	0	
Under Votes . . . . .	925	

## Sheriff

## Vote for 1

Lane Magill. . . . .	1356	97.76
WRITE-IN. . . . .	31	2.24
Over Votes . . . . .	0	
Under Votes . . . . .	639	

## Clerk

## Vote for 1

Lisa C Gambree . . . . .	1199	99.25
WRITE-IN. . . . .	9	.75
Over Votes . . . . .	0	
Under Votes . . . . .	818	

## Treasurer

## Vote for 1

Elijah Preston. . . . .	1183	98.67
WRITE-IN. . . . .	16	1.33
Over Votes . . . . .	0	
Under Votes . . . . .	827	

## Director At Large #1 SOIL &amp; WATER CONSERVATION DISTRICT

## Vote for 1

William E Hammel . . . . .	1193	99.09
WRITE-IN. . . . .	11	.91
Over Votes . . . . .	1	
Under Votes . . . . .	821	

## Director Zone #1 SOIL &amp; WATER CONSERVATION DISTRICT

## Vote for 1

Ken Bailey . . . . .	1222	99.35
WRITE-IN. . . . .	8	.65
Over Votes . . . . .	0	
Under Votes . . . . .	796	

## Director Zone #3 SOIL &amp; WATER CONSERVATION DISTRICT

## Vote for 1

Charlie Ernst . . . . .	1126	99.29
WRITE-IN. . . . .	8	.71
Over Votes . . . . .	0	
Under Votes . . . . .	892	

## Director Zone #5 SOIL &amp; WATER CONSERVATION DISTRICT

## Vote for 1

Robert Krein . . . . .	1145	99.39
WRITE-IN. . . . .	7	.61
Over Votes . . . . .	1	
Under Votes . . . . .	873	

## Director, Subdivision #1 N W CO PUD SUBDIVISION #1

## Vote for 1

Roger Howe . . . . .	123	58.85
Scott Mengis . . . . .	86	41.15
WRITE-IN. . . . .	0	
Over Votes . . . . .	0	
Under Votes . . . . .	60	

## Director, Subdivision #2 N W CO PUD SUBDIVISION #2

## Vote for 1

Dan Williams . . . . .	1051	98.69
WRITE-IN. . . . .	14	1.31
Over Votes . . . . .	0	
Under Votes . . . . .	683	

## Mayor CITY OF THE DALLES

## Vote for 1

Susan Barr Harris. . . . .	684	38.21
Solea Kabakov . . . . .	250	13.97
Steve Lawrence. . . . .	845	47.21
WRITE-IN. . . . .	11	.61
Over Votes . . . . .	3	
Under Votes . . . . .	233	

## Councilor, At Large CITY OF THE DALLES

## Vote for 1

Taner Elliott . . . . .	1029	64.92
Andretta Schellinger. . . . .	549	34.64
WRITE-IN. . . . .	7	.44
Over Votes . . . . .	0	
Under Votes . . . . .	441	

## PRECINCT REPORT

Wasco County, Oregon  
General Election  
November 8, 2016

(Final Results)

Run Date:11/23/16 02:39 PM

0002 02

VOTES PERCENT

VOTES PERCENT

## Councilor, Position #2 CITY OF THE DALLES

## Vote for 1

Darcy Long-Curtiss . . . . .	746	54.33
Clay Johnson . . . . .	438	31.90
Dana L Journey. . . . .	180	13.11
WRITE-IN. . . . .	9	.66
Over Votes . . . . .	0	
Under Votes . . . . .	653	

## Councilor, Position #4 CITY OF THE DALLES

## Vote for 1

Linda Cael Miller. . . . .	1067	97.00
WRITE-IN. . . . .	33	3.00
Over Votes . . . . .	1	
Under Votes . . . . .	925	

## State Measure 94

## Vote for 1

Yes . . . . .	651	35.06
No. . . . .	1206	64.94
Over Votes . . . . .	7	
Under Votes . . . . .	162	

## State Measure 95

## Vote for 1

Yes . . . . .	1296	70.24
No. . . . .	549	29.76
Over Votes . . . . .	1	
Under Votes . . . . .	180	

## State Measure 96

## Vote for 1

Yes . . . . .	1613	84.54
No. . . . .	295	15.46
Over Votes . . . . .	2	
Under Votes . . . . .	116	

## State Measure 97

## Vote for 1

Yes . . . . .	760	38.72
No. . . . .	1203	61.28
Over Votes . . . . .	4	
Under Votes . . . . .	59	

## State Measure 98

## Vote for 1

Yes . . . . .	1289	68.20
No. . . . .	601	31.80
Over Votes . . . . .	0	
Under Votes . . . . .	136	

## State Measure 99

## Vote for 1

Yes . . . . .	1234	64.64
No. . . . .	675	35.36
Over Votes . . . . .	0	
Under Votes . . . . .	117	

## State Measure 100

## Vote for 1

Yes . . . . .	1194	64.86
No. . . . .	647	35.14
Over Votes . . . . .	5	
Under Votes . . . . .	180	

## 33-89 City of The Dalles

## Vote for 1

Yes . . . . .	1452	74.61
No. . . . .	494	25.39
Over Votes . . . . .	1	
Under Votes . . . . .	79	

## 33-88 Mid Columbia Fire and Rescue

## Vote for 1

Yes . . . . .	1039	55.59
No. . . . .	830	44.41
Over Votes . . . . .	2	
Under Votes . . . . .	155	

## PRECINCT REPORT

Wasco County, Oregon  
General Election  
November 8, 2016

(Final Results)

Run Date:11/23/16 02:39 PM

0003 03

	VOTES	PERCENT
REGISTERED VOTERS - TOTAL . . . . .	2136	
BALLOTS CAST - TOTAL . . . . .	1625	
VOTER TURNOUT - TOTAL . . . . .		76.08

## US President and Vice President

	VOTES	PERCENT
Vote for 1		
Donald J Trump/Mike Pence (REP) . . . . .	695	43.44
Hillary Clinton/Tim Kaine (DEM) . . . . .	700	43.75
Jill Stein/Ajamu Baraka (PCG) . . . . .	38	2.38
Gary Johnson/Bill Weld (LBT) . . . . .	129	8.06
WRITE-IN. . . . .	38	2.38
Over Votes . . . . .	4	
Under Votes . . . . .	21	

## US Senator FEDERAL

	VOTES	PERCENT
Vote for 1		
Steven C Reynolds (IND) . . . . .	57	3.60
Ron Wyden (DEM) . . . . .	882	55.65
Mark Callahan (REP) . . . . .	531	33.50
Eric Navickas (PCG) . . . . .	23	1.45
Jim Lindsay (LBT) . . . . .	33	2.08
Shanti S Lewallen (WFP) . . . . .	56	3.53
WRITE-IN. . . . .	3	.19
Over Votes . . . . .	1	
Under Votes . . . . .	39	

## US Representative, 2nd District

	VOTES	PERCENT
Vote for 1		
Greg Walden (REP) . . . . .	1025	65.87
James (Jim) Crary (DEM) . . . . .	522	33.55
WRITE-IN. . . . .	9	.58
Over Votes . . . . .	1	
Under Votes . . . . .	68	

## Governor

	VOTES	PERCENT
Vote for 1		
James Foster (LBT) . . . . .	56	3.59
Kate Brown (DEM) . . . . .	723	46.32
Cliff Thomason (IND) . . . . .	44	2.82
Aaron Donald Auer (CON) . . . . .	19	1.22
Bud Pierce (REP) . . . . .	715	45.80
WRITE-IN. . . . .	4	.26
Over Votes . . . . .	4	
Under Votes . . . . .	60	

## Secretary of State

	VOTES	PERCENT
Vote for 1		
Sharon L Durbin (LBT) . . . . .	62	4.11
Dennis Richardson (REP) . . . . .	738	48.94
Paul Damian Wells (IND) . . . . .	75	4.97
Brad Avakian (DEM) . . . . .	588	38.99
Alan Zundel (PCG) . . . . .	25	1.66
Michael Marsh (CON) . . . . .	15	.99
WRITE-IN. . . . .	5	.33
Over Votes . . . . .	2	
Under Votes . . . . .	115	

## State Treasurer

	VOTES	PERCENT
Vote for 1		
Chris Henry (PRO) . . . . .	72	4.84
Tobias Read (DEM) . . . . .	597	40.09
Jeff Gudman (REP) . . . . .	650	43.65
Chris Telfer (IND) . . . . .	165	11.08
WRITE-IN. . . . .	5	.34
Over Votes . . . . .	0	
Under Votes . . . . .	136	

## Attorney General

	VOTES	PERCENT
Vote for 1		
Lars D H Hedbor (LBT) . . . . .	78	5.27
Ellen Rosenblum (DEM) . . . . .	736	49.76
Daniel Zene Crowe (REP) . . . . .	662	44.76
WRITE-IN. . . . .	3	.20
Over Votes . . . . .	0	
Under Votes . . . . .	146	

## State Senator, 30th District

	VOTES	PERCENT
Vote for 1		
Ted Ferrioli (REP) . . . . .	881	59.53
W Mark Stringer (DEM) . . . . .	592	40.00
WRITE-IN. . . . .	7	.47
Over Votes . . . . .	0	
Under Votes . . . . .	145	

## State Representative, 59th District

	VOTES	PERCENT
Vote for 1		
John E Huffman (REP) . . . . .	1030	69.45
Tyler J Gabriel (DEM) . . . . .	449	30.28
WRITE-IN. . . . .	4	.27
Over Votes . . . . .	1	
Under Votes . . . . .	141	

## Judge of the Supreme Court, Position 6

	VOTES	PERCENT
Vote for 1		
Lynn R Nakamoto . . . . .	1018	97.42
WRITE-IN. . . . .	27	2.58
Over Votes . . . . .	0	
Under Votes . . . . .	580	

## PRECINCT REPORT

Wasco County, Oregon  
General Election  
November 8, 2016

(Final Results)

Run Date:11/23/16 02:39 PM

0003 03

VOTES PERCENT

VOTES PERCENT

## Judge of the Court of Appeals, Pos. 5

## Vote for 1

Scott Shorr. . . . .	998	98.52
WRITE-IN. . . . .	15	1.48
Over Votes . . . . .	0	
Under Votes . . . . .	612	

## Judge of the Court of Appeals, Pos. 8

## Vote for 1

Roger J DeHoog. . . . .	947	98.65
WRITE-IN. . . . .	13	1.35
Over Votes . . . . .	0	
Under Votes . . . . .	665	

## Sheriff

## Vote for 1

Lane Magill. . . . .	1148	98.46
WRITE-IN. . . . .	18	1.54
Over Votes . . . . .	0	
Under Votes . . . . .	459	

## Clerk

## Vote for 1

Lisa C Gambee . . . . .	1032	99.23
WRITE-IN. . . . .	8	.77
Over Votes . . . . .	0	
Under Votes . . . . .	585	

## Treasurer

## Vote for 1

Elijah Preston. . . . .	1005	99.01
WRITE-IN. . . . .	10	.99
Over Votes . . . . .	0	
Under Votes . . . . .	610	

## Director At Large #1 SOIL &amp; WATER CONSERVATION DISTRICT

## Vote for 1

William E Hammel . . . . .	1003	99.21
WRITE-IN. . . . .	8	.79
Over Votes . . . . .	2	
Under Votes . . . . .	612	

## Director Zone #1 SOIL &amp; WATER CONSERVATION DISTRICT

## Vote for 1

Ken Bailey . . . . .	1013	99.51
WRITE-IN. . . . .	5	.49
Over Votes . . . . .	0	
Under Votes . . . . .	607	

## Director Zone #3 SOIL &amp; WATER CONSERVATION DISTRICT

## Vote for 1

Charlie Ernst . . . . .	950	98.96
WRITE-IN. . . . .	10	1.04
Over Votes . . . . .	1	
Under Votes . . . . .	664	

## Director Zone #5 SOIL &amp; WATER CONSERVATION DISTRICT

## Vote for 1

Robert Krein . . . . .	965	99.18
WRITE-IN. . . . .	8	.82
Over Votes . . . . .	0	
Under Votes . . . . .	652	

## Mayor CITY OF THE DALLES

## Vote for 1

Susan Barr Harris. . . . .	634	43.01
Solea Kabakov . . . . .	159	10.79
Steve Lawrence. . . . .	662	44.91
WRITE-IN. . . . .	19	1.29
Over Votes . . . . .	1	
Under Votes . . . . .	150	

## Councilor, At Large CITY OF THE DALLES

## Vote for 1

Taner Elliott . . . . .	864	66.82
Andretta Schellinger. . . . .	420	32.48
WRITE-IN. . . . .	9	.70
Over Votes . . . . .	2	
Under Votes . . . . .	330	

## Councilor, Position #2 CITY OF THE DALLES

## Vote for 1

Darcy Long-Curtiss . . . . .	581	51.42
Clay Johnson . . . . .	393	34.78
Dana L Journey. . . . .	150	13.27
WRITE-IN. . . . .	6	.53
Over Votes . . . . .	0	
Under Votes . . . . .	495	

## Councilor, Position #4 CITY OF THE DALLES

## Vote for 1

Linda Cael Miller. . . . .	946	98.23
WRITE-IN. . . . .	17	1.77
Over Votes . . . . .	1	
Under Votes . . . . .	661	

## PRECINCT REPORT

Wasco County, Oregon  
General Election  
November 8, 2016

(Final Results)

Run Date:11/23/16 02:39 PM

0003 03

VOTES PERCENT

VOTES PERCENT

## State Measure 94

## Vote for 1

Yes . . . . .	512	33.05
No. . . . .	1037	66.95
Over Votes . . . . .	1	
Under Votes . . . . .	75	

## 33-89 City of The Dalles

## Vote for 1

Yes . . . . .	1149	72.81
No. . . . .	429	27.19
Over Votes . . . . .	1	
Under Votes . . . . .	46	

## State Measure 95

## Vote for 1

Yes . . . . .	1053	69.97
No. . . . .	452	30.03
Over Votes . . . . .	3	
Under Votes . . . . .	117	

## 33-88 Mid Columbia Fire and Rescue

## Vote for 1

Yes . . . . .	790	51.20
No. . . . .	753	48.80
Over Votes . . . . .	1	
Under Votes . . . . .	81	

## State Measure 96

## Vote for 1

Yes . . . . .	1334	84.86
No. . . . .	238	15.14
Over Votes . . . . .	0	
Under Votes . . . . .	53	

## State Measure 97

## Vote for 1

Yes . . . . .	587	37.18
No. . . . .	992	62.82
Over Votes . . . . .	1	
Under Votes . . . . .	45	

## State Measure 98

## Vote for 1

Yes . . . . .	1027	66.05
No. . . . .	528	33.95
Over Votes . . . . .	2	
Under Votes . . . . .	68	

## State Measure 99

## Vote for 1

Yes . . . . .	1009	64.72
No. . . . .	550	35.28
Over Votes . . . . .	2	
Under Votes . . . . .	64	

## State Measure 100

## Vote for 1

Yes . . . . .	971	64.09
No. . . . .	544	35.91
Over Votes . . . . .	0	
Under Votes . . . . .	110	



## PRECINCT REPORT

Wasco County, Oregon  
General Election  
November 8, 2016

(Final Results)

Run Date:11/23/16 02:39 PM

0004 04

	VOTES	PERCENT
REGISTERED VOTERS - TOTAL . . . . .	1693	
BALLOTS CAST - TOTAL . . . . .	1388	
VOTER TURNOUT - TOTAL . . . . .		81.98

## US President and Vice President

	VOTES	PERCENT
Vote for 1		
Donald J Trump/Mike Pence (REP) . . . . .	666	49.04
Hillary Clinton/Tim Kaine (DEM) . . . . .	526	38.73
Jill Stein/Ajamu Baraka (PCG) . . . . .	21	1.55
Gary Johnson/Bill Weld (LBT) . . . . .	82	6.04
WRITE-IN. . . . .	63	4.64
Over Votes . . . . .	1	
Under Votes . . . . .	29	

## US Senator FEDERAL

	VOTES	PERCENT
Vote for 1		
Steven C Reynolds (IND) . . . . .	48	3.59
Ron Wyden (DEM) . . . . .	745	55.72
Mark Callahan (REP) . . . . .	491	36.72
Eric Navickas (PCG) . . . . .	10	.75
Jim Lindsay (LBT) . . . . .	14	1.05
Shanti S Lewallen (WFP) . . . . .	28	2.09
WRITE-IN. . . . .	1	.07
Over Votes . . . . .	1	
Under Votes . . . . .	50	

## US Representative, 2nd District

	VOTES	PERCENT
Vote for 1		
Greg Walden (REP) . . . . .	972	72.65
James (Jim) Crary (DEM) . . . . .	361	26.98
WRITE-IN. . . . .	5	.37
Over Votes . . . . .	1	
Under Votes . . . . .	49	

## Governor

	VOTES	PERCENT
Vote for 1		
James Foster (LBT) . . . . .	30	2.26
Kate Brown (DEM) . . . . .	540	40.60
Cliff Thomason (IND) . . . . .	29	2.18
Aaron Donald Auer (CON) . . . . .	13	.98
Bud Pierce (REP) . . . . .	716	53.83
WRITE-IN. . . . .	2	.15
Over Votes . . . . .	1	
Under Votes . . . . .	57	

## Secretary of State

	VOTES	PERCENT
Vote for 1		
Sharon L Durbin (LBT) . . . . .	42	3.30
Dennis Richardson (REP) . . . . .	742	58.29
Paul Damian Wells (IND) . . . . .	53	4.16
Brad Avakian (DEM) . . . . .	400	31.42
Alan Zundel (PCG) . . . . .	23	1.81
Michael Marsh (CON) . . . . .	11	.86
WRITE-IN. . . . .	2	.16
Over Votes . . . . .	1	
Under Votes . . . . .	114	

## State Treasurer

	VOTES	PERCENT
Vote for 1		
Chris Henry (PRO) . . . . .	41	3.31
Tobias Read (DEM) . . . . .	452	36.45
Jeff Gudman (REP) . . . . .	601	48.47
Chris Telfer (IND) . . . . .	146	11.77
WRITE-IN. . . . .	0	
Over Votes . . . . .	0	
Under Votes . . . . .	148	

## Attorney General

	VOTES	PERCENT
Vote for 1		
Lars D H Hedbor (LBT) . . . . .	38	3.06
Ellen Rosenblum (DEM) . . . . .	554	44.61
Daniel Zene Crowe (REP) . . . . .	648	52.17
WRITE-IN. . . . .	2	.16
Over Votes . . . . .	0	
Under Votes . . . . .	146	

## State Senator, 30th District

	VOTES	PERCENT
Vote for 1		
Ted Ferrioli (REP) . . . . .	823	65.95
W Mark Stringer (DEM) . . . . .	423	33.89
WRITE-IN. . . . .	2	.16
Over Votes . . . . .	0	
Under Votes . . . . .	140	

## State Representative, 59th District

	VOTES	PERCENT
Vote for 1		
John E Huffman (REP) . . . . .	938	73.97
Tyler J Gabriel (DEM) . . . . .	328	25.87
WRITE-IN. . . . .	2	.16
Over Votes . . . . .	0	
Under Votes . . . . .	120	

## Judge of the Supreme Court, Position 6

	VOTES	PERCENT
Vote for 1		
Lynn R Nakamoto . . . . .	836	99.05
WRITE-IN. . . . .	8	.95
Over Votes . . . . .	0	
Under Votes . . . . .	544	

## PRECINCT REPORT

Wasco County, Oregon  
General Election  
November 8, 2016

(Final Results)

Run Date:11/23/16 02:39 PM

0004 04

	VOTES	PERCENT
Judge of the Court of Appeals, Pos. 5		
Vote for 1		
Scott Shorr. . . . .	800	98.77
WRITE-IN. . . . .	10	1.23
Over Votes . . . . .	0	
Under Votes . . . . .	578	

Judge of the Court of Appeals, Pos. 8		
Vote for 1		
Roger J DeHoog. . . . .	764	98.96
WRITE-IN. . . . .	8	1.04
Over Votes . . . . .	0	
Under Votes . . . . .	616	

Sheriff		
Vote for 1		
Lane Magill. . . . .	993	98.90
WRITE-IN. . . . .	11	1.10
Over Votes . . . . .	2	
Under Votes . . . . .	382	

Clerk		
Vote for 1		
Lisa C Gambie. . . . .	863	98.97
WRITE-IN. . . . .	9	1.03
Over Votes . . . . .	0	
Under Votes . . . . .	516	

Treasurer		
Vote for 1		
Elijah Preston. . . . .	852	98.95
WRITE-IN. . . . .	9	1.05
Over Votes . . . . .	0	
Under Votes . . . . .	527	

Director At Large #1 SOIL & WATER CONSERVATION DISTRICT		
Vote for 1		
William E Hammel . . . . .	850	99.07
WRITE-IN. . . . .	8	.93
Over Votes . . . . .	0	
Under Votes . . . . .	530	

Director Zone #1 SOIL & WATER CONSERVATION DISTRICT		
Vote for 1		
Ken Bailey . . . . .	855	98.96
WRITE-IN. . . . .	9	1.04
Over Votes . . . . .	0	
Under Votes . . . . .	524	

Director Zone #3 SOIL & WATER CONSERVATION DISTRICT		
Vote for 1		
Charlie Ernst . . . . .	791	98.88
WRITE-IN. . . . .	9	1.13
Over Votes . . . . .	0	
Under Votes . . . . .	588	

Director Zone #5 SOIL & WATER CONSERVATION DISTRICT		
Vote for 1		
Robert Krein . . . . .	800	99.13
WRITE-IN. . . . .	7	.87
Over Votes . . . . .	0	
Under Votes . . . . .	581	

Mayor CITY OF THE DALLES		
Vote for 1		
Susan Barr Harris. . . . .	487	38.87
Solea Kabakov . . . . .	81	6.46
Steve Lawrence. . . . .	678	54.11
WRITE-IN. . . . .	7	.56
Over Votes . . . . .	0	
Under Votes . . . . .	135	

Councilor, At Large CITY OF THE DALLES		
Vote for 1		
Taner Elliott . . . . .	761	69.37
Andretta Schellinger. . . . .	330	30.08
WRITE-IN. . . . .	6	.55
Over Votes . . . . .	2	
Under Votes . . . . .	289	

Councilor, Position #2 CITY OF THE DALLES		
Vote for 1		
Darcy Long-Curtiss . . . . .	456	49.62
Clay Johnson . . . . .	316	34.39
Dana L. Journey. . . . .	139	15.13
WRITE-IN. . . . .	8	.87
Over Votes . . . . .	2	
Under Votes . . . . .	467	

Councilor, Position #4 CITY OF THE DALLES		
Vote for 1		
Linda Cael Miller. . . . .	756	97.42
WRITE-IN. . . . .	20	2.58
Over Votes . . . . .	1	
Under Votes . . . . .	611	

## PRECINCT REPORT

Wasco County, Oregon  
General Election  
November 8, 2016

(Final Results)

Run Date:11/23/16 02:39 PM

0004 04

VOTES PERCENT

VOTES PERCENT

## State Measure 94

## Vote for 1

Yes . . . . .	435	33.26
No. . . . .	873	66.74
Over Votes . . . . .	2	
Under Votes . . . . .	78	

## 33-89 City of The Dalles

## Vote for 1

Yes . . . . .	1049	78.28
No. . . . .	291	21.72
Over Votes . . . . .	0	
Under Votes . . . . .	48	

## State Measure 95

## Vote for 1

Yes . . . . .	888	69.27
No. . . . .	394	30.73
Over Votes . . . . .	0	
Under Votes . . . . .	106	

## 33-88 Mid Columbia Fire and Rescue

## Vote for 1

Yes . . . . .	642	49.96
No. . . . .	643	50.04
Over Votes . . . . .	1	
Under Votes . . . . .	102	

## State Measure 96

## Vote for 1

Yes . . . . .	1144	86.40
No. . . . .	180	13.60
Over Votes . . . . .	0	
Under Votes . . . . .	64	

## State Measure 97

## Vote for 1

Yes . . . . .	417	30.96
No. . . . .	930	69.04
Over Votes . . . . .	3	
Under Votes . . . . .	38	

## State Measure 98

## Vote for 1

Yes . . . . .	861	65.18
No. . . . .	460	34.82
Over Votes . . . . .	3	
Under Votes . . . . .	64	

## State Measure 99

## Vote for 1

Yes . . . . .	785	59.74
No. . . . .	529	40.26
Over Votes . . . . .	2	
Under Votes . . . . .	72	

## State Measure 100

## Vote for 1

Yes . . . . .	782	61.97
No. . . . .	480	38.03
Over Votes . . . . .	4	
Under Votes . . . . .	122	

## PRECINCT REPORT

Wasco County, Oregon  
General Election  
November 8, 2016

(Final Results)

Run Date:11/23/16 02:39 PM

0005 05

	VOTES	PERCENT
REGISTERED VOTERS - TOTAL . . . . .	1897	
BALLOTS CAST - TOTAL . . . . .	1502	
VOTER TURNOUT - TOTAL . . . . .		79.18

## US President and Vice President

	VOTES	PERCENT
Vote for 1		
Donald J Trump/Mike Pence (REP) . . . . .	597	40.26
Hillary Clinton/Tim Kaine (DEM) . . . . .	733	49.43
Jill Stein/Ajamu Baraka (PCG) . . . . .	47	3.17
Gary Johnson/Bill Weld (LBT) . . . . .	63	4.25
WRITE-IN. . . . .	43	2.90
Over Votes . . . . .	1	
Under Votes . . . . .	18	

## US Senator FEDERAL

	VOTES	PERCENT
Vote for 1		
Steven C Reynolds (IND) . . . . .	52	3.59
Ron Wyden (DEM) . . . . .	888	61.33
Mark Callahan (REP) . . . . .	414	28.59
Eric Navickas (PCG) . . . . .	31	2.14
Jim Lindsay (LBT) . . . . .	22	1.52
Shanti S Lewallen (WFP) . . . . .	41	2.83
WRITE-IN. . . . .	0	
Over Votes . . . . .	1	
Under Votes . . . . .	53	

## US Representative, 2nd District

	VOTES	PERCENT
Vote for 1		
Greg Walden (REP) . . . . .	806	56.36
James (Jim) Crary (DEM) . . . . .	620	43.36
WRITE-IN. . . . .	4	.28
Over Votes . . . . .	1	
Under Votes . . . . .	71	

## Governor

	VOTES	PERCENT
Vote for 1		
James Foster (LBT) . . . . .	35	2.39
Kate Brown (DEM) . . . . .	765	52.15
Cliff Thomason (IND) . . . . .	45	3.07
Aaron Donald Auer (CON) . . . . .	15	1.02
Bud Pierce (REP) . . . . .	607	41.38
WRITE-IN. . . . .	0	
Over Votes . . . . .	0	
Under Votes . . . . .	35	

## Secretary of State

	VOTES	PERCENT
Vote for 1		
Sharon L Durbin (LBT) . . . . .	42	3.01
Dennis Richardson (REP) . . . . .	629	45.12
Paul Damian Wells (IND) . . . . .	55	3.95
Brad Avakian (DEM) . . . . .	610	43.76
Alan Zundel (PCG) . . . . .	44	3.16
Michael Marsh (CON) . . . . .	13	.93
WRITE-IN. . . . .	1	.07
Over Votes . . . . .	0	
Under Votes . . . . .	108	

## State Treasurer

	VOTES	PERCENT
Vote for 1		
Chris Henry (PRO) . . . . .	86	6.28
Tobias Read (DEM) . . . . .	596	43.54
Jeff Gudman (REP) . . . . .	549	40.10
Chris Telfer (IND) . . . . .	138	10.08
WRITE-IN. . . . .	0	
Over Votes . . . . .	1	
Under Votes . . . . .	132	

## Attorney General

	VOTES	PERCENT
Vote for 1		
Lars D H Hedbor (LBT) . . . . .	41	3.02
Ellen Rosenblum (DEM) . . . . .	773	56.92
Daniel Zene Crowe (REP) . . . . .	543	39.99
WRITE-IN. . . . .	1	.07
Over Votes . . . . .	0	
Under Votes . . . . .	144	

## State Senator, 30th District

	VOTES	PERCENT
Vote for 1		
Ted Ferrioli (REP) . . . . .	692	50.88
W Mark Stringer (DEM) . . . . .	667	49.04
WRITE-IN. . . . .	1	.07
Over Votes . . . . .	0	
Under Votes . . . . .	142	

## State Representative, 59th District

	VOTES	PERCENT
Vote for 1		
John E Huffman (REP) . . . . .	745	55.85
Tyler J Gabriel (DEM) . . . . .	583	43.70
WRITE-IN. . . . .	6	.45
Over Votes . . . . .	0	
Under Votes . . . . .	168	

## Judge of the Supreme Court, Position 6

	VOTES	PERCENT
Vote for 1		
Lynn R Nakamoto . . . . .	868	98.64
WRITE-IN. . . . .	12	1.36
Over Votes . . . . .	0	
Under Votes . . . . .	622	

## PRECINCT REPORT

Wasco County, Oregon  
General Election  
November 8, 2016

(Final Results)

Run Date:11/23/16 02:39 PM

0005 05

	VOTES	PERCENT
Judge of the Court of Appeals, Pos. 5		
Vote for 1		
Scott Shorr. . . . .	831	99.16
WRITE-IN. . . . .	7	.84
Over Votes . . . . .	1	
Under Votes . . . . .	663	

Judge of the Court of Appeals, Pos. 8		
Vote for 1		
Roger J DeHoog. . . . .	773	98.98
WRITE-IN. . . . .	8	1.02
Over Votes . . . . .	0	
Under Votes . . . . .	721	

Sheriff		
Vote for 1		
Lane Magill. . . . .	932	98.52
WRITE-IN. . . . .	14	1.48
Over Votes . . . . .	0	
Under Votes . . . . .	556	

Clerk		
Vote for 1		
Lisa C Gambee . . . . .	816	99.27
WRITE-IN. . . . .	6	.73
Over Votes . . . . .	1	
Under Votes . . . . .	679	

Treasurer		
Vote for 1		
Elijah Preston. . . . .	799	98.76
WRITE-IN. . . . .	10	1.24
Over Votes . . . . .	0	
Under Votes . . . . .	693	

Director At Large #1 SOIL & WATER CONSERVATION DISTRICT		
Vote for 1		
William E Hammel . . . . .	834	99.76
WRITE-IN. . . . .	2	.24
Over Votes . . . . .	0	
Under Votes . . . . .	666	

Director Zone #1 SOIL & WATER CONSERVATION DISTRICT		
Vote for 1		
Ken Bailey . . . . .	827	99.76
WRITE-IN. . . . .	2	.24
Over Votes . . . . .	0	
Under Votes . . . . .	673	

Director Zone #3 SOIL & WATER CONSERVATION DISTRICT		
Vote for 1		
Charlie Ernst . . . . .	790	99.75
WRITE-IN. . . . .	2	.25
Over Votes . . . . .	1	
Under Votes . . . . .	709	

Director Zone #5 SOIL & WATER CONSERVATION DISTRICT		
Vote for 1		
Robert Krein . . . . .	797	99.87
WRITE-IN. . . . .	1	.13
Over Votes . . . . .	0	
Under Votes . . . . .	704	

Director, Subdivision #3 CHENOWITH WATER PUD SUBDIVISION #3		
Vote for 1		
NO CANDIDATE FILED . . . . .	0	
WRITE-IN. . . . .	47	100.00
Over Votes . . . . .	0	
Under Votes . . . . .	182	

Director, Subdivision #1 N W CO PUD SUBDIVISION #1		
Vote for 1		
Roger Howe . . . . .	125	51.44
Scott Mengis . . . . .	116	47.74
WRITE-IN. . . . .	2	.82
Over Votes . . . . .	0	
Under Votes . . . . .	96	

Mayor CITY OF MOSIER		
Vote for 1		
Arlene Chester Burns. . . . .	152	89.41
WRITE-IN. . . . .	18	10.59
Over Votes . . . . .	0	
Under Votes . . . . .	54	

Councilor, Position #2 CITY OF MOSIER		
Vote for 1		
Acasia Berry . . . . .	149	98.68
WRITE-IN. . . . .	2	1.32
Over Votes . . . . .	0	
Under Votes . . . . .	73	

Councilor, Position #3 CITY OF MOSIER		
Vote for 1		
NO CANDIDATE FILED . . . . .	0	
WRITE-IN. . . . .	21	100.00
Over Votes . . . . .	0	
Under Votes . . . . .	203	

## PRECINCT REPORT

Wasco County, Oregon  
General Election  
November 8, 2016

(Final Results)

Run Date:11/23/16 02:39 PM

0005 05

VOTES PERCENT

VOTES PERCENT

## Councilor, Position #4 CITY OF MOSIER

## Vote for 1

Emily Reed . . . . .	152	98.06
WRITE-IN. . . . .	3	1.94
Over Votes . . . . .	0	
Under Votes . . . . .	69	

## State Measure 98

## Vote for 1

Yes . . . . .	926	65.77
No. . . . .	482	34.23
Over Votes . . . . .	0	
Under Votes . . . . .	94	

## Councilor, Position #5 CITY OF MOSIER

## Vote for 1

NO CANDIDATE FILED . . . . .	0	
WRITE-IN. . . . .	20	100.00
Over Votes . . . . .	0	
Under Votes . . . . .	204	

## State Measure 99

## Vote for 1

Yes . . . . .	946	65.74
No. . . . .	493	34.26
Over Votes . . . . .	0	
Under Votes . . . . .	63	

## Councilor, Position #6 CITY OF MOSIER

## Vote for 1

Lacy Gries . . . . .	140	99.29
WRITE-IN. . . . .	1	.71
Over Votes . . . . .	0	
Under Votes . . . . .	83	

## State Measure 100

## Vote for 1

Yes . . . . .	940	67.24
No. . . . .	458	32.76
Over Votes . . . . .	4	
Under Votes . . . . .	100	

## State Measure 94

## Vote for 1

Yes . . . . .	510	36.04
No. . . . .	905	63.96
Over Votes . . . . .	1	
Under Votes . . . . .	86	

## 33-91 City of Mosier

## Vote for 1

Yes . . . . .	174	80.56
No. . . . .	42	19.44
Over Votes . . . . .	0	
Under Votes . . . . .	8	

## State Measure 95

## Vote for 1

Yes . . . . .	942	69.93
No. . . . .	405	30.07
Over Votes . . . . .	0	
Under Votes . . . . .	155	

## 33-88 Mid Columbia Fire and Rescue

## Vote for 1

Yes . . . . .	418	52.25
No. . . . .	382	47.75
Over Votes . . . . .	2	
Under Votes . . . . .	41	

## State Measure 96

## Vote for 1

Yes . . . . .	1176	82.99
No. . . . .	241	17.01
Over Votes . . . . .	1	
Under Votes . . . . .	84	

## State Measure 97

## Vote for 1

Yes . . . . .	603	41.13
No. . . . .	863	58.87
Over Votes . . . . .	3	
Under Votes . . . . .	33	

## PRECINCT REPORT

Wasco County, Oregon  
General Election  
November 8, 2016

(Final Results)

Run Date:11/23/16 02:39 PM

0006 06

	VOTES	PERCENT
REGISTERED VOTERS - TOTAL . . . . .	482	
BALLOTS CAST - TOTAL . . . . .	324	
VOTER TURNOUT - TOTAL . . . . .		67.22

## US President and Vice President

	VOTES	PERCENT
Vote for 1		
Donald J Trump/Mike Pence (REP) . . . . .	156	48.90
Hillary Clinton/Tim Kaine (DEM) . . . . .	124	38.87
Jill Stein/Ajamu Baraka (PCG) . . . . .	3	.94
Gary Johnson/Bill Weld (LBT) . . . . .	20	6.27
WRITE-IN. . . . .	16	5.02
Over Votes . . . . .	0	
Under Votes . . . . .	5	

## US Senator FEDERAL

	VOTES	PERCENT
Vote for 1		
Steven C Reynolds (IND) . . . . .	9	2.93
Ron Wyden (DEM) . . . . .	177	57.65
Mark Callahan (REP) . . . . .	104	33.88
Eric Navickas (PCG) . . . . .	4	1.30
Jim Lindsay (LBT) . . . . .	6	1.95
Shanti S Lewallen (WFP) . . . . .	7	2.28
WRITE-IN. . . . .	0	
Over Votes . . . . .	2	
Under Votes . . . . .	15	

## US Representative, 2nd District

	VOTES	PERCENT
Vote for 1		
Greg Walden (REP) . . . . .	218	71.71
James (Jim) Crary (DEM) . . . . .	86	28.29
WRITE-IN. . . . .	0	
Over Votes . . . . .	1	
Under Votes . . . . .	19	

## Governor

	VOTES	PERCENT
Vote for 1		
James Foster (LBT) . . . . .	8	2.56
Kate Brown (DEM) . . . . .	137	43.91
Cliff Thomason (IND) . . . . .	9	2.88
Aaron Donald Auer (CON) . . . . .	2	.64
Bud Pierce (REP) . . . . .	156	50.00
WRITE-IN. . . . .	0	
Over Votes . . . . .	0	
Under Votes . . . . .	12	

## Secretary of State

	VOTES	PERCENT
Vote for 1		
Sharon L Durbin (LBT) . . . . .	11	3.70
Dennis Richardson (REP) . . . . .	153	51.52
Paul Damian Wells (IND) . . . . .	14	4.71
Brad Avakian (DEM) . . . . .	115	38.72
Alan Zundel (PCG) . . . . .	2	.67
Michael Marsh (CON) . . . . .	1	.34
WRITE-IN. . . . .	1	.34
Over Votes . . . . .	0	
Under Votes . . . . .	27	

## State Treasurer

	VOTES	PERCENT
Vote for 1		
Chris Henry (PRO) . . . . .	11	3.83
Tobias Read (DEM) . . . . .	115	40.07
Jeff Gudman (REP) . . . . .	124	43.21
Chris Telfer (IND) . . . . .	36	12.54
WRITE-IN. . . . .	1	.35
Over Votes . . . . .	1	
Under Votes . . . . .	36	

## Attorney General

	VOTES	PERCENT
Vote for 1		
Lars D H Hedbor (LBT) . . . . .	8	2.79
Ellen Rosenblum (DEM) . . . . .	134	46.69
Daniel Zene Crowe (REP) . . . . .	144	50.17
WRITE-IN. . . . .	1	.35
Over Votes . . . . .	0	
Under Votes . . . . .	37	

## State Senator, 30th District

	VOTES	PERCENT
Vote for 1		
Ted Ferrioli (REP) . . . . .	172	59.52
W Mark Stringer (DEM) . . . . .	116	40.14
WRITE-IN. . . . .	1	.35
Over Votes . . . . .	0	
Under Votes . . . . .	35	

## State Representative, 59th District

	VOTES	PERCENT
Vote for 1		
John E Huffman (REP) . . . . .	192	67.61
Tyler J Gabriel (DEM) . . . . .	91	32.04
WRITE-IN. . . . .	1	.35
Over Votes . . . . .	0	
Under Votes . . . . .	40	

## Judge of the Supreme Court, Position 6

	VOTES	PERCENT
Vote for 1		
Lynn R Nakamoto . . . . .	186	98.41
WRITE-IN. . . . .	3	1.59
Over Votes . . . . .	0	
Under Votes . . . . .	135	

## PRECINCT REPORT

Wasco County, Oregon  
General Election  
November 8, 2016

(Final Results)

Run Date:11/23/16 02:39 PM

0006 06

	VOTES	PERCENT
Judge of the Court of Appeals, Pos. 5		
Vote for 1		
Scott Shorr. . . . .	177	98.33
WRITE-IN. . . . .	3	1.67
Over Votes . . . . .	0	
Under Votes . . . . .	144	

	VOTES	PERCENT
Judge of the Court of Appeals, Pos. 8		
Vote for 1		
Roger J DeHoog. . . . .	173	98.86
WRITE-IN. . . . .	2	1.14
Over Votes . . . . .	0	
Under Votes . . . . .	149	

	VOTES	PERCENT
Sheriff		
Vote for 1		
Lane Magill. . . . .	210	99.06
WRITE-IN. . . . .	2	.94
Over Votes . . . . .	0	
Under Votes . . . . .	112	

	VOTES	PERCENT
Clerk		
Vote for 1		
Lisa C Gambia. . . . .	194	98.98
WRITE-IN. . . . .	2	1.02
Over Votes . . . . .	0	
Under Votes . . . . .	128	

	VOTES	PERCENT
Treasurer		
Vote for 1		
Elijah Preston. . . . .	189	98.95
WRITE-IN. . . . .	2	1.05
Over Votes . . . . .	0	
Under Votes . . . . .	133	

	VOTES	PERCENT
Director At Large #1 SOIL & WATER CONSERVATION DISTRICT		
Vote for 1		
William E Hammel . . . . .	192	98.97
WRITE-IN. . . . .	2	1.03
Over Votes . . . . .	0	
Under Votes . . . . .	130	

	VOTES	PERCENT
Director Zone #1 SOIL & WATER CONSERVATION DISTRICT		
Vote for 1		
Ken Bailey . . . . .	192	99.48
WRITE-IN. . . . .	1	.52
Over Votes . . . . .	0	
Under Votes . . . . .	131	

	VOTES	PERCENT
Director Zone #3 SOIL & WATER CONSERVATION DISTRICT		
Vote for 1		
Charlie Ernst . . . . .	179	98.90
WRITE-IN. . . . .	2	1.10
Over Votes . . . . .	0	
Under Votes . . . . .	143	

	VOTES	PERCENT
Director Zone #5 SOIL & WATER CONSERVATION DISTRICT		
Vote for 1		
Robert Krein . . . . .	183	98.92
WRITE-IN. . . . .	2	1.08
Over Votes . . . . .	0	
Under Votes . . . . .	139	

	VOTES	PERCENT
Director, Subdivision #1 CHENOWITH WATER PUD SUBDIVISION #1		
Vote for 1		
Marla Skroch . . . . .	88	97.78
WRITE-IN. . . . .	2	2.22
Over Votes . . . . .	0	
Under Votes . . . . .	56	

	VOTES	PERCENT
Director, Subdivision #5 CHENOWITH WATER PUD SUBDIVISION #5		
Vote for 1		
NO CANDIDATE FILED . . . . .	0	
WRITE-IN. . . . .	20	100.00
Over Votes . . . . .	0	
Under Votes . . . . .	151	

	VOTES	PERCENT
Director, Subdivision #1 N W CO PUD SUBDIVISION #1		
Vote for 1		
Roger Howe . . . . .	114	62.30
Scott Mengis . . . . .	68	37.16
WRITE-IN. . . . .	1	.55
Over Votes . . . . .	0	
Under Votes . . . . .	47	

	VOTES	PERCENT
State Measure 94		
Vote for 1		
Yes . . . . .	93	31.10
No. . . . .	206	68.90
Over Votes . . . . .	2	
Under Votes . . . . .	23	

	VOTES	PERCENT
State Measure 95		
Vote for 1		
Yes . . . . .	201	70.03
No. . . . .	86	29.97
Over Votes . . . . .	0	
Under Votes . . . . .	37	



## PRECINCT REPORT

Wasco County, Oregon  
General Election  
November 8, 2016

(Final Results)

Run Date:11/23/16 02:39 PM

0006 06

VOTES PERCENT

## State Measure 96

Vote for 1

Yes . . . . .	254	83.01
No. . . . .	52	16.99
Over Votes . . . . .	0	
Under Votes . . . . .	18	

## State Measure 97

Vote for 1

Yes . . . . .	106	34.64
No. . . . .	200	65.36
Over Votes . . . . .	1	
Under Votes . . . . .	17	

## State Measure 98

Vote for 1

Yes . . . . .	194	66.44
No. . . . .	98	33.56
Over Votes . . . . .	0	
Under Votes . . . . .	32	

## State Measure 99

Vote for 1

Yes . . . . .	170	55.56
No. . . . .	136	44.44
Over Votes . . . . .	0	
Under Votes . . . . .	18	

## State Measure 100

Vote for 1

Yes . . . . .	185	62.29
No. . . . .	112	37.71
Over Votes . . . . .	0	
Under Votes . . . . .	27	

## 33-88 Mid Columbia Fire and Rescue

Vote for 1

Yes . . . . .	150	51.02
No. . . . .	144	48.98
Over Votes . . . . .	0	
Under Votes . . . . .	30	

## PRECINCT REPORT

Wasco County, Oregon  
General Election  
November 8, 2016

(Final Results)

Run Date:11/23/16 02:39 PM

0007 07

	VOTES	PERCENT
REGISTERED VOTERS - TOTAL . . . . .	1013	
BALLOTS CAST - TOTAL . . . . .	840	
VOTER TURNOUT - TOTAL . . . . .		82.92

## US President and Vice President

	VOTES	PERCENT
Vote for 1		
Donald J Trump/Mike Pence (REP) . . . . .	476	57.70
Hillary Clinton/Tim Kaine (DEM) . . . . .	259	31.39
Jill Stein/Ajamu Baraka (PCG) . . . . .	16	1.94
Gary Johnson/Bill Weld (LBT) . . . . .	43	5.21
WRITE-IN . . . . .	31	3.76
Over Votes . . . . .	0	
Under Votes . . . . .	15	

## US Senator FEDERAL

	VOTES	PERCENT
Vote for 1		
Steven C Reynolds (IND) . . . . .	33	4.03
Ron Wyden (DEM) . . . . .	382	46.64
Mark Callahan (REP) . . . . .	372	45.42
Eric Navickas (PCG) . . . . .	8	.98
Jim Lindsay (LBT) . . . . .	11	1.34
Shanti S Lewallen (WFP) . . . . .	12	1.47
WRITE-IN . . . . .	1	.12
Over Votes . . . . .	0	
Under Votes . . . . .	21	

## US Representative, 2nd District

	VOTES	PERCENT
Vote for 1		
Greg Walden (REP) . . . . .	620	76.64
James (Jim) Crary (DEM) . . . . .	188	23.24
WRITE-IN . . . . .	1	.12
Over Votes . . . . .	0	
Under Votes . . . . .	31	

## Governor

	VOTES	PERCENT
Vote for 1		
James Foster (LBT) . . . . .	21	2.59
Kate Brown (DEM) . . . . .	255	31.40
Cliff Thomason (IND) . . . . .	16	1.97
Aaron Donald Auer (CON) . . . . .	16	1.97
Bud Pierce (REP) . . . . .	503	61.95
WRITE-IN . . . . .	1	.12
Over Votes . . . . .	0	
Under Votes . . . . .	28	

## Secretary of State

	VOTES	PERCENT
Vote for 1		
Sharon L Durbin (LBT) . . . . .	11	1.39
Dennis Richardson (REP) . . . . .	503	63.67
Paul Damian Wells (IND) . . . . .	27	3.42
Brad Avakian (DEM) . . . . .	230	29.11
Alan Zundel (PCG) . . . . .	10	1.27
Michael Marsh (CON) . . . . .	8	1.01
WRITE-IN . . . . .	1	.13
Over Votes . . . . .	1	
Under Votes . . . . .	49	

## State Treasurer

	VOTES	PERCENT
Vote for 1		
Chris Henry (PRO) . . . . .	19	2.47
Tobias Read (DEM) . . . . .	224	29.13
Jeff Gudman (REP) . . . . .	436	56.70
Chris Telfer (IND) . . . . .	90	11.70
WRITE-IN . . . . .	0	
Over Votes . . . . .	1	
Under Votes . . . . .	70	

## Attorney General

	VOTES	PERCENT
Vote for 1		
Lars D H Hedbor (LBT) . . . . .	31	4.06
Ellen Rosenblum (DEM) . . . . .	284	37.17
Daniel Zene Crowe (REP) . . . . .	449	58.77
WRITE-IN . . . . .	0	
Over Votes . . . . .	0	
Under Votes . . . . .	76	

## State Senator, 30th District

	VOTES	PERCENT
Vote for 1		
Ted Ferrioli (REP) . . . . .	546	70.91
W Mark Stringer (DEM) . . . . .	222	28.83
WRITE-IN . . . . .	2	.26
Over Votes . . . . .	1	
Under Votes . . . . .	69	

## State Representative, 59th District

	VOTES	PERCENT
Vote for 1		
John E Huffman (REP) . . . . .	595	77.37
Tyler J Gabriel (DEM) . . . . .	173	22.50
WRITE-IN . . . . .	1	.13
Over Votes . . . . .	1	
Under Votes . . . . .	70	

## Judge of the Supreme Court, Position 6

	VOTES	PERCENT
Vote for 1		
Lynn R Nakamoto . . . . .	458	97.45
WRITE-IN . . . . .	12	2.55
Over Votes . . . . .	0	
Under Votes . . . . .	370	

## PRECINCT REPORT

Wasco County, Oregon  
General Election  
November 8, 2016

(Final Results)

Run Date:11/23/16 02:39 PM

0007 07

	VOTES	PERCENT
Judge of the Court of Appeals, Pos. 5		
Vote for 1		
Scott Shorr. . . . .	436	97.76
WRITE-IN. . . . .	10	2.24
Over Votes . . . . .	0	
Under Votes . . . . .	394	

Judge of the Court of Appeals, Pos. 8		
Vote for 1		
Roger J DeHoog. . . . .	418	98.35
WRITE-IN. . . . .	7	1.65
Over Votes . . . . .	0	
Under Votes . . . . .	415	

Sheriff		
Vote for 1		
Lane Magill. . . . .	580	98.64
WRITE-IN. . . . .	8	1.36
Over Votes . . . . .	0	
Under Votes . . . . .	252	

Clerk		
Vote for 1		
Lisa C Gambree . . . . .	468	99.36
WRITE-IN. . . . .	3	.64
Over Votes . . . . .	1	
Under Votes . . . . .	368	

Treasurer		
Vote for 1		
Elijah Preston. . . . .	455	98.91
WRITE-IN. . . . .	5	1.09
Over Votes . . . . .	0	
Under Votes . . . . .	380	

Director At Large #1 SOIL & WATER CONSERVATION DISTRICT		
Vote for 1		
William E Hammel . . . . .	487	99.19
WRITE-IN. . . . .	4	.81
Over Votes . . . . .	1	
Under Votes . . . . .	348	

Director Zone #1 SOIL & WATER CONSERVATION DISTRICT		
Vote for 1		
Ken Bailey . . . . .	468	98.11
WRITE-IN. . . . .	9	1.89
Over Votes . . . . .	0	
Under Votes . . . . .	363	

Director Zone #3 SOIL & WATER CONSERVATION DISTRICT		
Vote for 1		
Charlie Ernst . . . . .	442	99.10
WRITE-IN. . . . .	4	.90
Over Votes . . . . .	0	
Under Votes . . . . .	394	

Director Zone #5 SOIL & WATER CONSERVATION DISTRICT		
Vote for 1		
Robert Krein . . . . .	453	99.12
WRITE-IN. . . . .	4	.88
Over Votes . . . . .	0	
Under Votes . . . . .	383	

Director, Subdivision #1 N W CO PUD SUBDIVISION #1		
Vote for 1		
Roger Howe . . . . .	104	50.73
Scott Mengis . . . . .	101	49.27
WRITE-IN. . . . .	0	
Over Votes . . . . .	0	
Under Votes . . . . .	96	

State Measure 94		
Vote for 1		
Yes . . . . .	224	28.04
No. . . . .	575	71.96
Over Votes . . . . .	1	
Under Votes . . . . .	40	

State Measure 95		
Vote for 1		
Yes . . . . .	452	61.66
No. . . . .	281	38.34
Over Votes . . . . .	3	
Under Votes . . . . .	104	

State Measure 96		
Vote for 1		
Yes . . . . .	650	81.97
No. . . . .	143	18.03
Over Votes . . . . .	1	
Under Votes . . . . .	46	

State Measure 97		
Vote for 1		
Yes . . . . .	205	25.09
No. . . . .	612	74.91
Over Votes . . . . .	3	
Under Votes . . . . .	20	

## PRECINCT REPORT

Wasco County, Oregon  
General Election  
November 8, 2016

(Final Results)

Run Date:11/23/16 02:39 PM

0007 07

VOTES PERCENT

## State Measure 98

Vote for 1

Yes . . . . .	447	57.02
No. . . . .	337	42.98
Over Votes . . . . .	1	
Under Votes . . . . .	55	

## State Measure 99

Vote for 1

Yes . . . . .	436	54.30
No. . . . .	367	45.70
Over Votes . . . . .	0	
Under Votes . . . . .	37	

## State Measure 100

Vote for 1

Yes . . . . .	442	56.45
No. . . . .	341	43.55
Over Votes . . . . .	2	
Under Votes . . . . .	55	

## 33-88 Mid Columbia Fire and Rescue

Vote for 1

Yes . . . . .	388	49.05
No. . . . .	403	50.95
Over Votes . . . . .	1	
Under Votes . . . . .	48	

## PRECINCT REPORT

Wasco County, Oregon  
General Election  
November 8, 2016

(Final Results)

Run Date:11/23/16 02:39 PM

0008 08

	VOTES	PERCENT
REGISTERED VOTERS - TOTAL . . . . .	334	
BALLOTS CAST - TOTAL . . . . .	273	
VOTER TURNOUT - TOTAL . . . . .		81.74

## US President and Vice President

	VOTES	PERCENT
Vote for 1		
Donald J Trump/Mike Pence (REP) . . . . .	188	69.89
Hillary Clinton/Tim Kaine (DEM) . . . . .	59	21.93
Jill Stein/Ajamu Baraka (PCG) . . . . .	3	1.12
Gary Johnson/Bill Weld (LBT) . . . . .	18	6.69
WRITE-IN. . . . .	1	.37
Over Votes . . . . .	0	
Under Votes . . . . .	4	

## US Senator FEDERAL

	VOTES	PERCENT
Vote for 1		
Steven C Reynolds (IND) . . . . .	13	4.96
Ron Wyden (DEM) . . . . .	112	42.75
Mark Callahan (REP) . . . . .	125	47.71
Eric Navickas (PCG) . . . . .	2	.76
Jim Lindsay (LBT) . . . . .	5	1.91
Shanti S Lewallen (WFP) . . . . .	5	1.91
WRITE-IN. . . . .	0	
Over Votes . . . . .	0	
Under Votes . . . . .	11	

## US Representative, 2nd District

	VOTES	PERCENT
Vote for 1		
Greg Walden (REP) . . . . .	212	81.85
James (Jim) Crary (DEM) . . . . .	45	17.37
WRITE-IN. . . . .	2	.77
Over Votes . . . . .	0	
Under Votes . . . . .	14	

## Governor

	VOTES	PERCENT
Vote for 1		
James Foster (LBT) . . . . .	9	3.47
Kate Brown (DEM) . . . . .	68	26.25
Cliff Thomason (IND) . . . . .	3	1.16
Aaron Donald Auer (CON) . . . . .	2	.77
Bud Pierce (REP) . . . . .	177	68.34
WRITE-IN. . . . .	0	
Over Votes . . . . .	0	
Under Votes . . . . .	14	

## Secretary of State

	VOTES	PERCENT
Vote for 1		
Sharon L Durbin (LBT) . . . . .	5	2.02
Dennis Richardson (REP) . . . . .	168	68.02
Paul Damian Wells (IND) . . . . .	16	6.48
Brad Avakian (DEM) . . . . .	53	21.46
Alan Zundel (PCG) . . . . .	2	.81
Michael Marsh (CON) . . . . .	2	.81
WRITE-IN. . . . .	1	.40
Over Votes . . . . .	0	
Under Votes . . . . .	26	

## State Treasurer

	VOTES	PERCENT
Vote for 1		
Chris Henry (PRO) . . . . .	7	2.95
Tobias Read (DEM) . . . . .	53	22.36
Jeff Gudman (REP) . . . . .	144	60.76
Chris Telfer (IND) . . . . .	33	13.92
WRITE-IN. . . . .	0	
Over Votes . . . . .	0	
Under Votes . . . . .	36	

## Attorney General

	VOTES	PERCENT
Vote for 1		
Lars D H Hedbor (LBT) . . . . .	11	4.74
Ellen Rosenblum (DEM) . . . . .	77	33.19
Daniel Zene Crowe (REP) . . . . .	144	62.07
WRITE-IN. . . . .	0	
Over Votes . . . . .	0	
Under Votes . . . . .	41	

## State Senator, 30th District

	VOTES	PERCENT
Vote for 1		
Ted Ferrioli (REP) . . . . .	176	71.84
W Mark Stringer (DEM) . . . . .	69	28.16
WRITE-IN. . . . .	0	
Over Votes . . . . .	0	
Under Votes . . . . .	28	

## State Representative, 59th District

	VOTES	PERCENT
Vote for 1		
John E Huffman (REP) . . . . .	195	81.93
Tyler J Gabriel (DEM) . . . . .	43	18.07
WRITE-IN. . . . .	0	
Over Votes . . . . .	0	
Under Votes . . . . .	35	

## Judge of the Supreme Court, Position 6

	VOTES	PERCENT
Vote for 1		
Lynn R Nakamoto . . . . .	120	97.56
WRITE-IN. . . . .	3	2.44
Over Votes . . . . .	0	
Under Votes . . . . .	150	

## PRECINCT REPORT

Wasco County, Oregon  
General Election  
November 8, 2016

(Final Results)

Run Date:11/23/16 02:39 PM

0008 08

VOTES PERCENT

VOTES PERCENT

## Judge of the Court of Appeals, Pos. 5

Vote for 1		
Scott Shorr . . . . .	120	98.36
WRITE-IN. . . . .	2	1.64
Over Votes . . . . .	0	
Under Votes . . . . .	151	

## Judge of the Court of Appeals, Pos. 8

Vote for 1		
Roger J DeHoog. . . . .	113	98.26
WRITE-IN. . . . .	2	1.74
Over Votes . . . . .	0	
Under Votes . . . . .	158	

## Sheriff

Vote for 1		
Lane Magill. . . . .	178	94.68
WRITE-IN. . . . .	10	5.32
Over Votes . . . . .	0	
Under Votes . . . . .	85	

## Clerk

Vote for 1		
Lisa C Gambee . . . . .	129	100.00
WRITE-IN. . . . .	0	
Over Votes . . . . .	0	
Under Votes . . . . .	144	

## Treasurer

Vote for 1		
Elijah Preston. . . . .	132	99.25
WRITE-IN. . . . .	1	.75
Over Votes . . . . .	0	
Under Votes . . . . .	140	

## Director At Large #1 SOIL &amp; WATER CONSERVATION DISTRICT

Vote for 1		
William E Hammel . . . . .	168	100.00
WRITE-IN. . . . .	0	
Over Votes . . . . .	0	
Under Votes . . . . .	105	

## Director Zone #1 SOIL &amp; WATER CONSERVATION DISTRICT

Vote for 1		
Ken Bailey . . . . .	142	100.00
WRITE-IN. . . . .	0	
Over Votes . . . . .	0	
Under Votes . . . . .	131	

## Director Zone #3 SOIL &amp; WATER CONSERVATION DISTRICT

Vote for 1		
Charlie Ernst . . . . .	145	100.00
WRITE-IN. . . . .	0	
Over Votes . . . . .	0	
Under Votes . . . . .	128	

## Director Zone #5 SOIL &amp; WATER CONSERVATION DISTRICT

Vote for 1		
Robert Krein . . . . .	139	100.00
WRITE-IN. . . . .	0	
Over Votes . . . . .	0	
Under Votes . . . . .	134	

## State Measure 94

Vote for 1		
Yes . . . . .	80	31.75
No. . . . .	172	68.25
Over Votes . . . . .	0	
Under Votes . . . . .	21	

## State Measure 95

Vote for 1		
Yes . . . . .	152	63.33
No. . . . .	88	36.67
Over Votes . . . . .	1	
Under Votes . . . . .	32	

## State Measure 96

Vote for 1		
Yes . . . . .	207	81.50
No. . . . .	47	18.50
Over Votes . . . . .	0	
Under Votes . . . . .	19	

## State Measure 97

Vote for 1		
Yes . . . . .	46	17.29
No. . . . .	220	82.71
Over Votes . . . . .	0	
Under Votes . . . . .	7	

## State Measure 98

Vote for 1		
Yes . . . . .	126	51.43
No. . . . .	119	48.57
Over Votes . . . . .	0	
Under Votes . . . . .	28	

## PRECINCT REPORT

Wasco County, Oregon  
General Election  
November 8, 2016

(Final Results)

Run Date:11/23/16 02:39 PM

0008 08

VOTES PERCENT

## State Measure 99

## Vote for 1

Yes . . . . .	140	55.12
No. . . . .	114	44.88
Over Votes . . . . .	0	
Under Votes . . . . .	19	

## State Measure 100

## Vote for 1

Yes . . . . .	133	51.75
No. . . . .	124	48.25
Over Votes . . . . .	0	
Under Votes . . . . .	16	

## PRECINCT REPORT

Wasco County, Oregon  
General Election  
November 8, 2016

(Final Results)

Run Date:11/23/16 02:39 PM

0009 09

	VOTES	PERCENT
REGISTERED VOTERS - TOTAL . . . . .	731	
BALLOTS CAST - TOTAL . . . . .	570	
VOTER TURNOUT - TOTAL . . . . .		77.98

## US President and Vice President

	VOTES	PERCENT
Vote for 1		
Donald J Trump/Mike Pence (REP) . . . . .	333	58.73
Hillary Clinton/Tim Kaine (DEM) . . . . .	196	34.57
Jill Stein/Ajamu Baraka (PCG) . . . . .	7	1.23
Gary Johnson/Bill Weld (LBT) . . . . .	15	2.65
WRITE-IN . . . . .	16	2.82
Over Votes . . . . .	0	
Under Votes . . . . .	3	

## US Senator FEDERAL

	VOTES	PERCENT
Vote for 1		
Steven C Reynolds (IND) . . . . .	19	3.44
Ron Wyden (DEM) . . . . .	295	53.35
Mark Callahan (REP) . . . . .	220	39.78
Eric Navickas (PCG) . . . . .	3	.54
Jim Lindsay (LBT) . . . . .	1	.18
Shanti S Lewallen (WFP) . . . . .	14	2.53
WRITE-IN . . . . .	1	.18
Over Votes . . . . .	1	
Under Votes . . . . .	16	

## US Representative, 2nd District

	VOTES	PERCENT
Vote for 1		
Greg Walden (REP) . . . . .	395	72.88
James (Jim) Crary (DEM) . . . . .	147	27.12
WRITE-IN . . . . .	0	
Over Votes . . . . .	1	
Under Votes . . . . .	27	

## Governor

	VOTES	PERCENT
Vote for 1		
James Foster (LBT) . . . . .	6	1.08
Kate Brown (DEM) . . . . .	222	40.14
Cliff Thomason (IND) . . . . .	9	1.63
Aaron Donald Auer (CON) . . . . .	22	3.98
Bud Pierce (REP) . . . . .	293	52.98
WRITE-IN . . . . .	1	.18
Over Votes . . . . .	0	
Under Votes . . . . .	17	

## Secretary of State

	VOTES	PERCENT
Vote for 1		
Sharon L Durbin (LBT) . . . . .	19	3.56
Dennis Richardson (REP) . . . . .	321	60.11
Paul Damian Wells (IND) . . . . .	20	3.75
Brad Avakian (DEM) . . . . .	168	31.46
Alan Zundel (PCG) . . . . .	1	.19
Michael Marsh (CON) . . . . .	5	.94
WRITE-IN . . . . .	0	
Over Votes . . . . .	1	
Under Votes . . . . .	35	

## State Treasurer

	VOTES	PERCENT
Vote for 1		
Chris Henry (PRO) . . . . .	12	2.30
Tobias Read (DEM) . . . . .	186	35.63
Jeff Gudman (REP) . . . . .	271	51.92
Chris Telfer (IND) . . . . .	53	10.15
WRITE-IN . . . . .	0	
Over Votes . . . . .	0	
Under Votes . . . . .	48	

## Attorney General

	VOTES	PERCENT
Vote for 1		
Lars D H Hedbor (LBT) . . . . .	10	1.93
Ellen Rosenblum (DEM) . . . . .	228	43.93
Daniel Zene Crowe (REP) . . . . .	280	53.95
WRITE-IN . . . . .	1	.19
Over Votes . . . . .	0	
Under Votes . . . . .	51	

## State Senator, 30th District

	VOTES	PERCENT
Vote for 1		
Ted Ferrioli (REP) . . . . .	336	65.12
W Mark Stringer (DEM) . . . . .	180	34.88
WRITE-IN . . . . .	0	
Over Votes . . . . .	0	
Under Votes . . . . .	54	

## State Representative, 59th District

	VOTES	PERCENT
Vote for 1		
John E Huffman (REP) . . . . .	347	68.44
Tyler J Gabriel (DEM) . . . . .	160	31.56
WRITE-IN . . . . .	0	
Over Votes . . . . .	0	
Under Votes . . . . .	63	

## Judge of the Supreme Court, Position 6

	VOTES	PERCENT
Vote for 1		
Lynn R Nakamoto . . . . .	318	98.76
WRITE-IN . . . . .	4	1.24
Over Votes . . . . .	0	
Under Votes . . . . .	248	



## PRECINCT REPORT

Wasco County, Oregon  
General Election  
November 8, 2016

(Final Results)

Run Date:11/23/16 02:39 PM

0009 09

	VOTES	PERCENT
Judge of the Court of Appeals, Pos. 5		
Vote for 1		
Scott Shorr. . . . .	301	99.34
WRITE-IN. . . . .	2	.66
Over Votes . . . . .	2	
Under Votes . . . . .	265	

Judge of the Court of Appeals, Pos. 8		
Vote for 1		
Roger J DeHoog. . . . .	273	99.27
WRITE-IN. . . . .	2	.73
Over Votes . . . . .	0	
Under Votes . . . . .	295	

Sheriff		
Vote for 1		
Lane Magill. . . . .	403	98.53
WRITE-IN. . . . .	6	1.47
Over Votes . . . . .	0	
Under Votes . . . . .	161	

Clerk		
Vote for 1		
Lisa C Gambee . . . . .	338	100.00
WRITE-IN. . . . .	0	
Over Votes . . . . .	0	
Under Votes . . . . .	232	

Treasurer		
Vote for 1		
Elijah Preston. . . . .	299	99.67
WRITE-IN. . . . .	1	.33
Over Votes . . . . .	1	
Under Votes . . . . .	269	

Director At Large #1 SOIL & WATER CONSERVATION DISTRICT		
Vote for 1		
William E Hammel . . . . .	297	99.33
WRITE-IN. . . . .	2	.67
Over Votes . . . . .	0	
Under Votes . . . . .	271	

Director Zone #1 SOIL & WATER CONSERVATION DISTRICT		
Vote for 1		
Ken Bailey . . . . .	290	99.32
WRITE-IN. . . . .	2	.68
Over Votes . . . . .	0	
Under Votes . . . . .	278	

Director Zone #3 SOIL & WATER CONSERVATION DISTRICT		
Vote for 1		
Charlie Ernst . . . . .	283	99.65
WRITE-IN. . . . .	1	.35
Over Votes . . . . .	0	
Under Votes . . . . .	286	

Director Zone #5 SOIL & WATER CONSERVATION DISTRICT		
Vote for 1		
Robert Krein . . . . .	292	99.32
WRITE-IN. . . . .	2	.68
Over Votes . . . . .	0	
Under Votes . . . . .	276	

Director SOUTH WASCO PARK & RECREATION		
Vote for 5		
Joe E Holub. . . . .	288	20.47
Bill Brackman . . . . .	258	18.34
Frank Veenker . . . . .	267	18.98
Brian Manning . . . . .	275	19.55
Valerie L Manning. . . . .	285	20.26
WRITE-IN. . . . .	34	2.42
Over Votes . . . . .	10	
Under Votes . . . . .	1433	

State Measure 94		
Vote for 1		
Yes . . . . .	142	26.59
No. . . . .	392	73.41
Over Votes . . . . .	0	
Under Votes . . . . .	36	

State Measure 95		
Vote for 1		
Yes . . . . .	320	62.14
No. . . . .	195	37.86
Over Votes . . . . .	0	
Under Votes . . . . .	55	

State Measure 96		
Vote for 1		
Yes . . . . .	461	84.90
No. . . . .	82	15.10
Over Votes . . . . .	1	
Under Votes . . . . .	26	

State Measure 97		
Vote for 1		
Yes . . . . .	127	22.80
No. . . . .	430	77.20
Over Votes . . . . .	0	
Under Votes . . . . .	13	

## PRECINCT REPORT

Wasco County, Oregon  
General Election  
November 8, 2016

(Final Results)

Run Date:11/23/16 02:39 PM

0009 09

VOTES PERCENT

## State Measure 98

Vote for 1

Yes . . . . .	310	57.62
No. . . . .	228	42.38
Over Votes . . . . .	0	
Under Votes . . . . .	32	

## State Measure 99

Vote for 1

Yes . . . . .	340	62.96
No. . . . .	200	37.04
Over Votes . . . . .	0	
Under Votes . . . . .	30	

## State Measure 100

Vote for 1

Yes . . . . .	270	51.14
No. . . . .	258	48.86
Over Votes . . . . .	1	
Under Votes . . . . .	41	

## PRECINCT REPORT

Wasco County, Oregon  
General Election  
November 8, 2016

(Final Results)

Run Date:11/23/16 02:39 PM

0010 10

	VOTES	PERCENT
REGISTERED VOTERS - TOTAL . . . . .	862	
BALLOTS CAST - TOTAL . . . . .	633	
VOTER TURNOUT - TOTAL . . . . .		73.43

## US President and Vice President

## Vote for 1

Donald J Trump/Mike Pence (REP) . . . . .	295	47.73
Hillary Clinton/Tim Kaine (DEM) . . . . .	254	41.10
Jill Stein/Ajamu Baraka (PCG) . . . . .	15	2.43
Gary Johnson/Bill Weld (LBT) . . . . .	25	4.05
WRITE-IN . . . . .	29	4.69
Over Votes . . . . .	0	
Under Votes . . . . .	15	

## US Senator FEDERAL

## Vote for 1

Steven C Reynolds (IND) . . . . .	21	3.41
Ron Wyden (DEM) . . . . .	364	59.19
Mark Callahan (REP) . . . . .	199	32.36
Eric Navickas (PCG) . . . . .	9	1.46
Jim Lindsay (LBT) . . . . .	3	.49
Shanti S Lewallen (WFP) . . . . .	19	3.09
WRITE-IN . . . . .	0	
Over Votes . . . . .	0	
Under Votes . . . . .	18	

## US Representative, 2nd District

## Vote for 1

Greg Walden (REP) . . . . .	452	73.86
James (Jim) Crary (DEM) . . . . .	159	25.98
WRITE-IN . . . . .	1	.16
Over Votes . . . . .	0	
Under Votes . . . . .	21	

## Governor

## Vote for 1

James Foster (LBT) . . . . .	11	1.79
Kate Brown (DEM) . . . . .	282	45.85
Cliff Thomason (IND) . . . . .	14	2.28
Aaron Donald Auer (CON) . . . . .	5	.81
Bud Pierce (REP) . . . . .	303	49.27
WRITE-IN . . . . .	0	
Over Votes . . . . .	0	
Under Votes . . . . .	18	

## Secretary of State

## Vote for 1

Sharon L Durbin (LBT) . . . . .	15	2.59
Dennis Richardson (REP) . . . . .	290	50.09
Paul Damian Wells (IND) . . . . .	29	5.01
Brad Avakian (DEM) . . . . .	222	38.34
Alan Zundel (PCG) . . . . .	16	2.76
Michael Marsh (CON) . . . . .	7	1.21
WRITE-IN . . . . .	0	
Over Votes . . . . .	1	
Under Votes . . . . .	53	

## State Treasurer

## Vote for 1

Chris Henry (PRO) . . . . .	30	5.19
Tobias Read (DEM) . . . . .	225	38.93
Jeff Gudman (REP) . . . . .	256	44.29
Chris Telfer (IND) . . . . .	66	11.42
WRITE-IN . . . . .	1	.17
Over Votes . . . . .	0	
Under Votes . . . . .	55	

## Attorney General

## Vote for 1

Lars D H Hedbor (LBT) . . . . .	14	2.40
Ellen Rosenblum (DEM) . . . . .	304	52.14
Daniel Zene Crowe (REP) . . . . .	265	45.45
WRITE-IN . . . . .	0	
Over Votes . . . . .	0	
Under Votes . . . . .	50	

## State Senator, 30th District

## Vote for 1

Ted Ferrioli (REP) . . . . .	340	59.23
W Mark Stringer (DEM) . . . . .	233	40.59
WRITE-IN . . . . .	1	.17
Over Votes . . . . .	0	
Under Votes . . . . .	59	

## State Representative, 59th District

## Vote for 1

John E Huffman (REP) . . . . .	357	64.21
Tyler J Gabriel (DEM) . . . . .	198	35.61
WRITE-IN . . . . .	1	.18
Over Votes . . . . .	0	
Under Votes . . . . .	77	

## Judge of the Supreme Court, Position 6

## Vote for 1

Lynn R Nakamoto . . . . .	376	97.66
WRITE-IN . . . . .	9	2.34
Over Votes . . . . .	0	
Under Votes . . . . .	248	

## PRECINCT REPORT

Wasco County, Oregon  
General Election  
November 8, 2016

(Final Results)

Run Date:11/23/16 02:39 PM

0010 10

	VOTES	PERCENT
Judge of the Court of Appeals, Pos. 5		
Vote for 1		
Scott Shorr. . . . .	359	98.63
WRITE-IN. . . . .	5	1.37
Over Votes . . . . .	0	
Under Votes . . . . .	269	

Judge of the Court of Appeals, Pos. 8		
Vote for 1		
Roger J DeHoog. . . . .	329	98.50
WRITE-IN. . . . .	5	1.50
Over Votes . . . . .	0	
Under Votes . . . . .	299	

Sheriff		
Vote for 1		
Lane Magill. . . . .	446	97.81
WRITE-IN. . . . .	10	2.19
Over Votes . . . . .	0	
Under Votes . . . . .	177	

Clerk		
Vote for 1		
Lisa C Gambee . . . . .	377	98.69
WRITE-IN. . . . .	5	1.31
Over Votes . . . . .	0	
Under Votes . . . . .	251	

Treasurer		
Vote for 1		
Elijah Preston. . . . .	365	98.92
WRITE-IN. . . . .	4	1.08
Over Votes . . . . .	0	
Under Votes . . . . .	264	

Director At Large #1 SOIL & WATER CONSERVATION DISTRICT		
Vote for 1		
William E Hammel . . . . .	375	98.68
WRITE-IN. . . . .	5	1.32
Over Votes . . . . .	0	
Under Votes . . . . .	253	

Director Zone #1 SOIL & WATER CONSERVATION DISTRICT		
Vote for 1		
Ken Bailey . . . . .	360	98.36
WRITE-IN. . . . .	6	1.64
Over Votes . . . . .	0	
Under Votes . . . . .	267	

Director Zone #3 SOIL & WATER CONSERVATION DISTRICT		
Vote for 1		
Charlie Ernst . . . . .	354	98.33
WRITE-IN. . . . .	6	1.67
Over Votes . . . . .	0	
Under Votes . . . . .	273	

Director Zone #5 SOIL & WATER CONSERVATION DISTRICT		
Vote for 1		
Robert Krein . . . . .	385	97.72
WRITE-IN. . . . .	9	2.28
Over Votes . . . . .	0	
Under Votes . . . . .	239	

Mayor CITY OF MAUPIN		
Vote for 1		
Kathie Richey . . . . .	84	30.00
Lynn Ewing . . . . .	191	68.21
WRITE-IN. . . . .	5	1.79
Over Votes . . . . .	0	
Under Votes . . . . .	9	

Councilor CITY OF MAUPIN		
Vote for 3		
Karen DuPuis . . . . .	109	13.66
Jon Helquist . . . . .	125	15.66
Dennis Ross. . . . .	118	14.79
Mike Foreaker . . . . .	118	14.79
Thomas Lee Troutman . . . . .	142	17.79
Shirley Tolentino. . . . .	55	6.89
Suzanne Knapp . . . . .	122	15.29
WRITE-IN. . . . .	9	1.13
Over Votes . . . . .	3	
Under Votes . . . . .	66	

Director SOUTH WASCO PARK & RECREATION		
Vote for 5		
Joe E Holub. . . . .	232	20.07
Bill Brackman . . . . .	230	19.90
Frank Veenker . . . . .	228	19.72
Brian Manning . . . . .	231	19.98
Valerie L Manning. . . . .	229	19.81
WRITE-IN. . . . .	6	.52
Over Votes . . . . .	0	
Under Votes . . . . .	1249	

State Measure 94		
Vote for 1		
Yes . . . . .	175	29.76
No. . . . .	413	70.24
Over Votes . . . . .	0	
Under Votes . . . . .	45	

## PRECINCT REPORT

Wasco County, Oregon  
General Election  
November 8, 2016

(Final Results)

Run Date:11/23/16 02:39 PM

0010 10

VOTES PERCENT

VOTES PERCENT

## State Measure 95

## Vote for 1

Yes . . . . .	389	67.18
No. . . . .	190	32.82
Over Votes . . . . .	0	
Under Votes . . . . .	54	

## 33-87 City of Maupin

## Vote for 1

Yes . . . . .	164	57.54
No. . . . .	121	42.46
Over Votes . . . . .	1	
Under Votes . . . . .	3	

## State Measure 96

## Vote for 1

Yes . . . . .	505	83.47
No. . . . .	100	16.53
Over Votes . . . . .	0	
Under Votes . . . . .	28	

## State Measure 97

## Vote for 1

Yes . . . . .	216	34.73
No. . . . .	406	65.27
Over Votes . . . . .	0	
Under Votes . . . . .	11	

## State Measure 98

## Vote for 1

Yes . . . . .	382	63.14
No. . . . .	223	36.86
Over Votes . . . . .	0	
Under Votes . . . . .	28	

## State Measure 99

## Vote for 1

Yes . . . . .	406	67.44
No. . . . .	196	32.56
Over Votes . . . . .	1	
Under Votes . . . . .	30	

## State Measure 100

## Vote for 1

Yes . . . . .	331	56.39
No. . . . .	256	43.61
Over Votes . . . . .	1	
Under Votes . . . . .	45	

## 33-86 City of Maupin

## Vote for 1

Yes . . . . .	147	51.58
No. . . . .	138	48.42
Over Votes . . . . .	1	
Under Votes . . . . .	3	

## PRECINCT REPORT

Wasco County, Oregon  
General Election  
November 8, 2016

(Final Results)

Run Date:11/23/16 02:39 PM

0011 11

	VOTES	PERCENT
REGISTERED VOTERS - TOTAL . . . . .	358	
BALLOTS CAST - TOTAL . . . . .	311	
VOTER TURNOUT - TOTAL . . . . .		86.87

## US President and Vice President

	VOTES	PERCENT
Vote for 1		
Donald J Trump/Mike Pence (REP) . . . . .	178	58.17
Hillary Clinton/Tim Kaine (DEM) . . . . .	105	34.31
Jill Stein/Ajamu Baraka (PCG) . . . . .	2	.65
Gary Johnson/Bill Weld (LBT) . . . . .	15	4.90
WRITE-IN . . . . .	6	1.96
Over Votes . . . . .	0	
Under Votes . . . . .	5	

## US Senator FEDERAL

	VOTES	PERCENT
Vote for 1		
Steven C Reynolds (IND) . . . . .	9	2.99
Ron Wyden (DEM) . . . . .	153	50.83
Mark Callahan (REP) . . . . .	130	43.19
Eric Navickas (PCG) . . . . .	2	.66
Jim Lindsay (LBT) . . . . .	2	.66
Shanti S Lewallen (WFP) . . . . .	5	1.66
WRITE-IN . . . . .	0	
Over Votes . . . . .	0	
Under Votes . . . . .	10	

## US Representative, 2nd District

	VOTES	PERCENT
Vote for 1		
Greg Walden (REP) . . . . .	227	76.17
James (Jim) Crary (DEM) . . . . .	70	23.49
WRITE-IN . . . . .	1	.34
Over Votes . . . . .	0	
Under Votes . . . . .	13	

## Governor

	VOTES	PERCENT
Vote for 1		
James Foster (LBT) . . . . .	5	1.68
Kate Brown (DEM) . . . . .	106	35.57
Cliff Thomason (IND) . . . . .	3	1.01
Aaron Donald Auer (CON) . . . . .	5	1.68
Bud Pierce (REP) . . . . .	179	60.07
WRITE-IN . . . . .	0	
Over Votes . . . . .	0	
Under Votes . . . . .	13	

## Secretary of State

	VOTES	PERCENT
Vote for 1		
Sharon L Durbin (LBT) . . . . .	8	2.79
Dennis Richardson (REP) . . . . .	193	67.25
Paul Damian Wells (IND) . . . . .	10	3.48
Brad Avakian (DEM) . . . . .	72	25.09
Alan Zundel (PCG) . . . . .	2	.70
Michael Marsh (CON) . . . . .	1	.35
WRITE-IN . . . . .	1	.35
Over Votes . . . . .	1	
Under Votes . . . . .	23	

## State Treasurer

	VOTES	PERCENT
Vote for 1		
Chris Henry (PRO) . . . . .	9	3.25
Tobias Read (DEM) . . . . .	85	30.69
Jeff Gudman (REP) . . . . .	155	55.96
Chris Telfer (IND) . . . . .	28	10.11
WRITE-IN . . . . .	0	
Over Votes . . . . .	0	
Under Votes . . . . .	34	

## Attorney General

	VOTES	PERCENT
Vote for 1		
Lars D H Hedbor (LBT) . . . . .	6	2.14
Ellen Rosenblum (DEM) . . . . .	105	37.50
Daniel Zene Crowe (REP) . . . . .	169	60.36
WRITE-IN . . . . .	0	
Over Votes . . . . .	0	
Under Votes . . . . .	31	

## State Senator, 29th District

	VOTES	PERCENT
Vote for 1		
Barbara E Dickerson (IND) . . . . .	44	17.81
Bill Hansell (REP) . . . . .	202	81.78
WRITE-IN . . . . .	1	.40
Over Votes . . . . .	0	
Under Votes . . . . .	64	

## State Representative, 57th District

	VOTES	PERCENT
Vote for 1		
Greg Smith (REP) . . . . .	210	99.53
WRITE-IN . . . . .	1	.47
Over Votes . . . . .	0	
Under Votes . . . . .	100	

## Judge of the Supreme Court, Position 6

	VOTES	PERCENT
Vote for 1		
Lynn R Nakamoto . . . . .	182	99.45
WRITE-IN . . . . .	1	.55
Over Votes . . . . .	0	
Under Votes . . . . .	128	

## PRECINCT REPORT

Wasco County, Oregon  
General Election  
November 8, 2016

(Final Results)

Run Date:11/23/16 02:39 PM

0011 11

	VOTES	PERCENT
Judge of the Court of Appeals, Pos. 5		
Vote for 1		
Scott Shorr . . . . .	175	98.31
WRITE-IN. . . . .	3	1.69
Over Votes . . . . .	0	
Under Votes . . . . .	133	

Judge of the Court of Appeals, Pos. 8		
Vote for 1		
Roger J DeHoog. . . . .	161	99.38
WRITE-IN. . . . .	1	.62
Over Votes . . . . .	0	
Under Votes . . . . .	149	

Sheriff		
Vote for 1		
Lane Magill. . . . .	225	98.68
WRITE-IN. . . . .	3	1.32
Over Votes . . . . .	0	
Under Votes . . . . .	83	

Clerk		
Vote for 1		
Lisa C Gambee . . . . .	188	100.00
WRITE-IN. . . . .	0	
Over Votes . . . . .	0	
Under Votes . . . . .	123	

Treasurer		
Vote for 1		
Elijah Preston. . . . .	185	99.46
WRITE-IN. . . . .	1	.54
Over Votes . . . . .	0	
Under Votes . . . . .	125	

Director At Large #1 SOIL & WATER CONSERVATION DISTRICT		
Vote for 1		
William E Hammel . . . . .	188	100.00
WRITE-IN. . . . .	0	
Over Votes . . . . .	0	
Under Votes . . . . .	123	

Director Zone #1 SOIL & WATER CONSERVATION DISTRICT		
Vote for 1		
Ken Bailey . . . . .	193	100.00
WRITE-IN. . . . .	0	
Over Votes . . . . .	0	
Under Votes . . . . .	118	

Director Zone #3 SOIL & WATER CONSERVATION DISTRICT		
Vote for 1		
Charlie Ernst . . . . .	173	100.00
WRITE-IN. . . . .	0	
Over Votes . . . . .	0	
Under Votes . . . . .	138	

Director Zone #5 SOIL & WATER CONSERVATION DISTRICT		
Vote for 1		
Robert Krein . . . . .	175	100.00
WRITE-IN. . . . .	0	
Over Votes . . . . .	1	
Under Votes . . . . .	135	

Director, Subdivision #1 N W CO PUD SUBDIVISION #1		
Vote for 1		
Roger Howe . . . . .	5	100.00
Scott Mengis . . . . .	0	
WRITE-IN. . . . .	0	
Over Votes . . . . .	0	
Under Votes . . . . .	2	

Director, Subdivision #2 N W CO PUD SUBDIVISION #2		
Vote for 1		
Dan Williams . . . . .	49	100.00
WRITE-IN. . . . .	0	
Over Votes . . . . .	0	
Under Votes . . . . .	30	

State Measure 94		
Vote for 1		
Yes . . . . .	65	22.97
No. . . . .	218	77.03
Over Votes . . . . .	2	
Under Votes . . . . .	26	

State Measure 95		
Vote for 1		
Yes . . . . .	177	66.29
No. . . . .	90	33.71
Over Votes . . . . .	0	
Under Votes . . . . .	44	

State Measure 96		
Vote for 1		
Yes . . . . .	231	79.66
No. . . . .	59	20.34
Over Votes . . . . .	0	
Under Votes . . . . .	21	

## PRECINCT REPORT

Wasco County, Oregon  
General Election  
November 8, 2016

(Final Results)

Run Date:11/23/16 02:39 PM

0011 11

VOTES PERCENT

## State Measure 97

Vote for 1

Yes . . . . .	78	25.57
No. . . . .	227	74.43
Over Votes . . . . .	1	
Under Votes . . . . .	5	

## State Measure 98

Vote for 1

Yes . . . . .	182	63.86
No. . . . .	103	36.14
Over Votes . . . . .	0	
Under Votes . . . . .	26	

## State Measure 99

Vote for 1

Yes . . . . .	177	60.62
No. . . . .	115	39.38
Over Votes . . . . .	1	
Under Votes . . . . .	18	

## State Measure 100

Vote for 1

Yes . . . . .	146	51.96
No. . . . .	135	48.04
Over Votes . . . . .	0	
Under Votes . . . . .	30	

## 33-88 Mid Columbia Fire and Rescue

Vote for 1

Yes . . . . .	145	50.00
No. . . . .	145	50.00
Over Votes . . . . .	0	
Under Votes . . . . .	21	



## PRECINCT REPORT

Wasco County, Oregon  
General Election  
November 8, 2016

(Final Results)

Run Date:11/23/16 02:39 PM

0012 12

	VOTES	PERCENT
REGISTERED VOTERS - TOTAL . . . . .	790	
BALLOTS CAST - TOTAL . . . . .	641	
VOTER TURNOUT - TOTAL . . . . .		81.14

## US President and Vice President

## Vote for 1

Donald J Trump/Mike Pence (REP) . . . . .	400	63.39
Hillary Clinton/Tim Kaine (DEM) . . . . .	177	28.05
Jill Stein/Ajamu Baraka (PCG) . . . . .	11	1.74
Gary Johnson/Bill Weld (LBT) . . . . .	28	4.44
WRITE-IN. . . . .	15	2.38
Over Votes . . . . .	0	
Under Votes . . . . .	10	

## US Senator FEDERAL

## Vote for 1

Steven C Reynolds (IND) . . . . .	22	3.58
Ron Wyden (DEM) . . . . .	291	47.32
Mark Callahan (REP) . . . . .	268	43.58
Eric Navickas (PCG) . . . . .	8	1.30
Jim Lindsay (LBT) . . . . .	7	1.14
Shanti S Lewallen (WFP) . . . . .	18	2.93
WRITE-IN. . . . .	1	.16
Over Votes . . . . .	0	
Under Votes . . . . .	26	

## US Representative, 2nd District

## Vote for 1

Greg Walden (REP) . . . . .	505	82.11
James (Jim) Crary (DEM) . . . . .	105	17.07
WRITE-IN. . . . .	5	.81
Over Votes . . . . .	1	
Under Votes . . . . .	25	

## Governor

## Vote for 1

James Foster (LBT) . . . . .	11	1.77
Kate Brown (DEM) . . . . .	190	30.60
Cliff Thomason (IND) . . . . .	19	3.06
Aaron Donald Auer (CON) . . . . .	3	.48
Bud Pierce (REP) . . . . .	397	63.93
WRITE-IN. . . . .	1	.16
Over Votes . . . . .	0	
Under Votes . . . . .	20	

## Secretary of State

## Vote for 1

Sharon L Durbin (LBT) . . . . .	17	2.81
Dennis Richardson (REP) . . . . .	408	67.33
Paul Damian Wells (IND) . . . . .	26	4.29
Brad Avakian (DEM) . . . . .	131	21.62
Alan Zundel (PCG) . . . . .	12	1.98
Michael Marsh (CON) . . . . .	11	1.82
WRITE-IN. . . . .	1	.17
Over Votes . . . . .	0	
Under Votes . . . . .	35	

## State Treasurer

## Vote for 1

Chris Henry (PRO) . . . . .	23	3.98
Tobias Read (DEM) . . . . .	140	24.22
Jeff Gudman (REP) . . . . .	346	59.86
Chris Telfer (IND) . . . . .	68	11.76
WRITE-IN. . . . .	1	.17
Over Votes . . . . .	0	
Under Votes . . . . .	63	

## Attorney General

## Vote for 1

Lars D H Hedbor (LBT) . . . . .	21	3.58
Ellen Rosenblum (DEM) . . . . .	214	36.46
Daniel Zene Crowe (REP) . . . . .	351	59.80
WRITE-IN. . . . .	1	.17
Over Votes . . . . .	0	
Under Votes . . . . .	54	

## State Senator, 29th District

## Vote for 1

Barbara E Dickerson (IND) . . . . .	110	20.26
Bill Hansell (REP) . . . . .	429	79.01
WRITE-IN. . . . .	4	.74
Over Votes . . . . .	0	
Under Votes . . . . .	98	

## State Representative, 57th District

## Vote for 1

Greg Smith (REP) . . . . .	466	98.11
WRITE-IN. . . . .	9	1.89
Over Votes . . . . .	0	
Under Votes . . . . .	166	

## Judge of the Supreme Court, Position 6

## Vote for 1

Lynn R Nakamoto . . . . .	379	98.19
WRITE-IN. . . . .	7	1.81
Over Votes . . . . .	0	
Under Votes . . . . .	255	

## PRECINCT REPORT

Wasco County, Oregon  
General Election  
November 8, 2016

(Final Results)

Run Date:11/23/16 02:39 PM

0012 12

VOTES PERCENT

VOTES PERCENT

## Judge of the Court of Appeals, Pos. 5

## Vote for 1

Scott Shorr . . . . .	357	98.89
WRITE-IN. . . . .	4	1.11
Over Votes . . . . .	0	
Under Votes . . . . .	280	

## Judge of the Court of Appeals, Pos. 8

## Vote for 1

Roger J DeHoog. . . . .	340	98.84
WRITE-IN. . . . .	4	1.16
Over Votes . . . . .	0	
Under Votes . . . . .	297	

## Sheriff

## Vote for 1

Lane Magill. . . . .	479	97.76
WRITE-IN. . . . .	11	2.24
Over Votes . . . . .	0	
Under Votes . . . . .	151	

## Clerk

## Vote for 1

Lisa C Gambee . . . . .	385	98.72
WRITE-IN. . . . .	5	1.28
Over Votes . . . . .	0	
Under Votes . . . . .	251	

## Treasurer

## Vote for 1

Elijah Preston. . . . .	367	98.39
WRITE-IN. . . . .	6	1.61
Over Votes . . . . .	0	
Under Votes . . . . .	268	

## Director At Large #1 SOIL &amp; WATER CONSERVATION DISTRICT

## Vote for 1

William E Hammel . . . . .	446	99.33
WRITE-IN. . . . .	3	.67
Over Votes . . . . .	0	
Under Votes . . . . .	192	

## Director Zone #1 SOIL &amp; WATER CONSERVATION DISTRICT

## Vote for 1

Ken Bailey . . . . .	412	99.28
WRITE-IN. . . . .	3	.72
Over Votes . . . . .	0	
Under Votes . . . . .	226	

## Director Zone #3 SOIL &amp; WATER CONSERVATION DISTRICT

## Vote for 1

Charlie Ernst . . . . .	388	98.48
WRITE-IN. . . . .	6	1.52
Over Votes . . . . .	0	
Under Votes . . . . .	247	

## Director Zone #5 SOIL &amp; WATER CONSERVATION DISTRICT

## Vote for 1

Robert Krein . . . . .	386	99.23
WRITE-IN. . . . .	3	.77
Over Votes . . . . .	0	
Under Votes . . . . .	252	

## Mayor CITY OF DUFUR

## Vote for 1

Merle Keys . . . . .	175	60.14
WRITE-IN. . . . .	116	39.86
Over Votes . . . . .	1	
Under Votes . . . . .	70	

## Councilor CITY OF DUFUR

## Vote for 3

Richard C Lyon. . . . .	229	56.27
WRITE-IN. . . . .	178	43.73
Over Votes . . . . .	18	
Under Votes . . . . .	661	

## State Measure 94

## Vote for 1

Yes . . . . .	160	26.71
No. . . . .	439	73.29
Over Votes . . . . .	3	
Under Votes . . . . .	39	

## State Measure 95

## Vote for 1

Yes . . . . .	363	64.13
No. . . . .	203	35.87
Over Votes . . . . .	0	
Under Votes . . . . .	75	

## State Measure 96

## Vote for 1

Yes . . . . .	517	84.89
No. . . . .	92	15.11
Over Votes . . . . .	0	
Under Votes . . . . .	32	

## PRECINCT REPORT

Wasco County, Oregon  
General Election  
November 8, 2016

(Final Results)

Run Date:11/23/16 02:39 PM

0012 12

VOTES PERCENT

## State Measure 97

Vote for 1

Yes . . . . .	129	20.71
No. . . . .	494	79.29
Over Votes . . . . .	0	
Under Votes . . . . .	18	

## State Measure 98

Vote for 1

Yes . . . . .	332	56.37
No. . . . .	257	43.63
Over Votes . . . . .	0	
Under Votes . . . . .	52	

## State Measure 99

Vote for 1

Yes . . . . .	338	55.68
No. . . . .	269	44.32
Over Votes . . . . .	0	
Under Votes . . . . .	34	

## State Measure 100

Vote for 1

Yes . . . . .	305	51.00
No. . . . .	293	49.00
Over Votes . . . . .	0	
Under Votes . . . . .	43	

## 33-88 Mid Columbia Fire and Rescue

Vote for 1

Yes . . . . .	34	38.64
No. . . . .	54	61.36
Over Votes . . . . .	0	
Under Votes . . . . .	4	

## PRECINCT REPORT

Wasco County, Oregon  
General Election  
November 8, 2016

(Final Results)

Run Date:11/23/16 02:39 PM

0013 13

	VOTES	PERCENT
REGISTERED VOTERS - TOTAL . . . . .	166	
BALLOTS CAST - TOTAL . . . . .	127	
VOTER TURNOUT - TOTAL . . . . .		76.51

## US President and Vice President

	VOTES	PERCENT
Vote for 1		
Donald J Trump/Mike Pence (REP) . . . . .	72	59.50
Hillary Clinton/Tim Kaine (DEM) . . . . .	41	33.88
Jill Stein/Ajamu Baraka (PCG) . . . . .	2	1.65
Gary Johnson/Bill Weld (LBT) . . . . .	4	3.31
WRITE-IN . . . . .	2	1.65
Over Votes . . . . .	0	
Under Votes . . . . .	6	

## US Senator FEDERAL

	VOTES	PERCENT
Vote for 1		
Steven C Reynolds (IND) . . . . .	11	8.94
Ron Wyden (DEM) . . . . .	67	54.47
Mark Callahan (REP) . . . . .	37	30.08
Eric Navickas (PCG) . . . . .	1	.81
Jim Lindsay (LBT) . . . . .	0	
Shanti S Lewallen (WFP) . . . . .	7	5.69
WRITE-IN . . . . .	0	
Over Votes . . . . .	0	
Under Votes . . . . .	4	

## US Representative, 2nd District

	VOTES	PERCENT
Vote for 1		
Greg Walden (REP) . . . . .	80	66.12
James (Jim) Crary (DEM) . . . . .	41	33.88
WRITE-IN . . . . .	0	
Over Votes . . . . .	0	
Under Votes . . . . .	6	

## Governor

	VOTES	PERCENT
Vote for 1		
James Foster (LBT) . . . . .	2	1.64
Kate Brown (DEM) . . . . .	49	40.16
Cliff Thomason (IND) . . . . .	7	5.74
Aaron Donald Auer (CON) . . . . .	2	1.64
Bud Pierce (REP) . . . . .	62	50.82
WRITE-IN . . . . .	0	
Over Votes . . . . .	0	
Under Votes . . . . .	5	

## Secretary of State

	VOTES	PERCENT
Vote for 1		
Sharon L Durbin (LBT) . . . . .	3	2.50
Dennis Richardson (REP) . . . . .	63	52.50
Paul Damian Wells (IND) . . . . .	9	7.50
Brad Avakian (DEM) . . . . .	41	34.17
Alan Zundel (PCG) . . . . .	1	.83
Michael Marsh (CON) . . . . .	2	1.67
WRITE-IN . . . . .	1	.83
Over Votes . . . . .	0	
Under Votes . . . . .	7	

## State Treasurer

	VOTES	PERCENT
Vote for 1		
Chris Henry (PRO) . . . . .	5	4.39
Tobias Read (DEM) . . . . .	39	34.21
Jeff Gudman (REP) . . . . .	56	49.12
Chris Telfer (IND) . . . . .	14	12.28
WRITE-IN . . . . .	0	
Over Votes . . . . .	0	
Under Votes . . . . .	13	

## Attorney General

	VOTES	PERCENT
Vote for 1		
Lars D H Hedbor (LBT) . . . . .	5	4.39
Ellen Rosenblum (DEM) . . . . .	52	45.61
Daniel Zene Crowe (REP) . . . . .	57	50.00
WRITE-IN . . . . .	0	
Over Votes . . . . .	0	
Under Votes . . . . .	13	

## State Senator, 29th District

	VOTES	PERCENT
Vote for 1		
Barbara E Dickerson (IND) . . . . .	43	43.00
Bill Hansell (REP) . . . . .	57	57.00
WRITE-IN . . . . .	0	
Over Votes . . . . .	0	
Under Votes . . . . .	27	

## State Representative, 57th District

	VOTES	PERCENT
Vote for 1		
Greg Smith (REP) . . . . .	88	100.00
WRITE-IN . . . . .	0	
Over Votes . . . . .	0	
Under Votes . . . . .	39	

## Judge of the Supreme Court, Position 6

	VOTES	PERCENT
Vote for 1		
Lynn R Nakamoto . . . . .	83	97.65
WRITE-IN . . . . .	2	2.35
Over Votes . . . . .	0	
Under Votes . . . . .	42	

## PRECINCT REPORT

Wasco County, Oregon  
General Election  
November 8, 2016

(Final Results)

Run Date:11/23/16 02:39 PM

0013 13

VOTES PERCENT

VOTES PERCENT

## Judge of the Court of Appeals, Pos. 5

## Vote for 1

Scott Shorr . . . . .	83	97.65
WRITE-IN. . . . .	2	2.35
Over Votes . . . . .	0	
Under Votes . . . . .	42	

## Judge of the Court of Appeals, Pos. 8

## Vote for 1

Roger J DeHoog. . . . .	74	97.37
WRITE-IN. . . . .	2	2.63
Over Votes . . . . .	0	
Under Votes . . . . .	51	

## Sheriff

## Vote for 1

Lane Magill. . . . .	96	96.00
WRITE-IN. . . . .	4	4.00
Over Votes . . . . .	0	
Under Votes . . . . .	27	

## Clerk

## Vote for 1

Lisa C Gambee . . . . .	83	97.65
WRITE-IN. . . . .	2	2.35
Over Votes . . . . .	0	
Under Votes . . . . .	42	

## Treasurer

## Vote for 1

Elijah Preston. . . . .	78	97.50
WRITE-IN. . . . .	2	2.50
Over Votes . . . . .	0	
Under Votes . . . . .	47	

## Director At Large #1 SOIL &amp; WATER CONSERVATION DISTRICT

## Vote for 1

William E Hammel . . . . .	82	98.80
WRITE-IN. . . . .	1	1.20
Over Votes . . . . .	0	
Under Votes . . . . .	44	

## Director Zone #1 SOIL &amp; WATER CONSERVATION DISTRICT

## Vote for 1

Ken Bailey . . . . .	79	98.75
WRITE-IN. . . . .	1	1.25
Over Votes . . . . .	0	
Under Votes . . . . .	47	

## Director Zone #3 SOIL &amp; WATER CONSERVATION DISTRICT

## Vote for 1

Charlie Ernst . . . . .	81	98.78
WRITE-IN. . . . .	1	1.22
Over Votes . . . . .	0	
Under Votes . . . . .	45	

## Director Zone #5 SOIL &amp; WATER CONSERVATION DISTRICT

## Vote for 1

Robert Krein . . . . .	77	95.06
WRITE-IN. . . . .	4	4.94
Over Votes . . . . .	0	
Under Votes . . . . .	46	

## Director SOUTH WASCO PARK &amp; RECREATION

## Vote for 5

Joe E Holub. . . . .	67	18.87
Bill Brackman . . . . .	66	18.59
Frank Veenker . . . . .	71	20.00
Brian Manning . . . . .	74	20.85
Valerie L Manning. . . . .	73	20.56
WRITE-IN. . . . .	4	1.13
Over Votes . . . . .	0	
Under Votes . . . . .	280	

## State Measure 94

## Vote for 1

Yes . . . . .	35	28.69
No. . . . .	87	71.31
Over Votes . . . . .	0	
Under Votes . . . . .	5	

## State Measure 95

## Vote for 1

Yes . . . . .	74	67.27
No. . . . .	36	32.73
Over Votes . . . . .	0	
Under Votes . . . . .	17	

## State Measure 96

## Vote for 1

Yes . . . . .	101	81.45
No. . . . .	23	18.55
Over Votes . . . . .	0	
Under Votes . . . . .	3	

## State Measure 97

## Vote for 1

Yes . . . . .	30	24.59
No. . . . .	92	75.41
Over Votes . . . . .	0	
Under Votes . . . . .	5	

## PRECINCT REPORT

Wasco County, Oregon  
General Election  
November 8, 2016

(Final Results)

Run Date:11/23/16 02:39 PM

0013 13

VOTES PERCENT

## State Measure 98

Vote for 1

Yes . . . . .	66	55.46
No. . . . .	53	44.54
Over Votes . . . . .	0	
Under Votes . . . . .	8	

## State Measure 99

Vote for 1

Yes . . . . .	87	73.73
No. . . . .	31	26.27
Over Votes . . . . .	0	
Under Votes . . . . .	9	

## State Measure 100

Vote for 1

Yes . . . . .	72	61.02
No. . . . .	46	38.98
Over Votes . . . . .	0	
Under Votes . . . . .	9	

## PRECINCT REPORT

Wasco County, Oregon  
General Election  
November 8, 2016

(Final Results)

Run Date:11/23/16 02:39 PM

0014 14

	VOTES	PERCENT
REGISTERED VOTERS - TOTAL . . . . .	214	
BALLOTS CAST - TOTAL . . . . .	177	
VOTER TURNOUT - TOTAL . . . . .		82.71

## US President and Vice President

	VOTES	PERCENT
Vote for 1		
Donald J Trump/Mike Pence (REP) . . . . .	123	71.51
Hillary Clinton/Tim Kaine (DEM) . . . . .	22	12.79
Jill Stein/Ajamu Baraka (PCG) . . . . .	3	1.74
Gary Johnson/Bill Weld (LBT) . . . . .	16	9.30
WRITE-IN . . . . .	8	4.65
Over Votes . . . . .	0	
Under Votes . . . . .	5	

## US Senator FEDERAL

	VOTES	PERCENT
Vote for 1		
Steven C Reynolds (IND) . . . . .	3	1.75
Ron Wyden (DEM) . . . . .	48	28.07
Mark Callahan (REP) . . . . .	102	59.65
Eric Navickas (PCG) . . . . .	3	1.75
Jim Lindsay (LBT) . . . . .	8	4.68
Shanti S Lewallen (WFP) . . . . .	7	4.09
WRITE-IN . . . . .	0	
Over Votes . . . . .	0	
Under Votes . . . . .	6	

## US Representative, 2nd District

	VOTES	PERCENT
Vote for 1		
Greg Walden (REP) . . . . .	149	88.17
James (Jim) Crary (DEM) . . . . .	17	10.06
WRITE-IN . . . . .	3	1.78
Over Votes . . . . .	0	
Under Votes . . . . .	8	

## Governor

	VOTES	PERCENT
Vote for 1		
James Foster (LBT) . . . . .	8	4.68
Kate Brown (DEM) . . . . .	33	19.30
Cliff Thomason (IND) . . . . .	5	2.92
Aaron Donald Auer (CON) . . . . .	2	1.17
Bud Pierce (REP) . . . . .	123	71.93
WRITE-IN . . . . .	0	
Over Votes . . . . .	0	
Under Votes . . . . .	6	

## Secretary of State

	VOTES	PERCENT
Vote for 1		
Sharon L Durbin (LBT) . . . . .	9	5.63
Dennis Richardson (REP) . . . . .	120	75.00
Paul Damian Wells (IND) . . . . .	4	2.50
Brad Avakian (DEM) . . . . .	21	13.13
Alan Zundel (PCG) . . . . .	5	3.13
Michael Marsh (CON) . . . . .	0	
WRITE-IN . . . . .	1	.63
Over Votes . . . . .	0	
Under Votes . . . . .	17	

## State Treasurer

	VOTES	PERCENT
Vote for 1		
Chris Henry (PRO) . . . . .	5	3.21
Tobias Read (DEM) . . . . .	16	10.26
Jeff Gudman (REP) . . . . .	98	62.82
Chris Telfer (IND) . . . . .	37	23.72
WRITE-IN . . . . .	0	
Over Votes . . . . .	0	
Under Votes . . . . .	21	

## Attorney General

	VOTES	PERCENT
Vote for 1		
Lars D H Hedbor (LBT) . . . . .	8	5.06
Ellen Rosenblum (DEM) . . . . .	37	23.42
Daniel Zene Crowe (REP) . . . . .	111	70.25
WRITE-IN . . . . .	2	1.27
Over Votes . . . . .	0	
Under Votes . . . . .	19	

## State Senator, 29th District

	VOTES	PERCENT
Vote for 1		
Barbara E Dickerson (IND) . . . . .	32	22.07
Bill Hansell (REP) . . . . .	113	77.93
WRITE-IN . . . . .	0	
Over Votes . . . . .	0	
Under Votes . . . . .	32	

## State Representative, 57th District

	VOTES	PERCENT
Vote for 1		
Greg Smith (REP) . . . . .	125	99.21
WRITE-IN . . . . .	1	.79
Over Votes . . . . .	0	
Under Votes . . . . .	51	

## Judge of the Supreme Court, Position 6

	VOTES	PERCENT
Vote for 1		
Lynn R Nakamoto . . . . .	94	96.91
WRITE-IN . . . . .	3	3.09
Over Votes . . . . .	0	
Under Votes . . . . .	80	

## PRECINCT REPORT

Wasco County, Oregon  
General Election  
November 8, 2016

(Final Results)

Run Date:11/23/16 02:39 PM

0014 14

VOTES PERCENT

VOTES PERCENT

## Judge of the Court of Appeals, Pos. 5

## Vote for 1

Scott Shorr. . . . .	87	96.67
WRITE-IN. . . . .	3	3.33
Over Votes . . . . .	0	
Under Votes . . . . .	87	

## Judge of the Court of Appeals, Pos. 8

## Vote for 1

Roger J DeHoog. . . . .	86	96.63
WRITE-IN. . . . .	3	3.37
Over Votes . . . . .	0	
Under Votes . . . . .	88	

## Sheriff

## Vote for 1

Lane Magill. . . . .	119	98.35
WRITE-IN. . . . .	2	1.65
Over Votes . . . . .	0	
Under Votes . . . . .	56	

## Clerk

## Vote for 1

Lisa C Gambee . . . . .	103	100.00
WRITE-IN. . . . .	0	
Over Votes . . . . .	0	
Under Votes . . . . .	74	

## Treasurer

## Vote for 1

Elijah Preston. . . . .	92	97.87
WRITE-IN. . . . .	2	2.13
Over Votes . . . . .	0	
Under Votes . . . . .	83	

## Director At Large #1 SOIL &amp; WATER CONSERVATION DISTRICT

## Vote for 1

William E Hammel . . . . .	96	100.00
WRITE-IN. . . . .	0	
Over Votes . . . . .	0	
Under Votes . . . . .	81	

## Director Zone #1 SOIL &amp; WATER CONSERVATION DISTRICT

## Vote for 1

Ken Bailey . . . . .	98	100.00
WRITE-IN. . . . .	0	
Over Votes . . . . .	0	
Under Votes . . . . .	79	

## Director Zone #3 SOIL &amp; WATER CONSERVATION DISTRICT

## Vote for 1

Charlie Ernst . . . . .	89	98.89
WRITE-IN. . . . .	1	1.11
Over Votes . . . . .	0	
Under Votes . . . . .	87	

## Director Zone #5 SOIL &amp; WATER CONSERVATION DISTRICT

## Vote for 1

Robert Krein . . . . .	100	99.01
WRITE-IN. . . . .	1	.99
Over Votes . . . . .	0	
Under Votes . . . . .	76	

## Council CITY OF SHANIKO

## Vote for 3

Sharon Rose Kintrea . . . . .	14	41.18
Shirley J Stevens. . . . .	12	35.29
WRITE-IN. . . . .	8	23.53
Over Votes . . . . .	0	
Under Votes . . . . .	14	

## Council CITY OF SHANIKO

## Vote for 2

Louis F McKenzie . . . . .	10	52.63
WRITE-IN. . . . .	9	47.37
Over Votes . . . . .	0	
Under Votes . . . . .	13	

## Mayor CITY OF ANTELOPE

## Vote for 1

Jim Reser . . . . .	5	15.15
Larry Smith. . . . .	15	45.45
WRITE-IN. . . . .	13	39.39
Over Votes . . . . .	0	
Under Votes . . . . .	1	

## Council Seat #1 CITY OF ANTELOPE

## Vote for 1

Bill Taylor. . . . .	18	54.55
WRITE-IN. . . . .	15	45.45
Over Votes . . . . .	0	
Under Votes . . . . .	1	

## Council Seat #2 CITY OF ANTELOPE

## Vote for 1

Tara Reser . . . . .	17	54.84
WRITE-IN. . . . .	14	45.16
Over Votes . . . . .	0	
Under Votes . . . . .	3	



## PRECINCT REPORT

Wasco County, Oregon  
General Election  
November 8, 2016

(Final Results)

Run Date:11/23/16 02:39 PM

0014 14

	VOTES	PERCENT
Director SOUTH WASCO PARK & RECREATION		
Vote for 5		
Joe E Holub. . . . .	72	19.25
Bill Brackman . . . . .	75	20.05
Frank Veenker . . . . .	73	19.52
Brian Manning . . . . .	74	19.79
Valerie L Manning. . . . .	76	20.32
WRITE-IN. . . . .	4	1.07
Over Votes . . . . .	0	
Under Votes . . . . .	511	

State Measure 94		
Vote for 1		
Yes . . . . .	62	37.58
No. . . . .	103	62.42
Over Votes . . . . .	0	
Under Votes . . . . .	12	

State Measure 95		
Vote for 1		
Yes . . . . .	95	57.93
No. . . . .	69	42.07
Over Votes . . . . .	0	
Under Votes . . . . .	13	

State Measure 96		
Vote for 1		
Yes . . . . .	140	83.33
No. . . . .	28	16.67
Over Votes . . . . .	0	
Under Votes . . . . .	9	

State Measure 97		
Vote for 1		
Yes . . . . .	35	20.35
No. . . . .	137	79.65
Over Votes . . . . .	0	
Under Votes . . . . .	5	

State Measure 98		
Vote for 1		
Yes . . . . .	103	60.95
No. . . . .	66	39.05
Over Votes . . . . .	0	
Under Votes . . . . .	8	

State Measure 99		
Vote for 1		
Yes . . . . .	90	54.22
No. . . . .	76	45.78
Over Votes . . . . .	1	
Under Votes . . . . .	10	

## State Measure 100

Vote for 1		
Yes . . . . .	89	53.61
No. . . . .	77	46.39
Over Votes . . . . .	0	
Under Votes . . . . .	11	

## 33-90 City of Shaniko

Vote for 1		
Yes . . . . .	12	75.00
No. . . . .	4	25.00
Over Votes . . . . .	0	
Under Votes . . . . .	0	

## 33-92 City of Shaniko

Vote for 1		
Yes . . . . .	14	87.50
No. . . . .	2	12.50
Over Votes . . . . .	0	
Under Votes . . . . .	0	