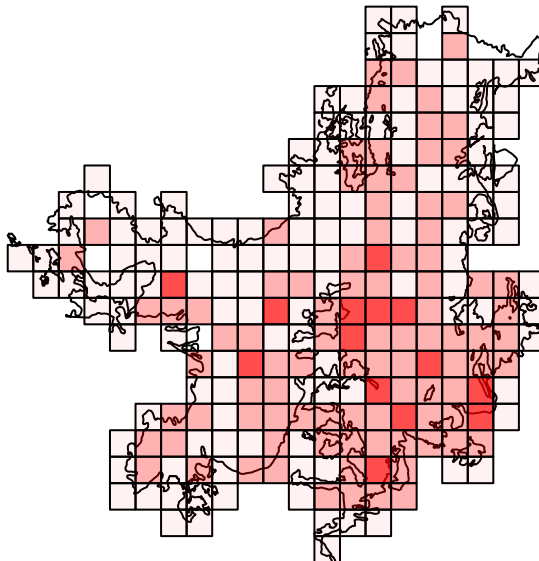
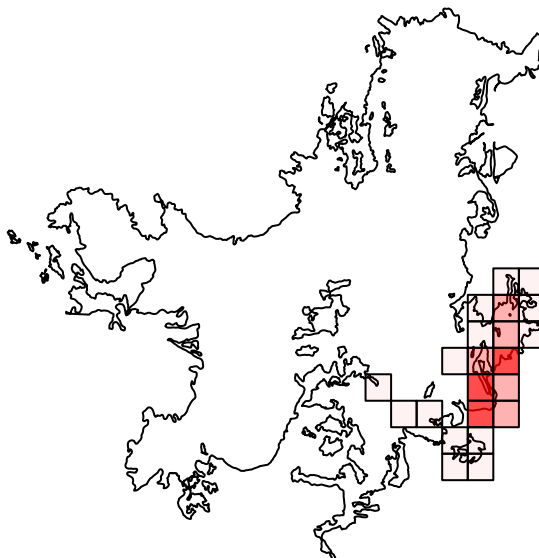


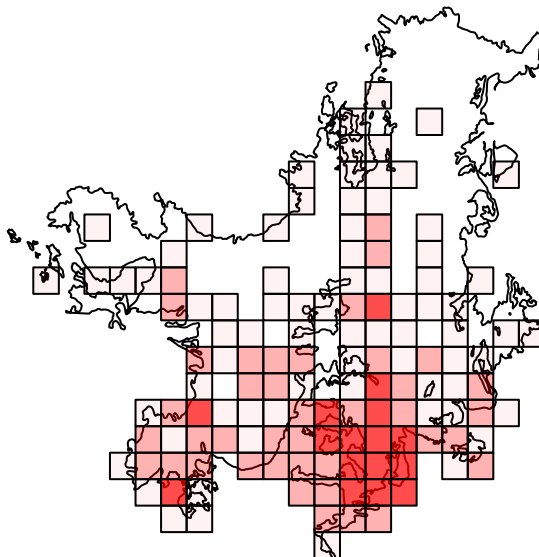
BE 1



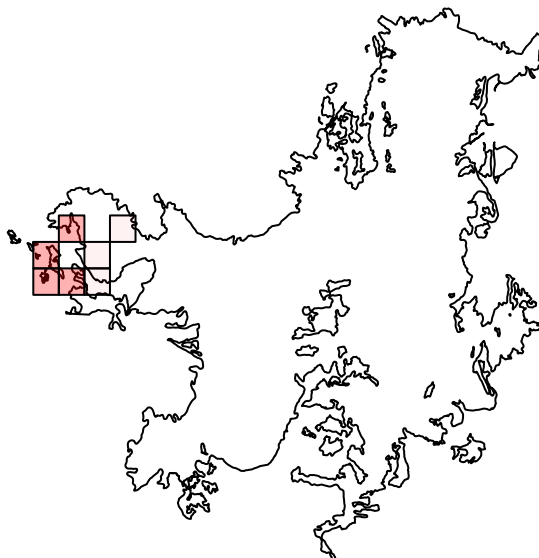
BE 2



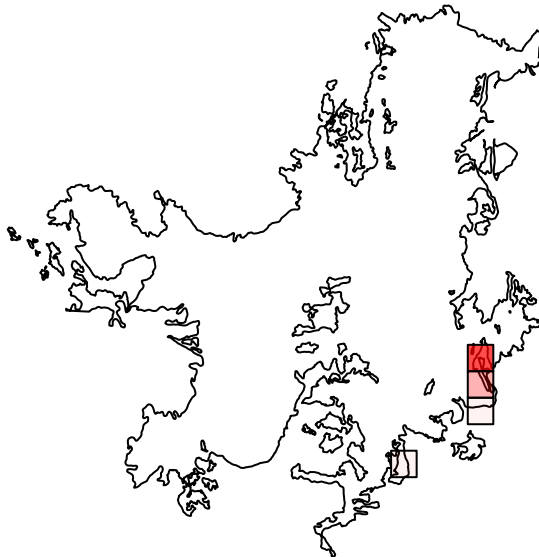
BE 3



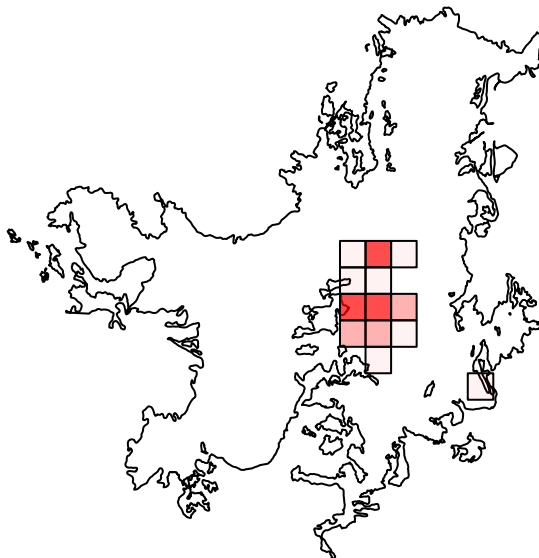
BE 4



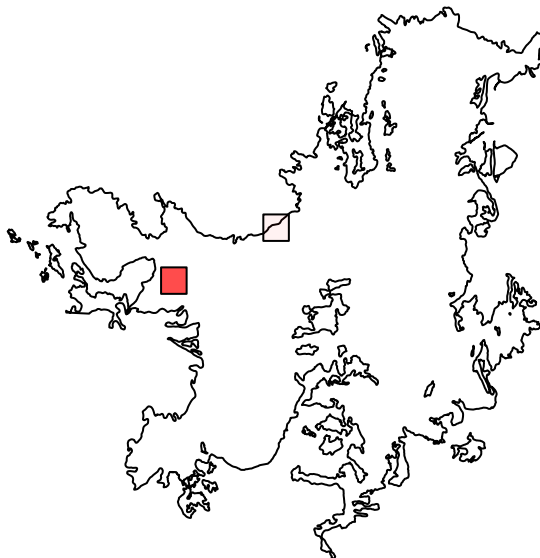
BE 5



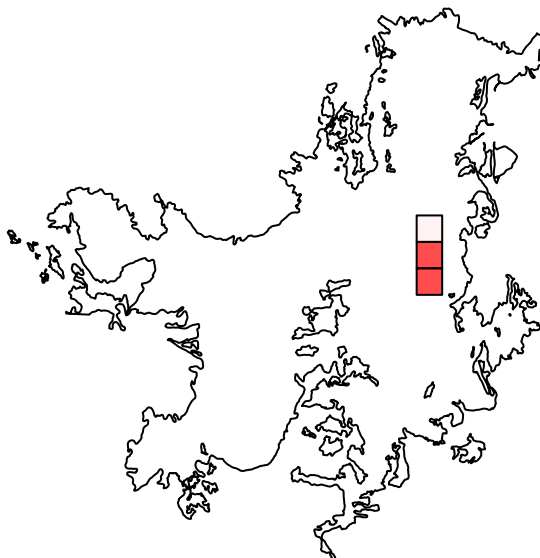
BE 6



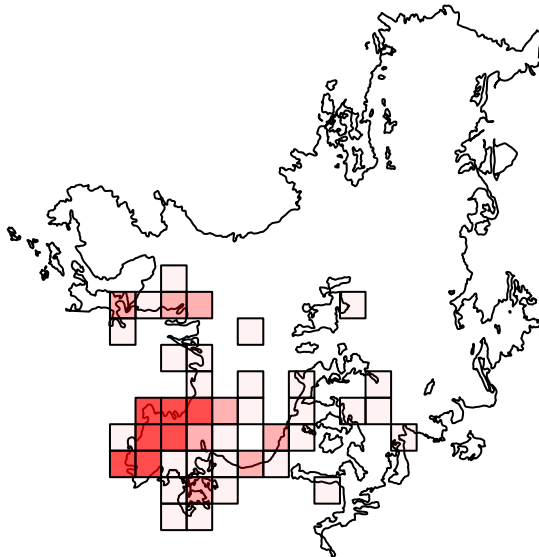
BE 7



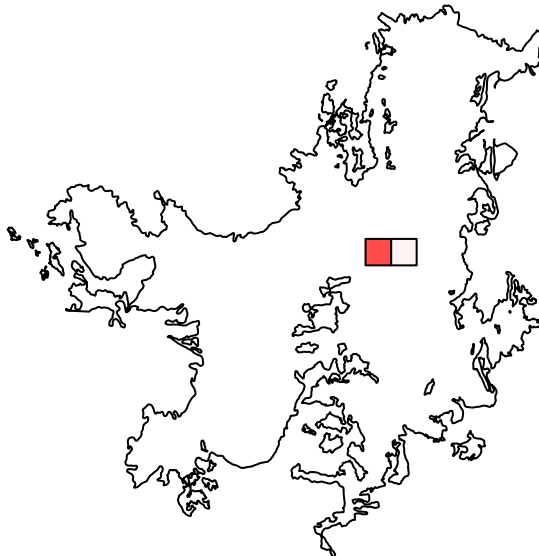
BE 8



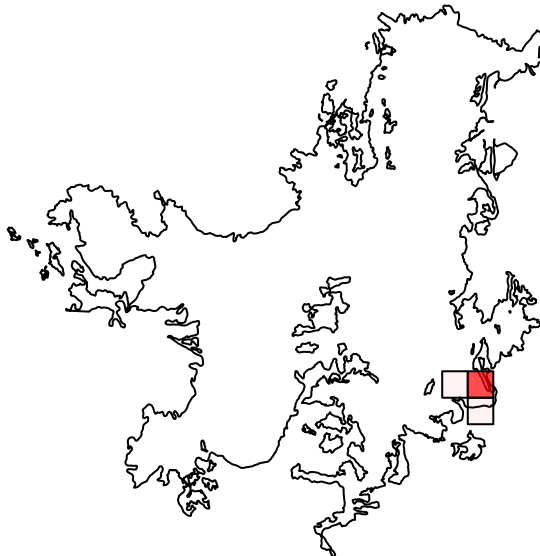
BE 9



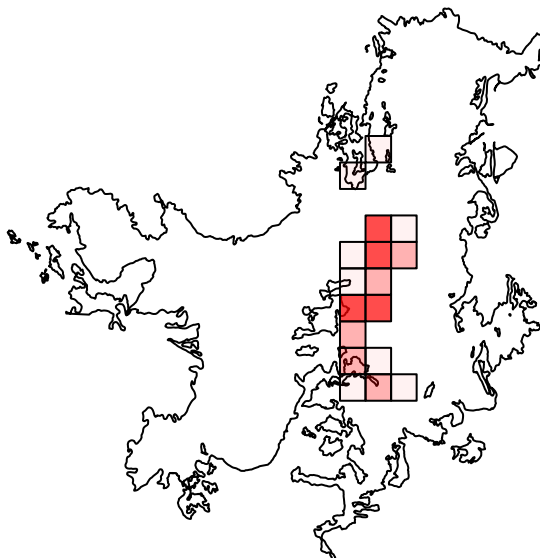
BE 10



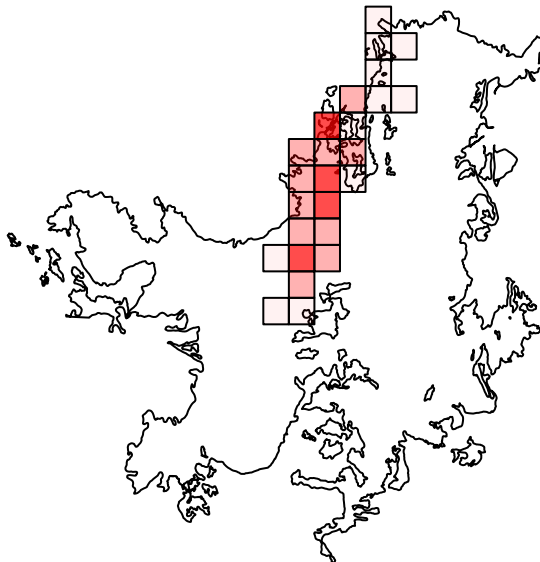
BE 11



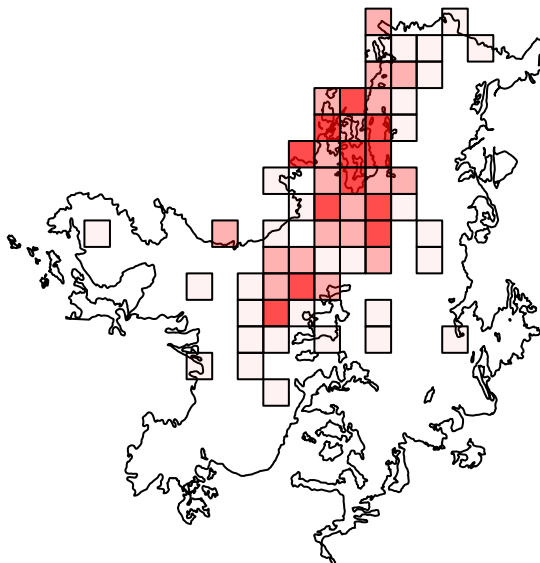
BE 12



BE 13

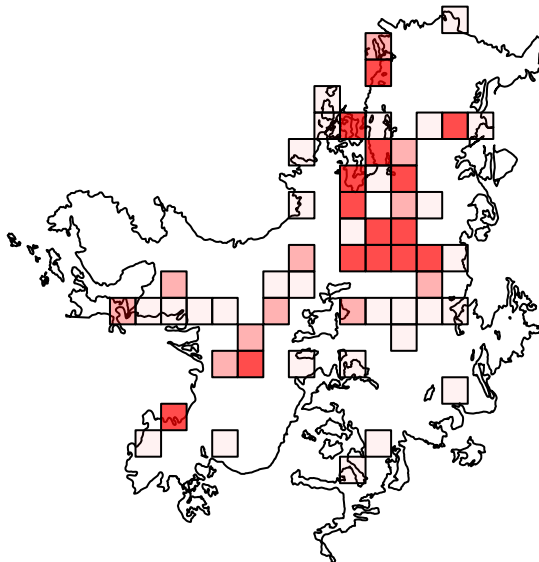


BE 14



A map of the British Isles, including Great Britain and Ireland. A red square is located on the southern coast of Ireland, indicating the study area.

BE 17



BE 18

