






# Hartford Heat Vulnerability Index - July 2024

## Interactive Version Available

### Heat Vulnerability Level

-  Level 1 (Lowest Risk)
-  Level 2 (Low Risk)
-  Level 3 (Moderate Risk)
-  Level 4 (High Risk)
-  Level 5 (Highest Risk)



Data: US Census ACS 2022, Simulated Temperature & Green Space  
Analysis: Hartford Heat Vulnerability Index  
Interactive version: [hartford\\_heat\\_vulnerability\\_interactive\\_map.html](#)

(C) OpenStreetMap contributors (C) CARTO